County Administrator: Robert Weisman



Department of Planning, Zoning and Building 2300 North Jog Road West Palm Beach, Florida 33411 Phone: (561) 233-5200 Fax: (5612) 233-5165

BOARD OF COUNTY COMMISSIONERS ZONING MEETING

AMENDMENTS TO THE AGENDA AUGUST 29, 2011

AGENDA ITEM # (PAGE #)D

APPLICATION/CHANGE

8. (63-108) PDD/R-2009-3941 (Control 2006-147)

Shops at Indian Trails

Amend Engineering Condition E4 to read as follows:

4.b. Construction identified in items i-v above shall be obtained completed prior to the issuance of the first building permit. (CO: MONITORING-Eng)

Delete duplicate Engineering Condition E5.

9. ADOPTION HEARING: UNIFIED LAND DEVELOPMENT CODE - AMENDMENT ROUND 2011-01

(Page 142/Lines 31-35) Amend Exhibit I, Administrative Inquiry, Part 3, as follows:

C. Procedures

An AI may be made only by a public agency through the Zoning Director using forms and procedures established by the Zoning Division. The AI shall be placed on the BCC agenda by the Zoning Division for the date the inquiry is intended to be presented. Courtesy Notices shall be mailed by regular mail a minimum of ten days prior to the date of the AI, to include the applicant or property owner, and property owners within 500 feet of the subject property. Notices shall be mailed by the PBC Official submitting the inquiry, and shall include a general summary of the AI, the date, time and place, and a general location map of the subject property. Failure to receive a notice shall not be deemed a failure to comply with this requirement. [Partially relocated from Art.2.G.4.N.2.h, Related to Jurisdiction, Authority and Duties of the Zoning Director]

(Page 166/Lines 38-42) Amend Exhibit M, Gas and Fuel Retail, Part 7, as follows:

c. Collocated Uses Restaurant

Other uses, such as general repair and maintenance, general retail sales, restaurants, envenience steres, and car washes A restaurant may be collocated with retail gas and fuel an auto service station and subject to the Supplementary Use Standards use regulations applicable to the Collocated Use restaurant. [Ord. 2006-004]

(Page 191-192/Lines 20 – 34 and 1 – 21, respectively) Amend Exhibit U, Renewable Energy (Wind), Part 3, as follows:

c. Minimum Setback-and or Separation Requirements

Accessory electric poles, distribution and transmission lines shall be exempt from the minimum setback requirements indicated below. **[Ord. 2010-005]**

1) Measurement of Height

The measurement of height shall be in accordance with Art. 4.C.4.B, Measurement of Height (related to Commercial Communication Towers), except that for Wind Turbines, the height shall be measured to the top of the turbine blade.

2 1) Minimum Setbacks or Separations All Lots

Facilities shall comply with the minimum setback requirements of the applicable zoning district, unless stated otherwise herein. in the following Table: [Ord. 2010-005]

Table 4.B.1.A. Minimum Renewable Wind Energy (Wind) Facility Setbacks or Separations

Table 11911/1 Illinois Italia I I I I I I I I I I I I I I I I I I I							
	<u>Mi</u>	nimum Separation (1	<u>Minimum Se</u>			<u>(1)</u>	
<u>Structures</u>	Occupied Buildings within Project Boundary	Habitable Buildings within Project Boundary	Occupied or Habitable Buildings Outside of Project Boundary	Project Non- residential FLU	t Boundary Residential or Conservation FLU	Public R-O-W	
Wind Turbines, MET Towers or other similar Wind Energy Systems	1.1 x Height	2.5 x Height	2.5 x Height	1.5 x Height	2.0 x Height	2.5 x Height	
Accessory or Collocated Buildings or Structures	Apply district or accessory use PDRs as applicable.						
[Ord. 2011-]							

- Setback or seperation from Wind Turbines, MET Towers or other similar structures shall be measured from the base as depicted in Figure 1.C.4.E.
- Typical Example of Measurement of Separation from Structure.

 Habitable and Occupied shall be in accordance with the Florida Building Code, as may be amended.

Type II Variance for Setbacks or Separations

Requests for Type II Variances from the Setback or Separation requirements listed above shall be permitted in accordance with Art. 2, Development Review Procedures, and the following:

- The minimum proposed setback or separation is not less than 1.1 times the height of the <u>a)</u> structure
- The applicant submits a study demonstrating that shadow flicker caused by the proposed Renewable Wind Energy Facility will not affect any occupied or habitable building or outdoor recreation area. Some shadow flicker not to exceed 30 hours annually may be approved as part of the Variance upon demonstration that the frequency range is not adverse to any segments of the public. The study shall be prepared by a licensed Engineer, Surveyor and Mapper, Architect, Landscape Architect, or other similar professional, including scientists specializing in Renewable Wind Energy technology.

Additional Sotback

One additional foot of s etback shall be required in addition to [Ord. 2010-005] each one foot of height, or fraction thereof, ever 35 feet.

4 2) Setback and Separation from Lots Adjacent to Existing Residential Uses

Facilities located on lots adjacent to existing residential uses designations, shall be setback a minimum of 110 percent of the height of the structure. hoight shall be measured from finished grade to the top of the turbine blade. shall be measured from the residential property line. [Ord. 2010-005]

Additional Setback

One additional foot of setback shall be required in addition to the minimum setback indicated above for each one foot of height, or fraction thereof, over 35 feet. [Ord. 2010-005]
Setback and Separation from Existing Habitable Structures

Wind Turbines shall be located a minimum of 1,000 feet from existing habitable structures, accordance with Figure 1.C.4.E, Typical Example of Measurement of Separation from Structure.

4 6) Setback within from Multi-Parcel Wind Facilities in AP

Except for setbacks from habitable and occupied buildings as set forth in Table 4.B.1.A., Wind Turbines, MET Towers or other similar wind energy systems on parcels with an AP FLU designation and AP Zoning District, setbacks shall be measured from the Project Boundary, not from any lot lines located within the Project Boundary.

Wind Turbines, MET Towers or accessory structures on parcels with an AP FLU designation and Zoning district, may be exempt from Minimum Setback Requirements for lot lines located within the Project Boundary of a Renewable Energy Facility (Wind) approval. to any residential or habitable structures, setbacks may be measured from the Project Boundary. This shall not include any portions of parcols that are not located within the overall project boundary.

Color

Towers, turbines and blades shall be painted non-reflective white or grey, or other non-reflective unobtrusive color and shall be consistent with any information provided at time of DO approval. Signage, equipment or project logo or labeling shall be prohibited on Wind Turbines, MET Towers or other similar wind energy systems.

(Page 226/Lines 27-29) Amend Exhibit V, Urban Redevelopment Area Overlay (URAO), Part, as follows:

3) Requirement for Parking Garages

Parking for any use in excess of five spaces per 1,000 square feet of non-residential floor area shall be located in a parking structure/garage, with exception to a Development Order for a project located on one parcel (inclusive of any outparcels) that requires a minimum of or provides 100 or fewer parking spaces. [Ord. 2010-022]

[Relocated from Art. 3.B.16.F.10.a.3)b), Threshold]



Department of Planning, Zoning & Building

2300 North Jog Road West Palm Beach, FL 33411-2741 (561) 233-5000

Planning Division 233-5300
Zoning Division 233-5200
Building Division 233-5100
Code Enforcement 233-5500
Contractors Certification 233-5525
Administration Office 233-5005
Executive Office 233-5228
www.pbcgov.com/pzb

Palm Beach County Board of County Commissioners

Karen T. Marcus, Chair

Shelley Vana, Vice Chair

Paulette Burdick

Steven L. Abrams

Burt Aaronson

Jess R. Santamaria

Priscilla A. Taylor

County Administrator

Robert Weisman

"An Equal Opportunity Affirmative Action Employer" TO:

The Honorable Karen T. Marcus, Chair; and,

Members of the Board of County Commissioners

THRU:

Barbara Alterman, Executive Director, PZ&B

FROM:

Jon MacGillis, ASLA, Zoning Director

DATE:

August 16, 2011

RE:

Follow up to 1st Reading ULDC Amendment Round 2011-01: BCC

and Public Comments

Purpose and Intent:

At the July 28, 2011 Board of County Commission (BCC) Hearing, staff was directed to address specific issues raised by the BCC/Public for Unified Land Development Code (ULDC) amendments proposed for Administrative Inquiries, Public Notices and Renewable Energy (Wind). A summary of major issues discussed and corresponding recommendations has been provided in the attached Table: July 28, 2011 1st Reading – BCC Direction/Public Comments.

Summary of Recommendations:

At this time, staff is recommending the following:

- Exhibit I, Administrative Inquiry: Amend to require notification to applicant or property owner, and property owners within 500 feet.
- 2. Exhibit S, Public Notice: Adopt current amendments and direct staff to study alternatives, determine associated costs to applicants; establish a Land Development Regulation Advisory Board (LDRAB) subcommittee to seek feedback from industry and other interested parties. Staff will report findings to BCC and incorporate into ULDC Amendment Round 2012-01.
- Exhibit U, Renewable Energy (Wind): Adopt current amendments and amend to include new provisions for increased setbacks from occupied or habitable (i.e. residential) uses and public R-O-W to address concerns with shadow flicker.

JM/WC/MC

Attachment: July 28, 2011 1st Reading - BCC Direction/Public Comments

c: Verdenia Baker, Deputy County Administrator
Robert Banks, Assistant County Attorney
Leonard Berger, Assistant County Attorney
Rebecca Caldwell, Building Official/Building Director
Maryann Kwok, Chief Planner, Zoning
William Cross, AICP, Principal Site Planner, Zoning
Monica Cantor, Senior Site Planner, Zoning

 $\begin{tabular}{ll} U:$$Zoning\CODEREV\2011\BCC Hearing\Round 2011-01\3 Adoption 8-29-11\000 BCC Memo RE Public Notice, Wind Farms and Al.docx \\ \end{tabular}$

Attachment 1 July 28, 2011 1st Reading – BCC Direction/Comments [Amendments will be Included on the "Amendments to the Agenda" sheet]

Direction/Comment	Recommendation	Reason
Exhibit I, Administrative Inquiry	A THE REPORT OF THE PARTY OF TH	THE RESERVE ASSESSMENT OF THE PARTY OF THE P
Notification to the public or interested parties? (Commissioner Abrams)	Amend to provide courtesy notices to applicant or property owner; and, property owners, interested parties and other entities (such as condominium associations, POAs, HOAs, or equivalent) within 500 feet.	 An AI is not a Public Hearing and not subject to Statutory requirements for public notice. Consistent with prior policy (e.g. Folke Peterson/Big Dog Ranch AI, in which the Zoning Director provided courtesy notices). Public Officials initiating Costs of courtesy notices are responsibility of Public Official initiating AI.
Exhibit S, Public Notices	Marie Review In the state of the National State of the National State of the State	
 Expand scope of current public notices to include outreach to minorities that are affected — to include advertising in newspaper printed in Spanish. (Commissioner Taylor) Commissioner Santamaria would like to meet with staff to discuss improvements: Notices and signs are ineffective, Develop marketing strategies to reach intended citizens, and Look into larger notification areas and type of communication. (Commissioners Marcus and Santamaria) PBC has both the PB Post and the Sun Sentinel, certified mail is an acceptable method of providing notice, and additional advertising will increase costs. (Commissioner Aaronson) 	 Adopt current amendments; and, Direct staff to study alternatives, determine associated costs to applicants, and establish a Land Development Regulation Advisory Board (LDRAB) subcommittee to seek feedback from industry and other interested parties. Report back to BCC and incorporate into ULDC Amendment Round 2012-01. 	 Meeting with Commissioner Santamaria scheduled for August 18, 2011. County exceeds minimum Statutory requirements for public notices (generally limited to posting in newspaper of general circulation). Current ULDC provisions require additional public notice to include the posting of signage along public R-O-W, and courtesy notices to be mailed to property owners and others within 300 or 500 feet. The proposed amendment codifies current policy requiring the use of certified mail within the first 300 feet, and expanding the notice boundary for applicable Public Hearings to 500 feet. Ord. 2010-022 adopted provisions requiring applicants who postpone for three or more consecutive Hearings to cover the costs or renewed public notice, thus limiting potential abuse of postponements that are adverse to public participation. Initial research is necessary to vet potential alternatives, ascertain impact to applicants who will absorb costs, and ensure that any proposed signage or other improvements can be made available if changes are adopted.

Other variables:

Board of County Commissioners KarenT. Marcus, Chair

KarenT. Marcus, Chair Shelley Vana, Vice Chair Paulette Burdick Steven Abrams Burt Aaronson Jess Santamaria Priscilla A. Taylor



County Administrator Robert Weisman

Department of Planning, Zoning & Building

2300 North Jog Road West Palm Beach, FL 33411 Phone: 561-233-5200 Fax: 561-233-5165

TITLE: ADOPTION HEARING

UNIFIED LAND DEVELOPMENT CODE (ULDC) AMENDMENT ROUND 2011-01

SUMMARY: The proposed ordinances will account for minor revisions, scrivener's errors, and omitted text from the Unified Land Development Code (ULDC), as well as several specific amendments.

Ordinance Title

□ Exhibit A Article 1 – General Provisions

□ Exhibit B Article 2 – Development Review Procedures

□ Exhibit C Article 5 – Supplementary Standards

□ Exhibit D Article 6 – Parking□ Exhibit E Article 8 – Signage

□ Exhibit F Article 11 – Subdivision, Platting, and Required Improvements

□ Exhibit G Article 12 – Traffic Performance Standards

□ Exhibit H Article 13 – Impact Fees

□ Exhibit I Administrative Inquiry

□ Exhibit J Appeals

Exhibit K Criteria for Rezoning

□ Exhibit L Day Care

□ Exhibit M Gas and Fuel Retail

□ Exhibit N Generators

Exhibit O Interpretations

□ Exhibit P Lion Country Safari

Exhibit Q
 Northlake Boulevard Overlay Zone (NBOZ)
 Exhibit B
 Pain Management Clinics and Pharmacian

□ Exhibit R Pain Management Clinics and Pharmacies

Exhibit S Public Notice

Exhibit T Reasonable AccommodationExhibit U Renewable Energy (Wind)

Exhibit V Urban Redevelopment Area Overlay (URAO)

BACKGROUND: The proposed code amendments were submitted for review to the Land Development Regulation Advisory Board (LDRAB) on March 23, 2011, April 27, 2011, May 25, 2011, and, the Land Development Regulation Commission (LDRC) on May 25, 2011. All proposed ULDC amendments were found to be consistent with the Plan.

BCC Public Hearings:

- ➤ June 27, 2011 Request for Permission to Advertise for First Reading on July 28, 2011: Approved as amended, 6-0.
- → July 28, 2011 1st Reading and Request for Permission to Advertise for Adoption Hearing on August 29, 2011: Approved as amended, 7-0

STAFF RECOMMENDATION: Staff recommends a motion to adopt an Ordinance of the Board of County Commissioners of Palm Beach County, Florida, amending the Unified Land Development Code, Ord. 2003-067, as amended.

MOTION: TO ADOPT AN ORDINANCE OF THE BOARD OF COUNTY COMMISSIONERS OF PALM BEACH COUNTY, FLORIDA, AMENDING THE UNIFIED LAND DEVELOPMENT CODE, ORDINANCE 03-067 AND 03-070 AS AMENDED, AS FOLLOWS: ARTICLE 1 -GENERAL PROVISIONS; CHAPTER B, INTERPRETATION OF THE CODE; CHAPTER C, RULES OF CONSTRUCTION AND MEASUREMENT; CHAPTER E, PRIOR APPROVALS; CHAPTER I, DEFINITIONS & ACRONYMS; ARTICLE 2 - DEVELOPMENT REVIEW **PROCEDURES**; CHAPTER A, GENERAL; CHAPTER B, PUBLIC HEARING PROCESS; CHAPTER D, ADMINISTRATIVE PROCESS; CHAPTER F, CONCURRENCY (ADEQUATE PUBLIC FACILITY STANDARD); CHAPTER G, DECISION MAKING BODIES; ARTICLE 3 -OVERLAYS AND ZONING DISTRICTS; CHAPTER A, GENERAL; CHAPTER B, OVERLAYS; CHAPTER C, STANDARD DISTRICTS; CHAPTER E, PLANNED DEVELOPMENT DISTRICTS (PDDS); CHAPTER F, TRADITIONAL DEVELOPMENT DISTRICTS (TDDS); ARTICLE 4 -REGULATIONS; CHAPTER Α, USE CLASSIFICATION; CHAPTER CHAPTER C, COMMUNICATION TOWER, SUPPLEMENTARY USE STANDARDS; COMMERCIAL; CHAPTER D, EXCAVATION; ARTICLE 5 - SUPPLEMENTARY

STANDARDS; CHAPTER B, ACCESSORY AND TEMPORARY USES; CHAPTER C, DESIGN STANDARDS; CHAPTER E, PERFORMANCE STANDARDS, CHAPTER G, DENSITY BONUS PROGRAMS; ARTICLE 6 - PARKING; CHAPTER A, PARKING; ARTICLE 8 - SIGNAGE; CHAPTER G, STANDARDS FOR SPECIFIC SIGN TYPES; ARTICLE 11 - SUBDIVISION, PLATTING AND REQUIRED IMPROVEMENTS; CHAPTER A, GENERAL REQUIREMENTS; CHAPTER B, SUBDIVISION REQUIREMENTS; CHAPTER D, PLATTING; CHAPTER E, REQUIRED IMPROVEMENTS; ARTICLE 12 - TRAFFIC PERFORMANCE STANDARDS; CHAPTER A, GENERAL; CHAPTER B, STANDARD; CHAPTER C, TRAFFIC IMPACT CHAPTER D, PROCEDURE; CHAPTER F, APPEALS; CHAPTER G, STUDIES: AFFORDABLE HOUSING; CHAPTER H, CONSTRAINED FACILITIES; CHAPTER Q, PROPORTIONATE FAIR SHARE PROGRAM; ARTICLE 13 - IMPACT FEES; CHAPTER A, GENERAL; CHAPTER B, COUNTY DISTRICT, REGIONAL, AND BEACH PARKS IMPACT FEE; CHAPTER C, FIRE-RESCUE IMPACT FEE; CHAPTER D, LIBRARY IMPACT FEE; CHAPTER E, LAW ENFORCEMENT IMPACT FEE; CHAPTER F, PUBLIC BUILDINGS IMPACT FEE; CHAPTER G, SCHOOL IMPACT FEE; CHAPTER H, ROAD IMPACT FEES; ARTICLE 16 - AIRPORT REGULATIONS; CHAPTER C, AIRPORT LAND USE REGULATIONS; ARTICLE 18 - FLOOD DAMAGE PREVENTION; CHAPTER A, FLOOD DAMAGE PREVENTION; RELOCATING ARTICLE 17, DECISION MAKING BODIES TO ARTICLE 2, DEVELOPMENT REVIEW PROCEDURES; CHAPTER G, DECISION MAKING BODIES; PROVIDING FOR: INTERPRETATION OF CAPTIONS; REPEAL OF LAWS IN CONFLICT; SEVERABILITY; A SAVINGS CLAUSE; INCLUSION IN THE UNIFIED LAND DEVELOPMENT CODE; AND, AN EFFECTIVE DATE.

3

5

6 7

8

9

10

11

12

13

14 15

16

17

18

19

20

21 22

23 24

25 26

27

28

33 34

35

36

37

38

39

AN ORDINANCE OF THE BOARD OF COUNTY COMMISSIONERS OF PALM BEACH COUNTY, FLORIDA, AMENDING THE UNIFIED LAND DEVELOPMENT CODE, ORDINANCE ARTICLE 1 - GENERAL 2003-067 AND 2003-070, AS AMENDED, AS FOLLOWS: PROVISIONS; CHAPTER B, INTERPRETATION OF THE CODE; CHAPTER C, RULES OF CONSTRUCTION AND MEASUREMENT; CHAPTER E, PRIOR APPROVALS; CHAPTER I, DEFINITIONS & ACRONYMS; ARTICLE 2 - DEVELOPMENT REVIEW PROCEDURES; CHAPTER A, GENERAL; CHAPTER B, PUBLIC HEARING PROCESS; CHAPTER D, ADMINISTRATIVE PROCESS; CHAPTER F, CONCURRENCY (ADEQUATE PUBLIC FACILITY STANDARD); CHAPTER G, DECISION MAKING BODIES; ARTICLE 3 -OVERLAYS AND ZONING DISTRICTS; CHAPTER A, GENERAL; CHAPTER B, OVERLAYS; CHAPTER C, STANDARD DISTRICTS; CHAPTER E, PLANNED DEVELOPMENT DISTRICTS (PDDS); CHAPTER F, TRADITIONAL DEVELOPMENT DISTRICTS (TDDS); ARTICLE 4 -**REGULATIONS:** CHAPTER USE CLASSIFICATION; **CHAPTER** Α, SUPPLEMENTARY USE STANDARDS; CHAPTER C, COMMUNICATION COMMERCIAL; CHAPTER D, EXCAVATION; ARTICLE 5 - SUPPLEMENTARY STANDARDS; CHAPTER B, ACCESSORY AND TEMPORARY USES; CHAPTER C, DESIGN STANDARDS; CHAPTER E, PERFORMANCE STANDARDS, CHAPTER G, DENSITY BONUS PROGRAMS; ARTICLE 6 - PARKING; CHAPTER A, PARKING; ARTICLE 8 - SIGNAGE; CHAPTER G, STANDARDS FOR SPECIFIC SIGN TYPES; ARTICLE 11 - SUBDIVISION, PLATTING AND REQUIRED IMPROVEMENTS; CHAPTER A, GENERAL REQUIREMENTS; CHAPTER B, SUBDIVISION REQUIREMENTS; CHAPTER D, PLATTING; CHAPTER E, REQUIRED IMPROVEMENTS; ARTICLE 12 - TRAFFIC PERFORMANCE STANDARDS; CHAPTER A, GENERAL; CHAPTER B, STANDARD; CHAPTER C, TRAFFIC IMPACT CHAPTER D, PROCEDURE; STUDIES; CHAPTER F, APPEALS; CHAPTER AFFORDABLE HOUSING; CHAPTER H, CONSTRAINED FACILITIES; CHAPTER Q, PROPORTIONATE FAIR SHARE PROGRAM; **ARTICLE 13 - IMPACT FEES**; CHAPTER A, GENERAL; CHAPTER B, COUNTY DISTRICT, REGIONAL, AND BEACH PARKS IMPACT FEE; CHAPTER C, FIRE-RESCUE IMPACT FEE; CHAPTER D, LIBRARY IMPACT FEE; CHAPTER E, LAW ENFORCEMENT IMPACT FEE; CHAPTER F, PUBLIC BUILDINGS IMPACT FEE; CHAPTER G, SCHOOL IMPACT FEE; CHAPTER H, ROAD IMPACT FEES; - AIRPORT REGULATIONS; CHAPTER C, AIRPORT LAND USE REGULATIONS; ARTICLE 18 - FLOOD DAMAGE PREVENTION; CHAPTER A, FLOOD DAMAGE PREVENTION; RELOCATING ARTICLE 17, DECISION MAKING BODIES TO ARTICLE 2, DEVELOPMENT REVIEW PROCEDURES; CHAPTER G, DECISION MAKING **BODIES**: PROVIDING FOR: INTERPRETATION OF CAPTIONS; REPEAL OF LAWS IN CONFLICT; SEVERABILITY; A SAVINGS CLAUSE; INCLUSION IN THE UNIFIED LAND DEVELOPMENT CODE; AND, AN EFFECTIVE DATE.

40 41 42

43

44

48

49

50

51

52

53

54

55

WHEREAS, Section 163.3202, Florida Statutes, mandates the County compile Land Development Regulations consistent with its Comprehensive Plan into a single Land Development Code; and

WHEREAS, pursuant to this statute the Palm Beach County Board of County
Commissioners (BCC) adopted the Unified Land Development Code (ULDC), Ordinance 2003d7 067 and Ordinance 2003-070, as amended from time to time; and

WHEREAS, the BCC desires to further amend the ULDC, and to relocate the provisions regarding Decision Making Bodies from Article 17 to Article 2, Chapter G, based upon public participation and advice from the Palm Beach County Land Development Regulation Advisory Board; and

WHEREAS, the BCC has determined that the proposed amendments further a legitimate public purpose; and

WHEREAS, the Land Development Regulation Commission has found these amendments to the ULDC to be consistent with the Palm Beach County Comprehensive Plan;

56 and

1 WHEREAS, the BCC hereby elects to conduct its public hearings on this Ordinance at 2 9:30 a.m.; and 3 WHEREAS, the BCC has conducted public hearings to consider these amendments to 4 the ULDC in a manner consistent with the requirements set forth in Section 125.66, Florida 5 Statutes. 6 7 NOW, THEREFORE, BE IT ORDAINED BY THE BOARD OF COUNTY COMMISSIONERS OF 8 PALM BEACH COUNTY, FLORIDA, as follows: 9 **Section 1. Adoption** 10 The amendments set forth in Exhibits listed below, attached hereto and made a part 11 hereof, are hereby adopted. 12 □ Exhibit A Article 1 – General Provisions □ Exhibit B Article 2 – Development Review Procedures 13 14 □ Exhibit C Article 5 – Supplementary Standards 15 □ Exhibit D Article 6 – Parking □ Exhibit E Article 8 – Signage 16 17 □ Exhibit F Article 11 – Subdivision, Platting, an Required Improvements □ Exhibit G Article 12 – Traffic Performance Standards 18 19 Exhibit H Article 13 – Impact Fees □ Exhibit I 20 Administrative Inquiry □ Exhibit J Appeals 21 22 Exhibit K Criteria for Rezoning □ Exhibit L Day Care 23 24 Exhibit M Gas and Fuel Retail 25 □ Exhibit N Generators □ Exhibit O Interpretations 26 Exhibit P Lion Country SafariExhibit Q Northlake Boulevard Overlay Zone (NBOZ) 27 28 29 □ Exhibit R Pain Management Clinics and Pharmacies 30 □ Exhibit S Public Notice 31 □ Exhibit T Reasonable Accommodation 32 □ Exhibit U Renewable Energy (Wind) 33 □ Exhibit V Urban Redevelopment Area Overlay (URAO) 34 35 **Section 2. Interpretation of Captions** 36 All headings of articles, sections, paragraphs, and sub-paragraphs used in this 37 Ordinance are intended for the convenience of usage only and have no effect on interpretation. 38 Section 3. Providing for Repeal of Laws in Conflict 39 All local laws and ordinances in conflict with any provisions of this Ordinance are hereby 40 repealed to the extent of such conflict. 41 Section 4. Severability 42 If any section, paragraph, sentence, clause, phrase, word, map, diagram, or any other 43 item contained in this Ordinance is for any reason held by the Court to be unconstitutional, 44 inoperative, void, or otherwise invalid, such holding shall not affect the remainder of this 45 Ordinance.

Section 5. Providing for a Savings Clause

46

1	All development orders, permits, ent	orcement orders, ongoing enforcement actions, and
2	all other actions of the Board of Coun	ty Commissioners, the Zoning Commission, the
3	Development Review Officer, Enforcement	nt Boards, all other County decision-making and
4	advisory boards, Special Masters, Hearin	g Officers, and all other County officials, issued
5	pursuant to the regulations and procedur	es established prior to the effective date of this
6	Ordinance shall remain in full force and effect	ct.
7	Section 6. Inclusion in the Unified	Land Development Code
8	The provisions of this Ordinance sha	Il be codified in the Unified Land Development Code
9	and may be reorganized, renumbered or	re-lettered to effectuate the codification of this
10	Ordinance.	
11	Section 7. Providing for an Effective	ve Date
12	The provisions of this Ordinance sha	Il become effective as follows:
13	The effective date for Exhibits A through	U shall be upon filing with the Department of State,
14	and,	
15	The effective date for Exhibit V, Urban R	Redevelopment Area Overlay (URAO), shall be upon
16	the effective date of amendments to	the FLUE of the Plan for the URAO included in
17	Planning Amendment Round 2011-01.	
18		
19	APPROVED and ADOPTED by the	Board of County Commissioners of Palm Beach
20	County, Florida, on this the day of	, 20
	SHARON R. BOCK, CLERK & COMPTROLLER	PALM BEACH COUNTY, FLORIDA, BY ITS BOARD OF COUNTY COMMISSIONERS
	Bv:	Bv:
	By: Deputy Clerk	By: Karen T. Marcus, Chair
	APPROVED AS TO FORM AND LEGAL SUFFICIENCY	
	By: County Attorney	
21 22	County Attorney	
23 24	EFFECTIVE DATE: Filed with the De	epartment of State on the day of
25	, 20	
26 27		
28 29		
30 31		

EXHIBIT A

ARTICLE 1 – GENERAL PROVISIONS SUMMARY OF AMENDMENTS

Part 1. ULDC Art. 1.I.2.C.36, Coastal Construction [Related to Definitions] (page 45 of 114), is hereby amended as follows:

4 CHAPTER I DEFINITIONS & ACRONYMS

Section 2 Definitions

C. Terms defined herein or referenced Article shall have the following meanings

36. **Coastal Construction** - means the carrying out of any activity within jurisdictional boundaries specified in Art. 14.A, Coastal Protection Sea Turtle Protection and Sand Preservation, to modify or improve site conditions including, but not limited to, building, clearing, filling, excavation, grading, removal or planting of vegetation, or the making of any material change in the size or use of any structure or the appearance of site conditions, or the placement of equipment or material upon such sites.

Notes:

<u>Underlined</u> indicates <u>new</u> text. If being relocated destination is noted in bolded brackets [Relocated to:]. <u>Stricken</u> indicates text to be <u>deleted</u>.

EXHIBIT B

ARTICLE 2 – DEVELOPMENT REVIEW PROCEDURES SUMMARY OF AMENDMENTS

Part 1. ULDC Art. 2.F.6.A, General [Related to the Monitoring Program] (page 59 of 80), is hereby amended as follows:

CONCURRENCY (ADEQUATE PUBLIC FACILITY STANDARD)

Section 6 Monitoring Program

General

To ensure that adequate potable water, sanitary sewer, solid waste, drainage, public school, park and recreation and linked open space, traffic, mass transit, and fire-rescue public facilities are available concurrent with the impacts of development on public facilities, the PBC shall establish the following management and monitoring practices. Their purpose is to evaluate and coordinate the timing, provision, and funding of the public facilities so that:

- 1. they are being adequately planned for and funded to maintain the LOS for public facilities and to evaluate the capacity of the public facilities for use in the regulatory program to ensure:
- there are no development orders issued unless there are adequate public facilities
 - available to serve the development concurrent with the impacts of development on the public facilities, or
 - no development orders are issued unless they are conditioned on the availability of public facilities to serve the development concurrent with the impacts of development on public facilities.

Notes:

<u>Underlined</u> indicates <u>new</u> text. If being relocated destination is noted in bolded brackets [Relocated to:]. Stricken indicates text to be deleted.

EXHIBIT C

ARTICLE 5 – SUPPLEMENTARY STANDARDS SUMMARY OF AMENDMENTS

Part 1. ULDC, Art. 5.B.1.A.19, Mechanical Equipment, (page 26 of 90), is hereby amended as follows:

CHAPTER B ACCESSORY AND TEMPORARY USES

Section 1 Supplementary Regulations

- A. Accessory Uses and Structures
 - 19. Mechanical Equipment
 - a. Applicability
 - 2) Screening Requirements
 - a) New and replacement equipment, shall be screened on all sides by an opaque barrier constructed of materials, and color compatible with the building or structure, or equivalent landscaping, if for ground mounted equipment, to a minimum height equal to the highest point of the equipment. [Ord. 2006-004] [Ord. 2008-037]
 - b) Exemption for Roof Mounted Mechanical Equipment
 - (1) The following shall be exempt from screening requirements Screening shall not be required: [Ord. 2006-004]
 - (<u>1a</u>)if the equipment <u>is</u> less than one foot in height, measured from the roof deck, <u>provided it and</u> is painted to match the color of the structure it is attached to or servicing; <u>and-[Ord. 2006-004] [Ord. 2008-037]</u>
 - (2b) for any industrial use with industrial FLU designation if adjacent to a parcel with an industrial use and industrial FLU designation; equipment located on structures adjacent to:
 - (a) non-industrial properties or use; or [Ord. 2006-004] [Ord. 2008-037]
 - (b) parcels with an Industrial FLU or Industrial use, or unless obstructed from view from a R-O-W by vegetation or structure. [Ord. 2008-037]
 - (3c) If if an existing roof cannot structurally support additional weight associated with required screening materials. As certified letter, from a structural engineer or architect registered in the State of Florida, shall be submitted with the applicable permit, substantiating that the roof cannot support the additional weight. [Ord. 2008-037]
 - (2) Subject to Zoning Director discretion, the screening may not be required for any industrial use with industrial FLU designation if the equipment cannot be viewed from adjacent R.O.W. A line of sight drawing may be required to ensure compliance with screening of equipment.

Notes:

<u>Underlined language</u> indicates proposed new language.

Language crossed out indicates language proposed to be deleted.

.... (ellipses) indicates language not amended which has been omitted to save space.

Relocated language is shown as *italicized* with reference in parenthesis.

EXHIBIT D

ARTICLE 6 - PARKING SUMMARY OF AMENDMENTS

2 3

4

5

6 7

8 9 10

16

Section 1 General

CHAPTER A

Part 1.

D. Off-Street Parking

PARKING

6. Parking Spaces for Persons Who Have Disabilities

38), is hereby amended as follows:

The provision of parking spaces and passenger loading areas for persons who have disabilities shall be governed by F.S. §316.1955, F.S. §316.1957, and F.S. §553.5041, Chapter 11, Florida Accessibility Code for Building Construction of the Florida Building Code, and F.S. §553.513. These Sections shall govern the signage, identification and reservation of spaces for persons who have disabilities. The minimum number of parking spaces for persons who have disabilities shall comply with the following table: [Ord. 2005 – 002]

ULDC, Art. 6.A.1.D.6, Parking Spaces for Persons Who Have Disabilities (page 14 of

Table 6.A.1.D - Parking Spaces for Persons Who Have Disabilities

Total Spaces	Required Number of Spaces to be Reserved for Persons Who Have Disabilities
up to 25	1
26 to 50	2
51 to 75	3
76 to 100	4
101 to 150	5
151 to 200	6
201 to 250	7
251 to 300	8
301 to 400	9
401 to 500	10
501 to 1000	2.2 % of total
over 1000	22 plus 1 for each 100 over 1000
[Ord. 2005-002]	

(This space intentionally left blank)

Notes:

<u>Underlined language</u> indicates proposed new language.

Language crossed out indicates language proposed to be deleted.

.... (ellipses) indicates language not amended which has been omitted to save space.

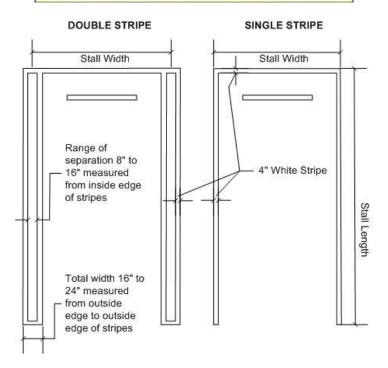
Relocated language is shown as *italicized* with reference in parenthesis.

2

ARTICLE 6 - PARKING SUMMARY OF AMENDMENTS

Part 2. ULDC, Figure 6.A.1.D - Striping Standards (page 24 of 38), is hereby amended as follows:

Figure 6.A.1.D- Striping Standards Stall Length r 4" White Stripe Width Stall Length 4" White Stripe Range of Separation is 6" to 16", measured from inside edge of string to inside edge of stringe Range of 18" to 24", measured froutside edge of stripe to outside edge of stripe



5 6 7 10 11 12 13 14

8 9 15 16

17 18

<u>Underlined language</u> indicates proposed new language.

Language crossed out indicates language proposed to be deleted.

.... (ellipses) indicates language not amended which has been omitted to save space.

Relocated language is shown as *italicized* with reference in parenthesis.

ARTICLE 8 – SIGNAGE SUMMARY OF AMENDMENTS

Part 1. ULDC Table 8.G.2.A, Freestanding Signs: Maximum Heights [Related Ground Mounted Signs] (page 27 of 39), is hereby amended as follows:

Table 8.G.2.A - Freestanding Signs: Maximum Heights

R-O-W Width		Maximum Height					
	C/C ⁴ (1)		C/F	C/R ² (2)		R ³ (<u>3)</u>	
	S ⁴ (4)	PDD ⁵ <u>(5)</u>	S⁴ <u>(4)</u>	PDD ⁵ (<u>5)</u>	S⁴ <u>(4)</u>	PDD ⁵ <u>(5)</u>	
<u>≥ > or =</u> 110 ft.	20	15	15	12	10	10	
> <u>or = </u> 80 ft. <u>,</u> or < 110 ft.	15	10	10	8	8	8	
< 80 ft.	10	8	8	6	6	6	

[Ord. 2007-013]

Notes:

- C/C = commercial, industrial, or non-residentially zoned parcels adjacent to commercial, industrial
 or non-residentially zoned parcels.
- C/R = commercial industrial or non-residentially zoned parcels adjacent to any residentially zoned parcel.
- 3. R = residentially zoned parcel.
- 4. S = Standard Development District.
- 5. PDD = Planned Development District

Notes:

<u>Underlined</u> indicates <u>new</u> text. If being relocated destination is noted in bolded brackets [Relocated to:]. <u>Stricken</u> indicates text to be <u>deleted</u>.

ARTICLE 11 – SUBDIVISION, PLATTING AND REQUIRED IMPROVEMENTS SUMMARY OF AMENDMENTS

2 Part 1. ULDC Art. 11.A.3, General Requirements [Related to Platting Requirement and Required Improvements Installation Requirement] (page 8 of 47), is hereby amended as follows:

CHAPTER A GENERAL REQUIREMENTS

Section 3 General Requirements

A. Platting Requirement

Any developer planning to subdivide land shall record a Final Plat in accordance with the requirements of this Article unless such requirement is specifically waived by the County Engineer in accordance with the provisions of Article 11.A.8.B, Plat Waiver with Certified Boundary Survey.

B. Required Improvements Installation Requirement

The adequacy of necessary public or private facilities and services for traffic and pedestrian access and circulation, public schools, solid waste, wastewater disposal, potable water supply, stormwater management, fire-rescue, parks and recreation and similar facilities and services, and potential adverse impacts on adjacent land uses and facilities shall be considered in the review of all development proposals. No Final Plat or certified boundary survey shall be recorded until all required improvements set forth in Article 11.E.1, Required Improvements, except those specifically waived pursuant to Article 11.A.8.C, Exceptions to Installation of Improvements Requirement, are either completed in accordance with the requirements of Article 11.B.7, Construction of Required Improvements, or are guaranteed to be completed by the developer in accordance with the provisions of Article 11.B.4.A, Land Development Permit Application Submittal.

Part 2. ULDC Art. 11.A.4, Application of Ordinance [Related to General Application and Building Permits and Other Approvals] (page 9 of 47), is hereby amended as follows:

CHAPTER A GENERAL REQUIREMENTS

Section 4 Application of Ordinance

A. General Application

No person shall create a subdivision or develop any lot within a subdivision in unincorporated PBC except in conformity with this Article. No Final Plat or certified <u>boundary</u> survey of any subdivision shall be recorded unless such subdivision meets all applicable provisions of this Article, the provisions of other applicable PBC ordinances, and the applicable laws of the State of Florida. Provided, however, that the subdivision of contiguous lands under single ownership where none of the resulting lots are less than 40 acres shall not be subject to compliance with the provisions of this Article, unless such compliance is required as a specific condition of a development order for a conditional use or special use approved pursuant to Article 2.C, FLU PLAN AMENDMENTS.

B. Building Permits and Other Approvals

 Except as provided in this Section, no building permit shall be issued for any structure on any lot created by subdivision of land in violation of this Article unless and until such lot is shown on a plat of record or certified <u>boundary</u> survey, as applicable, recorded in the manner prescribed in this Article.

.

Part 3. ULDC Art. 11.A.8, Exceptions to General Requirements [Related to Authority, Plat Waiver with Certified Survey and Effect of Approval] (page 12 of 47), is hereby amended as follows:

CHAPTER A GENERAL REQUIREMENTS

Section 8 Exceptions to General Requirements

B. Plat Waiver with Certified Boundary Survey

If, after review of the preliminary subdivision plan, the County Engineer determines that the proposed subdivision meets one of the conditions specified in Article 11.A.8.B.1, Application for Plat Waiver, the requirement to file a plat may be waived and an certified abstracted boundary survey shall be recorded in lieu of a plat along with an affidavit documenting approval of said waiver and restrictive covenants applicable to the subdivision, as prescribed by this Article.

Notes:

<u>Underlined</u> indicates <u>new</u> text. If being relocated destination is noted in bolded brackets [Relocated to:]. <u>Stricken</u> indicates text to be <u>deleted</u>.

ARTICLE 11 – SUBDIVISION, PLATTING AND REQUIRED IMPROVEMENTS SUMMARY OF AMENDMENTS

3. Effect of Approval

The approved certified abstracted boundary survey shall constitute the approved Final Subdivision Plan for the subdivision when such subdivision is not encompassed by a Final Subdivision Plan approved pursuant to Article 2.D.1, Development Review Officer. The granting of a plat waiver in no manner reduces or waives the requirements of Article 11.B.3, Technical Compliance through Article 11.B.7, Construction of Required Improvements, governing construction plan approval, land development permit issuance, and installation of the required improvements. Failure by the applicant to submit all documents required for the recordation of the affidavit of waiver within six months of approval by the County Engineer shall void said approval.

11 12

13 14

17

18 19

20

21

22

2

4

5

6

7 8

9

10

Part 4. ULDC Art. 11.B.2.B, Applicability] (page 15 of 47), is hereby amended as follows:

15 CHAPTER B SUBDIVISION REQUIREMENTS

16 Section 2 Final Subdivision Plan

B. Applicability

Except as provided in Article 11.A.8.B, Plat Waiver with Certified <u>Boundary</u> Survey, the developer of every proposed subdivision shall be required to obtain approval of a Final Subdivision Plan from the DRO, pursuant to Article 2.D.1, Development Review Officer prior to submittal of a preliminary plat and construction plans for Technical Compliance approval pursuant to Article 11.B.3, Technical Compliance.

23 24 25

26

27

28

29 30

31 32

33

Part 5. ULDC Art. 11.B.3.B.2, Certified Survey (page 16 of 47), is hereby amended as follows:

CHAPTER B SUBDIVISION REQUIREMENTS

Section 3 Technical Compliance

B. Application

2. Certified **Boundary** Survey

The developer of a subdivision for which the requirement to plat has been waived pursuant to Article 11.A.8.B, Plat Waiver with Certified Boundary Survey, shall submit the applicable certified abstracted boundary survey meeting the requirements of Article 11.B.9, Requirements for Certified Boundary Survey.

...

38

39

41

42

43

44

45 46 Part 6. ULDC Art. 11.B.3.D.3, [Related to Technical Compliance Approval for the Amount of Fees Due for Recordation of Final Plat or Certified Survey] (page 17 of 47), is hereby amended as follows:

40 CHAPTER B SUBDIVISION REQUIREMENTS

Section 3 Technical Compliance

D. Technical Compliance Approval

The statement of Technical Compliance shall be in writing and furnished to the developer and the developer's engineer. The statement shall contain the following conditions and information:

3. The amount of recording fees due for recordation of the final plat or certified boundary survey, which fees are payable to the Clerk of the Circuit Court of PBC;

47 48

49 50

51

52

53

55

56

57

Part 7. ULDC Art. 11.B.4.A, Land Development Permit, [Related to Application Submittal, Certified Survey and Developers Acknowledgement of Responsibility], (page 18 of 47), is hereby amended as follows:

CHAPTER B SUBDIVISION REQUIREMENTS

54 Section 4 Land Development Permit

A. Land Development Permit Application Submittal

A Land Development Permit shall be required prior to commencement of construction of any required improvement. The effective date of the Land Development Permit shall be the date the

Notes:

<u>Underlined</u> indicates <u>new</u> text. If being relocated destination is noted in bolded brackets [Relocated to:]. <u>Stricken</u> indicates text to be <u>deleted</u>.

ARTICLE 11 – SUBDIVISION, PLATTING AND REQUIRED IMPROVEMENTS SUMMARY OF AMENDMENTS

County Engineer signs it. The Land Development Permit shall expire not more than 21 months from the effective date, unless extended pursuant to Article 11.B.7.B, Time of Completion of Required Improvements. Except when the installation of all required improvements has been waived pursuant to Article 11.A.8.C, Exceptions to Installation of Improvements Requirement, the Final Plat or certified boundary survey, as applicable, shall not be recorded until the developer has either installed the improvements or has guarantied the installation of the improvements pursuant to the requirements of Article 11.B.4.A.6, Guarantees, below. As the final step in the review procedures to obtain development approval under this Article, the developer shall have prepared and shall submit, prior to expiration of the Technical Compliance, an application for Land Development Permit. The application for Land Development Permit shall be accompanied by the required fee and the required number, as determined by the County Engineer, of the following documents applicable to the subdivision or approved phase thereof:

....

2. Certified **Boundary** Survey

The developer of a subdivision for which the requirement to plat has been waived pursuant to this Article shall submit a check payable to the Clerk of the Circuit Court of PBC for the recordation of the <u>certified boundary</u> survey. When construction plans are not required, the certified <u>boundary</u> survey may be recorded without further review, provided, however, that the County Engineer shall review any documents submitted in compliance with Article 11.B.4.A.3, Maintenance and Use Documents.

5. Developer's Acknowledgment of Responsibility for Construction of Required Improvements

The application shall indicate whether the required improvements are to be constructed prior to recordation or after recordation of the plat or <u>certified boundary</u> survey. When the required improvements are to be constructed after recordation, the Developer shall submit a statement acknowledging responsibility for completion of said required improvements. The statement shall be in the form contained in the latest version of the Land Development Forms Manual and shall be executed by all owners shown on the applicable final plat. The statement shall be accompanied by a guaranty for completion of required improvements, pursuant to Article 11.E.1.A, Minimum Required Improvements for All Subdivisions. Said guaranty shall meet the applicable requirements of Article 11.B.4.A.6, Guarantees.

•••

.

Part 8. ULDC Art. 11.B.7.C, Land Development Permit Application Submittal [Related to Certified Survey], (page 22 of 47), is hereby amended as follows:

CHAPTER B SUBDIVISION REQUIREMENTS

Section 7 Construction of Required Improvements

C. Completion Prior to Plat Recordation

When the developer elects to complete required improvements prior to recording of the final plat or certified <u>boundary</u> survey, the following procedures shall apply, as applicable.

2. When the County Engineer finds that the certified <u>boundary</u> survey and completion of the required improvements are in compliance with all requirements of this Article, he shall cause the certified <u>boundary</u> survey to be recorded in the Office of the Clerk of the Circuit Court.

Part 9. ULDC Art. 11.B.9, Requirements for Certified Survey (page 26 of 47), is hereby amended as follows:

CHAPTER B SUBDIVISION REQUIREMENTS

Section 9 Requirements for Certified Boundary Survey

A. General

The County Engineer shall adopt and amend, from time to time, the criteria for the certified boundary survey. At a minimum, the certified boundary survey shall meet the requirements for boundary surveys established by the Minimum Technical Standards set forth by the Florida Board of Professional Surveyors and Mappers in Chapter 61G17-6, F.A.C. Chapter 5J-17.050-.052, F.A.C., pursuant to F.S. §472.027.

B. Alternatives

The County Engineer shall reserve the right to require a certified sketch and legal description in lieu of a certified <u>boundary</u> survey. The certified sketch and legal description shall meet the requirements for certified sketches and descriptions set forth by <u>Chapter 61G17-6</u>, <u>F.A.C.</u>

Notes:

<u>Underlined</u> indicates <u>new</u> text. If being relocated destination is noted in bolded brackets [Relocated to:]. <u>Stricken</u> indicates text to be <u>deleted</u>.

ARTICLE 11 – SUBDIVISION, PLATTING AND REQUIRED IMPROVEMENTS SUMMARY OF AMENDMENTS

<u>Chapter 5J-17.050-.052, F.A.C.</u>, pursuant to F.S. § 472.027, as amended, and the PBC Description Checklist pursuant to policies and procedures established by the County Engineer and made available to the public.

C. Recordation

The certified <u>boundary</u> survey or sketch and legal description shall not require approval of the Board prior to recordation.

Part 10. ULDC Art. 11.D.1.A, Preliminary Plat, (page 27 of 47), is hereby amended as follows:

CHAPTER D PLATTING

Section 1 Requirements for the Preliminary and Final Plat

A. Preliminary Plat

The preliminary plat shall meet the requirements of the Final Plat, except that it shall be submitted without the required signatures and seals. It may also be submitted without maintenance and use covenants, condominium documents, deeds, or other legal documents not related to the boundary survey or engineering design of the project.

Part 11. ULDC Art. 11.E.1.A, Minimum Required Improvements for All Subdivisions, (page 32 of 47), is hereby amended as follows:

CHAPTER E REQUIRED IMPROVEMENTS

Section 1 Required Improvements

A. Minimum Required Improvements for All Subdivisions

Except when waived pursuant to Article 11.A.8.C, Exceptions to Installation of Improvements Requirement, the improvements set out herein shall be the minimum required improvements for all subdivisions in order to provide the physical improvements necessary to implement certain performance standards, objectives and policies of the Capital Improvements Element and other elements of the Plan. These required improvements shall be installed prior to recordation of the corresponding plat or certified boundary survey unless the developer furnishes a guaranty assuring their installation in accordance with the provisions of this Article. Except as provided in this Section, the cost of all required improvements shall be guaranteed.

<u>Underlined</u> indicates <u>new</u> text. If being relocated destination is noted in bolded brackets [Relocated to:]. <u>Stricken</u> indicates text to be <u>deleted</u>.

ARTICLE 12 – TRAFFIC PERFORMANCE STANDARDS SUMMARY OF AMENDMENTS

2		LDC Art. 1.I.2.C.110, CRALLS [Related to Definitions] (page 49 of 114), is hereby nended as follows:
4	CHAPTER I	DEFINITIONS & ACRONYMS
5	Section 2	Definitions
6 7 8 9	110. C	defined herein or referenced Article shall have the following meanings: RALLS - constrained roadway at a lower LOS - a Major Thoroughfare on which a lower DS is set pursuant to Art. 12. Constrained Facilities, herein.
10 11 12		LDC Art. 1.I.2.P.92, Project to Provide Affordable Housing [Related to Definitions] age 83 of 114), is hereby deleted as follows:
13	CHAPTER I	DEFINITIONS & ACRONYMS
14	Section 2	Definitions
15 16 17 18 19 20 21 22 23 24	9 <u>2. Pr th</u> a. b.	s defined herein or referenced Article shall have the following meanings: reject to Provide Affordable Housing - for the purposes of Art. 12, a Project eligible for e special applicability in Art.12.G, Affordable Housing, pursuant to either: BCC determination, upon the recommendation of the Commission on Affordable Housing, both based upon the criteria developed by the Commission on Affordable Housing and adopted by ordinance of the BCC; or Art.12.G.1, Applicability, of this Section. Imber Accordingly]
25 26 27	St	LDC Art. 5.G.1.E.2.a, WHP Special Methodologies [Related to Traffic Performance andards Mitigation under Workforce Housing Program (WHP) Incentives] (page 64 of 1), is hereby amended as follows:
28	CHAPTER G	DENSITY BONUS PROGRAMS
29	Section 1	Workforce Housing Program (WHP)
30 31 32 33 34 35 36 37 38	2. Tr	Incentives raffic Performance Standards Mitigation WHP Special Methodologies TPS mitigation shall be permitted for WHP projects in accordance with Art. 12.G.6, Workforce Housing County Comprehensive Plan Transportation Element Policy 1.2-d (4). [Ord. 2006-055]
39 40 41	St	LDC Art. 5.G.2.D.2.a, AHP Special Methodologies [Related to Traffic Performance andards Mitigation under Affordable Housing Program (AHP) Incentives] (page 71 of 0), is hereby amended as follows:
42	CHAPTER G	DENSITY BONUS PROGRAMS
43	Section 2	Affordable Housing Program (AHP)
44 45 46 47 48 49 50 51 52 53	 2. Tr	
54		(This space intentionally left blank)

Notes:

55

<u>Underlined</u> indicates <u>new</u> text. If being relocated destination is noted in bolded brackets [Relocated to:]. <u>Stricken</u> indicates text to be <u>deleted</u>.

Italicized indicates text to be relocated. Source is noted in bolded brackets [Relocated from:].

.... A series of four bolded ellipses indicates language omitted to save space.

ARTICLE 12 – TRAFFIC PERFORMANCE STANDARDS SUMMARY OF AMENDMENTS

1		
2	Part 5.	ULDC Art. 12.A.3.B, Credits Against Project Traffic [Related to Credit Against Project
3		Traffic for Previously Approved or Captured Nonresidential Projects] (page 10 of 60), is
4		hereby amended as follows:
5	CHAPTER	A GENERAL
Ü		A VENERAL
6	Section 3	Applicability
7	B. Cre	edits Against Project Traffic
8		
9	3.	A Project shall be eligible for a 100 percent credit against Project Traffic if the Previously
10		Approved or Previously Captured non-residential Project has received CO for interior tenant
11		improvements for at least 80 percent of the gross leasable area for more than five years or
12		the Previously Approved or Previously Captured residential Project has received building
13		permits for 80 percent of the units as set forth in the master plan or site plan as applicable.
14		[Ord. 2007-013]
15		[6.4.200.0.0]
16		
17		
18	Part 6.	ULDC Art. 12.A.3.C.7, Exceptions [Related to Non-applicability] (page 11 of 61), is
19	i dit oi	hereby amended as follows:
.0		nordy amonada ad renewe.
20	CHAPTER	A GENERAL
24	Coation 2	Applicability
21	Section 3	Applicability
22	C. No	n-Applicability
23		Exceptions
24	_	The standards of this Article shall not apply to Site Specific Development Orders for the
25		Coastal Residential use as set forth in Article 12.I, COASTAL RESIDENTIAL EXCEPTION,
26		the small 100 percent very low and low-income housing Project as set forth in Article 12.G,
27		AFFORDABLE HOUSING and the special events, as set forth in Article 12.A.3.C.4, Special
28		Events.
29		Evente.
30	••••	
31		
32	Part 7.	ULDC Art. 12.B.2.A.1, Part One - Intersections [Related to the Nearest Point of Entry or
33	· art / ·	Exit from the Project's Accessed Link] (pages 13 of 61), is hereby amended as follows:
34	CHAPTER	B STANDARD
35	Section 2	Project Buildout/Five Year Standard
		·
36	A. Bui	ildout Test - Test 1- Part One and Two
37		
38	1.	Part One – Intersections
39		····
40		a. The following major intersections shall be analyzed: [Ord. 2007-013]
41		1) The Major Intersections in each direction nearest to the point at which the Project's
42		Traffic enters each Project Accessed Link, and where the Project Traffic entering and
43		or exiting the intersection from/to the Project Accessed Link is significant. The
44		intersections analyzed shall not exceed two intersections per Project Accessed Link.
45		[Ord. 2007-013]
46		
47		
48	_	
49	Part 8.	ULDC Art. 12.B.2.A.1, Part One - Intersections [Related to Signalized Intersections]
50		(pages 13 of 61), is hereby amended as follows:
51	CHAPTER	B STANDARD
52	Section 2	Project Buildout/Five Year Standard
53	A. Bui	ildout Test - Test 1- Part One and Two

Notes:

54 55

> <u>Underlined</u> indicates <u>new</u> text. If being relocated destination is noted in bolded brackets [Relocated to:]. <u>Stricken</u> indicates text to be <u>deleted</u>.

No Project shall be approved for Site Specific Development Order unless it can be shown to

satisfy the requirement of Parts One and Two of Test 1 as outlined below. [Ord. 2009-040]

Italicized indicates text to be relocated. Source is noted in bolded brackets [Relocated from:].

.... A series of four bolded ellipses indicates language omitted to save space.

1. Part One - Intersections

ARTICLE 12 – TRAFFIC PERFORMANCE STANDARDS SUMMARY OF AMENDMENTS

1
2
3
4
5
6
7
8

b. For signalized intersections that are not part of the SIS, SIS Connectors, FIHS, or TRIP funded facilities, or grade-separated interchanges, analyze the Major Intersections using the Highway Capacity Manual (HCM) 1985 Planning Methodology (CMA). In the event that one or more intersections exceed the Critical Volume threshold identified in Table 12.B.2.C-2 1B, are grade-separated interchanges, or the intersections are part of the SIS, SIS Connectors, FIHS, or TRIP funded facilities, the applicant shall conduct the intersection analysis of those intersections using the HCM Operational Analysis using the most recent version of the HCM. [Ord. 2007-013] [Ord. 2009-040]

10 11 12

13

15

16

17

18 19

20

21 22

23 24

25

26

27 28

29 30

31

32

33

34

35 36

37 38

39

40 41

42 43

44

45

46

9

Part 9. ULDC Art. 12.C.1.C.4, Background Traffic (pages 25 of 61), is hereby amended as follows:

14

CHAPTER C TRAFFIC IMPACT STUDIES

Section 1 Traffic Impact Studies

C. Traffic Volume Components

The traffic impact study shall address the Total Traffic volumes at the Project Buildout Year and the Five Year Analysis Period as outlined for Test 1 and Test 2. [Ord. 2006-043] [Ord. 2007-013]

4. Background Traffic

a. General

Existing traffic volumes will likely change during the Buildout Period of the proposed Project and during the five-year Test 2 analysis period. The traffic study must account for this change in traffic based on Background Traffic during the Buildout Period of the proposed Project and five-year Test 2 analysis periods. The Projection of Background Traffic shall generally be based upon the information set forth in the TPS Database, and shall be established in accordance with the requirements set forth in this Article and accepted engineering principles. It is recognized that errors and omissions may occur in the TPS Database which may need to be accounted for in a traffic study. The traffic study shall be amended to include any correction of errors or omissions in the TPS database, so long as either the engineer preparing the traffic study or the County notifies the other party within thirty (30) days of the initial submission of the traffic study and the error or omission should have been included in the database prior to the date of the initial submission of the traffic study. This change in traffic shall be shown as it relates to the proposed phasing. The Projection of Background Traffic during the Buildout Period of the proposed Project and five-year Test 2 analysis period shall generally be based upon the TPS Database, and subject to the review and approval of the County Engineer, using the following criteria: [Ord. 2006-043

- 1) Historical growth shown on tables of County Engineer;
- 2) Characteristics of growth in the Radius of Development Influence;
- 3) Extent of existing, approved, and anticipated development in the Radius of Development Influence;
- 4) Types and sizes of development in the area;
- 5) Traffic circulation in the area;
- 6) Major Projects' impact;
- 7) New and assured road construction.

51

52

53

54 55

56 57

58

59

60

c. TPS Database

Using the TPS Database, all traffic from the unbuilt portion of Projects which have received a concurrency reservation prior to the County Engineer's approval of the proposed Project's traffic study which will add significant trips to any Link within the proposed Project's Radius of Development Influence during the Buildout Period of proposed Project shall be specifically accounted for in projecting Traffic for Test 1. For major intersections, the TPS Database shall specifically account for all Project Traffic volumes if at least one approach to the intersection has a Project Traffic volume greater than or equal to 1% of the adopted LOS D. No double counting of trips shall occur. For Test 2, only the traffic generated from the unbuilt portions of the Projects as set forth above which are projected to be built during the Five-Year Analysis Period shall be considered. [Ord. 2005-002] [Ord. 2006-043] [Ord. 2009-040]

Notes:

<u>Underlined</u> indicates <u>new</u> text. If being relocated destination is noted in bolded brackets [Relocated to:]. <u>Stricken</u> indicates text to be <u>deleted</u>.

Italicized indicates text to be relocated. Source is noted in bolded brackets [Relocated from:].

.... A series of four bolded ellipses indicates language omitted to save space.

BCC Adoption Hearing

ARTICLE 12 – TRAFFIC PERFORMANCE STANDARDS SUMMARY OF AMENDMENTS

2 Part 10. ULDC Art. 12.F.1, Board (pages 28 of 61), is hereby amended as follows:

3 CHAPTER F APPEALS

4 Section 1 Board

Except as specifically provided in this Article, appeals from the decisions of the County Engineer or Municipal Engineer, and from all traffic engineering decisions made pursuant to this Article, shall be taken to the TPSAB. Appeals may be brought by the Applicant, any Municipality within the Project's Radius of Development Influence, and the County. The TPSAB shall consist of the Director of the MPO, a professional traffic engineer employed by a municipality as a traffic engineer, a professional traffic engineer employed by another Florida County, a professional traffic engineer employed by the FDOT, District IV, and a professional traffic engineer who generally represents developers. Any individual serving on the TPSAB shall not be a person who participated in the decision being appealed, or who works for or is retained by a party to the appeal or a person who would be directly affected by the matter being appealed or the Proposed Project to which the appeal relates.

Part 11. ULDC Art. 12.G, Affordable Housing (pages 29-32 of 61), is hereby deleted as follows:

CHAPTER G AFFORDABLE HOUSING

Section 1 Applicability

A. Applicability

This Chapter applies to "Projects to Provide Affordable Housing." Income limits for purposes of this shall be as set forth in the Plan, Housing Element, using the median income as established by the U.S. Department of Housing and Urban Development, Subsection 8 Income Guidelines, West Palm Beach - Boca Raton - Delray Beach, Florida.

B. Definition

Affordable housing shall be that housing where mortgage payments, taxes, insurance, and utilities on owner-occupied housing; and contract-rent and utilities on renter-occupied; is less than or equal to 30 percent of the applicable Adjusted Gross Income as described in the preceding paragraph.

Section 2 Eligibility

In order to be eligible for Traffic Concurrency Relief under this Section, a Project must provide one of the following:

- A. Mixed housing which enhances or balances the proportions of very low and low income and market-rate housing within the surrounding area as designated by a sector. A sector is defined in the Supporting Document of Transportation Element of the Plan and is provided here for convenience. A sector is "...a geographic area that shall include and be relative to the size and location of the proposed development. It shall consist of one or more neighborhoods that contain a school, an integrated network of residential and collector streets bounded by arterial roads, civic uses, and localized shopping and employment opportunities. The sector will include a minimum of one census tract but shall not extend beyond important physical boundaries which may include a major arterial roadway or wildlife refuge." [Ord. 2005 002]
- B. Meet the requirements of Art. 5.G.1. Workforce Housing Program and Section 6, below. [Ord. 2005 002]
 - 1. A mixed housing Project shall not exacerbate an existing imbalance of very low/low income housing opportunities within the sector of the proposed development, but shall achieve an economic balance of households, as measured by household income, within a designated sector and shall promote the following ranges of housing opportunities:

Table 12.G.2-11 - Ranges of Housing Opportunities

Table 12.0.2 11 Ranges of Housing	opportunitico
Very low (up to 50 percent of the median)	10 - 40 percent
Low (from 50 percent to 80 percent of the median)	10 - 40 percent
Moderate (from 80 percent to 120 percent of the median)	20 - 70 percent
Middle (from 120 percent to 150 percent of the median)	10 - 20 percent
High (over 150 percent of the median)	05 - 30 percent
[Ord. 2005-002]	

Notes:

<u>Underlined</u> indicates <u>new</u> text. If being relocated destination is noted in bolded brackets [Relocated to:]. <u>Stricken</u> indicates text to be <u>deleted</u>.

Italicized indicates text to be relocated. Source is noted in bolded brackets [Relocated from:].

.... A series of four bolded ellipses indicates language omitted to save space.

BCC Adoption Hearing

A. Submittal

An application shall be submitted, in duplicate, to the Planning Division to be considered for traffic concurrency under this Special Methodologies Section. The form of this application shall be prepared by the Planning Division, in coordination with the Commission on Affordable Housing.

1. The application shall be reviewed for sufficiency by the Planning Division, and the applicant shall be notified of any deficiencies within five working days of receipt of the application. Further processing of the application shall be suspended until the required items and information are provided.

B. Review

The complete application shall be reviewed by both the Planning Division and the Commission on Affordable Housing staff who shall determine if a Project qualifies as either a 100 percent very low and low Housing Project or a Mixed Housing Project.

- 1. When determining whether a Project qualifies as a Mixed Housing Project, the staff shall consider the following factors:
 - a. Whether or not the Project complies with, at least, the minimum standards for a development of its size as identified in the traffic performance standards exemption criteria in the Transportation Element Policy 1.2-b of the Plan. This involves scoring a minimum number of points awarded relative to the Project's size and development characteristics meeting certain performance standards, these standards include affordability, accessibility, quality of design, resource protection, environmental quality, neighborhood compatibility, safety, pedestrian and vehicular circulation, parking, open space, parks and landscaping.
 - b. Whether the Project furthers the balance of housing opportunities within a sector by providing units which meet the minimum required housing in the very low, low and moderate categories determined by the existing percentage of very low, low and moderate income housing in that sector. The following table shows the proportions of households as described by income:
- 2. When determining whether a Project qualifies as a Workforce Housing Project, the staff shall meet the requirements of Art. 5.G.1. Workforce Housing Program—and Section 6, below. [Ord. 2005 002]

Table 12.G.3.B - 12 - Proportions of Households as Described by Income

Income	Percent of Affordable Housing Existing Within a							
Category		Sector and Minimum Very Low and Low Housing Required *,**						
Very Low And Low	Existing	Under 20 percent	20-40 percent	40-50 percent	Over 50 percent			
	Required	40 percent	30 percent	20 percent	10 percent			
	Percent of Moderate Income Housing Existing Within a Sector and Minimum Moderate Housin Required							
Moderate and	Existing	Under 20 percent	20-60 percent	Above 60 percent				
Above	Required	20 percent	10 percent	0 percent				
[Ord 2005 -	[Ord 2005 - 002]							

[[]Ord. 2005 – 002]

Note: The Commission of Affordable Housing, in conjunction with the Planning Division, shall identify and periodically update the criteria to be used for evaluating the appropriate mix of very low, low, and other housing in a Project that is to be reviewed for compliance with the Special Methodologies provisions. Upon request, this information shall be made available to an applicant.

Section 4 Approval

- A. In the event the Project is found to qualify as a Mixed Housing Project, the Planning Director shall notify the County Traffic Engineer that this Project need not meet the LOS Standards if the Project Traffic is less than or equal to three percent of the Average Daily Traffic LOS D Standard on any Link; provided however, that the cumulative traffic from Mixed Housing Projects on any Link does not exceed three percent of Adopted LOS D Standard. [Ord. 2005 002]
- B. The relief provided under this special Methodology Section shall be considered in determining whether or not there are adequate road facilities for this Project in accordance with this Code. In the event that is a determination of sufficiency, any Concurrency reservation issued by the Zoning Director for the Project must include a condition prohibiting the issuance of a Development Order until a covenant is recorded in the Public Records of PBC as outlined in the paragraph below. [Ord. 2005 002]

Notes:

<u>Underlined</u> indicates <u>new</u> text. If being relocated destination is noted in bolded brackets [Relocated to:]. <u>Stricken</u> indicates text to be <u>deleted</u>.

Italicized indicates text to be relocated. Source is noted in bolded brackets [Relocated from:]. A series of four bolded ellipses indicates language omitted to save space.

BCC Adoption Hearing

August 29, 2011

^{*} The distribution of very low and/or low required in a Project is 50 percent of each type of housing with the exception of Projects with only owner-occupied units which shall be required only to provide low income units. These Projects may fulfill the minimum requirement of very low and low-income units with the provision of all low income units.

^{**} Minimum percentages as applied to a number of units to be constructed will be rounded down to the nearest whole unit number or one unit, whichever is greater.

ARTICLE 12 – TRAFFIC PERFORMANCE STANDARDS SUMMARY OF AMENDMENTS

C. The applicant shall prepare a covenant approved by the Commission on Affordable Housing, determined to be legally sufficient by the County Attorney. The covenant, to be recorded in the public records of PBC, shall guarantee, for a period of at least ten years for single family housing and 20 years for multi-family housing rental units, how the affordability shall be maintained for units required to be very low and moderate income (pursuant to income categories and definitions of the Plan, Housing Element). The period of time these units will remain affordable shall commence from the date of the issuance of the final CO for the first required affordable unit built in the Project. The covenant shall be recorded in the Public Records of the Clerk of the Court for PBC prior to final DRO approval of the site plan. For a mixed housing project located within a municipality the covenant shall be recorded in the Public Records of the Clerk of the Circuit Court for PBC prior to the issuance of any building permit by the municipality. [Ord. 2005 – 002]

Section 5 Municipal and Department Coordination

- A. In the event that a Project being proposed is in part or wholly within a municipality, the Planning Director shall provide the appropriate officials of the city with the conditions upon which the Project is to receive traffic concurrency. The Planning Division shall coordinate with the municipal staff to ensure that the issuance of certificates of occupancy for the required housing complies with the covenanted requirements and conditions.
- B. The Traffic Division shall be responsible for monitoring the exempted traffic under the Special Methodologies for the LOS standard for Links impacted by the specific type, i.e. for mixed housing developments. The respective limit is three percent for any impacted Link on the PBCs thoroughfare network. The Traffic Engineer shall determine whether the Project traffic, when added to all other existing approved Projects' traffic exempted under the Special Methodologies procedures, exceeds the limits for exempted volume for the mixed housing development. [Ord. 2005 0021
- C. The Traffic Engineer shall inform the Planning Director, prior to the certification of the Project at the DRO, when a Special Methodologies application has been approved for the traffic exemption from the applicable LOS standard. The Planning Director shall include this information in the review of an application for development certification at the DRO for a Project to be built in unincorporated PBC.
- D. The Commission of Affordable Housing shall monitor the Project for compliance with the required covenant.

Section 6 Workforce Housing and Affordable Housing

A. Workforce Housing Program (WHP)

TE Policy 1.2-b of the Plan allows special methodologies to be applied for WHP projects. The projects net trips associated with the non-WHP units attributable to the standard density and all non-residential land uses shall be subject to the 1% of adopted level-of-service (including Florida Strategic Inter-modal System [SIS]). The project's net trips associated with all remaining residential units of the project (including WHP units) shall be subject to a 5% of adopted level-of-service significance level in determining compliance with TPS. To address any adverse impacts on SIS facilities, any development significantly impacting SIS facilities shall be required to address their full impacts on the SIS facilities. [Ord. 2005 – 002] [Ord. 2006-055] [Ord. 2010-0051]

B. Affordable Housing Program (AHP)

TE Policy 1.2-b of the Plan allows special methodologies to be applied for AHP projects. The project's net trips associated with the units attributable to the standard density and all non residential land uses shall be subject to the 1% of adopted level-of-service significance level. The project's net trips associated with the entire project (including any bonus density units) shall be subject to the 5% adopted level-of-service significance level in determining compliance with the Traffic Performance Standards. To address any adverse impacts on SIS facilities, any development significantly impacting SIS facilities shall be required to address their full impacts on the SIS facilities. [Ord. 2010-005]

(This space intentionally left blank)

Notes:

<u>Underlined</u> indicates <u>new</u> text. If being relocated destination is noted in bolded brackets [Relocated to:]. <u>Stricken</u> indicates text to be <u>deleted</u>.

ARTICLE 12 – TRAFFIC PERFORMANCE STANDARDS SUMMARY OF AMENDMENTS

Part 12. ULDC Art. 12.H, Constrained Facilities (pages 33 - 34 of 61 and Exhibit D of Ordinance 2011-001), is hereby amended as follows:

3 CHAPTER HG CONSTRAINED FACILITIES

Section 1 Purpose and Intent

4

5

6

7

8

9 10

11 12

13

14

15 16 17

18

19

20

21 22

23

24

25

26

27

28

29

30 31

32

33

34

35

36

37 38

39

40

41

42

43

44

45

46

47

48

49 50

51

52

53

54 55

56

57

58

59

60

61

62

It is recognized by the BCC that some Links and Major Intersections are not planned to be widened to width, laneage, or geometrics that can accommodate Traffic from the density/intensity and location of land uses at the Generally-Adopted LOS. The BCC may determine that additional traffic impacts from new development should be permitted on these Constrained Links and Major Intersections which are improved (or presumed to be improved under Test 2) to their ultimate width, laneage, and geometrics as contemplated by the Thoroughfare R-O-W Protection Identification Map, are, by definition, Constrained Facilities. Which of those Constrained Facilities cannot accommodate future Development at the Generally Adopted LOS, and what should be done to remedy the situation, requires thorough study, comprehensive data, and close scrutiny of the various policies involved. Future Roadway System by Number of Lanes Map, and/or MPO Cost Feasible Long-Range Plan. In some cases, the BCC may designate a Link or Major Intersection as a temporary CRALLS in order to allow development to occur prior to a planned roadway improvement project. When the BCC makes a determination that a reduced LOS is appropriate on a Constrained Facility, it shall be designated a Constrained Roadway at Lower Level of Service (CRALLS). A County amendment to consider a CRALLS designation will rely upon, as appropriate, the data and analysis provided by the local government requesting the CRALLS designation. This Section is intended to ensure thorough review of application for a CRALLS. It is declared to be the minimum review and procedure necessary establishes the procedures by which a proposed CRALLS amendment is reviewed in order to ensure an appropriate level of review.

Section 2 Procedure

A. General

Constrained Facilities shall not automatically receive a reduced LOS. Determinations of whether a reduced LOS shall be set on a Constrained Facility, and what that LOS should be, shall be made by the BCC as part of a text amendment to the Transportation Element of the Comprehensive Plan. The BCC may adopt a reduced LOS and shall specifically establish the LOS on the Constrained Facility, if reduced. The CRALLS may be available for all Project applicants to utilize, or it may be limited for use by a Project or Projects specified by the BCC. Implementation of mitigation strategies shall be a requirement for use of the CRALLS by a Project. Any proposed reduction in the LOS on a SIS or FIHS Roadway shall be reviewed and approved by the State if required by Florida law, and the applying local government shall be responsible for coordinating with and obtaining State approval that may be required.

B. Applications Letter of Intent

Local governments shall request Applications for a reduced LOS on a Constrained Facility shall be made to the BCC through the Planning Director for initial review by the Planning Commission (PLC), by letter of intent up to 60 days and no later than 30 days prior to the window closing date for the applicable amendment Round. At least ten days prior to delivering the letter of intent, the local government shall provide written notice to the County Commissioner for the Commission District in which the Facility is located. Proof of such written notice provided to the District Commissioner, and the letter of intent, shall be delivered to the County Engineer and Planning Director and shall contain supporting containing such information relating to the Determination eCriteria of this Section as the PLC requires. The application shall be forwarded to all affected Local Governments, the County Engineer, the FDOT, District IV, in the case of State Highways, and the MPO. The MPO shall review the proposal for technical traffic engineering purposes and consistency with its adopted plan. The advice of the MPO shall be considered by the PLC and the BCC when considering an application for a reduced LOS. The application shall propose the reduced LOS sought for Test 1 and/or Test 2. It need not be an entire range. The level of data and study needed for existing and Future Land Use to review an application for a CRALLS designation shall be determined in the pre-application conference. The decision shall be made by the County Engineer based upon the Major Thoroughfare Links and Major Intersections involved, (whether they are or will be collectors, minor arterials, or principal arterials), the extent of the proposed lowering of the LOS, the size of the area affected, the extent to which the affected area is built out to its ultimate FLU, and the amount and quality of existing data and planning. [Relocated to new 12.G.2.D, Amendment Review] Upon receiving the letter of intent, the Planning Director shall schedule a Pre-Application Conference prior to the Planning Commission meeting at which initiations for the next Comprehensive Plan Amendment Round will be discussed

C. Pre-application Conference

The applying Local Government shall contact the Planning Director prior to making application, notifying the Director of the Local Government's intent to make application under this Article

Notes:

<u>Underlined</u> indicates <u>new</u> text. If being relocated destination is noted in bolded brackets [Relocated to:]. Stricken indicates text to be deleted.

Italicized indicates text to be relocated. Source is noted in bolded brackets [Relocated from:].

.... A series of four bolded ellipses indicates language omitted to save space.

ARTICLE 12 – TRAFFIC PERFORMANCE STANDARDS SUMMARY OF AMENDMENTS

12.H.2.B, Applications. The Director shall set a pre-application conference prior to accepting an application. The conference shall include rRepresentatives from the following agencies shall be invited to attend the Pre-Application Conference: of the: (1) Local Government making application; (2) County including the Planning Division and County Engineering; (3) FDOT, District IV; (4) Treasure Coast Regional Planning Council; and (5) MPO; and, (6) Other Impacted Local Governments as determined by the County Engineer. Other interested governmental agencies may also attend the Pre-Application Conference at their option. The purpose of the preapplication conference shall be to identify the issues for consideration, the likely impact of the proposal, the assumptions and changes made in socio-economic data (including justification for such), the application requirements (including which should be waived, if any), and to coordinate review. The level of data and study needed for existing and FLU, and the proposed CRALLS, to review the proposed application shall be determined in the pre-application conference. The decision shall be made by the County Engineer based upon the magnitude of the proposed CRALLS, the difference from existing and FLU, the extent of the proposed lowering of the LOS, the amount and quality of existing data and planning, the size of the area affected, the extent to which the affected area is built out, and the Major Thoroughfare Links and Major Intersections involved (whether they are or will be collectors, minor arterials, or principal arterials).

D. Amendment Review

Within 30 days after BCC initiation, the applying Local Government shall, unless it has already done so, submit a complete CRALLS application, including data and analysis which addresses the Determination Criteria listed herein. The level of data and study needed for existing and Future Land Use to review an application for a CRALLS designation shall be determined in the pre-application conference. The decision shall be made by the County Engineer based upon the Major Thoroughfare Links and Major Intersections involved, (whether they are or will be collectors, minor arterials, or principal arterials), the extent of the proposed lowering of the LOS, the size of the area affected, the extent to which the affected area is built out to its ultimate FLU, and the amount and quality of existing data and planning. The application shall be forwarded to all affected Local Governments, the County Engineer, the FDOT, District IV, in the case of State Highways, and the MPO for review. The advice of the MPO shall be considered by the PLC and the BCC when considering an application for a reduced LOS. [Relocated from 12.H.2.B, Applications]

Section 3 Determination Criteria

In determining whether a Constrained Facility shall have a reduced LOS and, if so, what that LOS should be, and any conditions that shall be imposed, the applicant, the MPO, PLC, and the BCC shall consider the following public policy criteria: The Application and Amendment staff report shall include an analysis of the proposed CRALLS against these criteria: [Ord. 2011-001]

A. Cause of the constraint; e.g., whether the lineage_laneage or geometrics are insufficient to accommodate Projected traffic as a result of concerns relating to physical limitations, fiscal limitations, environmental areas, aesthetics, historically significant development, or the character-of-area or neighborhood and the impact of adding lanes or changing the geometrics on such concerns.

concerns.

L. A description of mitigation measures required to be implemented by the Project(s) that would benefit from the proposed CRALLS. These include vehicular and non-vehicular travel options to alleviate traffic congestion that is anticipated to result from exceedance of the adopted LOS on the CRALLS Link or Major Intersection.

Section 4 Determination

The BCC may adopt a reduced LOS and shall specifically establish the LOS on the Constrained Link, if reduced. When the BCC makes a determination that a reduced LOS is appropriate on a Constrained Facility, it shall be designated a CRALLS. The Plan shall be modified to set this LOS. A reduced LOS need not necessarily be a whole range; it may be a portion of a range. Any proposed reduction in the LOS on a State Constrained Facility shall be coordinated with and approved by the State in accordance with Florida law.

It is recognized that detailed and comprehensive transportation planning has not yet been completed for all of PBC. This transportation planning will involve balancing the transportation system to the land use as to density/intensity and location. This balancing will involve, in part, adjusting the levels of service on the Major Thoroughfare system. It will be achieved through the work of the MPO's work in updating the Model, and improving the data. Theoretically, once this balancing is completed, the need for CRALLS would not be necessary, unless amendments to land uses are made, or R-O-W widths or lanes are reduced. Accordingly, once the system is balanced through the work on the Model and data, the criteria shall be revisited to ensure that the criteria take into account this balancing.

Section 5 Application to Modify or Eliminate Adopted Link or Intersection

Notes:

<u>Underlined</u> indicates <u>new</u> text. If being relocated destination is noted in bolded brackets [Relocated to:]. Stricken indicates text to be deleted.

ARTICLE 12 – TRAFFIC PERFORMANCE STANDARDS SUMMARY OF AMENDMENTS

A. Who May Apply

Only a Local Government may apply to the BCC to amend the adopted width, proposed geometrics, or number of lanes of, or to eliminate a Link or Major Intersection improvements.

B. Contents

1

2

3

4

5

6

7

8

9

10

11 12

13

14

15

16

17

18

19

20 21

22

23 24

25 26

27

28

29

30

31

32 33

34

35

36

37 38

39 40

41

42

43

44 45

46 47

48 49

50

51 52

53

54

55 56

57 58 59

60

The application shall contain a detailed and comprehensive traffic evaluation of all affected Links and Major Intersections, taking into account existing, committed, and FLU development.

C. Criteria

The following criteria shall be considered by the BCC in considering whether a Link's lanes, proposed geometrics, a Major Intersection's proposed geometrics or the R-O-W width adopted in the Plan should be amended or a Link should be eliminated:

- 1. Whether improvements are proposed to the Link or Major Intersection under consideration.
- 2. Whether improvements are proposed to reliever Links or Major Intersections and the extent that such a reliever would impact traffic on the Link under consideration.
- 3. The physical characteristics of the property adjacent to the Link or Major Intersection under consideration.
- 4. The character of the area businesses or neighborhood adjacent to the Link or Major Intersection under consideration, and the extent of impact on such.
- 5. The Projected cost of adding additional capacity to the Link or Major Intersection, or reliever facilities and the amount of capacity that would be added.
- 6. The existing and Projected volume-to-capacity of the Link and the surrounding Major Thoroughfares before and after the proposed modification.
- 7. The Projected revenue for improving the Major Thoroughfare system and the likely priority of various improvements to the Major Thoroughfare system.
- 8. Environmental character and the extent of impact on such.
- 9. Historical significance and the extent of impact on such.
- 10. Aesthetics and the extent of impact on such.
- 11. Amount of existing R-O-W, and cost to obtain additional R-O-W.
- 12. Impact on the provision of other public facilities.

D. Procedure/Extraordinary Vote

- When an application is made to eliminate a Link, narrow the adopted width of a Link, modify the proposed geometrics of a Link, or Major Intersection, in a manner that would reduce capacity, or reduce the number of lanes in the Plan, and that elimination, narrowing, modification, or reduction would materially impede: (1) the ability to achieve the Adopted LOS on the particular Link or Major Intersection, or the Major Thoroughfare system; or (2) the ability of Local Governments to allow Development consistent with their FLU Elements of their plans; the BCC shall require a review and determination of whether a reduced LOS (CRALLS designation) should be set on the Link or other Links before the BCC's eliminating the Link, narrowing the R-O-W width, modifying the proposed geometrics, or reducing the number of lanes. In such a case, eliminating the Link, narrowing the width or reducing the number of lanes shall require a majority-plus-one vote of the members of the BCC. No elimination of the Link, narrowing of the width, or modifying of the proposed geometrics in a manner that would reduce capacity, or reducing the number of lanes on a Link shall be effected until any necessary adjustments are made to: (1) the Major Thoroughfare system (including capacity improvements or lower the levels of service, as appropriate); (2) or the land uses have been made to accommodate the elimination, narrowing, modification, or
- 2. If it is clear that no impediment to: (1) achieving the adopted LOS; or (2) Local Governments' allowing Development consistent with the FLUE of their plans would result, the BCC may, by a majority vote of its members narrow the adopted width, modify the proposed geometrics of a Link, or Major Intersection, or reduce the number of lanes in the Plan without PLC review. Nothing herein shall require CRALLS review, application to the PLC, or notice to any Local Government for minor modifications to the proposed Major Thoroughfare system which do not reduce capacity of the Link, Major Intersection, or Major Thoroughfare System. Nothing herein shall require PLC review for waivers of expanded intersection requirements or R-O-W protection pursuant to Policy 2-d of the Transportation Element of the Plan. [Ord. 2011-001]

[Relocated to new Art. 12.H, Modification or Elimination of Link or Intersection]

Part 13. ULDC Art. 12, Traffic Performance Standards (pages 35 of 61), is hereby amended as follows:

61 CHAPTER H MODIFICATION OR ELIMINATION OF LINK OR INTERSECTION

62 Section 1 Application to Modify or Eliminate Adopted Link or Intersection

Notes:

<u>Underlined</u> indicates <u>new</u> text. If being relocated destination is noted in bolded brackets [Relocated to:]. Stricken indicates text to be deleted.

Italicized indicates text to be relocated. Source is noted in bolded brackets [Relocated from:].

.... A series of four bolded ellipses indicates language omitted to save space.

ARTICLE 12 – TRAFFIC PERFORMANCE STANDARDS SUMMARY OF AMENDMENTS

A. Who May Apply

Only a Local Government may apply to the BCC to amend the adopted width, proposed geometrics, or number of lanes of, or to eliminate a Link or Major Intersection improvements.

B. Contents

2

3

4

5

6

7

8

9

10

11 12

13

14

15

16 17

18 19

20

21

22

23

24

25

26

27

28

29

30

31

32 33

34

35

36 37

38

39 40

41

42

43

44

45

46

47

48 49

50

51 52

53

54

55

56 57

62 63 64 The application shall contain a detailed and comprehensive traffic evaluation of all affected Links and Major Intersections, taking into account existing, committed, and FLU development.

C. Criteria

The following criteria shall be considered by the BCC in considering whether a Link's lanes, proposed geometrics, a Major Intersection's proposed geometrics or the R-O-W width adopted in the Plan should be amended or a Link should be eliminated:

- 1. Whether improvements are proposed to the Link or Major Intersection under consideration.
- 2. Whether improvements are proposed to reliever Links or Major Intersections and the extent that such a reliever would impact traffic on the Link under consideration.
- 3. The physical characteristics of the property adjacent to the Link or Major Intersection under consideration.
- The character of the area businesses or neighborhood adjacent to the Link or Major Intersection under consideration, and the extent of impact on such.
- The Projected cost of adding additional capacity to the Link or Major Intersection, or reliever facilities and the amount of capacity that would be added.
- 6. The existing and Projected volume-to-capacity of the Link and the surrounding Major Thoroughfares before and after the proposed modification.
- 7. The Projected revenue for improving the Major Thoroughfare system and the likely priority of various improvements to the Major Thoroughfare system.
- 8. Environmental character and the extent of impact on such.
- 9. Historical significance and the extent of impact on such.
- 10. Aesthetics and the extent of impact on such.
- 11. Amount of existing R-O-W, and cost to obtain additional R-O-W.
- 12. Impact on the provision of other public facilities.

D. Procedure/Extraordinary Vote

- 1. When an application is made to eliminate a Link, narrow the adopted width of a Link, modify the proposed geometrics of a Link, or Major Intersection, in a manner that would reduce capacity, or reduce the number of lanes in the Plan, and that elimination, narrowing, modification, or reduction would materially impede: (1) the ability to achieve the Adopted LOS on the particular Link or Major Intersection, or the Major Thoroughfare system; or (2) the ability of Local Governments to allow Development consistent with their FLU Elements of their plans; the BCC shall require a review and determination of whether a reduced LOS (CRALLS designation) should be set on the Link or other Links before the BCC's eliminating the Link, narrowing the R-O-W width, modifying the proposed geometrics, or reducing the number of lanes. In such a case, eliminating the Link, narrowing the width or reducing the number of lanes shall require a majority-plus-one vote of the members of the BCC. No elimination of the Link, narrowing of the width, or modifying of the proposed geometrics in a manner that would reduce capacity, or reducing the number of lanes on a Link shall be effected until any necessary adjustments are made to: (1) the Major Thoroughfare system (including capacity improvements or lower the levels of service, as appropriate); (2) or the land uses have been made to accommodate the elimination, narrowing, modification, or reduction.
- 2. If it is clear that no impediment to: (1) achieving the adopted LOS; or (2) Local Governments' allowing Development consistent with the FLUE of their plans would result, the BCC may, by a majority vote of its members narrow the adopted width, modify the proposed geometrics of a Link, or Major Intersection, or reduce the number of lanes in the Plan without PLC review. Nothing herein shall require CRALLS review, application to the PLC, or notice to any Local Government for minor modifications to the proposed Major Thoroughfare system which do not reduce capacity of the Link, Major Intersection, or Major Thoroughfare System. Nothing herein shall require PLC review for waivers of expanded intersection requirements or R-O-W protection pursuant to Policy 2-d of the Transportation Element of the Plan. [Ord. 2011-001]

[Relocated from Art. 12.H.5, Application to Modify or Eliminate Adopted Link or Intersection, above]

(This space intentionally left blank)

Notes:

<u>Underlined</u> indicates <u>new</u> text. If being relocated destination is noted in bolded brackets [Relocated to:]. <u>Stricken</u> indicates text to be <u>deleted</u>.

ARTICLE 12 – TRAFFIC PERFORMANCE STANDARDS SUMMARY OF AMENDMENTS

Part 14. ULDC Art. 12.Q.9, Appropriation of Fair-Share Revenues (pages 60 of 61), is hereby amended as follows:

CHAPTER Q PROPORTIONATE FAIR SHARE PROGRAM

Section 9 Appropriation of Fair-Share Revenues

B. In the event a scheduled facility improvement is removed from the CIE, then the revenues collected for its construction may be applied toward the construction of another improvement within that same corridor or Impact Fee Benefit Zone that would mitigate the impacts of development pursuant to the requirements of Section 3.B.2. [Ord. 2006-043]

Notes:

<u>Underlined</u> indicates <u>new</u> text. If being relocated destination is noted in bolded brackets [Relocated to:]. <u>Stricken</u> indicates text to be <u>deleted</u>.

Italicized indicates text to be relocated. Source is noted in bolded brackets [Relocated from:]. A series of four bolded ellipses indicates language omitted to save space.

BCC Adoption Hearing

August 29, 2011

EXHIBIT H

ARTICLE 13 - IMPACT FEES SUMMARY OF AMENDMENTS

1 2 3		LDC Art. 2.G.3.J.6, Annual Report [Related to Impact Fee Review Committee] (page 72 80), is hereby amended as follows:
4	CHAPTER G	DECISION MAKING BODIES

Section 3 APPOINTED BODIES

J. Impact Fee Review Committee

6. Annual Report

The IFRC shall submit an annual report to the BCC. The form, substance and submittal date for the report shall be established by the County Administrator in a Policy and Procedure Memorandum. [Ord. 2009-040]

.

11 12 13

5

6

7

8

9

10

14

15

16

17

18 19

20

21 22

23

24 25

26 27

28 29 Part 2. ULDC Art. 13.A.6.G, Appeal (page 8 of 45), is hereby amended as follows:

CHAPTER A GENERAL

Section 6 Independent Fee Calculation Study

G. Appeal

•

- 3. At the hearing, the IFAB shall provide the applicant and the Impact Fee Coordinator an opportunity to present testimony and evidence, provided such information was part of the review before the Impact Fee Coordinator. The IFAB shall reverse the decision of the Impact Fee Coordinator only if there is substantial competent evidence in the record that the Impact Fee Coordinator erred from the standards in this Section Chapter.
- 4. Any aggrieved party, including PBC, may appeal an order of the Impact Fee Appeals Board to the Fifteenth Judicial Circuit Court of PBC. Such appeal shall not be a hearing de novo, but shall be a petition for Writ of Certiorari and the Court shall be limited to appellate review of the record created before the Board. PBC may assess a reasonable impact fee for the preparation of the record to be paid by the Petitioner in accordance with F.S. §119.07, as amended from time to time.

30 31 32

33

34

35

36

37

38

39

40 41

42

43 44 Part 3. ULDC Art. 13.A.10.B.4.a, Appeals (page 12 of 45), is hereby amended as follows:

CHAPTER A GENERAL

Section 10 Refunds

B. Procedure to Obtain Refund

4. Action by Impact Fee Coordinator

Within 45 working days after the application is determined sufficient, the Impact Fee Coordinator shall review and approve or deny the application based upon the standards in Article 13.A.10, Refunds. The decision of the Impact Fee Coordinator may be appealed pursuant to Art. 13.A.6.G, Appeal. **[Ord. 2008-015]**

a. Appeal

1) Regulation

The decision of the Impact Fee Coordinator may be appealed pursuant to Article 13.A.6.G, Appeal.

49 50 Part 4. ULDC Tables 13.B.3, Parks and Recreation Fee Schedule for Unincorporated PBC thru 13.B.3, Parks and Recreation Impact Fee Schedule for Schedule "Y" Municipalities* [Related to Fee Schedule] (pages 20 - 23 of 45), is hereby amended as follows:

Table 13.B.3-2 - Parks and Recreation Fee Schedule for Unincorporated PBC Effective 12:01 AM, 09/10/2010-10/01/2010

Land Use Type (Unit) Residential Units By Size	Persons Per Unit	Cost Per Unit	Credits	Park Impact Fee	Discount	Net Park Impact Fee

(This space intentionally left blank)

52 53 54

51

Notes:

<u>Underlined</u> indicates <u>new</u> text. If being relocated destination is noted in bolded brackets [Relocated to:]. <u>Stricken</u> indicates text to be <u>deleted</u>.

Italicized indicates text to be relocated. Source is noted in bolded brackets [Relocated from:].

.... A series of four bolded ellipses indicates language omitted to save space.

EXHIBIT H

ARTICLE 13 - IMPACT FEES SUMMARY OF AMENDMENTS

Table 13.B.3-3 Park & Recreation Impact Fee Table For Schedule "A" Municipalities* Effective 12:01 AM, 09/10/2010 10/01/2010

Land Use Type (Unit) Residential Units By Size	Persons Per Unit	Cost Per Unit	Credits	Park Impact Fee	Discount	Net Park Impact Fee

2

Table 13.B.3-4 - Parks and Recreation Impact Fee Schedule for Schedule "B" Municipalities* Effective 12:01 AM, 09/10/2010 10/01/2010

Land Use Type (Unit) Residential Units By Size	Persons Per Unit	Cost Per Unit	Credits	Park Impact Fee	Discount	Net Park Impact Fee

3

Table 13.B.3-5 - Parks and Recreation Impact Fee Schedule for Schedule "E" Municipalities* Effective Date 12:01 AM, 09/10/2010 10/01/2010

Land Use Type (Unit)	Persons	Cost		Park		Net Park
Residential Units By Size	Per Unit	Per Unit	Credits	Impact Fee	Discount	Impact Fee

Table 13.B.3-6 - Parks and Recreation Impact Fee for Schedule "F" Municipalities* Effective 12:01 AM, 09/10/2010 10/01/2010

Land Use Type (Unit)	Persons	Cost		Park		Net Park
Residential Units By Size	Per Unit	Per Unit	Credits	Impact Fee	Discount	Impact Fee

5

Table 13.B.3-7 - Parks and Recreation Impact Fee Schedule for Schedule "I" Municipality* Effective 12:01 AM, 09/10/2010-10/01/2010

Land Use Type (Unit)	Persons	Cost		Park		Net Park
Residential Units By Size	Per Unit	Per Unit	Credits	Impact Fee	Discount	Impact Fee

6

Table 13.B.3-8 - Parks and Recreation Impact Fee Schedule for Schedule "J" Municipality* Effective 12:01 AM, 09/10/2010 10/01/2010

Land Use Type (Unit)	Persons	Cost		Park		Net Park
Residential Units By Size	Per Unit	Per Unit	Credits	Impact Fee	Discount	Impact Fee

Table 13.B.3-9 - Parks and Recreation Impact Fee Schedule for Schedule "K" Municipality* Effective 12:01 AM, 09/10/2010 10/01/2010

211001110 12:01 7tm, 00/10/2010 10/10/2010								
Land Use Type (Unit)	Persons	Cost		Park		Net Park		
Residential Units By Size	Per Unit	Per Unit	Credits	Impact Fee	Discount	Impact Fee		

8

Table 13.B.3-10 - Parks and Recreation Impact Fee Schedule for Schedule "P" Municipalities* Effective 12:01 AM, 09/10/2010-10/01/2010

-		,				
Land Use Type (Unit)	Persons	Cost		Park		Net Park
Residential Units By Size	Per Unit	Per Unit	Credits	Impact Fee	Discount	Impact Fee
		1	1	1	1	

Table 13.B.3-11 - Parks and Recreation Impact Fee Schedule for Schedule "W" Municipality* Effective 12:01 AM, 09/10/2010 10/01/2010

Land Use Type (Unit) Residential Units By Size	Persons Per Unit	Cost Per Unit	Credits	Park Impact Fee	Discount	Net Park Impact Fee

10

Table 13.B.3-12 - Parks and Recreation Impact Fee Schedule for Schedule "X" Municipality* Effective 12:01 AM, 09/10/2010 10/01/2010

Land Use Type (Unit) Residential Units By Size	Persons Per Unit	Cost Per Unit	Credits	Park Impact Fee	Discount	Net Park Impact Fee

11 12 13

(This space intentionally left blank)

14 15

Notes:

<u>Underlined</u> indicates <u>new</u> text. If being relocated destination is noted in bolded brackets [Relocated to:]. Stricken indicates text to be deleted

Italicized indicates text to be relocated. Source is noted in bolded brackets [Relocated from:]. A series of four bolded ellipses indicates language omitted to save space.

BCC Adoption Hearing

EXHIBIT H

ARTICLE 13 - IMPACT FEES SUMMARY OF AMENDMENTS

Table 13.B.3-13 - Parks and Recreation Impact Fee Schedule for Schedule "Y" Municipalities* Effective 12:01 AM. 09/10/201010/01/2010

	01110 121017	1111, 007 107 1	7 . 0 <u>1 07 0 17 2 1</u>	7.0		
Land Use Type (Unit)	Persons	Cost		Park		Net Park
Residential Units By Size	Per Unit	Per Unit	Credit	Impact Fee	Discount	Impact Fee

2 3

ULDC Table 13.C.2-14, Fire Rescue Fee Schedule, (pages 26 of 45), is hereby amended Part 5. as follows:

4 5 6

Table 13.C.2-14 - Fire Rescue Fee Schedule Effective 12:01 AM, 09/10/201010/01/2010

Land Use Type (Unit) Residential Units, by Type	Calls For Service	Cost Per Unit	Credits	Fire-Rescue Impact Fee	Adjustment	Net Fire- Rescue Impact Fee

7 8 9

10

11

Part 6. ULDC Table 13.D.2-15, Library Fee Schedule, (pages 29 of 45), is hereby amended as follows:

Table 13.D.2-15 - Library Fee Schedule Effective 12:01 AM. 09/10/201010/01/2010

	Elicotive 12.	0 1 AW, 00/ 1	0/2010 <u>10/</u>	<u> </u>		
Land Use Type (Unit)	Functional	Cost		Library		Net Library
Residential Units by sq. ft	Population	Per Unit	Credits	Impact Fee Discount		Impact Fee

12 13 14

15

16

ULDC Table 13.E.2-17, Law Enforcement Patrol Fee Schedule for Unin. PBC Benefit Part 7. Zone 2, (pages 33 of 45), is hereby amended as follows:

Table 13.E.2-17 - Law Enforcement Patrol Fee Schedule for Unin. PBC Benefit Zone 2

Effective 12:01 AM, 09/10/201010/01/2010

Land Use Type (Unit) Residential units by sq. ft.	Service Calls	Cost Per Unit	Credits	Law Enforcement Impact Fee	Discount	Net Law Enforcement Impact Fee
[Ord, 2010-018]						

17 18

ULDC Table 13.F.2-18, Public Building Fee Schedule, (pages 36 of 45), is hereby Part 8. amended as follows:

19 20 21

Table 13.F.2-18 - Public Buildings Fee Schedule

Effective 12:01 AM, 09/10/2010						
Land Use Type (Unit) Residential units by Sq. Ft.	Functional Population	Cost Per Unit	Credits	Public Buildings Impact Fee	Discount	Net Public Buildings Impact Fee
	•			•		

22 23 24

25

26

Part 9. ULDC Table 13.G.2-19, School Fee Schedule, (pages 39 of 45), is hereby amended as follows:

Table 13.G.2-19 - School Fee Schedule Effective Date 12:01 AM. 09/10/201010/01/2010

Residential units By Square Footage	Average Occupancy Total Ages 5-17 Occ.		School Impact	School Impact Fee	Discount	Net School Impact Fee

27

(This space intentionally left blank)

28 29 30

Notes:

<u>Underlined</u> indicates <u>new</u> text. If being relocated destination is noted in bolded brackets [Relocated to:]. Stricken indicates text to be deleted.

Italicized indicates text to be relocated. Source is noted in bolded brackets [Relocated from:].

.... A series of four bolded ellipses indicates language omitted to save space.

Part 10. ULDC Table 13.H.4-20, Fair Share Road Impact Fee Schedule, (pages 43 - 44 of 45), is hereby amended as follows:

Table 13.H.4-20 - Fair Share Road Impact Fee Schedule Effective 12:01 AM, 09/10/201010/01/2010

Type of Land Development Activity	Official Daily Trip Generation Per Rate Dwelling	Pass-By Trip Rate (percentage)	Gross Impact Fee	Discount	Net Road Impact Fee Per Unit
	Unit or Area				

Table 13.H.4-20 - Fair Share Road Impact Fee Schedule - Continued Effective 12:01 AM, 09/10/2010 10/01/2010

Type of Land Development Activity	Official Daily Trip Generation Per Rate Dwelling Unit or Area	Pass-By Trip Rate (percentage)	Gross Impact Fee	Discount	Net Road Impact Fee Per Unit

Notes:

<u>Underlined</u> indicates <u>new</u> text. If being relocated destination is noted in bolded brackets [Relocated to:]. Stricken indicates text to be deleted.

EXHIBIT I

ADMINISTRATIVE INQUIRY

		SUMMARY OF AMENDMENTS
1 2 3		ULDC Art. 1.I.2.A.23, Administrative Inquiry (page 30 of 114), is hereby amended as follows:
4	CHAPTER	DEFINITIONS & ACRONYMS
5	Section 2	Definitions
6 7 8 9 10		ms defined herein or referenced in this Article shall have the following meanings: Administrative Inquiry - a request by PBC Officials for a to the Board of County Commissioners (BCC) for direction on procedural or interpretative matters or to resolve inconsistencies in a Development Order.
12 13		ULDC Art. 1.I.3, Abbreviations and Acronyms (page 110 of 114), is hereby amended as follows:
14	CHAPTER	DEFINITIONS & ACRONYMS
15	Section 3	Abbreviations and Acronyms
	 <u>Al</u>	Administrative Inquiry
16 17 18	Part 3.	ULDC Art. 2.D, Administrative Process (page 41 of 80), is hereby amended as follows: D ADMINISTRATIVE PROCESS
20	Section 5	Administrative Inquiry (AI)
21 22 23 24 25 26 27 28 29 30 31 32 33 34 35 36 37	B. App An Arti [Pa the C. Pro An proof pro	establish procedures for PBC Officials when submitting inquiries to the BCC asking for ction on procedural matters or to resolve an inconsistency in a Development Order. [Partially ocated from Art. 2.G.4.N.2.h, Related to Jurisdiction, Authority and Duties of the Zoning ector] blicability inquiry is not a public hearing and is not subject to the advertising and notice requirements of cle 2, DEVELOPMENT REVIEW PROCESS. The decision of the BCC shall be final. retially relocated from Art.2.G.4.N.2.h, Related to Jurisdiction, Authority and Duties of Zoning Director] cedures Al may be made only by a public agency through the Zoning Director using forms and cedures established by the Zoning Division. The Al shall be placed on the BCC agenda by Zoning Division for the date the inquiry is intended to be presented. [Partially relocated from 2.G.4.N.2.h, Related to Jurisdiction, Authority and Duties of the Zoning Director]
38 39	Part 4.	ULDC Art. 2.G.4.N.2.h. [Related to Jurisdiction, Authority and Duties of the Zoning Director] (page 80 of 80), is hereby amended as follows:

Director] (page 80 of 80), is hereby amended as follows:

CHAPTER G **DECISION MAKING BODIES**

Section 4 **Staff Officials**

N. Zoning Director

2. Jurisdiction, Authority and Duties

h. to submit Administrative Inquiries to the BCC pursuant to Article 2.D.5, Administrative Inquiry (AI). These inquiries are not public hearings and are not subject to the advertising and notice requirements of Article 2, DEVELOPMENT REVIEW PROCESS. An administrative inquiry may be made by a public agency through the Zoning Director. The purpose of the inquiry shall be to ask for procedural direction from the board, or resolve an inconsistency in the Code or in a development approval, or provide an interpretation where it is clear there is a question of meaning in a Code provision or a condition of development approval. The decision of the Board shall be binding. Appeals of administrative decisions and Code interpretations filed by an applicant or citizen shall be heard by the BA, pursuant to Article 2.G, DECISION MAKING BODIES. [Partially relocated to new Art.2.D.5, Administrative Inquiry (AI), related to Administrative Process]

Notes:

40

41

42

43

44

45

46 47

48

49

50

51

52 53 54

55

<u>Underlined</u> indicates <u>new</u> text. If being relocated destination is noted in bolded brackets [Relocated to:]. Stricken indicates text to be deleted.

Italicized indicates text to be relocated. Source is noted in bolded brackets [Relocated from:].

.... A series of four bolded ellipses indicates language omitted to save space.

EXHIBIT I

ADMINISTRATIVE INQUIRY SUMMARY OF AMENDMENTS

1	
2	
3	

Part 5. ULDC Art. 4.C.8.C, Use Limitations [Related to Communication Cell Sites on Wheels (COWs)] (page 137 of 166), is hereby deleted as follows:

CHAPTER C COMMUNICATION TOWER, COMMERCIAL

Section 8 Communication Cell Sites on Wheels (COWs)

C. Use limitations

COWs shall be permitted only in association with recognized large-scale special events with a minimum projected daily attendance of 30,000 or greater. The Zoning Director may consider allowing COWs for events with projected attendance of less than 30,000 people. The applicant shall provide documentation that the existing communication facilities cannot accommodate the increase in usage.

1. Exception

The Zoning Director shall seek BCC direction, and approval, through an Administrative Inquiry (AI) for any event not meeting the minimum projected attendance standards listed above.

Part 6. ULDC Art 5.B.1.B.1.a.2)a), DRO Workshop or BCC Administrative Inquiry (AI) [Related to Temporary Uses or Structures and Emergency or Temporary Government Structures and Uses] (Exhibit I of Ordinance 2011-001, page 21 of 46), is hereby amended as follows:

CHAPTER B ACCESSORY AND TEMPORARY USES

Section 1 Supplementary Regulations

B. Temporary Structures

- 1. Emergency or Temporary Government Structures and Uses
 - a. Review and Approval Process
 - 2) Temporary Uses or Structures
 - a) DRO Workshop Pre-Application Conference or BCC Administrative Inquiry
 (AI) Direction

The Zoning Director may require a <u>pre-application conference</u> workshop with the DRO in order to seek input from the various County Agencies on the temporary use or structure, or may seek <u>direction from the</u> BCC <u>approval through an Administrative Inquiry</u>. The Zoning Director shall consider documentation from the applicant and any other input from the County Agencies before issuance of a Special Permit. [Ord. 2011-001]

•

Part 7. ULDC Art. 5.C.1.K, Exhaustion of Non-Judicial Remedies (page 43 of 90), is hereby amended as follows:

CHAPTER C DESIGN STANDARDS

Section 1 Architectural Guidelines

K. Exhaustion of Non-Judicial Remedies

Any applicant, the Executive Director of PZB, the BCC member representing the district in which the project or building is to be located, aggrieved by a decision of the ZC regarding an interpretation or decision regarding this shall, within 30 calendar days from the date a decision by the ZC is rendered, file an appeal to the BCC. The appeal shall be heard on the next available agenda as an Administrative Inquiry. [Ord. 2005 – 002].

Notes:

<u>Underlined</u> indicates <u>new</u> text. If being relocated destination is noted in bolded brackets [Relocated to:]. <u>Stricken</u> indicates text to be <u>deleted</u>.

APPEALS SUMMARY OF AMENDMENTS

1 2 3	Part 1.	ULDC Art. 1.B.1.E, Appeals [Related to Interpretations of the ULDC], (page 7 of 114), is hereby amended as follows:
4	CHAPTER	B INTERPRETATION OF THE CODE
5	Section 1	Interpretations
6	<u> </u>	peal
7	<u>An</u>	appeal to contest an interpretation of this Code may be filed pursuant to Article 2.A.1.S,
8	<u>Apr</u>	<u>peal.</u>
9	4.	<u>Initiation</u>
10		Within 20 working days after issuance of the written interpretation the applicant may appeal
11		the decision to the Board responsible for appeal, as provided in this Code.
12	2.	Public Hearing
13		The Board [responsible for the appeal] shall hear the appeal within 40 working days of receipt
14		of the appeal.
15	3.	Standard of Review
16		At the appeal hearing, the Board [responsible for the appeal] shall consider the interpretation
17		of the PBC official responsible for rendering the interpretation, and public testimony, in light of
18		the Plan, this Code, and the Official Zoning Map. The Board shall not modify or reject the
19		interpretation if it is supported by substantial competent evidence, unless the interpretation is
20		found to be contrary to the Plan, this Code, or the Official Zoning Map.
21		
22		
23	Part 2.	ULDC Art. 1.1.2.A.75, Appeals [Related to Definitions] (page 36 of 114), is hereby
24		deleted as follows:
25	CHAPTER	I DEFINITIONS & ACRONYMS
26	Section 2	Definitions
27	A. Ter	ms defined herein or referenced in this Article shall have the following meanings:
28		gg
29	75.	Appeal –
30		a) for the purposes of Art. 18, a request for a review of the Flood Damage Prevention
31		Administrator's interpretation of any provision of, or a request for a variance, from this
32		Article. [Ord. 2004-013]
33		
34		
35		
36	Part 3.	ULDC Art. 1.I.3, Abbreviations and Acronyms (page 111 of 114), is hereby amended as
37		follows:
38	CHAPTER	I DEFINITIONS & ACRONYMS
39	Section 3	Abbreviations and Acronyms
	EAB	Environmental Appeals Board
	<u>ECB</u>	Environmental Control Board
40		
41	_	
42	Part 4.	ULDC Art. 2.A.1.S, Appeals (page 22-23 of 80), is hereby amended as follows:
43	CHAPTER	A GENERAL
44	Section 1	Applicability
45	S. Ap	peal
46		<u>General</u>
47	_	Appeals from Decision Making Bodies and Officials shall be conducted as set forth in this
48		section unless specifically provided for elsewhere in this Code.
49	<u>2</u> 4.	Non-Judicial Relief

Notes:

50

<u>Underlined</u> indicates <u>new</u> text. If being relocated destination is noted in bolded brackets [Relocated to:]. <u>Stricken</u> indicates text to be <u>deleted</u>.

Italicized indicates text to be relocated. Source is noted in bolded brackets [Relocated from:]. A series of four bolded ellipses indicates language omitted to save space.

a. Standards

1) Filing Time

The appeal shall be filed within 20 days after the notice indicating the decision is mailed to the applicant, unless stated otherwise. A written request for the appeal shall state the grounds for the objection and use established forms and procedures.

2) Notification

The official responsible for the decision or an interpretation shall mail a written notification containing the date, time and place of the appeal hearing to the applicant, at least ten days prior to the hearing.

b. Processes

1)a. Class B Conditional Use

Any Person aggrieved by the decision of the Zoning Commission regarding a Class B Conditional Use may appeal that decision to the BCC according to the following: An appeal of ZC decision shall be made to the BCC within ten working days after the notice, indicating the decision, is mailed to the applicant. A Person with a contractual interest or is directly affected by the proposal may contest the decision by filing an appeal to the BCC using the established procedures.

1) Procedure

- a) The BCC shall consider the appeal petition within 45 60 days of its filing. The Zoning Director shall notify the petitioner, the applicant (if the petitioner is not the applicant), a Person with a contractual interest or is directly affected by the proposal.
- b) At the hearing, the BCC shall provide the petitioner, the applicant (if the applicant is not the petitioner), any person Person who appeared before the ZC and PBC staff an opportunity to present arguments and testimony.
- c) In making its decision, the BCC shall consider only the record before the ZC at the time of the decision, and the correctness of the findings of fact or any specific condition of approval imposed by the ZC. The notice and hearing provisions for a Class A conditional use shall govern the appeal.

2) Standards

d) The BCC shall reverse the decision of the ZC only if there is substantial competent evidence in the record before the ZC that the decision failed to comply with the standards of Article 2.B.2.B, Standards.

2)b.DRO Review Appeal

Any Person seeking Development Order approval from the DRO may appeal that decision to the DRAB according to the following: Appeal of any DRO decision shall be made to the DRAB within ten days after the notice indicating the decision is mailed to the applicant. DRAB review shall be in accordance with rules and procedures in Article 2.G.1, Board of County Commissioners. [Ord. 2005-002]

- a) The DRAB shall consider the appeal petition within 60 days of its filing or a date agreed upon the applicant and Zoning staff. The Zoning Division shall coordinate and establish the date for the DRAB hearing.
- b) The DRAB may reverse or affirm or modify the decision of the DRO.
- At the hearing, the DRAB shall only consider testimony and argument relating to the application, supporting documentation, and any staff report or documentation presented at the time of the DRO decision.
- d) The decision of the DRO shall be presumed correct and the Person seeking the appeal shall have the burden of demonstrating error. The DRAB shall defer to the discretion of the DRO in interpreting the ULDC and shall not modify or reject the interpretation if it is supported by substantial competent evidence, unless the interpretation is found to be contrary to the Plan, this Code, or the Official Zoning Map.

3)c. Special Permit

Except for appeals regarding Adult Entertainment Special Permit applications, set forth in Art. 4.B.1.A.2.d, License, Any person any Person aggrieved by a decision of the Zoning Director regarding on an application for a Special Permit special permit shall may appeal that decision to the Hearing Officer according to the following: within ten days from the date of the decision using the application and procedure established by the Zoning Director. [Ord. 2006-036]

- a) The Zoning Division shall coordinate and establish the date for the Hearing Officer to consider the appeal which shall be within 40 days of the filing of the appeal.
- b) The Hearing Officer may reverse or affirm or modify the decision of the Zoning <u>Director</u>.
- c) At the hearing, the Hearing Officer shall only consider testimony and argument relating to the application, supporting documentation, and any staff report or documentation presented at the time of the Zoning Director's decision.
- d) The Zoning Director's decision shall be presumed correct and the Person seeking the appeal shall have the burden of demonstrating error. The Hearing Officer shall defer to the discretion of the Zoning Director in interpreting the

Notes:

<u>Underlined</u> indicates <u>new</u> text. If being relocated destination is noted in bolded brackets [Relocated to:]. <u>Stricken</u> indicates text to be <u>deleted</u>.

<u>ULDC</u> and shall not modify or reject the interpretation if it is supported by substantial competent evidence, unless the interpretation is found to be contrary to the Plan, this Code, or the Official Zoning Map.

4)d.Interpretations and Decisions

The Person who sought the interpretation may appeal that interpretation to the Hearing Officer, unless stated otherwise, according to the following:

The Hearing Officer shall hear and decide appeals from interpretation or decisions of the Zoning Director, County Engineer, or Airport Director pursuant to the procedures and standards in Article 2, DEVELOPMENT REVIEW PROCESS. Within ten days of an interpretation or decision, an aggrieved person may contest the decision by filing an appeal to the Hearing Officer using the applicable forms and procedures. [Ord. 2006-036]

- a) The agency responsible for the interpretation shall coordinate and establish the date for the Hearing Officer to consider the appeal which shall be within 40 days of the filing of the appeal or a date agreed upon the applicant and agency staff.
- <u>b</u>4) The Hearing Officer may reverse or affirm, wholly or partly, or may modify the interpretation or decision made by the applicable authority pursuant to this Code. [Ord. 2006-036]
- <u>c2</u>) The interpretation or decision of the applicable authority shall be presumed to be correct and the applicant shall have the burden to demonstrate the error. At the hearing, the Hearing Officer shall only consider testimony and argument relating to documentation submitted by the Person seeking the interpretation, and any staff report or documentation presented at the time of the interpretation.
- d3) When an appeal from an interpretation or decision of the Zoning Director has been filed with the Hearing Officer all proceedings and work on the premises shall be stayed unless the Zoning Director certifies to the Hearing Officer that a stay would cause imminent peril to life or property. [Ord. 2006-036]. The interpretation shall be presumed correct and the Person seeking the appeal shall have the burden of demonstrating error. The Hearing Officer shall defer to the discretion of the applicable authority in interpreting the ULDC and shall not modify or reject the interpretation if it is supported by substantial competent evidence, unless the interpretation is found to be contrary to the Plan, this Code, or the Official Zoning Map.

5)e. Type IA and Type IB Administrative Variance Decisions

Any person Person aggrieved by a decision of the Zoning Director on an application for a Type IA or Type IB aAdministrative Vvariance shall may appeal to the Hearing Officer within 30 days of the decision. according to the following: [Ord. 2006-036]

- a) The Zoning Division shall coordinate and establish the date for the Hearing Officer to consider the appeal which shall be within 40 days of the filing of the appeal or a date agreed upon the applicant and Zoning staff.
- b) The Hearing Officer may reverse or affirm or modify the decision.
- At the hearing, the Hearing Officer shall only consider testimony and argument relating to the application, supporting documentation, and any staff report or documentation presented at the time of the Zoning Director's decision.
- d) The Zoning Director's decision shall be presumed correct and the Person seeking the appeal shall have the burden of demonstrating error. The Hearing Officer shall defer to the discretion of the Zoning Director in interpreting the ULDC and shall not modify or reject the interpretation if it is supported by substantial competent evidence, unless the interpretation is found to be contrary to the Plan, this Code, or the Official Zoning Map.

6) URAO, IRO, and LCC Type I Waiver and Green Architecture Waiver

- a) Any Person seeking a URAO Type I Waiver from the DRO may appeal that decision to the BCC pursuant to the procedures in Art. 2.A.1.S.3.b.1, Class B Conditional Use.
- b) Any Person seeking an IRO Type I Waiver or LCC Type I Waiver from the DRO and a Green Architecture Waiver may appeal that decision to the Zoning Commission subject to the following:
 - (1) The ZC shall consider the appeal petition within 60 days of its filing.
 - (2) At the hearing, the ZC shall provide the petitioner, the applicant, and PBC staff an opportunity to present arguments and testimony.
 - (3) The ZC shall consider only the evidence presented to county staff at time of the decision and the correctness of findings of fact or any condition imposed by the DRO.
 - (4) The ZC shall modify or reject only if substantial evidence is contrary to the Plan, ULDC, or Official Zoning Map.

7) Zoning Director Waiver

Notes:

<u>Underlined</u> indicates <u>new</u> text. If being relocated destination is noted in bolded brackets [Relocated to:]. <u>Stricken</u> indicates text to be <u>deleted</u>.

APPEALS SUMMARY OF AMENDMENTS

Any Person seeking a Waiver from the Zoning Director may appeal that decision to the Hearing Officer subject to the same procedures stated in Art. 2.A.1.S.3.b.4, Interpretations.

[Renumber Accordingly]

Part 5. ULDC Art. 2.F.4, Entitlement Density and Entitlement Intensity (page 57-58 of 80), is hereby amended as follows:

CHAPTER F CONCURRENCY (ADEQUATE PUBLIC FACILITY STANDARD)

Section 4 Entitlement Density and Entitlement Intensity

A. General

If after an appeal on an application for a concurrency reservation is denied by the Zening PZB Executive Director and that decision is affirmed by the DRAB, the applicant may submit an application for entitlement density or entitlement intensity pursuant to the procedural and substantive requirements of this Section.

B. Submission of Application

An application for entitlement density or entitlement intensity shall be submitted to the Zoning PZB Executive Director on a form established by the Zoning PZB Executive Director and made available to the public. The application shall be accompanied by a Zoning fee established by the BCC from time to time for the filing and processing of each application. The fee shall be non-refundable.

C. Determination of Sufficiency

The Zening PZB Executive Director shall initiate review of an application for entitlement density or entitlement intensity upon receipt of the application, and within 15 working days, determine whether the application is sufficient and includes data necessary to evaluate the application.

- 1. If it is determined that the application is not sufficient, written notice shall be sent to the applicant specifying the deficiencies. The Zoning Director shall take no further action on the application unless the deficiencies are remedied.
- 2. If the application is determined sufficient, the Zoning Director shall notify the applicant in writing of the application's sufficiency, and that the application is ready for review pursuant to the procedures and standards of this Section.

D. Decision by **Zoning PZB Executive** Director

Within 30 working days after the PZB Executive Zoning Director determines the application is sufficient, the PZB Executive Zoning Director shall review the application and shall approve, approve with conditions, or deny the application based upon whether it complies with the standards in Article 2.F.5.C, Procedure 2.F.4.E, Standards for Entitlement Density and Entitlement Intensity.

E. Standards for Entitlement Density and Entitlement Intensity

- 1. An entitlement density for the proposed development must be consistent with the entitlement densities permitted in the FLUE of the Plan or a minimum of one dwelling unit, provided that the maximum density (dwelling unit per gross acre) as depicted on Figure 2 of the FLUA of the Plan is not exceeded.
- 2. An entitlement intensity for the proposed development must be consistent with the entitlement intensities permitted in the FLUE of the Plan provided the square footage does not exceed two one-half percent of the maximum square footage allowed under this Code.
- 3. If the above conditions are met, an entitlement density or entitlement intensity for the proposed development shall be granted if;
 - 4a. A concurrency reservation has been denied for the proposed development pursuant to the requirements of Article 2.F.3.C, Standards for Review of Application for Adequate Public Facilities Determination and Concurrency Reservation, and an appeal to the DRAB has affirmed that decision;
 - 2b. The LOS for drainage facilities for the development proposed in the application is met pursuant to the requirements of Article 2.F.3.C, Standards for Review of Application for Adequate Public Facilities Determination and Concurrency Reservation;
 - 3c. A plan demonstrates how the proposed development will be designed (a) at its entitlement density or entitlement intensity and (b) at its allowable density or entitlement intensity under the Plan and this Code at the time the necessary public facilities are available to adequately serve the development. Any development order Development Order issued for an application for development permit for which entitlement density or entitlement intensity has been approved shall be consistent with the plans for development in this Subsection. The review of a plan for development at the allowable density or intensity under this Section shall in no way reserve capacity for public facilities;
 - 4d. Approval of the entitlement density or entitlement intensity is conditioned on the initiation of development of the proposed project at its allowable density or intensity subject to receipt of a concurrency reservation within two years of the time the necessary public

Notes:

<u>Underlined</u> indicates <u>new</u> text. If being relocated destination is noted in bolded brackets [Relocated to:]. <u>Stricken</u> indicates text to be <u>deleted</u>.

APPEALS SUMMARY OF AMENDMENTS

1 2 3 4 5 6 7	5 <u>e</u>	facilities are available to serve the proposed development at its allowable density of intensity; and In the USA, development orders Development Orders for development proceeding a entitlement densities or entitlement intensities may be permitted at rural LOS for potable water and sanitary sewage while the development is at its entitlement density of entitlement intensity.
8 9 10		DC Art. 2.F.5, Administrative Appeal Process (page 58 of 80), is hereby amended as
11	CHAPTER F	CONCURRENCY (ADEQUATE PUBLIC FACILITY STANDARD)
12	Section 5	Administrative Appeal Process
13	A. Gener	al
14 15 16 17	An ap _l for a Exemp DRAB	olicant may appeal a decision of the Zoning PZB Executive Director denying an application concurrency reservation, Entitlement Density, Entitlement Intensity, or a Concurrency of the Extension by filing a petition with the Zoning Director appealing the decision to the within ten 20 days of the rendition of the decision by the Zoning Director. Membership
19		RAB shall consist of the Executive Director of the Department of PZB, the County Attorney
20		e County Engineer.
21 22	[Kenumbe	er Accordingly]
 23		
24 25		LDC Art. 2.G.3.D.3.a, Qualifications [Related to the Environmental Appeal Board embership] (page 68 of 80), is hereby amended as follows:
26	CHAPTER G	DECISION MAKING BODIES
27	Section 3	APPOINTED BODIES
28		onmental Appeals Board <mark>(EAB)</mark>
29		pard Membership
30	a.	Qualifications
31		The EAB shall be composed of five members appointed by the Environmental Contro
32		Board (ECB). The membership of the EAB shall consist of one professional engineer
33 34		registered by the State of Florida and nominated by the Palm Beach branch of the American Society of Civil Engineers, one water resource professional employed by
34 35		SFWMD, one drinking water engineer employed by the FDEP, one member of the Gold
36		Coast Builders Association, and one attorney nominated by the PBC Bar Association.
37		· · · · · · · · · · · · · · · · · · ·
38		
39 40		DC Art. 2.G.3.M.2, Power and Duties [Related to Zoning Commission] (page 74 of b), is hereby amended as follows:
41	CHAPTER G	DECISION MAKING BODIES
42	Section 3	APPOINTED BODIES
43	M. Zonin	g Commission
44	2. Po	owers and Duties
45	Th	ne ZC shall have the following powers and duties under the provisions of this Code.
46		•
47 40	g.	to consider and render a final decision on appeals of denials of green architecture Green
48 40		Architecture application. [Ord. 2009-040]
49 50		
50 51		
51 52		(This space left blank intentionally.)
52 53		(This space ich biank intentionally.)
54		
5 4 55		

Notes:

56

<u>Underlined</u> indicates <u>new</u> text. If being relocated destination is noted in bolded brackets [Relocated to:]. Stricken indicates text to be deleted.

Italicized indicates text to be relocated. Source is noted in bolded brackets [Relocated from:].

APPEALS SUMMARY OF AMENDMENTS

	1
2	2
(3
4	4

Part 9. ULDC Art. 2.G.4.G.4.f, Appeals [Related to Development Review Officer procedures] (page 78 of 80), is hereby amended as follows:

CHAPTER G DECISION MAKING BODIES

5 Section 4 STAFF OFFICIALS

- G. Development Review Officer (DRO)
 - 4. Procedures

7 8 9

6

f. Appeal

Appeal of any decision of the DRO shall be made to the DRAB within ten working days after the notice indicating the decision is rendered based on the requirements in Art. 2.A.1.S.2.b.2, DRO Review, unless stated otherwise.

16

19

20 21

22 23

24 25

26 27

28

29

30

31

32 33

10

11

Part 10. ULDC Art. 4.B.1.A.2.d, License [Related of Adult Entertainment use regulations] (page 24 of 166), is hereby amended as follows:

17 CHAPTER B SUPPLEMENTARY USE STANDARDS

18 Section 1 Uses

- A. Definitions and Supplementary Standards for Specific Uses
 - 2. Adult Entertainment
 - d. License

An establishment that possesses an adult entertainment license is presumed to be an adult entertainment establishment. An adult entertainment use shall comply with the following supplementary use standards: A Special Permit for an adult entertainment establishment shall be issued or denied within 21 days of a determination of application sufficiency pursuant to the standards and procedures in Art. 2.D.2, Special Permit, and the requirements of the Code. The standards set forth in Art. 2.D.2.D.1 and Art. 2.D.2.D.4 shall not be applied to Special Permits for adult entertainment uses. An aggrieved party A Person seeking a Special Permit or a Person holding a previously approved Special Permit has the right to immediately appeal a denial of application sufficiency for a Special Permit, denial of a Special Permit, or revocation or suspension of a permit, as applicable, to the Circuit Court in the Fifteenth Judicial Circuit of the State of Florida in accordance with the procedure and within the time provided by the Florida Rules of Appellate Procedure. [Ord. 2004 - 051] [Ord. 2009-040]

34 35 36

37

38

39

42

43

44 45

46

47

48

49 50

51 52

53 54

55

56

57

58 59

60

Part 11. ULDC Art. 4.D.9.G, Appeals [Related to Administration and Enforcement of Excavations](page 165-166 of 166), is hereby amended as follows:

40 CHAPTER D EXCAVATION

41 Section 9 Administration and Enforcement

G. Appeals

An applicant may appeal a final determination made by:

1. Director of ERM

Appeal shall be made to the Environmental Ordinance Appeals Beard (EOAB) Hearing Officer pursuant to this Section. The applicant shall comply with the following appeal procedures.

a. Submittal

An appeal must be made within 20 days of the applicant's receipt of the final action.

b. Hearing

Each hearing shall be held within 60 days of submittal of all documents which the EOAB Hearing Officer deems necessary to evaluate the appeal. At the conclusion of the hearing, the EOAB Hearing Officer shall orally render its decision (order), based on the evidence entered into record, the decision shall be stated in a written order and mailed to the applicant not later than ten days after the hearing. Written order of the EOAB Hearing Officer shall be final.

2. Director of Zoning or Director of Land Development

Appeal shall be made to the appropriate appeals board as provided in <u>Art. 2.G, Decision Making Bodies</u> Article 2.D.1, Development Review Officer or Article 2.B.3, Variances, as applicable.

Notes:

<u>Underlined</u> indicates <u>new</u> text. If being relocated destination is noted in bolded brackets [Relocated to:]. <u>Stricken</u> indicates text to be <u>deleted</u>.

APPEALS SUMMARY OF AMENDMENTS

3. Judicial Relief

An applicant or ERM may appeal a final written order of the EOAB Hearing Officer within 30 days of the rendition of the written order by filing a petition for Writ of Certiorari in Circuit Court of the Fifteenth Judicial Circuit in and for PBC, Florida.

Part 12. ULDC Art. 5.C.1.E.3.c, Review Process [Related to Green Architecture] (page 35 of 90), is hereby amended as follows:

CHAPTER C DESIGN STANDARDS

Section 1 Architectural Guidelines

E. Review Process

3. Green Architecture

c. Review Process

The Green Architecture designation application shall be reviewed and approved, approved with conditions, or denied in conjunction with one of the review processes outlined in Article 5.C.1.E, Review Process. If the application is denied the applicant can appeal the decision to the Zoning Commission with within 30 days of the decision date on a form prepared by the Zoning Director. The registered architect shall complete the required Zoning application, which will require compliance with the Green Architecture Designation Rating Program, Table 5.C.1.E. [Ord. 2009-040]

...

d. Appeals

If the application is denied, the applicant may appeal the decision to the Zoning Commission in compliance with the standards of Art. 2.A.1.S.3.b.6, URAO, IRO, and LCC Type I Waiver and Green Architecture Waiver. [Partially relocated from above]

Part 13. ULDC Art. 5.C.1, Architectural Guidelines (page 43 of 90), is hereby amended as follows:

CHAPTER C DESIGN STANDARDS

Section 1 Architectural Guidelines

J. Appeal

1. Non-Judicial Remedies

Any applicant aggrieved by an administrative interpretation or decision regarding this Chapter who wishes to appeal the interpretation or decision shall file an appeal to the ZC <u>and follow</u> the appeal procedures established in Art. 2.A.1.S.3.b.6, URAO, IRO, and LCC Type I Waiver <u>and Green Architecture Waiver</u>. within 30 calendar days from the date a written interpretation or decision is rendered. The appeal shall be heard on the next available ZC agenda. [Ord. 2005 – 002]

K2. Exhaustion of Non-Judicial Remedies

Any applicant, the Executive Director of PZB, the BCC member representing the district in which the project or building is to be located, aggrieved by an appeal decision of the ZC regarding an interpretation or decision on this Chapter regarding this shall, within 30 calendar days from the date a decision by the ZC is rendered, file an appeal to the BCC and comply with the appeal procedures stated in Art. 2.A.1.S.2.b.1, Class B Conditional Use. The appeal shall be heard on the next available agenda as an Administrative Inquiry. [Ord. 2005 – 002].

L. Appeals

An appeal shall be pursuant to the judicial relief standards in Art. 2.A.1.S, Appeal. [Ord. 2005 – 002]

Notes:

<u>Underlined</u> indicates <u>new</u> text. If being relocated destination is noted in bolded brackets [Relocated to:]. <u>Stricken</u> indicates text to be <u>deleted</u>.

EXHIBIT K

	SUMMARY OF AMENDMENTS
1	SUMMART OF AMENDMENTS
2	Part 1. ULDC Art. 1.E.1.C.1, Determination of Extent of Vested Status in the Area of
3 4	Modification [Related to Prior Approvals] (page 15 of 114), is hereby amended as follows:
5	CHAPTER E PRIOR APPROVALS
6	Section 1 General
7	C. Modification of Prior Approvals
8	1. Determination of Extent of Vested Status in the Area of Modification
9	The proposed modification shall comply with the current Code to the greatest extent possible
10	in the affected area, which also includes the determination of whether the prior approval has
11	nonconformities. A prior approval may be subject to rezoning in accordance with the
12	requirements of Art. 3.A.3, Zoning District Consistency with the Future Land Use Atlas
13	(<u>FLUA).</u> [Ord. 2010-005]

14 15 16

17

19

20

21

22

23

24 25 26

27

28

29

30

31 32

33

34 35

36 37

38

39

40 41

42

43 44

45

46

47

48 49

50

51

52

53

54

55 56

57 58

59

60

61 62 Part 2. ULDC Art. 3.A, General [Related to Overlays & Zoning Districts] (pages 15 and 16 of 231), is hereby amended as follows:

GENERAL 18 CHAPTER A

> Section 1 **Overlays and Districts**

A. Purpose and Intent

In order to ensure that all development in unincorporated PBC is consistent with the Plan, it is necessary to establish a series of districts and overlays to ensure that each use is compatible with surrounding uses, served by adequate public facilities, and sensitive to natural resources. Standard, PDD and TDD Zoning Districts, and Overlays, where applicable, have been adopted to be in compliance with the Plan. [Relocated from Art. 3.C.1.A, Purpose and Intent] Each district and overlay has its own purpose and permitted uses, conditional uses, special uses and other regulations that control the use of land. All development within each district shall be consistent with the purposes stated in this Article.

B. Overlays and Zoning Districts

In order to carry out and implement the Plan, the following 44 Overlays, 48 Standard Zoning Districts, six Planned Development Districts (PDDs), and three Traditional Development Districts (TDDs) are hereby established.

1. Overlays

LWRCCO, Lake Worth Road Commercial Corridor Overlay

IRO, Infill Redevelopment Overlay

URAO, Urban Redevelopment Area Overlay

AGEO, Agricultural Enclave Overlay

SR-7 EDO, State Road 7 Economic Development Overlay

Standard Districts

IR, Infill Redevelopment

<u>UI, Urban Infill</u>

UC, Urban Center

SD, Specialized Development District

3. Planned Development Districts (PDD)

<u> CC, Lifestyle Commercial Center</u>

Traditional Development Districts (TDD)

Section 3 Zoning District Consistency with the Future Land Use Atlas (FLUA)

A. Purpose and Intent

A parcel's Zoning District shall be consistent with its Future Land Use (FLU) designation. Any request for a Development Order shall be reviewed to determine consistency with the requirements of this Section. Unless exempted otherwise, all applications for a Development Order shall be in a zoning district corresponding to the FLU designations indicated in the following tables:

- Standard Districts: Table 3.A.3.B, Future Land Use Designations and Corresponding Standard Zoning Districts; or
- Planned Development Districts: Table 3.A.3.C, PDD Corresponding Land Use; or
- Traditional Development Districts: Table <u>3.A.3.D</u>, TDD Corresponding Land Use.

Notes:

<u>Underlined</u> indicates <u>new</u> text. If being relocated destination is noted in bolded brackets [Relocated to:]. Stricken indicates text to be deleted.

Italicized indicates text to be relocated. Source is noted in bolded brackets [Relocated from:]. A series of four bolded ellipses indicates language omitted to save space.

6

7

8 9

10

11

12

13

14 15

16

17

18

19 20

21 22

23

24

25

26

27

28

29

30 31

32

CRITERIA FOR REZONING SUMMARY OF AMENDMENTS

[Relocated from Art. 3.C.1.A, Purpose and Intent]

B. Standard Districts

Any application for a rezoning to a Standard Zoning District shall correspond to a FLU designation indicated in the table below.

Table <u>3.A.3.B</u> – Future Land Use (FLU) Designation and Corresponding Standard Zoning Districts (1)

FLU Designation		Standard Zon	Zoning Dis			
1 LO Designation		Agricultura	/Conservation	100 (2)		
AP	AP	Agriculture	/ Conservation			
AGR	AGR					
CON	PC					
SA	AR (2)	AGR				
OA .	AN (2)	_	idential		-	
RR-20	AR	nes.	lucitiai			
RR-10	AR AR	CRE				
RR-5		CKL				
RR-2.5	AR AR	RE				
LR-1	AR (3)	RE RE	RT	AP		
LR-1 LR-2	AR (3) AR (3)			AP		
		RE (3)	RT			
LR-3	AR (3)	RE (3)	RT (2)		D14	
MR-5	AR (3)	RE (3)	RT (3)	RS RS	RM RM	
HR-8	AR (3)	RE (3)	RT (3)			+
HR-12	AR (3)	RE (3)	RT (3)	RS (3)	RM	+
HR-18	AR (3)	RE (3)	RT (3)	RS (3)	RM	i
		Com	mercial			
CL-O	CLO	IR				
CL	CN	CC	CLO	IR		
CH-O	CLO	CHO	IR			
CH	CN	CC	CLO	СНО	CG	IR
CR	CRE	i				1
UI	UI	SD				
UC	UC	SD				
		Ind	ustrial	-	_	
IND	IL	IG	CRE			
EDC	IL	IG	,			
		Institut	ional/Civic			
INST	IPF					
PARK	IPF					
U/T	PO					
Notes:						
1. Unless exempted	otherwise, all app	lications for a De	evelopment Order	shall require the	subject site b	e rezoned to a
shaded district.					,	
 Typical Example of 	f a "shaded distric	t."				
3. Existing zoning dis			y quality for SFD	exemption in acc	ordance with	the exception
listed below.		U	, , ,	F		

[Relocated from Table 3.C.1.A, Future land Use (FLU) Designation and Corresponding Standard Districts]

1. Standard District Exceptions and Limitations

The following list of exceptions shall be permitted:

- <u>a.</u> A rezoning shall not be required for an existing legal lot of record for the development of a SFD with accessory uses, provided the existing zoning is identified in Table <u>3.A.3.B</u>, Future Land Use Designation and Corresponding Standard Zoning Districts.
- b. The AR District is consistent with the SA FLU designation in the Rural and Exurban Tiers only.
- c. The AR Zoning District may be considered consistent with all FLU designations in the U/S Tier for existing agricultural uses or the purpose of permitting new agricultural uses, where in accordance with Art. 3.C.1.F.1.c, Agricultural Uses in the U/S Tier.
- d. The PO District is consistent with all FLU designations.
- e. The AGR District is consistent with the SA FLU designation in the AGR Tier only.
- <u>f.</u> The CRE District is consistent with the RR-10 designation only for those uses identified in Policy 2.2.3-a in the Plan.
- g. The AP District is consistent with the LR-1 designation in the Glades Tier only for legal lots of records located north of Pahokee, on the east side of US 441, for the unincorporated community of Canal Point.
- h. The RM District is consistent with the MR-5 designation only for those areas already zoned RM, prior to the Plan's August 31, 1989 adoption.
- i. Certain uses in the CRE District over three acres require rezoning to IL. See Supplementary Use Standards.
- j. Existing institutional or civic uses in the AR, RE, RT, RS or RM districts with an INST FLU designation shall not be considered non-conforming. However, a rezoning shall be required for any action exceeding DRO Authority.

Notes:

<u>Underlined</u> indicates <u>new</u> text. If being relocated destination is noted in bolded brackets [Relocated to:]. <u>Stricken</u> indicates text to be <u>deleted</u>.

CRITERIA FOR REZONING

10

11 12 13

14

15

16

17

18 19

20 21

22

23

24

25

26 27

28 29

30

31

32

33

34

35 36

37

38

39

40

41

SUMMARY OF AMENDMENTS k. A rezoning shall not be required for any Palm Beach County Natural Area with a CON FLU designation provided that any subdivision or development is consistent with all development standards and use regulations for the PC district.

[Relocated from Art. 3.C.1.B, Standard District Exceptions and Limitations, unless identified otherwise above]

C. Planned Development Districts (PDDs)

Any application for a rezoning to a PDD shall correspond to a FLU designation indicated in the <u>table below.</u>

Table 3.A.3.C – FLU Designation and Corresponding Planned Development Districts 1

	AGR ²	RR	LR1	LR2	LR3	MR5	HR8	HR12	HR18	MLU	EDC
PUD	1/	1/	1/	1/	1/	1/	1/	1/	1/	1	
MHPD	1/	1	1/	1	1/	1/	1/	1/	1/		
MXPD								(3)	(3)		

	AGR ¹	RR	CL	СН	CLO	СНО	IND	INST	CRE	MLU	EDC
MUPD			1/	1/	√	V	V	V	1/	1/	V
MXPD				1		V				√	V
PIPD							V			√	V
RVPD		√							1		
LCC			1	1							

- Check $(\sqrt{})$ indicates the PDD corresponds to the FLU designations. Any application for a rezoning to a PDD shall be to a PDD that corresponds to a FLU designation.
- PDDs in the AGR Tier are limited to the 80/20 PUD OR 60/40 PUD.
- MXPD shall be permitted when located at an intersection, as defined by the Plan, or when adjacent to a parcel with a Cl

[Relocated from Table 3.E.1.B, FLU Designation and Corresponding Planned Development

D. <u>Traditional Development Districts (TDDs)</u>

Any application for a rezoning to a TDD shall correspond to a FLU designation indicated in the table below.

Table 3.A.3.D - TDD Corresponding Land Use

	AGR	RR	LR1	LR2	LR3	MR5	HR8	HR12	HR18	MLU	EDC
TND			V	V	V	V	V	1	1	V	V
TTD			V	√	√	V	V	1/	1/	1	
	AGR	RR	CL	СН	CLO	СНО	IND	INST	CRE	MLU	EDC
TMD			V	1	V	V			V	V	V

Legend: Check ($\sqrt{}$) indicates the TDD corresponds to the FLU category. Any application for a rezoning to a TDD shall be to a TDD that corresponds to a FLU designation. [Ord. 2008-037]

[Relocated from Table 3.E.1.B, FLU Designation and Corresponding Planned Development **Districts**

E. Exceptions for Prior Approvals

Any application for a Development Order that requires Public Hearing approval, excluding Status Reports, EAC, Class B Conditional Uses or Type II Variances, shall be accompanied by an application to rezone to a current Zoning district. Any application for a Development Order that does not exceed the threshold requiring rezoning shall comply with the applicable requirements of the corresponding district, except for any information permitted to be carried forward from a prior approval. [Relocated from Art. 3.C.1.C.2 (Related to Previous Standard Zoning Districts)

and Art. 3.E.1.A.2, Applicability (related to PDDs)]

Standard District

The following previously established zoning districts shall correspond to the current districts indicated.

- The Specialized Agriculture (SA) District shall correspond to the AP District in the Glades Tier, the AGR District in the AGR Tier, and the AR District in the Rural Tier.
- b. Rural Services (RSER) District shall correspond to the AR District.
- Residential Transitional Suburban (RTS) District shall correspond to the RT District.
- d. Residential Transitional Urban (RTU) District shall correspond to the RS District.
- Multifamily Residential High Density (RH) District shall correspond to the RM District.
- Specialized Commercial High (CSH) and Specialized Commercial (CS) District shall correspond to the Commercial High Office District (CHO) District.

[Relocated from Art. 3.C.1.C, Previous Zoning Districts]

Planned Development Districts

The following previous approvals shall correspond to the current districts indicated:

Notes:

<u>Underlined</u> indicates <u>new</u> text. If being relocated destination is noted in bolded brackets [Relocated to:]. Stricken indicates text to be deleted.

Italicized indicates text to be relocated. Source is noted in bolded brackets [Relocated from:].

EXHIBIT K

CRITERIA FOR REZONING

		SUMMARY OF AMENDMENTS
1	a.	Special exceptions for PUDs shall correspond to a PUD. [Relocated from Art.
2	_	3.E.2.A.2, Applicability (Related to PUDs)]
3	<u>b.</u>	Special exceptions for large-scale community or regional shopping centers (30,000
4		square feet or 50,000 square feet of total floor area or more), Planned Commercial
5		Developments (PCDs), Planned Neighborhood Commercial Developments (PNCDs),
6		Planned General Commercial Developments (PGCDs), Planned Office Business Parks
7		(POBPs) and Planned Industrial Developments (PIDs) shall correspond to a MUPD.
8		[Relocated from Art. 3.E.3.A.2, Applicability (Related to MUPDs)]
9	<u>C.</u>	Special exceptions for PIPDs shall correspond to a PIPD. [Relocated from Art.
10		3.E.2.A.2, Applicability (Related to PIPDs)]
11	<u>d.</u>	Special exceptions for MHPDs shall correspond to a MHPD. [Relocated from Art.
12		3.E.2.A.2, Applicability (Related to MHPDs)]
13	<u>e.</u>	Special exceptions for RVPDs shall correspond to a RVPD. [Relocated from Art.
14		3.E.2.A.2, Applicability (Related to RVPDs)]
15	<u>f.</u>	Any of the above where approved as a conditional use approval as opposed to a special
16	_	exception.
17		

18 19

20

21

22

23

24

25 26

27

28

29 30

31

ULDC Art. 3.C.1, Future Land Use Designation and Corresponding Districts (page 117-Part 3. 118 of 231), is hereby amended as follows:

CHAPTER C STANDARD DISTRICTS

Section 1 **General Future Land Use (FLU) Designation and Corresponding Districts**

A. Purpose and Intent

The purpose of this section is to ensure that all development (land uses) is consistent with the Future Land Use Atlas of the Plan. Standard, PDD and TDD zoning districts have been adopted to be in compliance with the Plan. Unless exempted otherwise, all new development or subdivision of property shall be in a zoning district corresponding to the FLU designations indicated in the following tables:

- 1. Standard Districts: Table 3.C.1.A, Future Land Use Designations and Corresponding Standard Zoning Districts; or
- 2. Planned Development Districts: Table 3.E.1.B, PDD Corresponding Land Use; or
- 3. Traditional Development Districts: Table 3.F.1.E, TDD Corresponding Land Use.

42

(This space left blank intentionally.)

Notes:

<u>Underlined</u> indicates <u>new</u> text. If being relocated destination is noted in bolded brackets [Relocated to:]. Stricken indicates text to be deleted.

1

3

4

5

6

7

8

9

10

11

12

CRITERIA FOR REZONING SUMMARY OF AMENDMENTS

Table 3.C.1.A – Future Land Use (FLU) Designation and Corresponding
Standard Zoning Districts (1)

FLU Designation			Zoning Dist	trict (2)		
		Agriculture	/Conservation			
AP	AP					
AGR	AGR					
CON	PC					
SA	AR (2)	AGR				
		Resi	dential		•	
RR-20	AR					
RR-10	AR	CRE ⁴				
RR-5	AR					
RR-2.5	AR	RE				
LR-1	AR (3)	RE	RT	AP		
LR-2	AR (3)	RE (3)	RT			
LR-3	AR (3)	RE (3)	RT			
MR-5	AR (3)	RE (3)	RT (3)	RS	RM	
HR-8	AR (3)	RE (3)	RT (3)	RS	RM	
HR-12	AR (3)	RE (3)	RT (3)	RS (3)	RM	
HR-18	AR (3)	RE (3)	RT (3)	RS (3)	RM	
	, ,	Com	mercial	, ,		
CL-O	CLO	IR				
CL	CN	CC	CLO	₽		
CH-O	CLO	CHO	₽			
CH	CN	CC	CLO	CHO	CG	₽
CR	CRE					
		Ind	ustrial	<u> </u>	-	
IND	H	IG	CRE	1		
EDC	H.	IG				
	-	Institut	onal/Civic	_	-	
INST	IPF					
PARK	IPF					
U/T	₽O					
Ord. 2006-0041 [Ord. 200	8-003] [Ord. 200	8-037] [Ord. 2010	-005]			
otes:	-21-	4 6 7 7 7	•			
Unless exempted	otherwise all new	development such	as any application	n for a rezoning,	conditional use	or subdivisio
of property shall re	quire the subject :	site be rezoned to	a shaded district.	0,		
Typical Example o	f a "shaded distric	t."				

B. Standard District Exceptions and Limitations

The following list of exceptions shall be permitted: [Ord. 2008-003]

- 1. A rezoning shall not be required for an existing legal lot of record for the development of a SFD with accessory uses, provided the existing zoning is identified in Table 3.C.1.A, Future Land Use Designation and Corresponding Standard Zoning Districts. [Ord. 2008-003]
- 2. The PO District is consistent with all FLU designations. [Ord. 2008-003]
- 3. The AR District is consistent with the SA FLU designation in the Rural and Exurban Tiers only. [Ord. 2008-003]
- 4. The AGR District is consistent with the SA FLU designation in the AGR Tier only. [Ord. 2008-003]
- 5. The CRE District is consistent with the RR-10 designation only for those uses identified in Policy 2.2.3-a in the Plan. [Ord. 2008-003]
- 6. The AP District is consistent with the LR-1 designation in the Glades Tier only for legal lots of records located north of Pahokee, on the east side of US 441, for the unincorporated community of Canal Point. [Ord. 2008-003]
- 7. The RM District is consistent with the MR-5 designation only for those areas already zoned RM, prior to the Plan's August 31, 1989 adoption. [Ord. 2008-003]
- 8. Certain uses in the CRE District over three acres require rezoning to IL. See Supplementary Use Standards. [Ord. 2008-003]
- 9. Existing institutional or civic uses in the AR, RE, RT, RS or RM districts with an INST FLU designation shall not be considered non-conforming. However, a rezoning shall be required for any action exceeding DRO Authority [Ord. 2008-003]
- 40. A rezoning shall not be required for any Palm Beach County Natural Area with a CON FLU designation provided that any subdivision or development is consistent with all development standards and use regulations for the PC district. [Ord. 2008-003]
- 11. The AR district may be considered consistent with all FLU designations in accordance with Art. 3.C.1.F.1.c.2), New Agricultural Uses. [Ord. 2008-037]

C. Previous Zoning Districts

- 1. The following previously established zoning districts correspond to the current districts:
 - a. The Specialized Agriculture (SA) District shall correspond to the AP District in the Glades Tier, the AGR District in the AGR Tier, and the AR District in the Rural Tier.
 - b. Rural Services (RSER) District shall correspond to the AR District.

Notes:

<u>Underlined</u> indicates <u>new</u> text. If being relocated destination is noted in bolded brackets [Relocated to:]. <u>Stricken</u> indicates text to be <u>deleted</u>.

EXHIBIT K

CRITERIA FOR REZONING SUMMARY OF AMENDMENTS

- e. Residential Transitional Suburban (RTS) District shall correspond to the RT District.
- d. Residential Transitional Urban (RTU) District shall correspond to the RS District.
 e. Multifamily Residential High Density (RH) District shall correspond to the RM District.
- f. Specialized Commercial High (CSH) and Specialized Commercial (CS) District shall correspond to the Commercial High Office District (CHO) District.
- 2. Where the corresponding district for a parcel is consistent with its FLU designation, a rezoning shall not be required, provided that any development is consistent with the requirements of the corresponding district. Any application that requires Public Hearing approval shall be accompanied by an application to a current Zoning district. [Relocated to new Art. 3.A.3, Zoning District Consistency with Future Land Use Atlas (FLUA)]
- AD. Agricultural District

--- -

BE. Conservation District

CF. Residential Districts

DG.Commercial Districts

EH. PRA, Priority Redevelopment Area Districts

FI. Industrial Districts

GJ. Public and Institutional Districts

- Part 4. ULDC Art. 3.C.1.F, Agricultural Residential District, (page 122 of 231), is hereby amended as follows:
- CHAPTER C STANDARD DISTRICTS
- Section 1 Future Land Use (FLU) Designation and Corresponding Districts
 - F. Residential Districts
 - 1. AR, Agriculture Residential District

The AR district is to protect and enhance the rural lifestyle and quality of life of residents in areas designated rural residential, to protect watersheds and water supplies, wilderness and scenic areas, conservation and wildlife areas, and to permit a variety of uses that require non-urban locations but do not operate to the detriment of adjoining lands devoted to rural and residential purposes.

a. Previously Approved RSER and Non-residential Uses

The previously approved site in the RSER zoning district (Petition 1999-011 Everglades Farm Equipment Co.) requested before the effective date of this ordinance, may be developed as a conforming use-in accordance with an approved DOA. [Ord. 2005 – 002]

b. Special Agriculture Uses

Additional non-residential uses may be allowed in the AR/Rural/Exurban district with a SA FLU.

- c. Agricultural Uses in the U/S Tier
 - 1) Existing Agricultural Uses Applicability

Agricultural uses *in the U/S Tier* existing at the time of adoption of this Code permitting agricultural uses *in the U/S Tier* shall be considered conforming. Any expansion of existing agricultural uses shall be consistent with subject to all applicable requirements and subject to review and/or approval by the appropriate staff or review board as identified in this Code.

2) New Agricultural Uses

Agricultural uses not listed as permitted in the U/S Tier shall only be permitted as an interim use subject to Class A conditional use approval. The AR Zoning District shall be considered consistent with all FLUA designations in the U/S Tier for the purpose of permitting agricultural uses. [Relocated to new Art. 3.A.3.B, Standard District Exceptions and Limitations]

(This space left blank intentionally.)

Notes:

<u>Underlined</u> indicates <u>new</u> text. If being relocated destination is noted in bolded brackets [Relocated to:]. <u>Stricken</u> indicates text to be <u>deleted</u>.

3

Part 5. ULDC Art. 3.E, Planned Unit Development Districts (PDDS), (pages 138-139, 158, 170-171, 176, 179 and 182 of 231), is hereby amended as follows:

PLANNED DEVELOPMENT DISTRICTS (PDDS) 4 **CHAPTER E**

Section 1 General

6 7

8

9

10

11

12

5

A. General

Applicability

In addition to the other Articles in this Code, the requirements of this Chapter shall apply to all PDDs, modifications to previously approved PDDs, and modifications to previously approved special exceptions for planned developments, unless otherwise stated.

Previous Approvals

17 18 19

30

31

Previously approved planned developments with a valid development order that does not conform to provisions in this Code shall be considered conforming in accordance with Art. 1.E, Prior Approvals, where in compliance with the requirements of Art. 3.A.3, Zoning District Consistency with Future Land Use Atlas (FLUA). Nonconforming uses shall comply with 1.F, Nonconformities, and any other applicable requirements, unless stated otherwise herein. [Ord. 2009-040]

1) Development Order Amendment

Shall be in compliance with Art. 3.A.3, Zoning District Consistency with Future Land Use Atlas (FLUA). Any DOA to a prior approval, including but not limited to additional requested uses, changes exceeding the thresholds for DRO amendments, rezoning, or any other Zoning process requiring BCC approval, shall be required to rezone to a PDD. An exception shall be permitted where the affected area of the request does not include all property owners and consent cannot be obtained. [Relocated to new Art. 3.A.3, Zoning District Consistency with Future Land Use Atlas (FLUA)]

B. FLU Consistency, FAR, Density, and Use Standards

1. Future Land Use (FLU) Designation

The FLU designation which correspond to each PDD are indicated in Table 3.E.1.B, FLU Designation and Corresponding Planned Development Districts. [Ord. 2009-040]

Table 3.E.1.B - FLU Designation and Corresponding Planned Development Districts ¹

	AGR ²	RR	LR1	LR2	LR3	MR5	HR8	HR12	HR18	MLU	EDC
PUD	≠	≠	≠	≠	≠	≠	≠	≠	≠	≠	
MHPD	≠	≠	≠	≠	≠	≠	≠	≠	≠		
MXPD								(3)	(3)		

	AGR ¹	RR	CL	CH	CLO	СНО	IND	INST	CRE	MLU	EDC
MUPD			≠	≠	≠	≠	₹	≠	≠	₹	≠
MXPD				≠		≠				≠	≠
PIPD							≠			≠	≠
RVPD		≠							≠		
LCC			✓	✓							

[Ord. 2008-037] [Ord. 2010-005]

- Check (✓) indicates the PDD corresponds to the FLU des gnations. Any application for a rezoning to a PDD shall be to PDD that corresponds to a FLU designation. [Ord. 2008-037]
- PDDs in the AGR Tier are limited to the 80/20 PUD OR 60/40 PUD. [Ord. 2006-004]
- MXPD shall be permitted when located at an intersection, as defined by the Plan, or when adjacent to a parcel with a Cl

[Relocated to new Art. 3.A.3, Zoning District Consistency with Future Land Use Atlas (FLUA)] [Renumber Accordingly]

Planned Unit Development (PUD) Section 2

35 36 37

38 39

40

41

42

43

32

33

34

A. General

The requirements of this Section shall apply to all PUDs, modifications to previously approved PUDs, and modifications to previous approvals specified in Art. 3.A.3.A.2, Planned Development Districts previously approved special exceptions for PUDs, unless otherwise stated. Refer to Art. 3.E.1.A.2.a, Previous Approvals, for additional requirements. [Ord. 2009-040] [Relocated to new Art. 3.A.3, Zoning District Consistency with Future Land Use Atlas (FLUA)]

Notes:

<u>Underlined</u> indicates <u>new</u> text. If being relocated destination is noted in bolded brackets [Relocated to:]. Stricken indicates text to be deleted.

Italicized indicates text to be relocated. Source is noted in bolded brackets [Relocated from:].

EXHIBIT K

CRITERIA FOR REZONING SUMMARY OF AMENDMENTS

- 1		
2		

Section 3 Multiple Use Planned Development (MUPD)

A. General

2. Applicability

The requirements of this Section shall apply to all MUPDs, modifications to previously approved MUPDs, and modifications to previous approvals specified in Art. 3.A.3.A.2. Planned Development Districts previously approved special exceptions for large-scale community or regional shopping centers (30,000 square feet or 50,000 square feet of total floor area or more), Planned Commercial Developments (PCDs), Planned Neighborhood Commercial Developments (PNCDs), Planned General Commercial Developments (PGCDs), Planned Office Business Parks (POBPs) and Planned Industrial Developments (PIDs), unless otherwise stated. Refer to Art. 3.E.1.A.2.a, Previous Approvals, for additional requirements. [Ord. 2009-040] [Relocated to new Art. 3.A.3, Zoning District Consistency with Future Land Use Atlas (FLUA)]

 Section 5

Planned Industrial Park Development (PIPD)

A. General

2. Applicability

The requirements of this Section shall apply to all PIPDs, modifications to previously approved PIPDs, and modifications to previous approvals specified in Art. 3.A.3.A.2, Planned Development Districts previously approved special exceptions for PIPDs, unless otherwise stated. Refer to Art. 3.E.1.A.2.a, Previous Approvals, for additional requirements. [Ord. 2009-040] [Relocated to new Art. 3.A.3, Zoning District Consistency with Future Land Use Atlas (FLUA)]

Section 6

A. General

Mobile Home Planned Development District (MHPD)

2. Applicability

The requirements of this Section shall apply to all MHPDs, modifications to previously approved MHPDs, and modifications to previous approvals specified in Art. 3.A.3.A.2, Planned Development Districts previously approved special exceptions for MHPDs, unless otherwise stated. Refer to Art. 3.E.1.A.2.a, Previous Approvals, for additional requirements. [Ord. 2009-040] [Relocated to new Art. 3.A.3, Zoning District Consistency with Future Land Use Atlas (FLUA)]

...

Section 7 Recreational Vehicle Planned Development District (RVPD)

A. General

2. Applicability

The requirements of this Section shall apply to all RVPDs, modifications to previously approved RVPDs, and previous approvals specified in Art. 3.A.3.A.2, Planned Development Districts modifications to previously approved special exceptions for RVPDs, unless otherwise stated a rezoning is required pursuant to Art. 3.A.3, Zoning District Consistency with Future Land Use Atlas (FLUA). [Relocated to new Art. 3.A.3, Zoning District Consistency with Future Land Use Atlas (FLUA)]

(This space left blank intentionally.)

Notes:

<u>Underlined</u> indicates <u>new</u> text. If being relocated destination is noted in bolded brackets [Relocated to:]. <u>Stricken</u> indicates text to be <u>deleted</u>.

EXHIBIT K

CRITERIA FOR REZONING SUMMARY OF AMENDMENTS

Part 6. ULDC Art. 3.F.1.E, Residential Density and Plan Land Use Designations and Density (page 157 of 195), is hereby amended as follows:

4 CHAPTER F TRADITIONAL DEVELOPMENT DISTRICTS (TDDS)

Section 1 General Provisions for TDDs

Densit

E. <u>FLUA Consistency, FAR</u> and Residential Density and Plan Land Use Designations and Density

The Plan land use designations which correspond to the various TDDs shall be determined by Table 3.F.1.E, TDD Corresponding Land Use.

1. Land Use Categories

Any application for a rezoning to a TDD shall be in accordance with Art. 3.A.3, Zoning District Consistency with Future Land Use Atlas (FLUA). The Land Use categories in the Plan, which correspond to each TDD are indicated in Table 3.F.1.E, TDD Corresponding Land Use.

Table 3.F.1.E - TDD Corresponding Land Use

		MR5 HR8	HR12 HR18	MLU	EDC
TND ✓	4 4	4 4	4 4	-↓	4
TTD ↓	4 4	4 4	4 4	↓	
AGR RR CL	CH CLO C	CHO IND	INST CRE	MLU	EDC
TMD √	→ →	↓		→	√

Legend: Check $(\sqrt{})$ indicates the TDD corresponds to the FLU category. Any application for a rezoning to a TDD shall be to a TDD that corresponds to a FLU designation. **[Ord. 2008-037]**

[Relocated to new Art. 3.A.3, Zoning District Consistency with Future Land Use Atlas (FLUA)]

<u>Underlined</u> indicates <u>new</u> text. If being relocated destination is noted in bolded brackets [Relocated to:]. <u>Stricken</u> indicates text to be <u>deleted</u>.

EXHIBIT L

DAY CARE SUMMARY OF AMENDMENTS

2	Part 1.	ULDC Art. 1.I.2.D.5, Day Care [Related to Definitions] (page 50 of 114), is hereby amended as follows:
4	CHAPTER	I DEFINITIONS & ACRONYMS
5	Section 2	Definitions
6 7 8 9 10 11 11 12 13 14 15 16 17 18 19 22 22 22 22 22 24 25 26 27 28	D. Te r 5.	 Day Care - An establishment that provides care, protection and supervision for children when licensed by the Palm Beach County Health Department, or for adults when licensed by the Agency for Health Care Administration (AHCA), as specified below: General - A Day Care an establishment licensed by the Health Department, which provides care, protection and supervision for 21 or more children or adults for a period of less than 24 hours per day on a regular basis. Limited - A Day Care an establishment licensed by the Health Department, which provides daytime care, protection and supervision for six to 20 children, or three to 20 adults, for a period of less than 13 hours per day on a regular basis. Limited day care does not include nighttime or overnight care. Family Day Care Home - An occupied residence in which custodial care is rendered to one to six children, inclusive, and for which the owner or operator receives a payment, fee, or grant for any of the children receiving care, whether or not operating for profit, shall be permitted by right in Residential Zoning districts, in accordance with F.S. § 125.0109, and exempt from any standards other than those applicable to residential uses. Large Family Child Care Home (LFCCH) - An occupied single family residence in which custodial care is regularly provided for up to 12 children, and for which the owner or operator receives a payment, fee, or grant for any of the children receiving care, whether or not operated for profit, and has at least two-full time child care personnel on the premises during the hours of operation. One of the full-time child care personnel must be the owner or occupant of the residence.
29 30 31 32	Part 2. CHAPTER	ULDC Art. 1.I.3, Abbreviations and Acronyms (page 112 of 114), is hereby amended as follows: I DEFINITIONS & ACRONYMS
34	Section 3	Abbreviations and Acronyms
35 36	<u>LFCCH</u>	Large Family Child Care Home
37 38	Part 3.	ULDC Art. 4.B.1.A.40, Day Care [Related to Supplementary Use Standards] (page 46-47 of 166), is hereby amended as follows:
39	CHAPTER	B SUPPLEMENTARY USE STANDARDS
10 11 12		Uses finitions and Supplementary Standards for Specific Uses Day Care
13 14 15 16		An establishment that provides care, protection and supervision for children when licensed by the Palm Beach County Health Department, or for adults when licensed by the Agency for Health Care Administration (AHCA), as specified below: a. General
17 18 19 50		 A Day Care An establishment licensed by the Health Department, which provides care, protection and supervision for 21 or more children or adults for a period of less than 24 hours per day on a regular basis. b. Limited
51 52 53 54 55		A Day Care An establishment licensed by the Health Department, which provides daytime care, protection and supervision for six to 20 children, or three to 20 adults, for a period of less than 13 hours per day on a regular basis. Limited Delay Ceare does not include nighttime or overnight care. C. Family Day Care Home
56 57 58		An occupied residence in which custodial care is rendered to one to six children, inclusive, and for which the owner or operator receives a payment, fee, or grant for any of the children receiving care, whether or not operating for profit, shall be permitted by right

Notes:

 $\underline{\text{Underlined}} \text{ indicates } \underline{\text{new}} \text{ text. } \text{If being relocated destination is noted in bolded brackets } \textbf{[Relocated to:]}.$ Stricken indicates text to be deleted.

Italicized indicates text to be relocated. Source is noted in bolded brackets [Relocated from:].

EXHIBIT L

DAY CARE SUMMARY OF AMENDMENTS

in Residential Zoning Districts, in accordance with F.S. § 125.0109, and exempt from any standards other than those applicable to residential uses.

d. Large Family Child Care Home (LFCCH)

An occupied single family residence in which custodial care is regularly provided for up to 12 children, and for which the owner or operator receives a payment, fee, or grant for any of the children receiving care, whether or not operated for profit, and has at least two-full time child care personnel on the premises during the hours of operation. One of the full-time child care personnel must be the owner or occupant of the residence. The use shall be subject to the following:

1) Applicability

2

3

4 5

6

7

8

9

10

11

12 13 14

15

16 17

18

19

20

21

22

23

24

25

26

27

28

29

30

31

32

33

34

35

36 37

38

39 40

41 42

43 44

45 46

47

48 49

50

51

52 53

54 55

56

57 58

59

60

61 62

63 64

65 66 Provide documentation that the establishment has operated as a licensed Family Day Care Home for at least two years and meet other licenses and regulations established by the PBC Health Department including the maximum number of children permitted.

2) Zoning District Limitation

Shall be permitted only in Residential Zoning Districts where Limited Day Care is allowed.

3) Approval Process

Shall be subject to DRO approval unless located on lots 20,000 square feet or more in which case the use shall be permitted by right.

4) Site Requirements

In addition to the property development regulations applicable to Single Family Residential, the following shall apply:

a) Outdoor Activity Area

All outdoor activity area provisions applicable to a Day Care shall apply.

b) Drop Off

Shall comply with all drop-off access standards applicable to Day Care.

c) Parking

Shall provide at least four parking spaces including those required for a Single Family residential unit. Parking dimensions shall comply with Art. 6, PARKING.

d) Site Egress

Shall not allow backward egress from a driveway or parking area into a street.

e) Signage

Signs shall not be permitted.

[Renumber accordingly]

...

g. Airport Zoning Overlay

The establishment of new Limited or General Day Care facilities shall be prohibited in accordance with Art. 16.C.1.E.2, Prohibited Land Uses.

[Renumber accordingly]

h. Outdoor Activity Area

...

2) Child Care Square Footage

Shall be in compliance with the Palm Beach County Rules and Regulations Governing Child Care Facilities contained in Section D of Article X of Chapter 1 of Appendix D to the Palm Beach County Code, as may be amended.

a) Genera

A child day care shall provide a minimum of 1,500 square feet of outdoor activity area or 75 square feet of outdoor activity area for each child (licensed capacity), whichever produces the larger area. The Child Care Facilities Board may approve a reduction in the size of this area where the operator utilizes split shifts. Under no circumstances shall the outdoor activity area be reduced to less than the area required to accommodate one third of the area required by this standard.

b) Infants

Where a child day care is limited solely to the care of infants (two years of age and younger), the outdoor activity area provided shall be a minimum of 45 square feet per child. The Child Care Facilities Board may approve a reduction in the size of this area where the operator utilizes split shifts. Under no circumstances shall the outdoor activity area be reduced to less than one-half of the area required by this standard.

3e) Location of Outdoor Play Equipment

[Renumber Accordingly]

Notes:

<u>Underlined</u> indicates <u>new</u> text. If being relocated destination is noted in bolded brackets [Relocated to:]. <u>Stricken</u> indicates text to be <u>deleted</u>.

Italicized indicates text to be relocated. Source is noted in bolded brackets [Relocated from:].

EXHIBIT L

DAY CARE SUMMARY OF AMENDMENTS

Part 4. ULDC Art. 16.C.1.E.2, Prohibited Land Uses [Related to General Land Use Regulations-Off-Airport Land Use Compatibility Schedule (Appendix 8)], (page 11 of 14), is hereby 2 3

amended as follows:

5

6

7

8

9

10 11

12

13

14 15

16

17

18

19 20

21

22

23

24

25

26

AIRPORT LAND USE REGULATIONS 4 **CHAPTER C**

Section 1 **Airport Land Use Regulations**

E. General Land Use Regulations-Off-Airport Land Use Compatibility Schedule (Appendix 8)

2. Prohibited Land Uses

- In no case shall a new educational facility, Limited or General Day Care, or a public or private school be permitted at either end of a runway within an area that extends five statute miles in a direct line along the centerline of the runway and which has a width of the length of ½ the runway.
 - 1) Nothing in subsection a. above shall be construed to require the removal, alteration, sound conditioning, or other change, or to interfere with the continued use or expansion to contiguous properties of any public or private educational structure in existence, or real property in use, on November 1, 1996. Construction of new education structures shall meet the provisions of Art. 16.B.1.H, Airspace Height Review Procedures, and the provision of sound insulation materials in accordance with established architectural and acoustical principles as contained in document DOT/FAA/PP-92-5 (or later version), Guidelines for the Sound Insulation of Residences Exposed to Aircraft Operations, is encouraged.
 - 2) The language in subsection a. above shall not be construed to require the removal, alteration, sound conditioning, or other change, or to interfere with the continued use or expansion of any Limited or General Day Care use in existence, or real property in use, or with a valid development order prior the effective date of this Ordinance. Expansion or alterations of a Day Care located within the runway area that represents an increase in the number of occupants shall be prohibited.

Notes:

<u>Underlined</u> indicates <u>new</u> text. If being relocated destination is noted in bolded brackets [Relocated to:]. Stricken indicates text to be deleted.

EXHIBIT M

GAS AND FUEL RETAIL SUMMARY OF AMENDMENTS

2

3

Part 1. ULDC Art.1.I.2, Definitions (pages 39 and 49 of 114), is hereby amended as follows:

CHAPTER I DEFINITIONS & ACRONYMS

Definitions

4 Section 2

5 6

12 13 14

31 32

11

28 29 30

37 38

45 46

47

A. Terms defined herein or referenced Article shall have the following meanings:

107. Auto Service Station -an establishment primarily engaged in the retail sale of gasoline or motor fuels, including An auto service station may include accessory activities such as the sale of vehicle accessories or supplies, the lubrication of motor vehicles, the minor adjustment or minor repair of motor vehicles, the sale of convenience food items, or an accessory restaurant.

C. Terms defined herein or referenced Article shall have the following meanings:

101. Convenience Store - an establishment serving a limited market area and engaged in the retail sale of food, beverages, and other frequently or recurrently needed items for household use or consumption.

102. Convenience Store with Gas Sales - a convenience store an establishment engaged in the retail sale of food, beverages, and other frequently or recurrently needed items for household use or consumption, and which includes accessory gasoline retail sales of motor fuels to the general public.

G. Terms defined herein or referenced Article shall have the following meanings:

4. Gas and Fuel, Retail - an establishment engaged in the sale of motor fuels to the general public.

54. Gas and Fuel, Wholesale - the use of land for bulk storage and wholesale distribution of 2,500 gallons or more of flammable liquid, or 2,000 gallons water capacity or more of flammable gas, excluding below-ground storage which is clearly accessory to the principal use on the site.

[Renumber Accordingly.]

Part 2. ULDC Table 3.B.2.B, Airport Use Regulations (page 18 of 231), is hereby amended as follows:

Table 3.B.2.B - Airport Use Regulations

Use Type	Airport Related Uses	Non-Airport Related Uses	Corresponding Zoning District PDRs ⁽¹⁾	Note (2)	Use Applicable to Specific Airport			
		Residential Uses						
Security or Caretaker Quarter	S	S	CG or IG	119	All			
		Commercial Uses						
Gas and Fuel, Retail		<u>A</u>	<u>CG</u>	<u>18</u>	<u>All</u>			
[Ord. 2006-036] [Ord. 2008-003][Ord. 2010-009] [Ord. 2010-022]								

This space intentionally left blank.

Notes:

<u>Underlined</u> indicates <u>new</u> text. If being relocated destination is noted in bolded brackets [Relocated to:]. Stricken indicates text to be deleted.

Part 3. ULDC Table 3.B.14.E, WCRAO Sub-area Use Regulations (page 38 of 231), is hereby amended as follows:

Table 3.B.14.E - WCRAO Sub-area Use Regulations

NR	NRM	NG	NC	UG	UH	UI	NOTE (2)
	(Commercial (Jses	_	_	<u>-</u>	_
X	X	X	-	-	-	-	18
<u>X</u>	<u>X</u>	<u>X</u>					<u>18</u>
	NR X	<u> </u>	NR NRM NG		NR NRM NG NC UG	NR NRM NG NC UG UH	NR NRM NG NC UG UH UI

[Ord. 2006-004] [Ord. 2007-013] [Ord. 2009-040] [Ord. 2010-022]

Key

- Prohibited in Sub-area.
- Subject to Use Regulations of zoning district.
- Р Permitted by Right [Ord. 2007-013] [2009-040]
- Α Class A Conditional or Requested Use

Notes:

- 1.
- Limited to lots with a CH or IND FLU Designation and corresponding zoning district. [Ord. 2006-004]

 A number in the NOTE column refers to Art 4.B, Supplementary Use Standards, which are applicable to the use. [Ord. 2006-004] 2. 3.
- Adult entertainment shall also be prohibited as an accessory use to other principal uses within the sub-areas. [Ord. 2007-013]
- Limited to lots with a CH or CL FLU Designation and corresponding zoning district. [Ord. 2007-013]

ULDC Table 3.B.15.F, IRO Permitted Use Schedule (page 71 of 231), is hereby amended Part 4. as follows:

TABLE 3.B.15.F.- IRO PERMITTED USE SCHEDULE

				•										
Use Type	LAND USE		N O T E	Use Type	CL	C H	USE C L O	СНО	NOTE					
COMMERCIAL	USES					COMMERCIAL USES (CONTINUED)								
Auto Service Station	A	A			18	Gas and Fuel, Retail	<u>A</u>	<u>A</u>			<u>18</u>			
[Ord. 2010-005]					'									
KEY														
P Permitted by right.														
D Permitted subject to DRO approval.														
L Permitted only where accessory to a permitted use.														
S Permitted subject to Special Permit approval.														
A Permitted subject to Board of County Commission Approval.														

10

11 12 13

14 15 17

18

(This space intentionally left blank.)

Notes:

<u>Underlined</u> indicates <u>new</u> text. If being relocated destination is noted in bolded brackets [Relocated to:]. Stricken indicates text to be deleted.

GAS AND FUEL RETAIL SUMMARY OF AMENDMENTS

2

ULDC Table 3.E.1.B, PDD Use Matrix (pages 106-107 of 195), is hereby amended as Part 5. follows:

4

Table 3.E.1.B - PDD Use Matrix cont'd

I able 3	,. L.	1.6	, - 1			30	ivia	U 17		<i>)</i> 1110	u											
			PUD)				N	IUP	D			MX	PD	F	PIPE)			LC	C):	
		F	Pod	S				- 1	FLU	l			FL	U	Us	e Zo	ne			FL	_U	
		1	1	1	1		1															
Use Type	R	С	R	С	Α	С	С	С	С	С	ı	I	С	С	ı	С	I	М	R	С	С	N
			Е	ı	G	L	Н	L	Н	R	N	N	Н	Н	N	0	N	Н	٧	L	Н	0
			С	V	R			0	0		D	s		0	D	М	D	Р	Р			Т
					1							Т			1		1	D	D			E
					Р										L		G					
	Commercial Uses																					
																		П	П		П	
Auto Service Station		R				R	R				R		R		P	P	P				R	18
Gas and Fuel, Retail		<u>R</u>				<u>R</u>	<u>R</u>						<u>R</u>		<u>P</u>	<u>R</u>	<u>P</u>			<u>R</u>	<u>R</u>	<u>18</u>
[Ord. 2005-002] [Ord. 2006-004] [Ord. 2007-001] [Ord. 2	2007	7-01	3] [0	Ord.	200	9-0	40]	[Ore	d. 2	010-	-005] [0	rd.	201	0-00	9]						
Notes:																						
P Permitted by right																						
D Permitted subject to approval by the DRO																						
S Permitted in the district only if approved by Specia	l Pe	rmit																				
D D 30 11 11 11 11 11 11 11 11 11 11 11 11 11																						

5

Permitted in the district only if approved by the Board of County Commissioners (BCC) as a requested use.

6

Part 6. ULDC Table 4.A.3.A – Use Matrix (pages 14 -15 of 166), is hereby amended as follows:

Table 4.A.3.A - Use Matrix Continued

							Zo	nin	g Di	stric	ct/O	verl	ay							
	Agriculture/ Conservation				Residential						Commercial						lustr	y/Pu	blic	N
Use Type	P A A		Α	Α	R	R	R	RR		С	С	С	С	С	С	I	ı	Р	I	0
		G	Р	R	υ	Ε	Т	s	М	N	L	С	Н	G	R	L	G	0	Р	Т
		R		s	s						О		0		Е				F	E
				Α	Α															
					Cor	nm	erci	al U	se											
Auto Service Station												A		A		₿	Đ			18
Gas and Fuel, Retail										<u>A</u>		<u>A</u>		<u>A</u>		<u>B</u>	<u>D</u>			<u>18</u>

[Ord. 2005-002] [Ord. 2006-004] [Ord. 2006-036] [Ord. 2007-001] [Ord. 2010-005] [Ord. 2010-009].

Key:

Permitted by right

D Permitted subject to approval by the DRO

Permitted in the district only if approved by Special Permit S

В Permitted in the district only if approved by the Zoning Commission (ZC)

Permitted in the district only if approved by the Board of County Commissioners (BCC)

9 10 11

12

ULDC Art. 4.B.1.A.18, Auto Service Station (pages 35-37 of 166), is hereby amended as Part 7. follows:

13 **CHAPTER B** SUPPLEMENTARY USE STANDARDS

14 Section 1 Uses

A. Definitions and Supplementary Standards for Specific Uses

19

18. Gas and Fuel, Retail Auto Service Station

An establishment primarily engaged in the retail sale of motor fuels to the general public. An auto service station may include accessory activities such as the sale of vehicle accessories

Notes:

<u>Underlined</u> indicates <u>new</u> text. If being relocated destination is noted in bolded brackets [Relocated to:]. Stricken indicates text to be deleted.

Italicized indicates text to be relocated. Source is noted in bolded brackets [Relocated from:].

EXHIBIT M

GAS AND FUEL RETAIL SUMMARY OF AMENDMENTS

or supplies, the lubrication of motor vehicles, the minor adjustment or minor repair of motor vehicles, the sale of convenience food items, or an accessory restaurant.

a. Approval Criteria

2

4

5

6

7

8

9

10 11

12 13

14 15

16

17

18 19

20

21 22

23

24

25 26

27

28

29 30

31

32

33

34 35

36

37

38

39

40 41

42

43

44 45 46

47 48

49 50

51

52 53

54

55

56

57 58

59

60

61 62

63

64 65

66 67 Prior to approving a <u>Conditional</u> <u>conditional</u> or <u>Requested Use</u> <u>requested use</u> for <u>Retail</u> <u>Gas and Fuel</u> <u>an auto service station</u>, the BCC shall make a finding that the use is appropriately located. In making the determination that the use is appropriately located, the BCC shall consider whether or not:

- 1) Adequate ingress and egress have been provided. [Ord. 2006-004]
- Adequate buffering and setbacks from residential areas have been provided. [Ord. 2006-004]
- Sufficient vehicle stacking, circulation, access, and area for turning movements have been provided. [Ord. 2006-004]
- 4) The number of fueling positions proposed is excessive. [Ord. 2006-004]
- 5) There are an excessive number of similar stations in the vicinity. [Ord. 2006-004]

b. Location Criteria

1) Intersection Criteria

A maximum of two Retail Gas and Fuel, Convenience Store with Gas Sales, auto service stations convenience stores with gas sales, or any combination thereof, shall may be permitted at an intersection pursuant to Art. 5.E.2.B, Intersection Criteria. [Ord. 2006-004]

2) Separation Criteria

Retail Gas and Fuel An auto service station shall be separated from any other Retail Gas and Fuel, or Convenience Store with Gas Sales, auto service station or convenience store with gas sales pursuant to Art. 5.E.2.C.1. [Ord. 2006-004]

3) CL FLU in U/S Tier

Where permitted in a Use Matrix, Retail Gas and Fuel An auto service station with a CL FLU designation shall also comply with the Major Intersection Criteria in Article 5.E.1, Major Intersection Criteria. [Ord. 2006-004]

4) CL FLU in Rural, Exurban, Glades and Agriculture Reserve Tiers

Where permitted in a Use Matrix, Retail Gas and Fuel An auto service station shall also be located within 1,000 feet of at the intersection of one collector and arterial street, or two arterial streets, as listed in the Florida Department of Transportation (FDOT) PBC Federal Functional Classification Table. [Ord. 2006-004]

5) WCRA Overlay

Retail Gas and Fuel Auto Service Stations are is prohibited in the NR, NRM, and NG sub-areas, as per Table 3.B. 1415.E – WCRAO Sub-area Use Regulations. [Ord. 2006-004]

c. Collocated <u>Uses</u> Restaurant

Other uses, such as general repair and maintenance, general retail sales, restaurants, convenience stores, and car washes A restaurant may be collocated with retail gas and fuel an auto service station and subject to the Supplementary Use Standards use regulations applicable to the Collocated Use restaurant. [Ord. 2006-004]

d. Parking for Accessory Automatic Car Wash

Parking for an accessory automatic car wash may be exempt from the parking requirements of Table 6.A.1.B, Minimum Off-Street Parking and Loading Requirements, subject to DRO approval. [Ord. 2006-004]

e. Additional Accessory or Collocated Use Standards

1) Enclosed Repair

All accessory repair activities shall be conducted within an enclosed structure. No outdoor storage of disassembled vehicles, or parts thereof, shall be permitted on site.

2) Delivery Vehicles

Parking of delivery vehicles shall be permitted only within a designated loading space. Overnight parking of delivery vehicles on-site shall be prohibited.

3) Vehicle Testing

Vehicles shall not be tested off-site on residential streets.

4) Loudspeakers

No outdoor speaker or public address systems audible off-site shall be permitted.

f. TMD and LCC Districts

Retail Gas and Fuel Automotive service stations shall *only* be permitted only on sites that are within 500 feet of the perimeter of the development. The maximum site area is per station shall not exceed 10,000 square feet of GFA. Gasoline pumps shall be located in the rear or side of a building with access from an alley, interior parking area, or a street not designated as a main street. [Ord. 2010-005]

g. Infill Redevelopment Overlay (IRO) Approval Process Exceptions

Retail Gas and Fuel An automotive service station located on a parcel with a CH FLU designation within the Core Transect Zone may be approved by the DRO. [Ord. 2010-005]

Notes:

<u>Underlined</u> indicates <u>new</u> text. If being relocated destination is noted in bolded brackets [Relocated to:]. <u>Stricken</u> indicates text to be <u>deleted</u>.

Italicized indicates text to be relocated. Source is noted in bolded brackets [Relocated from:].

EXHIBIT M

GAS AND FUEL RETAIL SUMMARY OF AMENDMENTS

2 3 4 5

15

16

10

17 18

> > 24

19

h. Previously Approved Auto Service Stations

A prior approval for an Automotive Service Station shall correspond to Retail Gas and An Auto Service Station that complies with the requirements for Retail Gas and Fuel shall not be considered a Non-conforming Use. Any other approved uses shall be subject to the Additional Accessory or Collocated Use standards above.

i h. Nonconformities

For Retail Gas and Fuel or a Automotive Service Station an automotive service station with gasoline sales, the applicant may be allowed to either increase the floor area of the store or increase the number of pumps subject to the percentage ten percent limitation of Art. 1.F, Nonconformities, and approval of a Traffic Study by the Engineering Department. [Ord. 2010-005]

Part 8. ULDC Art. 4.B.1.A.37, Convenience Store with Gas Sales (pages 45-46 of 166), is hereby amended as follows:

CHAPTER B SUPPLEMENTARY USE STANDARDS

Section 1 Uses

A. Definitions and Supplementary Standards for Specific Uses

37. Convenience Store with Gas Sales

A convenience store which includes accessory gasoline retail sales to the general public.

Nonconformities

For a Convenience Store with Gas Sales convenience store with gasoline sales, the applicant may be allowed to either increase the floor area of the store or increase the number of pumps subject to the percentage ten percent limitation of Art. Nonconformities, and approval of a Traffic Study by the Engineering Department. [Ord. 2010-005]

ULDC Table 6.A.1.B, Minimum Off-Street Parking and Loading Requirements (page 45-Part 9. 5 of 38), is hereby amended as follows:

Table 6.A.1.B - Minimum Off-Street Parking and Loading Requirements - Cont'd

Use Type: Commercial	Parking ¹	Loading ²					
Auto service station Gas and Fuel, Retail	1 space per 250 sq. ft., excluding bays; plus 2 spaces per repair bay	€					
Ord. 2005-0021 [Ord. 2009-040]							

Loading Key:

Standard "A" - One space for the first 5,000 square feet of GFA, plus one for each additional 30,000 square feet of GFA

Standard "B" - One space for the first 10,000 square feet of GFA, plus one for each additional 15,000 square feet of GFA

Standard "C" - One space for the first 10,000 square feet of GFA, plus one for each additional 100,000 square feet of GFA.

Standard "D" - One space for each 50 beds for all facilities containing 20 or more beds

Standard "E" - One space for the first 10,000 square feet of GFA, plus one for each additional 20,000 square feet of GFA. The space shall be a minimum of 12 feet in width and 18.5 feet in length for uses that require limited loading.

Notes:

<u>Underlined</u> indicates <u>new</u> text. If being relocated destination is noted in bolded brackets [Relocated to:]. Stricken indicates text to be deleted.

EXHIBIT N

GENERATORS SUMMARY OF AMENDMENTS

1		
2 3 4		_DC Art.3.F.2.A.7, Recreation Clubhouse Emergency Generators [Related to aditional Development District] (page 210 of 231), is hereby amended as follows:
5	CHAPTER F	TRADITIONAL DEVELOPMENT DISTRICTS (TDDS)
6	Section 2	General Standards
7 8	A. Applic	cability Illowing standards shall apply to all TDDs:
9	1110 10	nowing standards shall apply to all 100s.
10	7. Re	ecreation Clubhouse Emergency Generators
11		permanent emergency generator shall be required for all TDD clubhouses 2,500 20,000
12		puare feet or greater, and shall meet the standards of Art. 5.B.1.A.18, Permanent
13	Ge	enerators. [Ord. 2006-004]
14		
15	Dant O III	DO Art F.D.4. A 40 a 0) a). Frequetions [Delated to Democrate of Operations] (none 04 of
16 17		LDC Art.5.B.1.A.18.a.2).a), Exceptions [Related to Permanent Generators] (page 24 of l), is hereby amended as follows:
18	CHAPTER B	ACCESSORY AND TEMPORARY USES
19	Section 1	Supplementary Regulations
20	A. Acces	ssory Uses and Structures
21		ermanent Generators
22	a.	Applicability
23		2) Type II and III CLF, Club Houses and Nursing or Convalescent Facility
24		A permanent emergency generator shall be required for all Type II and III CLFs,
25 26		Nursing or Convalescent Facilities, and PDD or TDD clubhouses 20,000 square feet,
26 27		or greater. [Ord. 2006-004] [Ord. 2007-013] a) Exceptions Exemptions
28		(1) Developments that have a BCC or DRO approved plan that graphically
29		indicates a clubhouse(s) shall be exempt from the generator requirement
30		except for projects that exceed 75 percent or more of the assessed value as
31		stated below. [Ord. 2007-013]
32		(2) Renovations or additions that do not exceed 75 percent or more of the
33 34		current assessed value Improvement Value may be exempt from these requirements in accordance with Art. 1.E.1.C.2, Structural Renovations and
34 35		Additions. [Ord. 2007-013]
36		(3) A PDD or TDD clubhouse located in the Coastal High Hazard Area as
37		defined by the Plan, shall be exempt from this requirement. [Ord. 2007-013]
38		(4) A PDD or TDD that has one or more clubhouses with a generator meeting
39		the requirements of this Section, shall be exempt for any other remaining
40		clubhouses within the development. [Ord. 2007-013]
41		•
42 42		
43 44		
45		
46		
47		
48		
49		
50		
51 52		
52 53		
53 54		
5 5		
56		
57		
58		
59		

Notes:

<u>Underlined</u> indicates <u>new</u> text. If being relocated destination is noted in bolded brackets [Relocated to:]. <u>Stricken</u> indicates text to be <u>deleted</u>.

Italicized indicates text to be relocated. Source is noted in bolded brackets [Relocated from:].

INTERPRETATIONS SUMMARY OF AMENDMENTS

Part 1. ULDC Art. 1.B.1, Interpretation (page 6 - 7 of 114), is hereby amended as follows:

3 CHAPTER B INTERPRETATION OF THE CODE

Section 1 Interpretations

A. Authority

 Interpretations to this Code and the Official Zoning Map shall be made by the Executive Director of PZB or designee with the following exceptions:

- 1. The Director of Parks and Recreations shall have the authority to interpret Art. 5.D, PARKS AND RECREATION RULES AND RECREATION STANDARDS;
- 2. The Executive Director of Palm Tran shall have the authority to make interpretations of Art. 5.H, MASS TRANSIT STANDARDS;
- 3. The County Engineer shall have the authority to make all interpretations of Art. 6.C, DRIVEWAYS AND ACCESS; Art. 11, SUBDIVISION, PLATTING, AND REQUIRED IMPROVEMENTS; and Art. 12, TRAFFIC PERFORMANCE STANDARDS;
- 4. The Impact Fee Coordinator shall have the authority to make all interpretations of Art. 13, IMPACT FEES;
- 5. The Director of ERM shall have the authority to make all interpretations of ART. 14, ENVIRONMENTAL STANDARDS and Article 4.D, EXCAVATION:
- <u>6.</u> The County Health <u>Department</u> Director shall have the authority to make all interpretations of Art. 15, HEALTH REGULATIONS;
- 7. The PBC Airport Director shall have the authority to interpret Art. 16, AIRPORT REGULATIONS; and,
- 8. The Flood Damage Prevention Administrator shall have the authority to interpret Art. 18, FLOOD DAMAGE PREVENTION.

Interpretations to this Code shall be made by the Executive Director of PZB, the County Engineer, the Director of ERM, the Impact Fee Coordinator, and the County Health Director. The County Engineer shall have the authority to make all interpretations of Art. 6.C, DRIVEWAYS AND ACCESS; ART. 12, TRAFFIC PERFORMANCE STANDARDS; and Art. 11, SUBDIVISION, PLATTING, AND REQUIRED IMPROVEMENTS. The Director of ERM shall have the authority to make all interpretations of ART. 14, ENVIRONMENTAL STANDARDS and Art. 4.D, EXCAVATION. The Impact Fee Coordinator shall have the authority to make all interpretations of Art. 13, IMPACT FEES. The County Health Director shall have the authority to make all interpretations of Art. 15, HEALTH REGULATIONS, the Clean Fill Ordinance, and the Environmental Control Rules I and II. The County Attorney shall have the authority to make all interpretations of Art. 5.F, LEGAL DOCUMENTS. The Executive Director of PZB shall have the authority to make interpretations of all other provisions of this Code and the Official Zoning Map.

[Partially relocated above]

B. Initiation

An interpretation may be requested by any landowner or person having a contractual interest in land in unincorporated PBC, or any person that has submitted an application for development order pursuant to the procedures of this Code.

C. Procedures

1. Submission of Request for Interpretation

A Request for Interpretation shall be submitted to the appropriate PBC official in a form established by that official and made available to the public. The request shall be accompanied by non-refundable fee established by the BCC. [Relocated under new section 2.D.6.C.1, Submission of Request for Interpretation]

2. Determination of Sufficiency

Within five working days after a Request for Interpretation has been submitted, the PBC official responsible for rendering the interpretation shall determine whether it is sufficient.

a. Insufficient

If the PBC official determines that the request is not sufficient, a written notice shall be served on the applicant specifying the deficiencies. The PBC official shall take no further action on the Request for Interpretation until the deficiencies are remedied. If the applicant fails to correct the deficiencies within ten working days, the Request for Interpretation shall be considered withdrawn.

b. Sufficient

When the Request for Interpretation is determined sufficient, the PBC official shall review and render an interpretation pursuant to the procedures and standards of this Article.

3. Rendering of Interpretation

Within 15 working days after the Request for Interpretation has been determined sufficient, the PBC official responsible for rendering the interpretation shall review and evaluate the request in light of the Plan, this Code, the Official Zoning Map, and consultation with the County Attorney, and render an interpretation. [Relocated under new section 2.D.6.C.3, Rendering of Interpretation]

Notes:

<u>Underlined</u> indicates <u>new</u> text. If being relocated destination is noted in bolded brackets [Relocated to:]. <u>Stricken</u> indicates text to be <u>deleted</u>.

Italicized indicates text to be relocated. Source is noted in bolded brackets [Relocated from:].

INTERPRETATIONS SUMMARY OF AMENDMENTS

D. Form

The interpretation shall be in writing and shall be sent to the applicant by mail within five working days after the interpretation is made by the appropriate PBC official.

E. Appeal

1. Initiation

Within 20 working days after issuance of the written interpretation the applicant may appeal the decision to the Board responsible for appeal, as provided in this Code.

2. Public Hearing

The Board [responsible for the appeal] shall hear the appeal within 40 working days of receipt of the appeal.

3. Standard of Review

At the appeal hearing, the Board [responsible for the appeal] shall consider the interpretation of the PBC official responsible for rendering the interpretation, and public testimony, in light of the Plan, this Code, and the Official Zoning Map. The Board shall not modify or reject the interpretation if it is supported by substantial competent evidence, unless the interpretation is found to be contrary to the Plan, this Code, or the Official Zoning Map.

F. Official Record

Each PBC official responsible for rendering an interpretation shall maintain a record of the interpretation and forward a copy to the Zoning Director. This record shall be available for public inspection, upon reasonable request, during normal business hours. [Relocated to new Art. 2.D.6.E, Official Records]

- Part 2. ULDC Art.1.C.2, District Boundaries (page 8 of 114), is hereby amended as follows:
- CHAPTER C RULES OF CONSTRUCTION AND MEASUREMENT
- Section 2 District Boundaries

In case of uncertainty, the <u>PZB Executive Director</u> Zoning Director shall interpret the intent of the Official Zoning Map to determine the location of boundaries. Where uncertainty exists concerning the boundary of a district on the Official Zoning Map, the following rules shall apply.

....

Part 3. ULDC Art. 2.A.1.G.4, Sufficiency Review (pages 16-17 of 80), is hereby amended as follows:

CHAPTER A GENERAL

Section 1 Applicability

G. Application Procedures

4. Sufficiency Review

The appropriate PBC official responsible for reviewing the application shall determine whether or not the application is sufficient or insufficient within ten days of submittal by reviewing the information required in the application and any additional data necessary to evaluate the application. Sufficiency review procedures specified in other Articles applicable to particular agencies may supersede these provisions, unless stated otherwise. [Ord. 2005-041]

••••

b. Insufficiency

If an application is determined to be insufficient, staff shall provide a written notice to the applicant specifying the deficiencies. The notice shall be mailed within ten days of receipt of the application.

- 1) No further action shall be taken on the application until the deficiencies are remedied.
- 2) If amended and determined to be sufficient, the application shall be processed in accordance with Art. 2.A.1.G.4.a, Sufficiency. **[Ord. 2005-041]**
- 3) If the deficiencies are not remedied within 20 days of the written notice, the application shall be considered withdrawn. [Ord. 2005-041]

(This space intentionally left blank.)

Notes:

<u>Underlined</u> indicates <u>new</u> text. If being relocated destination is noted in bolded brackets [Relocated to:]. <u>Stricken</u> indicates text to be <u>deleted</u>.

Italicized indicates text to be relocated. Source is noted in bolded brackets [Relocated from:].

INTERPRETATIONS SUMMARY OF AMENDMENTS

Part 4. 2 ULDC Art. 2.D, Administrative Process (page 41 of 80), is hereby amended as follows:

3 CHAPTER D **ADMINISTRATIVE PROCESS**

Section 6 Interpretations

4

5

6 7 8

9

10

11 12

13

14

15

16 17

18

19

20

21

22

23

24

25

26

27 28

29

30

31

32

33

34

To establish a process for Interpretations of this Code as defined in Article 1.B, INTERPRETATION OF THE CODE.

B. Applicability

Any owner of a parcel of land, and person with a contractual interest in a parcel of land, or any person submitting a Development Order application for a parcel of land may request an interpretation on how one or more provisions in the Code or the Official Zoning Map apply to that parcel of land.

C. Procedures

1. Submission of Request for Interpretation

A request for interpretation shall be submitted to the appropriate PBC official in a form established by that official and made available to the public. The request shall be accompanied by fee established by the BCC. [Partially relocated from Art. 1.B.1.C.1, Submission of Request for Interpretation]

2. Sufficiency Determination

All interpretation requests are subject to requirements pursuant to Art. 2.A.1.G.4, Sufficiency Review.

Rendering of Interpretation

Within 30 days after the request for interpretation has been determined sufficient, the PBC official responsible for rendering the interpretation shall review and evaluate the request in light of the Plan, this Code, the Official Zoning Map, and consultation with the County Attorney, and render an interpretation. The interpretation result shall be in writing and shall be mailed to the applicant. [Relocated from Art. 1.B.1.C.3, Rendering of Interpretation]

D. Appeal

A person applying for an interpretation pursuant to this section may seek an appeal according to Art. 2.A.1.S, Appeal.

E. Official Record

Each PBC official responsible for rendering an interpretation shall maintain a record of the interpretation and forward a copy to the Zoning Director. This record shall be available for public inspection, upon reasonable request, during normal business hours. [Relocated from Art. 1.B.1.F, Official Record]

39

40

41

42

43

44

45

46 47

48

49

50

51

Part 5. ULDC Art. 2.G.4.A, Building Director (page 75 of 80), is hereby amended as follows:

CHAPTER G DECISION MAKING BODIES

Section 4 STAFF OFFICIALS

A. Building Director Official

Jurisdiction, Authority and Duties

In addition to the jurisdiction, authority and duties which may be conferred upon the Building ctor Official of PZB by other provisions of PBC Code, the Building Director Official of PZB shall have the following jurisdictions, authority and duties under this Code:

- to interpret Article 18, Flood Damage Prevention when the Building Official is also the Flood Damage Prevention Administrator.
- ab. to review and approve, approve with conditions, or deny applications for development permits for building permits; and
- bc. to review and approve, approve with conditions, or deny applications for development permits for certificates of occupancy or completion.

52 53 54

55

58 59

ULDC Art. 2.G.4.K.2.a, [Jurisdiction, Authority and Duties related to PZB Executive Part 6. Director], (page 79 of 80), is hereby amended as follows:

56 CHAPTER G **DECISION MAKING BODIES**

Section 4 **STAFF OFFICIALS** 57

Executive Director of Planning, Zoning and Building

2. Jurisdiction, Authority and Duties

Notes:

Underlined indicates new text. If being relocated destination is noted in bolded brackets [Relocated to:]. Stricken indicates text to be deleted.

Italicized indicates text to be relocated. Source is noted in bolded brackets [Relocated from:].

INTERPRETATIONS SUMMARY OF AMENDMENTS

In addition to the jurisdiction, authority, and duties which may be conferred upon the Executive Director of PZB by other provisions of PBC Code and PBC Charter, the Executive Director of PZB shall have the following jurisdiction, authorities, and duties under this Code:

a. to review and render interpretations to all provisions of this Code and the Official Zoning Map, except for those articles listed under Art. 1.B.1.A, Authority. Article 6.C, DRIVEWAYS AND ACCESS, Article 11, SUBDIVISION, PLATTING, AND REQUIRED IMPROVEMENTS, Article 12, TRAFFIC PERFORMANCE STANDARDS, Article 13, IMPACT FEES, Article 14, ENVIRONMENTAL STANDARDS, Article 15, HEALTH REGULATIONS, Article 16, AIRPORT REGULATIONS. The PZB Executive Director may delegate interpretation of articles subject to his/her authority and Official Zoning Map to the appropriate Division Director within the Department.

.

Part 7. ULDC Art. 2.G.4.M.2, Jurisdiction, Authority and Duties [Related to the Planning Director] (page 80 of 80), is hereby amended as follows:

CHAPTER G DECISION MAKING BODIES

Section 4 STAFF OFFICIALS

M. Planning Director

2. Jurisdiction, Authority and Duties

In addition to the jurisdiction, authority and duties which may be conferred upon the Planning Director of PZB by other provisions of PBC Code, the Planning Director of PZB shall have the following jurisdictions, authority and duties under this Code:

- to undertake the current and long range comprehensive planning responsibilities of PBC under F.S.§ 63.3161 et seq., as amended;
- to review the Plan every seven years;
- c. to recommend annually any necessary amendments to the Plan;
- d. to accept, review and prepare staff reports recommending approval, approval with conditions, or denial of applications for Site Specific (FLUA) amendments to the Plan;
- e. to administer the process of Development of Regional Impact (DRI) review for projects within municipalities in PBC;
- f. to interpret and decide on application for Entitlement Density and Intensity and Density for Workforce Housing Program (WHP) and Affordable Housing Program (AHP); and,
- g. to interpret the Agricultural Enclave Overlay (AGEO) Conceptual Plan.

Part 8. ULDC Art. 5.E.4.E.2, Applicability [Related to Outdoor Lighting] (page 51 of 90), is hereby amended as follows:

CHAPTER E PERFORMANCE STANDARDS

Section 4 Nuisances

E. Outdoor Lighting

2. Applicability

All outdoor lighting shall be subject to the requirements of Table 5.E.4.D - 15, Illumination Levels, and Table 5.E.4.D - 16, Maximum Permitted Luminaire Height, unless exempted or permitted to deviate as described herein. Lighting not specifically listed may be classified by the Executive Director Zoning Director of PZB pursuant to Art. 1.B, Interpretation of the Code. In Addition to the standards in this Section, outdoor lighting shall be consistent with Article 14, Environmental Standards. [Ord. 2005-041]

Part 9. ULDC Art. 18.A.1.A, Authority [Related to Flood Damage Prevention] (page 3 of 12), is hereby amended as follows:

CHAPTER A FLOOD DAMAGE PREVENTION

56 Section 1 General

A. Authority

Chapter 125, Florida Statutes, authorizes the legislative and governing body of PBC the power to establish and administer programs of flood control; and the BCC of PBC, Florida has the responsibility to adopt regulations designed to promote the public health, safety and general

Notes:

<u>Underlined</u> indicates <u>new</u> text. If being relocated destination is noted in bolded brackets [Relocated to:]. <u>Stricken</u> indicates text to be <u>deleted</u>.

Italicized indicates text to be relocated. Source is noted in bolded brackets [Relocated from:].

INTERPRETATIONS SUMMARY OF AMENDMENTS

welfare of its citizens. The Palm Beach County Building Official shall interpret this section of the ULDC. [Ord. 2008-003]

....

H. Interpretation

In the interpretation and application of this Article all provisions shall be considered as minimum requirements, liberally construed in favor of the governing body, and deemed neither to limit nor repeal any other powers granted under state statutes. The Flood Damage Prevention Administrator shall be responsible for interpretations pertaining to this Article.

Notes:

<u>Underlined</u> indicates <u>new</u> text. If being relocated destination is noted in bolded brackets [Relocated to:]. <u>Stricken</u> indicates text to be <u>deleted</u>.

LION COUNTRY SAFARI SUMMARY OF AMENDMENTS

1 2 3		LDC Art. 1.I, Definitions and Acronyms (pages 68 and 112 of 114), is hereby amended s follows:
4	CHAPTER I	DEFINITIONS & ACRONYMS
5	Section 2	Definitions
6 7 8 9	<u>43.</u> <u>Li</u> <u>Co</u>	s defined herein or referenced Article shall have the following meanings: on Country Safari – for the purposes of Art. 3.E.2.G, RR PUD, shall mean the Lion ountry Safari Overlay, as established by FLUE Objective 1.11 of the Plan. er Accordingly]
10	Section 3	Abbreviations and Acronyms
10		Abbreviations and Acronyms
11	LCS L	<u> </u>
12 13	Part 2. UI	LDC Art. 2.A.1.G.3.d, Master Plan (page 14 of 80), is hereby amended as follows:
14	CHAPTER A	GENERAL
15	Section 1 Ap	oplicability
16 17 18 19 20 21 22 23 24 25 26 27 28 29 30 31 32 33 34 35 36 37 38	3. Pl	cation Procedures an Requirements Master Plan 1) Preliminary Master Plan (PMP) for Public Hearing Approval The BCC shall approve a PMP for the following PDDs: PUD, RVPD, MHPD, PIPD, PDDs with a MLU or EDC future land use designation; a PUD within the Lion Country Safari (LCS) where the transfer of density from other PDDs within the LCS is proposed; and, an application for a a) Preliminary Site Plan (PSP) or Subdivision Plan (PSBP) Options b) IR, UC, UI C. Lion Country Safari A Master Plan shall be required for any LCS PUD application that proposes to transfer density from the MUPD or RVPD in accordance with FLUE Objective 1.11, Lion Country Safari Overlay. All other Plans within the LCS shall be consistent with the Master Plan. 2) Final Master Plan (FMP) for Public Hearing Approval
39	CHAPTER E	PLANNED DEVELOPMENT DISTRICTS (PDDS)
40	Section 2	Planned Unit Development (PUD)
41 42 43 44 45 46 47 48 49 50 51 52 53		ural Residential ne following additional regulations apply to the PUDs in the RR FLU Designation.

Notes:

53 54

> <u>Underlined</u> indicates <u>new</u> text. If being relocated destination is noted in bolded brackets [Relocated to:]. <u>Stricken</u> indicates text to be <u>deleted</u>.

Italicized indicates text to be relocated. Source is noted in bolded brackets [Relocated from:].

.... A series of four bolded ellipses indicates language omitted to save space.

b. Conflicts

LION COUNTRY SAFARI SUMMARY OF AMENDMENTS

If a conflict exists between this Section and other Sections of this Code, the provisions of this Section shall apply to the extent of the conflict.

c. General

 The following additional standards apply to PUDs in the Rural and Exurban tiers except in the Central Western Communities Sector Plan area (Plan Map Series: Map LU3.1, Special Planning Areas Map), if governed by a Sector Plan pursuant provisions in the Plan.

1) Density

The density in a PUD with a rural residential FLU designation shall be based on the gross land area of the PUD and the FLU assignment in the Plan. No additional density shall be assigned as a bonus or through a transfer of development rights.

c. Lion Country Safari (LCS)

An application for a RR-PUD within the LCS that includes the transfer of density from the Lion Country Safari MUPD or RVPD, shall be limited to Option 1, Rural Cluster, and the following:

1) Purpose and Intent

The purpose of the LCS is to acknowledge the importance of the Lion Country Safari Park as a unique tourist attraction and recognize that the viability of the park is important for the Country's tourism industry, pursuant to Plan Objective 1.11, Lion Country Safari Overlay. The Overlay establishes a mechanism to encourage the preservation of the Safari Park (MUPD), RV Park (RVPD) and related commercial recreation activities, while allowing for residential development at an overall density that is compatible with the surrounding area. This is accomplished by allowing the density of the Safari and RV Parks (excluding hotel approval) to be transferred to the development area of a RR PUD within the boundaries of the Overlay.

2) Applicability

The LCS is approximately one square mile in size, generally located north of Southern Boulevard and West of Seminole Pratt and Whitney Road in Section 23, Range 40, Township 43, as depicted in the Special Areas Planning Map LU 3.1, in the Map Series of the Plan. The provisions of the LCS are optional, and shall only apply to projects that propose to relocate density from the Safari Park to a PUD within the boundaries of the Overlay.

3) Application Requirements

Any application that proposes to relocate density from the Safari or RV Parks to a RR PUD within the Overlay shall comply with the following:

a) Pre-Application Conference

Each application shall require a PAC in accordance with Art. 2.A.1.E, Pre-Application Conference.

b) Master Plan

A Preliminary or Final Master Plan shall be required to depict the overall boundaries of the LCS, include any Zoning approvals, identify Open Space Preserve Areas from which density will be relocated to the development area of a RR-PUD, location of access and interconnectivity, and related tabular data.

4) RR PUD Development Area

In addition to the Development Area requirements for a Rural Cluster PUD, the following shall apply:

- <u>a.</u> <u>Clustered residential units which provide a variety of lot sizes to allow for a range of housing choices;</u>
- b. Smaller sized lots shall be located towards the center of the Development Area and should transition to larger lot sizes located at the edge, adjacent to the existing residential neighborhoods.

5) Other Requirements

- a) Existing native vegetation and other natural features located within the LCS, including a minimum of 37 acres of upland native vegetation, shall be preserved. At the time a PUD is requested, higher quality upland native vegetation shall be preserved in accordance with Art. 14.C.7.B.3, Establishing Native Upland Preserves. This requirement shall not preclude the relocation of existing native upland preserves to other areas with higher quality upland native vegetation.
- b) Interconnectivity shall be provided between uses within the LCS. This shall not preclude the use of security gates within the RR PUD.
- c) A neighborhood serving commercial store of up to 3,500 square feet shall be permitted within the RVPD to serve campers, or should the RVPD be abandoned, the neighborhood store may be incorporated into a RR-PUD.
- d) Golf courses are prohibited within the LCS.

6) Additional Notification Requirements

<u>Pursuant to the adoption of a LCS Overall Master Plan, any subsequent applications for a Development Order Amendment within the boundaries of any designated Open</u>

Notes:

<u>Underlined</u> indicates <u>new</u> text. If being relocated destination is noted in bolded brackets [Relocated to:]. <u>Stricken</u> indicates text to be <u>deleted</u>.

LION COUNTRY SAFARI SUMMARY OF AMENDMENTS

Space Preserve Areas or associated RR-PUD shall provide for the following notification to all affected land owners and Property Owners Associations, as follows:

- a) The Notice shall describe the applicant's request for a DOA;
- b) The list of landowners and Property Owners' Association(s) shall be pursuant to the latest PBC Property Appraisal list;
- c) The Notice shall be sent to the landowners and Property Owners' Association(s) by certified mail within ten days of filing its applications; and,
- d) The applicant shall provide to the Zoning Division a copy of the Notice and written confirmation the Notice requirements have been satisfied.

d. Option 1 - Rural Cluster

1) Land Area

 A minimum of 100 acres.

2) Open Space

A minimum of 60 percent of the land area shall be designated on the master plan as contiguous and compact open space, unless otherwise determined by the Existing Resources and Site Analysis. Open space satisfying this requirement shall have a minimum width of 150 feet and be designated as common area on the master plan or dedication in perpetuity as a preserve, in accordance with Article 3.E.2.F.3.h, Perpetual Preservation.

a) Exception

- (1) Existing environmental, geological and historic resources identified in the site analysis required by Article 3.E.2.G.4, Existing Resources and Site Analysis, and having a minimum area of five acres are not required to be contiguous.
- (2) A PUD within the LCS may comply with minimum Open Space requirements through use of an Overall Master Plan which identifies Preserve Areas within the Lion Country Safari MUPD or RVPD, subject to the following:
 - (a) Open Space is limited to preservation, conservation, passive recreation, wetlands, bona-fide agriculture, regional water management projects and equestrian trails; or,
 - (b) The Safari Park MUPD (excluding hotel site) and RVPD shall be permitted to count towards the 60 percent Open Space requirement provided that prior to issuance of the final Development Order, a deed restriction/conservation easement, subject to approval by the PZ&B Executive Director in consultation with the County Attorney, is recorded that limits the use of the site to those listed above, in the event commercial recreation uses were to cease. This shall not preclude any renovation or expansion of park facilities where permitted by this Code.

b) Common Area

If designated as common area, maintenance of the open space shall be the perpetual responsibility of the HOA.

c) Separate Tract

All areas designated as open space on the Master Plan shall be platted and maintained as a separate tract of land. No area designated as open space on the Master Plan shall be platted with, nor made part of, a lot or land in the development area, excluding alternative LCS Open Space Preserve Areas.

d) Plat

All open space shall be platted simultaneously with the first plat in the development area, excluding any previously platted areas identified on a LCS Overall Master Plan.

3) Development Area

A maximum of 40 percent of the land area shall be designated on the master plan as the development area. All residential, civic, and recreation pods shall be limited to the development area. All improvements, including streets, water management tracts for on-site and street drainage (including R-O-W), excavation, and accessory structures shall be limited to the development area.

a) Exception

Mitigation projects, excavation with jurisdictional wetlands, and excavation by public agencies, as defined as exempt in Article 4.D, EXCAVATION, and regional water management facilities certified by the SFWMD, shall be permitted in open space areas.

4) Design

The Development Area shall be designed to emphasize the open space areas identified in the site analysis in accordance with Article 3.E.2.G.4, Existing Resources and Site Analysis. The development areas shall be designed so as to not interfere with the continued or future function of any designated open spaces preserves or areas, identified as environmentally, geologically, or historically significant in the site analysis required by Article 3.E.2.G.4, Existing Resources and Site Analysis. Pods

Notes:

<u>Underlined</u> indicates <u>new</u> text. If being relocated destination is noted in bolded brackets [Relocated to:]. <u>Stricken</u> indicates text to be <u>deleted</u>.

5 6 7 8 9 10 11 12 13 14 15 16 17 18 19 20 21 22 23 24 25 26

27

28

29

37 38 39 40 41 42 43 44 45 46 47

48

49

50

LION COUNTRY SAFARI SUMMARY OF AMENDMENTS

should be located and designed to ensure compatibility with open space and preserves areas. All streets shall terminate in a vista or focal point such as trail head, passive park, waterviews, open space, or an alternative acceptable to the BCC.

2. Pods

Housing type and classification shall be limited to single family detached only, typical residential accessory uses/structures and accessory agricultural or equestrian uses/structures.

Lion Country Safari Exception

Townhouses may be permitted within a LCS RR-PUD up to a maximum of 20 percent of all residential units, to the extent necessary to accommodate any density transferred from Open Space Preserve Areas, provided that the units are located within the center of the Development Area.

b. Commercial Pod

A commercial pod is prohibited, with exception of allowances for a 3,500 square foot neighborhood store within the LCS.

Civic Pod

Civic and institutional uses shall be limited to government services only. No private civic uses shall be permitted.

Recreation Pod

Active recreation uses, such as golf courses and common outdoor recreation areas shall be limited to the development area only. Equestrian uses shall be allowed in accordance with the AGR/P pod provisions in Table 3.E.1.B, PDD Use Matrix.

Property Development Regulations (PDRs)

The PDRs for residential lots are in Table 3.E.2.G, RR-PUD Property Development Regulations. Accessory residential uses/structures may use with the nonconforming lot provisions in the AR district.

Table 3.E.2.G- RR-PUD Property Development Regulations

Pod	Lot Dimensions			Density			Building	Setbacks			
	Size	Width and Frontage	Depth	Min	Max	FAR	Coverage	Front	Side	Side Street	Rear
Residential Option 1 (1)	1.25 ac	100	125	-	-	.20	20%	50	20	25	25
Residential Option 2	2.5 ac	200	200	ı	-	.20	20%	50	40	50	50
Public Civic	1%	Apply PUD public civic pod PDRs									
Recreation		Apply PUD recreation pod PDRs									

[Ord. 2011-]

- he following PDRs shall be permitted within the Development Area of a LCS RR-PUD, to the extent necessary t commodate density relocated from the Safari Park Open Space Preserve Areas Where Townhouses are permitted, the PDRs of Art. 3.D.2.A, Townhouses;
 - SFD lots located within the center of the Development Area may apply the PDRs for the RS Zoning district, in accordance with Table 3.D.1.A., Property Development Regulations; and
 - SFD lots located along the perimeter of the LCS adjacent to residential uses may apply the PDRs for the R1 Zoning district (LR-1) in accordance with Table 3.D.1.A, Property Development Regulations.

Design Standards

The rural design standards in Article 5.C, DESIGN STANDARDS, shall apply to all development not located on a single family lot (e.g. entry features, recreation, and public civic pods, or when permitted within the LCS, a commercial pod).

Existing Resources and Site Analysis

The application shall include an analysis and maps of existing environmental, geological, and historic conditions on the proposed site. At a minimum, the analysis shall contain the following information and be subject to review and approval by the DRO prior to certification

Natural Resources and Environmentally Sensitive Areas

Location and identification of environmentally sensitive lands, habitats of endangered species, significant areas of native vegetation, wetlands, canals, ditches, and natural drainage.

b. Historic Resources

Location and identification of all historically and archaeologically significant features, sites and structures.

Preservation

Significant environmental, geological, and historic conditions identified in the site analysis shall be incorporated and preserved in open space areas on the master plan or as required by ERM and/or the SFWMD.

Notes:

<u>Underlined</u> indicates <u>new</u> text. If being relocated destination is noted in bolded brackets [Relocated to:]. Stricken indicates text to be deleted.

Italicized indicates text to be relocated. Source is noted in bolded brackets [Relocated from:].

LION COUNTRY SAFARI SUMMARY OF AMENDMENTS

d. Open Space Management Plan

The applicant shall submit an Open Space Management Plan for review and approval by the DRO, which ensures that all areas designated as open space on the master plan are maintained in perpetuity. The Open Space Management Plan shall include a bond, or the funding mechanism, in an amount necessary to ensure maintenance of the preserve area on a permanent basis. Bona fide agricultural land shall remain in agricultural production or returned to a natural state acceptable to ERM. Fallow land shall remain free of prohibited species and maintained to prevent the creation of a nuisance on adjacent properties. Wetlands shall remain viable and subject to the permitting and maintenance requirements of the SFWMD.

1) Lion Country Safari Exemption

The required bond or other funding mechanism shall not be required for any Open Space areas located within the LCS MUPD or RVPD that have been counted towards a LCS PUD, until such time as the Safari Park ceases operations.

e. Plat

All open space shall be platted simultaneously with the first plat in the developments area.

5. Landscape Buffer

A landscape buffer shall only be required around the development area, adjacent to the perimeter of the project. The buffer shall be a minimum of 150 feet in width and consist of 100 percent native vegetation. Landscape buffers providing continuity between open space areas to be preserved may be counted toward meeting the minimum open space requirement.

a. Landscape Requirements

Portions of the buffer which are not adjacent to a street shall comply with the compatibility landscape requirements in Article 7, LANDSCAPING. All landscape material shall be planted in groups and/or a naturalistic pattern.

b. Trails

A continuous equestrian trail, fitness trail, bike path, walking path, or similar trail system shall be incorporated into the internal street R-O-W sections, around lakes, and/or within the buffers in the development area. Trials and paths in open space areas shall only be paved with pervious materials.

Notes:

<u>Underlined</u> indicates <u>new</u> text. If being relocated destination is noted in bolded brackets [Relocated to:]. <u>Stricken</u> indicates text to be <u>deleted</u>.

EXHIBIT Q

NORTHLAKE BOULEVARD OVERLAY ZONE (NBOZ) SUMMARY OF AMENDMENTS

1 2 3

Part 1. ULDC Art. 3.B.8, NBOZ, Northlake Boulevard Overlay Zone (page 24 - 25 of 231), is hereby amended as follows:

4 CHAPTER B OVERLAYS

Section 8 NBOZ, Northlake Boulevard Overlay Zone

A. Purpose and Intent

The purpose and intent of the NBOZ is to encourage improvement, enhancement, renovation, and/or redevelopment of the Northlake Boulevard Corridor and to provide criteria by which to review development/redevelopment within the Overlay Zoning District. The criteria outlined in "Design Guidelines: Northlake Boulevard Overlay Zoning District (NBOZ)" will serve to unify commercial development along the corridor and provide a positive collective identity for the corridor. These regulations were prepared under the guidance of the Northlake Boulevard Corridor Task Force (NBCTF) – an intergovernmental task force created by interlocal agreement composed of two representatives each from PBC, the Town of Lake Park, the Village of North Palm Beach and the City of Palm Beach Gardens.

B. Applicability

The provisions of the NBOZ, as outlined in "Design Guidelines: Northlake Boulevard Overlay Zoning District (NBOZ)" prepared by Michael Redd & Associates, and dated March 11, 2002, which are incorporated herein by reference, shall apply to all proposed development order applications within the boundaries of the NBOZ, as described in Article 3.B.9.C, Boundaries.

C. Boundaries

The NBOZ includes the public R-O-W for Northlake Boulevard and all properties along Northlake Boulevard from Military Trail to U.S. Highway One for one property depth north and south of Northlake Boulevard, including the street intersection properties at U.S. Highway One and at Military Trail. Unincorporated portions of the NBOZ include portions of Section 18, Township 42, Range 43; Section 17, Township 42, Range 43; Section 24, Township 42, Range 42; and Section 19, Township 42, Range 43, as indicated in the Official Zoning Map.

D. Conflict

In the event of a conflict between the NBOZ and other applicable regulations, the more restrictive regulation shall prevail.

E. Deadline to Comply with Requirements for Signage and Landscaping

The deadlines to comply with signage and landscaping requirements contained in the provisions of the Design Guidelines for the NBOZ are hereby extended to May 31, 2014.

1. Notice to Property Owners

Written certified notice shall be provided by PBC Zoning to the property owner at least one year in advance of the May 31, 2014 deadline.

Notes:

<u>Underlined</u> indicates <u>new</u> text. If being relocated destination is noted in bolded brackets [Relocated to:]. <u>Stricken</u> indicates text to be <u>deleted</u>.

EXHIBIT R

PAIN MANAGEMENT CLINICS AND PHARMACIES SUMMARY OF AMENDMENTS

ULDC Art. 1.I.2, Definitions (page 80 of 114), is hereby amended as follows: 2 Part 1.

3 **CHAPTER I DEFINITIONS & ACRONYMS**

Section 2 **Definitions**

P. Terms defined herein or referenced in this Article shall have the following meanings:

4

5

6 7

8

9 10

11

12

13 14

15

16

17

18

19

25

26 27 44. Pharmacy - shall mean an establishment offering on-site dispensing of prescription drugs, non-prescription drugs or both.

[Renumber accordingly.]

R. Terms defined herein or referenced in this Article shall have the following meanings:

41. Retail Sales, General - for the purposes of Art. 4, an establishment providing general retail sales or rental of goods, but excluding those uses specifically classified as another use type. Uses include typical retail stores such as clothing stores, bookstores, business machine sales, food and grocery stores (excluding convenience stores), window tinting, and marine supply sales (excluding boat sales), and pharmacies. Uses shall also include the sale of bulky goods such as household goods, lawn mowers, mopeds, motorcycles and golf carts. Retail establishments may include limited repair services for their products. For impact fee purposes, general retail also includes services such as entertainment, eating and drinking establishments, and personal services.

Part 2. ULDC Table 3.B.1.B, Airport Use Regulations (page 18 of 231), is hereby amended as follows:

Table 3.B.2.B - Airport Use Regulations

	abic o.b.z.b	All port osc regulation	0110		
Use Type	Airport Related Uses	Non-Airport Related Uses	Corresponding Zoning District PDRs ⁽¹⁾	Note (2)	Use Applicable to Specific Airport
		Commercial Uses			
Pain Management Clinic				91-1	All

[Ord. 2006-036] [Ord. 2008-003][Ord. 2010-009] [Ord. 2010-022]

Permitted by right

- D S B Permitted subject to approval by the DRO Permitted only if approved by special permit
- Permitted only if approved by the Zoning Commission (ZC)
- Permitted only if approved by the Board of County Commission (BCC)
- Palm Beach International Airport (PBIA)
- A 1 2 3 **PBC Glades Airport**
- PBC Park Airport (aka Lantana Airport)
- North PBC General Aviation Airport
 PBIA, PBC Glades Airport, PBC Park Airport (aka Lantana Airport), North PBC General Aviation Airport

35 36

37

28

(This space intentionally left blank.)

Notes:

<u>Underlined</u> indicates <u>new</u> text. If being relocated destination is noted in bolded brackets [Relocated to:] Stricken indicates text to be deleted.

Italicized indicates text to be relocated. Source is noted in bolded brackets [Relocated from:].

EXHIBIT R

PAIN MANAGEMENT CLINICS AND PHARMACIES SUMMARY OF AMENDMENTS

1 2 Part 3. ULDC Table 3.E.1.B, PDD Use Matrix (page 144 of 231), is hereby amended as follows:

Table 3.E.1.B - PDD Use Matrix cont'd

				PUD)				N	IUP	D			MX	PD	F	PIPE)			LC	C	
		F	Pods	s		FLU					FLU		Use Zone		ne			FL	.U				
U	se Type	R	С	R	С	Α	С	С	С	С	С	I	I	С	С	ı	С	I	М	R	С	С	N
		Е	0	Е	ı	G	L	Н	L	Н	R	N	N	Н	Н	N	0	N	Н	٧	L	Н	0
		s	М	С	٧	R			0	0		D	s		О	D	М	D	Р	Р			Т
						1							Т			1		1	D	D			Е
						Р										L		G					
		u	С	omi	mer	cial	Use	es															
Pain Management Clinic	•																						91-1
[Ord. 2005-002] [Ord. 20	06-004] [Ord. 2007-001] [Ord. 2	2007	'-01	3] [0	Ord.	200	9-0	40]	[Or	d. 20	010-	005	[O	rd.	201	0-02	22]						
Notes:																							
P Permitted by	right																						
D Pormitted su	bioct to approval by the DPO																						

- Permitted subject to approval by the DRO
- s Permitted in the district only if approved by Special Permit
 - Permitted in the district only if approved by the Board of County Commissioners (BCC) as a requested use.

4 5 6

7

8

R

Part 4. ULDC Table 3.F.1.F, Traditional Development Permitted Use Schedule (page 195 of 231), is hereby amended as follows:

Table 3.F.1.F - Traditional Development Permitted Use Schedule (Continued)

District			TND					N			
Tier	U	rban/Suburban (U/S)	J/S) Exurban/Rural			U/S	Ex/	Α	.GR	0
Land Use Zone	Res	Neighborhood Center (NC)	Open Space/ Rec	Res	N/C	Open Space/ Rec		Rural	Dev	Preserve	E S
			Commer	cial Use	es						
••••											
Pain Management Clinic											91-1

[Ord. 2005 – 002] [Ord. 2005-041] [Ord. 2006-036] [Ord. 2007-001] [Ord. 2008-037][Ord. 2009-040] [Ord. 2010-005] [Ord. 2010-022]

Notes:

- Permitted by right.
- P D S R Permitted subject to approval by the DRO.
 - Permitted in the district only if approved by Special Permit.
- Requested Use.

9 10 11

12 13 14

15

16

(This space left blank intentionally.)

Notes:

<u>Underlined</u> indicates <u>new</u> text. If being relocated destination is noted in bolded brackets [Relocated to:] Stricken indicates text to be deleted.

PAIN MANAGEMENT CLINICS AND PHARMACIES SUMMARY OF AMENDMENTS

Part 5. ULDC Table 4.A.3.A, Use Matrix (page 15 of 166), is hereby amended as follows:

Table 4.A.3.A - Use Matrix Continued

_		ubic	+./		<u> </u>	-		441 12		•	a									
							Z	onin	g Di	istri	ct/O	verla	ay							
		Agriculture/ Conservation			Residential					Commercial					Ind	lustry	//Pub	olic	N	
Use Type	Р	Α	Α	Α	R	R	R	R	R	С	С	С	С	С	С	I	I	Р	ı	0
	С	G	Р	R	υ	Е	Т	s	М	N	L	С	н	G	R	L	G	0	Р	Т
		R		s	s						0		0		Е				F	Е
				Α	Α															
	·			C	Com	mer	cial	Use												
Pain Management Clinic																				91-1
TO I 0005 0001 FO I 0000 004																				·

[Ord. 2005-002] [Ord. 2006-004] [Ord. 2006-036] [Ord. 2007-001] [Ord. 2010-005] [Ord. 2010-022]

Key:

- P Permitted by right
- D Permitted subject to approval by the DRO
- **S** Permitted in the district only if approved by Special Permit
- B Permitted in the district only if approved by the Zoning Commission (ZC)
- A Permitted in the district only if approved by the Board of County Commissioners (BCC)

4 5 6

7

8

10

11

12

13 14

15 16 17

Part 6. ULDC Art. 4.B.1.A.83, Medical or Dental Office (page 65 of 166), is hereby amended as follows:

CHAPTER B SUPPLEMENTARY USE STANDARDS

9 Section 1 Uses

A. Definitions and Supplementary Standards for Specific Uses

83. Medical or Dental Office

An establishment where patients, who are not lodged overnight, are admitted for examination or treatment by persons practicing any form of healing or health-building services whether such persons be medical doctors, chiropractors, osteopaths, chiropodists, naturopaths, optometrists, dentists, or any such profession, the practice of which is lawful in the State of Florida. A pain management clinic shall not be considered a medical or dental office. [Ord. 2005 – 002] [Ord. 2010-009]

....

22

23

24

25

26

27

28

29

30

31

32 33

34 35

36

37 38

39

Part 7. ULDC Art. 4.B.1.A.91-1, Pain Management Clinic (pages 70-71 of 166), is hereby amended as follows:

CHAPTER B SUPPLEMENTARY USE STANDARDS

Section 1 Uses

A. Definitions and Supplementary Standards for Specific Uses

91-1. Pain Management Clinic

All privately owned pain management clinics, facilities, or offices, which advertise in any medium for any type of pain management services, or employ a physician who is primarily engaged in the treatment of pain by prescribing or dispensing controlled substance medications, and are required to register with the Florida Department of Health pursuant to Sec. 458.3265, Florida Statutes, as may be amended, regardless of whether such registration is pending, denied or revoked. A physician is primarily engaged in the treatment of pain by prescribing or dispensing controlled substance medications when the majority of the patients seen are prescribed or dispensed controlled substance medications for the treatment of chronic nonmalignant pain. Chronic nonmalignant pain is pain unrelated to cancer which persists beyond the usual course of the disease or the injury that is the cause of the pain beyond the usual course of the disease or the injury that is the cause of the pain or more than 90 days after surgery. [Ord. 2010-009][2011-001]

a. Moratorium

Notes:

<u>Underlined</u> indicates <u>new</u> text. If being relocated destination is noted in bolded brackets [Relocated to:] <u>Stricken</u> indicates text to be <u>deleted</u>.

Italicized indicates text to be relocated. Source is noted in bolded brackets [Relocated from:].

EXHIBIT R

PAIN MANAGEMENT CLINICS AND PHARMACIES SUMMARY OF AMENDMENTS

- 1. The BCC does hereby impose a moratorium beginning April 2, 2010 upon the acceptance of zoning applications and all applicable requests for zoning approval for pain management clinics. [Ord. 2010-009][Ord. 2011-001]
- This Ordinance shall expire upon the earlier of the following: October 3, 2011, or upon the effective date of ULDC amendments dealing with pain management clinics to be considered by the BCC during the moratorium. [Ord. 2010-009][Ord. 2011-001]

Part 8. ULDC Art. 4.B.1.A.98, Personal Services (page 72 of 166), is hereby amended as follows:

CHAPTER B SUPPLEMENTARY USE STANDARDS

Section 1 Uses

A. Definitions and Supplementary Standards for Specific Uses

98. Personal Services

An establishment engaged in the provision of frequently or recurrently services of a personal nature: or, the provision of informational, instructional, personal improvement or similar professional services which may involve limited accessory retail sale of products. Typical uses include art and music schools, beauty and barbershops, driving schools, licensed therapeutic massage studios, photography studios, and tanning salons.

....

b. Sale or Dispensing of Controlled Substances

The limited accessory retail sale of products does not include the sale or dispensing of controlled substances, unless in compliance with the requirements for Medical or Dental Office, or General Retail Sales.

Part 9. ULDC Art. 4.B.1.A.114, General Retail Sales (page 85 of 166), is hereby amended as follows:

CHAPTER B SUPPLEMENTARY USE STANDARDS

Section 1 Uses

A. Definitions and Supplementary Standards for Specific Uses 114.Retail Sales, General

An establishment providing general retail sales or rental of goods, but excluding those uses specifically classified as another use type. Uses include typical retail stores such as clothing stores, bookstores, business machine sales, food and grocery stores (excluding convenience stores), window tinting, and marine supply sales (excluding boat sales), and pharmacies. Uses shall also include the sale of bulky goods such as household goods, lawn mowers, mopeds, motorcycles and golf carts. Retail establishments may include limited repair services for their products. For impact fee purposes, general retail also includes services such as entertainment, eating and drinking establishments, and personal services.

g. Sale or Dispensing of Controlled Substances - Pharmacy

A pharmacy shall be subject to the following:

1) No more than 15 percent of the total number of prescriptions filled within a thirty (30) day period can be derived from the sale of controlled substances that are identified in Schedule II in accordance with F.S. § 893.03, and as further amended by F.S. § 893.035, 893.0355, or 893.0356, as determined by audits or information provided through the Florida Department of Health or any other government agency having the legal right to view such records.

Notes:

<u>Underlined</u> indicates <u>new</u> text. If being relocated destination is noted in bolded brackets [Relocated to:] <u>Stricken</u> indicates text to be <u>deleted</u>.

Part 1. ULDC Art. 2.A.1.J, Notification (page 17 - 18 of 80), is hereby amended as follows:

CHAPTER A GENERAL

Section 1 Applicability

J. Notification

Notice for any required Applications subject to public hearing Public Hearing or Type IB Variance processes shall require notification to the public as follows: shall be provided by publication of an advertisement, mailed notice and posting of property in accordance with this Section.

Newspaper Publication

Public notice Notice shall be published in a newspaper of general circulation in PBC in accordance with the following standards: accordance with F.S. §125.66 and Chapter 163. Type IB Variance shall be exempt from this requirement.

ZC and BCC

Notice shall be required in accordance with F.S. §125.66 and Chapter 163.

2. Courtesy Notice Mailing

Applicability and Mailing Boundary

Courtesy notices shall be mailed to the property owners, interested parties or other entities identified in Table 2.A.1.J, Property Notice Requirements.

Table 2 A 1 | Property Notice Requirements

	Tubic Z.A.T.O, TTopcil	<u>y Notice Requirements</u>			
		Recipients and Boundaries			
<u>Process</u>	Certified Mail	Regular Mail	Regular Mail		
	<u>0 to 300 feet (1)</u>	301 to 500 feet (1)	within One Mile (1)		
Type IB Variance		<u>NA</u>			
Type II Variance	All owners of real property	<u>NA</u>			
Other Public Hearing	(2), condominium	All owners of real property	Counties and		
(Rezoning, CA, CB,	associations (3) and POAs.	(2), condominium	Municipalities (4)		
Requested Use, DOA,	HOAs or equivalent.	associations (3) and POAs,	marnospanico (1)		
Unique Structure,		HOAs or equivalent.			
<u>Waiver)</u>					
[Ord. 2011-]					
Notes:					
		e of the affected area, unles			
		ned by the applicant or a relate			
		parcels. A larger notification be	oundary may be required by		
	properties located in the Exu				
		nd addresses are known by re	ference to the latest		
	tax records of the PBC Proper	7 11			
Includes condominium	associations and all real prop	erty owners when real propert	y consists of a		

Shall also include municipalities that have the subject parcel identified within the PBC Future Annexation M

- A notice shall be mailed to all property owners within 300 feet for Type IB and Type II variance applications, and appeals being heard before the Hearing Officer; and, within 500 feet or greater for all other public hearings, as required by the Zoning Director. This distance shall be measured from the property line of the affected area and shall include: [Ord. 2006-036] [Ord. 2008-003]
 - All owners of real property, whose names and addresses are known by reference to the latest published ad valorem tax records of the PBC Property Appraiser;
 - Condominium associations and all real property owners when real property consists of a condominium;
 - All Property Owners Associations (POAs), Homeowners Associations (HOAs) and cooperatives within the affected area; and
 - 4) All counties and municipalities within one mile of the request.
- An extended 300-500 foot notice notification boundary shall be required to include future annexation areas, identified on the PBC Future Annexation Map in the Planning Division, that are located within one mile of the request; [Ord. 2008-003]
- If the area within 300 or 500 feet is owned by the applicant or a related entity, the 300 or 500 foot notification boundary shall be extended from these parcels;
- A larger notification boundary may be required by the Zoning Director for properties located in the Exurban or Rural tiers.

be. Notice Content

The notice shall Courtesy notices shall include the following information:

- 1) State the substance of the proposal A general summary of the application;
- Include a A date, time and place for the Public Hearing(s) public hearing; 2)
- Include a A general location map of the subject property; and, 3)
- Include a A statement indicating that interested parties may appear at the public hearing Public Hearing and be heard regarding the request.

Notes:

<u>Underlined</u> indicates <u>new</u> text. If being relocated destination is noted in bolded brackets [Relocated to:]. Stricken indicates text to be deleted.

EXHIBIT S

PUBLIC NOTICE SUMMARY OF AMENDMENTS

cf. No Notice Failure to Receive Courtesy Notice

The failure Failure to receive a courtesy notice by any property owner, shall not be deemed a failure to comply with this requirement, or be grounds to challenge the validity of any decision made by the approving authority.

3. Posting Signs

The land property subject to of the application shall be have notices posted by the applicant with a notice information of the public hearing on a sign provided by the PBC at least 15 days in advance of any public hearing. One sign shall be posted for each 100 feet of frontage along a street up to a maximum of ten signs. All signs shall be:

- a) evenly Evenly spaced along the street or in a location acceptable to the Zoning Director;
- b) All signs shall be setback Setback no more than 25 feet from the property line; and,
- c) All signs shall be erected Erected in full view of the public.

Where land the property does not have significant sufficient frontage on a street, signs shall be in a location acceptable to the Zoning Director. The applicant shall submit photographs to the Zoning Division confirming the signs have been posted. The failure of any such posted notice to remain in place after it has been posted shall not be deemed a failure to comply with this requirement or be grounds to challenge the validity of any decision made by the approving authority. The applicant shall also be required to ensure the signs have been removed no later than five days after the final hearing. [Ord. 2010-022]

a. Exceptions

Signs posted by a public agency or the BCC may be posted on the nearest street or at major intersections leading to and within the subject property.

4. Postponements

All applications postponed for three or more consecutive hearings shall require the applicant to provide new notification pursuant to Art. 2.A.1.J, Notification. to pay all additional costs associated with new notification, and compliance with publication and courtesy mailing requirements pursuant to Art. 2.A.1.J.3 Posting. The applicant shall update all posted signs including new information such as the revised hearing date and any modifications to the request. [Ord. 2010-022]

....

Notes:

<u>Underlined</u> indicates <u>new</u> text. If being relocated destination is noted in bolded brackets [Relocated to:]. <u>Stricken</u> indicates text to be <u>deleted</u>.

EXHIBIT T

REASONABLE ACCOMMODATION SUMMARY OF AMENDMENTS

1 2	Part 1.	UI	LDC Art. 1.I.2.D [Related to Definitions] (page 52 of 114), is hereby, as follows:
3	СНАРТ	ΓER Ι	DEFINITIONS & ACRONYMS
4	Section	n 2	Definitions
5	D.	Terms	s defined herein or referenced Article shall have the following meanings:
6			inchied for the numbers of Art. O.D.O. December Assessmentation a dischlar review in
7			sabled – for the purposes of Art. 2.D.8, Reasonable Accommodation, a disabled person is
8 9			n individual that qualifies as disabled or handicapped under the FHA or ADA. Imber Accordingly.]
10		[Kenu	imber Accordingly.]
11			
12 13	Part 2.		LDC Art. 1.I.3, Abbreviations and Acronyms (page 52 of 114), is hereby amended to dd a new Section 4, titled Reasonable Accommodation, as follows:
14	СНАРТ	TER I	DEFINITIONS & ACRONYMS
15	Section	n 3	Abbreviations and Acronyms
		:	
	<u>FHA</u>	_	Federal Fair Housing Amendments Act
16	••••		···
16 17			
18	Part 3.	ш	LDC Art. 2.D, Administrative Process (page 41 of 80), is hereby amended to add a
19	i ait 5.		ew Section 4, titled Reasonable Accommodation, as follows:
			oodion 4, tillou redoonable recommedation, de followe.
20	СНАРТ	TER D	ADMINISTRATIVE PROCESS
21	Section	<u>n 7</u>	Reasonable Accommodation
22	<u>A.</u>	Purpo	ese and Intent
23			urpose of this section is to establish procedures for processing requests for Reasonable
24			nmodation from the County's Unified Land Development Code and related rules, policies,
25			ces and procedures, for persons with disabilities as provided by the Federal Fair Housing
26			dments Act (42 U.S.C. 3601, et. seq.) (FHA), or Title II of the Americans with Disabilities
27			2 U.S.C. Section 12131, et. seq.) (ADA). Any person who is disabled, or qualifying entities,
28	_		equest a Reasonable Accommodation, pursuant to the procedures set out in this section.
29	<u>B.</u>		e to the Public of Availability of Accommodation
30			county shall endeavor to provide notice to the public, advising that disabled individuals or
31 32	C		ving entities may request a Reasonable Accommodation.
33	<u>C.</u>		<u>pplication forms and requirements for submitting a request for Reasonable Accommodation</u>
34			be on forms specified by the County Administrator or designee.
35			oplication Contents
36			ne following considerations shall be applicable for any application information or
37			ocumentation required:
38		<u>a.</u>	Confidential Information
39			Upon submittal of any medical information or records, including but not limited to
40			condition, diagnosis, or history related to a disabled individual, an applicant may request
41			that the County, to the extent allowed by law, treat the information or records as
42			confidential. The County shall thereafter endeavor to provide notice to the disabled
43			individual, or their representative, of any request received by the County for disclosure of
44 45			the medical information or documentation previously requested to be treated as
45 46			confidential. The County will cooperate with the disabled individual, to the extent allowed by law, in actions initiated by such individual to oppose the disclosure of such medical
40 47			information or documentation, but the County shall have no obligation to initiate,
48			prosecute or pursue any such action, or to incur any legal or other expenses, whether by
49			retention of outside counselor, or allocation of internal resources in connection therewith,
50			and may comply with any judicial order without prior notice to the disabled individual.
51		b.	Address of Applicant
52		<u></u>	Unless governed by 42 U.S.C. §290d.d., in which case the address shall not be required,
53			but the applicant may be requested to provide documentation to substantiate a claim
54			verifying applicability.
55		<u>c</u> .	Address of housing
56		_	Address of housing or other location at which accommodation is requested unless
57			governed by 42 U.S.C. §290d.d., in which case address shall not be required, but the

Notes:

<u>Underlined</u> indicates <u>new</u> text. If being relocated destination is noted in bolded brackets [Relocated to:]. Stricken indicates text to be deleted.

Italicized indicates text to be relocated. Source is noted in bolded brackets [Relocated from:].

EXHIBIT T

REASONABLE ACCOMMODATION SUMMARY OF AMENDMENTS

applicant may be requested to provide documentation to substantiate a claim verifying applicability.

2. Fee

 There shall be no fee imposed by the County for a request for Reasonable Accommodation under this section or an appeal of a determination on such request, and the County shall have no obligation to pay a requesting party's, or an appealing party as applicable, attorneys' fees or costs in connection with the request, or an appeal.

3. County Assistance

The County shall provide such assistance and accommodation as is required pursuant to FHA and ADA in connection with a disabled person's request for Reasonable Accommodation, including assistance with reading application questions, and responding to questions related to completing application or appeal forms, among others, to ensure the process is accessible.

4. Findings for Reasonable Accommodation

In determining whether the Reasonable Accommodation request shall be granted or denied, the requesting party shall be required to establish that they are protected under the FHA or ADA by demonstrating that they are handicapped or disabled, as defined in the FHA or ADA. Although the definition of disability is subject to judicial interpretation, for purposes of this ordinance the disabled individual must show:

- a. a physical or mental impairment which substantially limits one or more major life activities;
- b. a record of having such impairment; or
- c. that they are regarded as having such impairment.

The requesting party will have to demonstrate that the proposed accommodations being sought are reasonable and necessary to afford disabled persons equal opportunity to use and enjoy housing. The foregoing, as interpreted by the Courts, shall be the basis for a decision upon a Reasonable Accommodation request made by the appropriate PBC official.

5. Authority

The determination of which appropriate PBC official has the authority to consider and act on requests, or appeals of a decision for Reasonable Accommodation, shall be consistent with Art. 1.B.1.A, Authority.

6. Action by Appropriate PBC Official

A written determination shall be issued by the appropriate PBC official within 45 days of the date of receipt of an application (when determined to be sufficient).

a. Additional Information

If reasonably necessary to reach a determination on the request for Reasonable Accommodation, the appropriate PBC official, may, prior to the end of said 45 day period, request additional information from the requesting party, specifying in sufficient detail what information is required. The requesting party shall have 15 days after the date of the request for additional information to provide the requested information. In the event a request for additional information is made, the 45 day period to issue a written determination shall no longer be applicable, and the appropriate PBC official shall issue a written determination within 30 days after receipt of the additional information. If the requesting party fails to provide the requested additional information within said 15 day period, the appropriate PBC official shall issue written notice advising that the requesting party had failed to timely submit the additional information and therefore the request for Reasonable Accommodation shall be deemed abandoned or withdrawn and no further action by the County with regard to said Reasonable Accommodation request shall be required.

b. Determination

In accordance with Federal law, the appropriate PBC official, shall:

- grant the accommodation request;
- 2) grant a portion of the request and deny a portion of the request;
- <u>impose conditions upon the grant of the request; or</u>
- <u>4)</u> deny the request. Any such denial shall be in writing and shall state the grounds therefore.

c. Notice of Proposed Decision

All written determinations shall give notice of the right to appeal. The notice of determination shall be sent to the requesting party (i.e. the disabled individual or his/her representative) by certified mail, return receipt requested.

7. Appeal

Within 30 days after the appropriate PBC official has rendered a decision on a Reasonable Accommodation, the applicant may appeal the decision. This timeframe shall be based upon the date of the letter mailed to the requesting party. All appeals shall contain a statement containing sufficient detail of the grounds for the appeal. Appeals shall be to a Hearing Officer as set forth in this Code. The Hearing Officer shall, after duly noticing the applicant of the public hearing for appeal, render a determination as soon as reasonably practicable, but

Notes:

<u>Underlined</u> indicates <u>new</u> text. If being relocated destination is noted in bolded brackets [Relocated to:]. <u>Stricken</u> indicates text to be <u>deleted</u>.

Italicized indicates text to be relocated. Source is noted in bolded brackets [Relocated from:].

EXHIBIT T

REASONABLE ACCOMMODATION SUMMARY OF AMENDMENTS

in no event later than 60 days after an appeal has been filed. Such hearing shall be de novo. A Hearing Officer's decision may be appealed to the 15th Judicial Circuit Court by petition for writ of certiorari.

8. Stay of Enforcement

While an application for Reasonable Accommodation, or appeal of a determination of same, is pending before the County, the County will not enforce the subject ULDC requirement, or related rules, policies, practices or procedures, against the applicant.

Notes:

<u>Underlined</u> indicates <u>new</u> text. If being relocated destination is noted in bolded brackets [Relocated to:]. <u>Stricken</u> indicates text to be <u>deleted</u>.

EXHIBIT U

RENEWABLE ENERGY (WIND) SUMMARY OF AMENDMENTS

1 2 3	Part 1.		JLDC, Art. 1.I, Definitions and Acronyms (pages 34, 54, 72, 83 96, 105 and 112 of 114), s hereby amended as follows:
4	CHAPT	ER I	DEFINITIONS & ACRONYMS
5	Section	າ 2	Definitions
6	<u></u>	Т о ию	
7 8	E.		ns defined herein or referenced in this Article shall have the following meanings:
9 10			Electric Power Facilities - Any electric generating facility that uses any process or fuel and not
11 12			acility. [Ord. 2006-004] [2009-040] [Ord. 2010-005]
13	M.	Term	s defined herein or referenced in this Article shall have the following meanings:
14 15			Meteorological Tower – A tower erected to measure atmospheric weather conditions.
16 17	D	-	umber Accordingly] as defined herein or referenced in this Article shall have the following meanings:
18	г.		is defined herein of referenced in this Article shall have the following meanings.
19 20			Project Boundary – For the purpose of Art. 4.B.1.A106-2, Renewable Energy Facility
20 21			Wind), shall mean a the limits of the approval for a Wind Energy Facility located on multiple parcels, whether owned by the Wind Energy Facility operator or by leases with individual
22			property owners, where the limits of the approval may be used for purposes of determining
23			setbacks in lieu of internal property lines.
24	Б		umber Accordingly]
25 26	K.	rem	s defined herein or referenced in this Article shall have the following meanings:
27 27		23. F	Renewable Energy Facility, Wind – A facility that uses one or more wind turbines,
28			Meteorological Towers or other systems with a principal use of producing electrical or
29			nechanical power from the wind. [Ord. 2010-005]
30	_		umber Accordingly]
31	١.	I erm	s defined herein or referenced in this Article shall have the following meanings:
32 33		74 1	Furbine, Wind – A rotary engine assembly with attached blades or other similar systems,
34			ypically affixed to an elevated structure, utilized in the process to convert wind into energy.
35			Ord. 2010-005]
36		••••	
37	Section	า 3	Abbreviations and Acronyms
	MDA		Minimum Descent Altitude
	<u>MET</u>		Meteorological Tower
	MF		Multi-family Dwelling [Ord. 2006-004]
38	••••		
39			
40 41	Part 2.		JLDC, Art. 2.D.1.G.1, Amendments to BCC/ZC Approvals (pages 36-37 of 80), is hereby mended as follows:
42	СНАРТ	ER D	ADMINISTRATIVE PROCESS
43	Section	1	Development Review Officer
44	G.	Adm	inistrative Review
45			Amendments to BCC/ZC Approvals
46			
47 40		a	a. The relocation of no more than 25 percent of the total approved square footage or other
48 49			area indicated as being covered by buildings or structures to portions of the site not previously covered.
49 50			 Relocated square footage shall not be used to create additional freestanding
51			buildings or structures; [Ord. 2009-040]
52			2) Exception: This shall not apply to a Renewable Energy Facility (Wind) within the AP
53			Zoning district.
54		b	o. An increase of no more than five percent in the total floor area of any building or
55 56			structure, or outdoor area considered as square footage, provided that the increase does not exceed 5,000 square feet whichever is less; [Ord. 2008-003] [Ord. 2009-040]

Notes:

55 56

> <u>Underlined</u> indicates <u>new</u> text. If being relocated destination is noted in bolded brackets [Relocated to:]. Stricken indicates text to be deleted.

Italicized indicates text to be relocated. Source is noted in bolded brackets [Relocated from:].

EXHIBIT U

RENEWABLE ENERGY (WIND) SUMMARY OF AMENDMENTS

1		1) For a Renewable Energy Facility (Wind) within the AP district, an increase in no more
2		than ten percent, up to a maximum of ten, of the number of wind turbines approved
3		by the BCC, for a Renewable Energy Facility (Wind) within the AP Zoning district.
4	C.	Additions to or relocations of buildings and structures shall not be constructed closer to
5		perimeter property lines than shown on the plan approved by the BCC or ZC, unless the
6		FLU designation, Zoning zoning district, or existing use of the adjacent parcel is
7		compatible; [Ord. 2009-040] [Ord. 2011-001]
8		1) For a Renewable Energy Facility (Wind) within the AP Zoning District, this shall apply
9		to the Project Boundary, provided they meet separation or setback requirements from
10		streets, and residential uses and districts.
11		

12 13

14

15

16

17

18

19 20

ULDC, Art. 4.B.1.A.106.2, Renewable Energy Facility (Wind) (page 79-81 of 166), is Part 3. hereby amended as follows:

SUPPLEMENTARY USE STANDARDS **CHAPTER B**


Section 1 Uses

A. Definitions and Supplementary Standards for Specific Uses 106-2.Renewable Energy Facility, Wind

A facility that uses one or more wind turbines, Meteorological (MET) Towers or other systems with a principal use of producing electric or mechanical power from the wind. [Ord. 2010-005]

21 22 23

Figure: 4.B.1.A – Typical Renewable Wind <u>Turbine</u> Structure



Notes:

<u>Underlined</u> indicates <u>new</u> text. If being relocated destination is noted in bolded brackets [Relocated to:]. Stricken indicates text to be deleted.

Italicized indicates text to be relocated. Source is noted in bolded brackets [Relocated from:]. A series of four bolded ellipses indicates language omitted to save space.

28

29

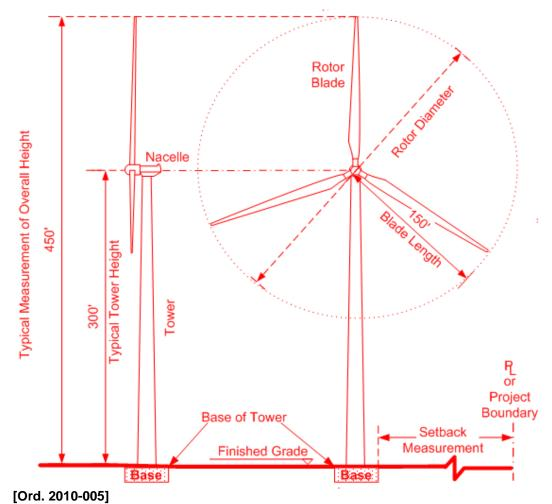
30 31

32

33

2

3



Environmental Permitting Pre-Submittal Requirements

Prior to submitting an application for zoning approval, the The applicant shall provide a letter of engagement, or other similar documentation, from all applicable environmental permitting agencies, including but not limited to: the Florida Fish and Wildlife Conservation Commission, or US Fish and Wildlife Service, Florida Department of Environmental Protection, or other applicable regulatory agency. Letters of engagement, or similar documentation, shall indicate indicating that the proposed facility is under review for complies with their applicable permitting or siting requirements for endangered, threatened or species of special concern, migratory birds or bats, natural ecosystem or wetlands, or other local wildlife bat and bird migration patterns. The documentation shall be submitted to the Zoning Division, with the Zoning application, and reviewed by ERM. [Ord. 2010-005]

Minimum Lot Size

Lots shall comply with the minimum lot dimension requirements pursuant to Table 3.D.1.A, Property Development Regulations, or the applicable PDD requirements. Nonconforming legal lots of record may be included within the boundaries of a Renewable Energy Facility (Wind) if the overall project boundaries meet the minimum standards for the district. [Ord. 2010-005]

Minimum Setback and Separation Requirements

Accessory electric poles, distribution and transmission lines shall be exempt from the minimum setback requirements indicated below. [Ord. 2010-005]

Measurement of Height

The measurement of height shall be in accordance with Art. 4.C.4.B, Measurement of Height (related to Commercial Communication Towers), except that for Wind Turbines, the height shall be measured to the top of the turbine blade.

2 1) Minimum Setback All Lots

Facilities shall comply with the minimum setback requirements of the applicable zoning Zoning district, unless stated otherwise herein. [Ord. 2010-005]

3) Additional Setback

One additional foot of setback shall be required in addition to the minimum setback indicated above for each one foot of height, or fraction thereof, over 35 feet. [Ord. 2010-005]

4 2) Setback and Separation from Lots Adjacent to Existing Residential Uses

Notes:

<u>Underlined</u> indicates <u>new</u> text. If being relocated destination is noted in bolded brackets [Relocated to:]. Stricken indicates text to be deleted.

26

35

36

37

45

Facilities located on lots adjacent to existing residential uses, Zoning districts or FLU designations, shall be setback a minimum of 110 percent of the height of the structure. The height shall be measured from finished grade to the top of the turbine blade. The setback shall be measured from the residential property line. [Ord. 2010-005]

Additional Setback

One additional foot of setback shall be required in addition to the minimum setback indicated above for each one foot of height, or fraction thereof, over 35 feet. [Ord. 2010-0051

Setback and Separation from Existing Habitable Structures

Wind Turbines shall be located a minimum of 1,000 feet from existing habitable structures, in accordance with Figure 1.C.4.E, Typical Example of Measurement of Separation from Structure.

Setback from Multi-Parcel Wind Facilities in AP

Wind Turbines, MET Towers or accessory structures on parcels with an AP FLU designation and Zoning district, may be exempt from Minimum Setback Requirements for lot lines located within the Project Boundary of a Renewable Energy Facility (Wind) approval. With exception to any residential or habitable structures, setbacks may be measured from the Project Boundary. This shall not include any portions of parcels that are not located within the overall project boundary

d. Perimeter Buffers and Interior Tree Requirements

- 1) A Type I incompatibility buffer shall be required when the subject site is adjacent to or visible from any street or parcels with a conservation (when open to the public), commercial, public and civic, or residential use. In addition, a Type II incompatibility buffer shall be required around the perimeter of all ground mounted equipment or accessory buildings. Palms may be substituted for 50 percent of the required canopy These buffers may be modified pursuant to Article 7.B.3, Alternative Landscape Plan. [Ord. 2010-005]
- 2) Wind Turbines or MET Towers located on parcels with an AP FLU designation and Zoning district shall be exempt from the landscaping requirements above.
- 3 2) These facilities shall be exempt from interior landscape requirements for the developable area pursuant to Table 7.C.3, Minimum Tier Requirements. [Ord. 2010-005]

Substation

Substations associated with the facility shall be subject to the requirements of Article 4.1.A.134, Utility Minor. [Ord. 2010-005]

Collocation with Existing Electric Power Facilities

Wind facilities located on a site with an existing electric power facility shall be approved pursuant to the approval process indicated in the appropriate use matrix, and shall not be subject to a legislative development order amendment, pursuant to Article 2.B.2.H, Development Order Amendment. [Ord. 2010-005]

A Renewable Wind Energy Facility project ("Project"), when deemed "abandoned", shall be removed in accordance with the provisions of this subsection (g). For the purposes of this section, the term Project shall also include individual Wind Turbines or MET Towers located within a larger Wind Energy Facility. The Project shall be deemed "abandoned" when the Project is completely unable to generate electricity, whether through continued operation or repowering, and where the owner of the Project ("Project Owner") is not engaged in any effort to remedy the condition that gave rise to the complete inability to generate electricity, or if the project fails to generate electricity for a period of three years regardless of the efforts of the Project Owner. If a Project is deemed "abandoned", the Project Owner shall commence removal of the Project. The arrangements regarding removal of the Project are to be set forth in contracts between the applicable landowners and the Project Owner, which such arrangements shall:

- Require the removal of the turbine towers and foundations up to a depth of 36 inches below grade;
- Establish a time frame up to 24 months, subject to adjustment due to force majeure events, to complete the removal; and
- Provide surety, in a form subject to approval of the County Attorney, for removal to the applicable landowner (as primary beneficiary) and to the County (as secondary beneficiary in the event the landowner fails to timely enforce its rights under the surety instrument). The amount of the surety shall be calculated by an independent, Florida certified professional engineer immediately prior to the date it is required to be provided, as set forth in this clause (3), and shall be equal to the cost of removing the Project. The surety amount shall be recalculated every 5 years thereafter. The

Notes:

<u>Underlined</u> indicates <u>new</u> text. If being relocated destination is noted in bolded brackets [Relocated to:]. Stricken indicates text to be deleted.

EXHIBIT U

RENEWABLE ENERGY (WIND) SUMMARY OF AMENDMENTS

surety, which shall be in the form of a single instrument, shall be provided to the applicable landowner and the County upon the earlier to occur of:

- A. The date which is 10 years prior to the end of the lease term between the applicable landowner and the Project Owner, as such term may be extended from time to time, or
- B. The 90th day following the date the Project is deemed "abandoned".

h. MET Tower Approval Process Exceptions

<u>Permanent MET Towers shall be considered a permitted accessory structure to a Renewable Energy Facility (Wind).</u>

1) DRO Approval

2

3

4

5

6

7

8

9

10

11 12

13

14

15

16

17

18

19

20

21 22

23

24

25

26

27

28

29

30

31 32

33

34 35

36

37 38

39

40 41 42

43

44 45 A temporary MET Tower located on a parcel with an AP FLU Designation and Zoning district, to be erected for a period of not more than three years, may be approved by the DRO.

2) Permitted by Right

A temporary MET Tower located on a parcel with an AP FLU Designation and Zoning district, to be erected for a period of not more than three years, where located a mile or more from a public R-O-W, or parcels with a conservation (when open to the public), commercial, public, civic, or residential use, shall be permitted by right.

i. Microwave Path Analysis

At time of submittal for final DRO approval, a professionally prepared microwave path analysis shall be submitted for review and approval by FDO. Prior to final DRO approval, the site plan shall clearly depict any area(s) of the site that is required by that analysis to remain free and clear of encroachments in order to preclude interference with County microwave communication systems.

j. Aircraft Hazard

To ensure the safety of low flying aircraft, any application for a Wind Energy Facility shall demonstrate compliance with 14 CFR Part 77.9 and notification requirements to the Administrator of the FAA. In the event there are no applicable FAA requirements for safety markings of Wind Turbines or MET Towers the following safety marking requirements shall be applied:

- 1) Paint will be applied to the top 1/3 of the MET Tower in alternating bands of international orange and white.
- 2) Three orange guy wire marker spheres will be installed on each of the outer guy wires of the MET Tower.
- 3) 10 foot yellow florescent sleeves will be attached on either side of each marker sphere.
- 4) A low-intensity flashing red light will be mounted at the top of the MET Tower.
- 5) 10 foot yellow florescent sleeves will be attached to each guy wire at the anchor points of the MET Tower.

Part 4. ULDC, Table. 6.A.1.B, Minimum Off-Street Parking and Loading Requirements [Related to Electric Power Facilities and Renewable Energy] (page 10 of 38), is hereby amended as follows:

Table 6.A.1.B - Minimum Off-Street Parking and Loading Requirements - Cont'd

		<u>-</u>
Use Type: Utilities and Excavation	Parking ¹	Loading ²
Renewable Energy Facility, Wind	1 space per site: and 1 space per 200 sq. ft. of office space Exempt from parking requirements for unmanned Wind Turbines or MET Towers, unless otherwise required by the Zoning Director	N/A

[Ord. 2005-002] [Ord. 2009-040] [Ord. 2010-005]

Loading Key:

Notes:

Standard "A" - One space for the first 5,000 square feet of GFA, plus one for each additional 30,000 square feet of GFA.

Standard "B" - One space for the first 10,000 square feet of GFA, plus one for each additional 15,000 square feet of GFA

Standard "C" - One space for the first 10,000 square feet of GFA, plus one for each additional 100,000 square feet of GFA.

Standard "D" - One space for each 50 beds for all facilities containing 20 or more beds.

Standard "E" - One space for the first 10,000 square feet of GFA, plus one for each additional 20,000 square feet of GFA. The space shall be a minimum of 12 feet in width and 18.5 feet in length for uses that require limited loading.

46 47

> <u>Underlined</u> indicates <u>new</u> text. If being relocated destination is noted in bolded brackets [Relocated to:]. <u>Stricken</u> indicates text to be <u>deleted</u>.

Italicized indicates text to be relocated. Source is noted in bolded brackets [Relocated from:].

2	Part 1.	ULDC Art. 2.A.1.D.1.b, Zoning Commission (ZC) (page 11 of 80), is hereby amended as follows:
4	CHAPTER	A GENERAL
5	Section 1	Applicability
6 7 8 9 10 11 12 13 14 15 16	D. Au [.] 1.	Processes b. Zoning Commission (ZC) 5) The ZC is also granted the authority to consider, take action, and make decisions on applications for Type II variances. The ZC is not authorized to grant variances from the following Articles of the ULDC: [Ord. 2006-036] d) Art. 3.B.16, URAO, Urban Redevelopment Area Overlay, except for parking requirements within the URAO; [Renumber Accordingly]
18	Part 2.	ULDC Art. 2.A.1.G.3.d, Master Plan (page 13 of 80), is hereby amended as follows:
19	CHAPTER	A GENERAL
20	Section 1	Applicability
21 22 23 24 25 26 27 28 29 30		Plication Procedures Plan Requirements d. Master Plan 1) Preliminary Master Plan (PMP) for Public Hearing Approval The BCC shall approve a PMP for the following PDDs: PUD, RVPD, MHPD, PIPD, PDDs with a MLU or EDC future land use designation; and, an application for a rezoning to the IR, UC, or UI or SD districts. [Ord. 2009-040] [Ord. 2010-022] b) IR, UC, or UI or SD District Requirements
32 33 34	Part 3.	ULDC Art. 2.A.1.G.3.g.2)b) [Related to Regulating Plans] (page 15 of 80), is hereby amended as follows:
35	CHAPTER	A GENERAL
36	Section 1	Applicability
37 38 39 40 41 42 43 44 45 46		Plication Procedures Plan Requirements g. Regulating Plans 2) Final Regulating Plan (FRP) for Legislative Public Hearing Approval or Administrative Approval b) The DRO shall review and approve a FRP for any requests for uses that have a "D" in any Use Matrix in Art. 3.B, Overlays, or Table 4.A.3.A, Use Matrix; or any requests subject to Table 4.A.3.A, Thresholds for Project Requiring DRO Approval. [Ord. 2009-040]
48 49	Part 4.	ULDC Art. 2.A.1.I.1, Review [Related to Review and Certification] (page 17 of 80), is hereby amended as follows:
50	CHAPTER	A GENERAL
51	Section 1	Applicability
52 53 54 55 56 57 58		view and Certification Review All Rezoning, Conditional Use, Requested Use, Waivers, Development Order Amendment and concurrent Type II Variance rezoning, conditional use, requested use and development order amendment, and concurrent Type II variance applications, shall be reviewed and certified by the DRO. [Ord. 2006-036]

Notes:

<u>Underlined</u> indicates <u>new</u> text. If being relocated destination is noted in bolded brackets [Relocated to:]. <u>Stricken</u> indicates text to be <u>deleted</u>.

Italicized indicates text to be relocated. Source is noted in bolded brackets [Relocated from:].

EXHIBIT V URBAN REDEVELOPMENT AREA OVERLAY (URAO)

SUMMARY OF AMENDMENTS 2 Part 5. ULDC Art. 2.A.1.K.3.a.2), Rezoning, Class A Conditional Use, Requested Use, DOA 3 [Related to Review and Certification] (page 19 of 80), is hereby amended as follows: 4 CHAPTER A **GENERAL** 5 Section 1 Applicability 6 K. Public Hearing Procedures 3. Board Action 7 8 a. Action by ZC 2) Rezoning, Class A Conditional Use, Requested Use, DOA, Type II Waivers 9 10 The ZC shall consider the application, the staff report, the relevant support materials, the DRO certification and public testimony given at the hearing. After close of the 11 12 public hearing, the ZC shall recommend to the BCC that the application be approved, 13 approved with conditions, modified, continued, postponed or denied based upon the standards in Article 2.B.1.B, Standards, and Article 2.B.2.B, Standards, applicable to 14 all Conditional Uses, Requested Uses; Rezonings, and DOA's and Type II Waivers. 15 [Ord. 2008-003] 16 17 18

19

20

21

22

23

24

25 26

27

28 29

30

31

32

33

34 35

36

37

38 39

40

41

42

43

44

45

46

47

48 49

50

51

52

53 54

55

56

57

58

59

60

61 62

63

ULDC Art. 2.B.2, Conditional Uses, Requested Uses, Development Order Amendments, Part 6. and Unique Structures (pages 25-26 of 80), is hereby amended as follows:

CHAPTER B **PUBLIC HEARING PROCESS**

Section 2 Conditional Uses, Requested Uses, Development Order Amendments, and Unique Structures and Type II Waivers

A. Purpose

Conditional uses Uses, requested uses Requested Uses, and development order amendments Development Order Amendments, and Type II Waivers are generally compatible with the other uses or site design permitted in a district, but require individual review of their location, design, configuration, intensity and/or density and may require the imposition of conditions to ensure the appropriateness and compatibility of the use at a particular location. [Ord. 2007-001]

B. Standards for Conditional Uses, Requested Uses and Development Order Amendments When considering a development order Development Order application for a condition use Conditional or Requested Use, or a development nendment, the BCC and ZC shall consider standards 1 – 9 indicated below. A Conditional or Requested Use conditional or requested use, or Development Order Amendment development order amendment which fails to meet any of these standards shall be deemed adverse to the public interest and shall not be approved. [Ord. 2007-001]

G. Type II URAO Waivers

Purpose

The purpose of Type II Waivers is to allow flexibility for mixed use or infill redevelopment projects, or site design or layout, where alternative solutions can be permitted, subject to performance criteria or limitations. Waivers are not intended to relieve specific financial hardship nor circumvent the intent of this Code. A Waiver may not be granted if it conflicts with other sections of this Code, or the Florida Building Code.

Applicability

Requests for Type II Waivers shall be limited to the Urban Redevelopment Area Overlay (URAO) in accordance with Art. 3.B.16.G, Type I and II URAO Waivers.

Standards

When considering a Development Order application for a Type II Waiver, the BCC shall consider the standards indicated below. A Waiver, which fails to meet any of these standards, shall be deemed adverse to the public interest and shall not be approved

- The waiver does not create additional conflicts with other requirements of the ULDC, and is consistent with the stated purpose and intent for the Zoning district or Overlay; [Ord. 2010-022]
- The waiver will not cause a detrimental effect on the overall design and development standards of the project, and will be in harmony with the general site layout and design details of the development; and, [Ord. 2010-022]
- The alternative design option recommended as part of the waiver approval, if granted, will not adversely impact adjacent properties. [Ord. 2010-022]

[Relocated and consolidated from Art. 3.B.15.D.3, Zoning Director Waivers and Art. 3.E.8.A.4, Waivers]

HG.Development Order Amendment

1. General

Notes:

<u>Underlined</u> indicates <u>new</u> text. If being relocated destination is noted in bolded brackets [Relocated to:]. Stricken indicates text to be deleted.

A development order Development Order for a Class A conditional use Conditional Use, requested use Requested Use, or Class B conditional use Conditional Use, or Type II Waiver may be amended, extended, varied or altered only pursuant to the standards and procedures established for its original approval, or as otherwise set forth in this Section. Before any conditional/requested use such Development Order is amended, extended, varied or altered, the applicant shall demonstrate and the ZC/BCC shall find that a change of circumstances or conditions has occurred which make it necessary to amend, extend, vary or alter the conditional/requested use. [Ord. 2007-001]

...

H. Conditions of Approval

1. Class A. Conditional, / Requested Use, Type II Waiver, and/ Development Order Amendment

The DRO and ZC may recommend, and the BCC may impose, such conditions in a development order Development Order for a Class A conditional use Conditional Use, requested use Requested Use, Type II Waiver, or development order amendment Development Order Amendment that are necessary to accomplish the purposes of the Plan and this Code;

↓I. Effect of Issuance of a Development Order

1. General

Issuance of a development order Development Order for a conditional use Conditional Use, requested use Requested Use, Type II Waiver, or DOA shall be deemed to authorize only the particular site configuration, layout and level of impacts

2. Site Plan Compliance/Initiation of Use

...

The approval of a development order Development Order shall not ensure that subsequent approvals for other development permits Development Permits will be granted unless the relevant and applicable portions of this Code are met.

Part 7. ULDC Art. 2.D.1, Administrative Process (pages 34-37 of 80), is hereby amended as follows:

CHAPTER D ADMINISTRATIVE PROCESS

Section 1 Development Review Officer

B. Application Types

- 1. The following types of development shall require approval of a master plan, site plan, subdivision plan, regulating plan and other types of plans listed in Art. 2.A.1.G.3, Plan Requirements by the DRO prior to the issuance of a building permit, commencement of any related land development activity, utilization of any use or approval granted by the BCC or ZC, or utilization of any use requiring approval by the DRO: [Ord. 2009-040]
 - d. All proposed Development Orders within the UC₇ or UI er SD districts, excluding any improvements permitted under Art. 1.E, Prior Approvals or Art. 1.F, Non-conformities; [Ord. 2010-022]

i. Any amendment to a previously approved site plan; and

- k. All subdivision of land, unless exempt; and,
- I. All requests for Type I Waivers.

49 . **G**. A

G. Administrative Review

1. Amendments to BCC/ZC Approvals

- j. Modification to IRO or URAO Plans, provided that there are no conflicts with prior conditions of approval, any improvement or amenity used to garner support for a project, or testimony from Public Hearing(s); and, [Ord. 2010-005] [Ord. 2010-022]
- k. Requests for Type I Waivers.

Section 7 Type I Waiver

A. Purpose

The purpose of Type I Waivers is to allow flexibility for mixed use or infill redevelopment projects, or site design or layout, where alternative solutions can be permitted, subject to performance criteria or limitations. Waivers are not intended to relieve specific financial hardship nor circumvent the intent of this Code. A Waiver may not be granted if it conflicts with other sections of this Code, or the Florida Building Code.

Notes:

<u>Underlined</u> indicates <u>new</u> text. If being relocated destination is noted in bolded brackets [Relocated to:]. <u>Stricken</u> indicates text to be <u>deleted</u>.

1	<u>B.</u>		<u>plicability</u>
2			quests for Type I Waivers shall apply to the following:
3			Infill Redevelopment Overlay (IRO), in accordance with Art. 3.B.15.G, IRO Waivers;
4		<u>2.</u>	Urban Redevelopment Area Overlay (URAO), in accordance with Art. 3.B.16.G, Type I and II
5 6		2	<u>URAO Waivers; and,</u> Lifestyle Commercial Center (LCC), in accordance with Art. 3.E.8.D, LCC Waivers.
7	C		ndards
8	<u>o.</u>		en considering whether to approve, approve with conditions, or deny a <u>Type I Waiver</u> request,
9			DRO shall consider the following standards: [Ord. 2010-022]
10		1.	The waiver does not create additional conflicts with other requirements of the ULDC, and is
11		_	consistent with the stated purpose and intent for the Zoning district or Overlay; [Ord. 2010-
12			022]
13		<u>2.</u>	The waiver will not cause a detrimental effect on the overall design and development
14			standards of the project, and will be in harmony with the general site layout and design
15 16		3	details of the development; and, [Ord. 2010-022] The alternative design option recommended as part of the waiver approval, if granted, will not
17		<u>J.</u>	adversely impact adjacent properties. [Ord. 2010-022]
18			[Relocated and consolidated from Art. 3.B.15.D.3, Zoning Director Waivers and Art.
19			3.E.8.A.4, Waivers]
20			, •
21 22	Part 8.		ULDC Art. 2.G.1.A, Power and Duties (page 62 of 80), is hereby amended as follows:
23	СНАРТ	ΓER	G DECISION MAKING BODIES
24	Section	n 1	Board of County Commissioners
25	A.	Po	wers and Duties
26 27		15	to review, hear, consider, and approve, approve with conditions, or deny requests for
28		10.	deviations from: Article 4.B.1.A.70-1,a.1) Homeless Resource Center, Location and
29			Separation Requirements, and Articles 5, 6, and 7 for development supporting government
30			facilities within the PO Zoning District; and [Ord. 2007-013] [Ord. 2009-040]
31		16.	to hear, consider and approve, approve with conditions, or deny application for Unique
32 33		17	Structures: [Ord. 2009-040] to hear, consider and approve, approve with conditions or deny applications for Urban
34		17.	Redevelopment Area Overlay (URAO) Type II Waivers; and,
35		18.	to hear, consider and decide appeals from decisions of the DRO on applications for URAO
36			Type I Waivers.
37			
38 39	Part 9.		ULDC Art. 2.G.3.M.2, Power and Duties (page 74 of 80), is hereby amended as follows:
40	СНАРТ	ΓER	
41	Section	n 3	APPOINTED BODIES
		_	
42	М.		ning Commission
43 44		۷.	Powers and Duties The ZC shall have the following powers and duties under the provisions of this Code.
45			
46			h. to consider and render a final decision on appeals of denials for Zoning Waivers; and,
47			[Ord. 2010-022]
48			i. to hear, consider and decide appeals from decisions of the DRO on applications for Infill
49			Redevelopment Overlay (IRO) or Lifestyle Commercial Centers (LCC) Type I Waivers.
50 51			
52	Part 10).	ULDC Art. 2.G.4., Power and Duties (page 77 of 80), is hereby amended as follows:
53	СНАРТ	ΓER	G DECISION MAKING BODIES
54	Section	n 4	STAFF OFFICIALS
55	G.	Dev	velopment Review Officer
56	٠.		Establishment
57			There is hereby established a Development Review Officer (DRO).
58		2.	Powers and Duties The DDO shall be see the fallowing powers and duties under the previous of this Code.
59 60			The DRO shall have the following powers and duties under the provisions of this Code:
00			

Notes:

<u>Underlined</u> indicates <u>new</u> text. If being relocated destination is noted in bolded brackets [Relocated to:]. <u>Stricken</u> indicates text to be <u>deleted</u>.

Italicized indicates text to be relocated. Source is noted in bolded brackets [Relocated from:].

- f. to request other PBC officials and other agencies to provide factual information on applications for development permits as is deemed appropriate; and
- g. to recommend to the BCC additional or amended rules of procedure not inconsistent with this Section to govern the DRO; and,
- to hear, consider and approve, approve with conditions or deny applications for Infill Redevelopment Overlay (IRO), Urban Redevelopment Area Overlay (URAO), and Lifestyle Commercial Center (LCC) Type I Waivers.

8 9 10

11

12

13

14

15

16 17

18

19

20

21 22

23 24

25

26

27

28 29

30 31

32

33

34 35

36

37 38

39

40

41

42 43

44

45

46

47

48

49 50

51

52

53

54 55

56 57

58

59

60 61

62

63 64

65

66

2

3

4 5

6 7

Part 11. ULDC Art. 3.B.16, Urban Redevelopment Area Overlay (URAO) (pages 80-110 of 231), is hereby amended as follows:

CHAPTER B OVERLAYS

Section 16 Urban Redevelopment Area Overlay (URAO)

A. Purpose and Intent

The purpose and intent of the Urban Redevelopment Area Overlay (URAO) is as follows: [Ord. 2010-022]

- 1. Implement the concepts of the July 2007 Palm Beach County Urban Redevelopment Area Planning Study and Corridor Master Plan, prepared by the Treasure Coast Regional Planning Council, inclusive of the 2009 Planning Division addendum; [Ord. 2010-022]
- 2. Implement the Urban Redevelopment Area (URA) Objectives and Policies of the Plan, with an emphasis on Priority Redevelopment Area (PRA) Policies; [Ord. 2010-022]
- Utilize Smart Growth and Form Based Coding principles to establish standards that create a
 predictable regulatory framework and built form that improves the aesthetics of the
 streetscape and establishes, enhances the pedestrian realm and encourages redevelopment
 of the PRAs; [Ord. 2010-022]
- 4. Encourage a compact, mixed use and walkable development form, with an emphasis on safety, comfort and ecological responsibility; [Ord. 2010-022]
- 5. Create an interconnected pedestrian-friendly street network that establishes parallel, alternate vehicular routes between the PRAs and creates new blocks that are a walkable scale; [Ord. 2010-022]
- Advocate walking, cycling, mass transit or other modes of transportation as viable alternatives to automobile use by encouraging the development of commercial, civic and recreational uses that provide for the daily needs of residents within walking distance; [Ord. 2010-022]
- 7. Promote mixed use development that balances housing with employment, commercial, and civic uses; [Ord. 2010-022]
- 8. Provide a variety of housing types to support residents of diverse ages, incomes, family sizes, ethnicities and lifestyles; **[Ord. 2010-022]**
- Promote sustainability by integrating the social, economic and ecological needs of the community with overall regional, state and national policy advocating management of resources for future generations; [Ord. 2010-022]
- 10. Redevelop retail uses along the PRA corridors along stipulated street frontages; and, [Ord. 2010-022]
- 11. Simplify and facilitate the permitting process; and, [Ord. 2010-022]
- 12. To encourage redevelopment and revitalization of commercial corridors by establishing standards that recognize various opportunities, challenges and constraints. Certain standards may be altered through a Waiver process.

B. Applicability

1. FLU Designation

The requirements of the URAO shall only apply to parcels having an Urban Center (UC) or Urban Infill (UI) FLU designation, with exception to general requirements for interconnectivity in the URA between complementary neighboring land uses, unless permitted otherwise under Art. 1.E, Prior Approvals, Art. 1.F, Non-Conformities, or any other provisions herein. [Ord. 2010-022]

1. Interconnectivity

Any Development Order within the boundaries of the URAO shall be subject to the requirements of Art. 3.B.16.F.5, Interconnectivity Standards.

2. Priority Redevelopment Areas (PRAs)

Any application for a Development Order or change in use for parcels with an Urban Center (UC) or Urban Infill (UI) FLU designation shall comply with all URAO requirements, unless permitted otherwise under Art. 1.E, Prior Approvals, Art. 1.F, Non-Conformities, or any other provisions herein. [Relocated from above, Art. 3.B.16.B.1, FLU Designation]

[Relocated from Art. 3.B.16.B.1, FLU Designations]

32. Boundaries

The exact boundaries of the URA are depicted in Map LU 3.1 of the Plan, but can be generally described as being bound by Community Drive to the north, the Lake Worth

Notes:

<u>Underlined</u> indicates <u>new</u> text. If being relocated destination is noted in bolded brackets [Relocated to:]. <u>Stricken</u> indicates text to be <u>deleted</u>.

Italicized indicates text to be relocated. Source is noted in bolded brackets [Relocated from:].

Drainage District L-14 Canal to the south, I-95 to the east, and extending as far west as Jog Road at some points. The UC and UI parcels are located within the Priority Redevelopment Area, generally located along the east and west sides of Military Trail and Congress Avenue and bordered by Southern Boulevard to the north and extend as far south as the Lake Worth Drainage District L-8 Canal. Additional locations are along Lake Worth Road and 10th Avenue North. The PRA boundaries are depicted in Maps LU 9.1 and 9.2 of the Plan. [Ord. 2010-022]

43. Other Overlays

Development Orders with UC or UI FLU designation may not be used in conjunction with any other overlays. [Ord. 2010-022]

54. Zoning District Requirements

The There are three Zoning districts permitted within the PRAs are as follows: Urban Center $(UC)_{\bar{\tau}}$ and Urban Infill (UI) and Specialized Development (SD) districts. As of August 2010, all parcels that have a UC or UI FLU designation, were rezoned to the corresponding UC and UI districts (Zoning applications 2010-00667 and 00668, respectively). Rezoning applications shall only be required for parcels which initially opted out of the PRA and are applying for a concurrent FLU amendment to the UC or UI FLU designation. [Ord. 2010-022]

[Relocated from Art. 3.B.16.B.4.a, UC and UI Districts (below)]

a. UC and UI Districts

As of August 2010, all parcels that opted in to the PRA and have a UC or UI FLU designation, were rezoned to the corresponding UC and UI districts (Zoning applications 2010-00667 and 00668, respectively). Rezoning applications shall only be required for parcels which initially opted out of the PRA, and have since processed or are applying for a concurrent FLU amendment to the UC or UI FLU designation. [Ord. 2010-022]

b. SD District

The SD district is an optional district to accommodate projects that cannot conform to the mixed use requirements of the PRAs, or are generally desirable and contribute to the furthering of County directions and characteristics of a livable community. Application for a rezoning to the SD district shall be optional, and subject to the standards below: [Ord. 2010-022]

1) Permitted Deviations

The following deviations from the requirements of Art. 3.B.16, URAO shall be permitted within a SD district where approved by the BCC at time of a rezoning, or as a DOA: [Ord. 2010-022]

- a) Minimum standards for building types (new or existing structures), including requirements for two stories, frontage, build to line, and other general placement standards; and, [Ord. 2010-022]
- b) Location and configuration of uses. [Ord. 2010-022]

2) Standards for Approval of Deviations

When considering a Development Order application that includes any requests for deviations, the BCC shall consider the extent to which development meets standards a) through e) below. [Ord. 2010-022]

- a) The extent to which development of new buildings demonstrates similar mass and disposition as illustrated in the PRA Master Plan. [Ord. 2010-022]
- b) Redevelopment or expansion of existing structures that do not meet the building placement requirements of the PRAs shall utilize innovative site design elements, such as the introduction of plazas, squares, streets, or other urban configurations to minimize any deviation from the purpose and intent of the URAO. [Ord. 2010-022]
- c) The density, intensity and maximum building height shall not exceed that which would be allowed by the building types permitted in the applicable PRA Sub-area Transect. [Ord. 2010-022]
- d) The extent to which buildings front a street or usable open space area, and should not feature principal entrances accessible from parking lots. [Ord. 2010-022]
- e) Surface parking lots and outdoor uses shall be screened from view of streets, usable open space areas, and abutting residential neighborhoods to the maximum extent feasible by the use of a street-wall or incompatibility buffers. [Ord. 2010-022]

3) Specific Deviations - Congress Avenue

The following deviations shall be allowed by right upon approval of a rezoning to the SD: [Ord. 2010-022]

- a) Between the L-14 Canal and Melaleuca Lane/6th Avenue South office and other medical related uses are exempt from use restrictions for Mixed Use Type II Buildings for the 2nd story; or, [Ord. 2010-022]
- b) Between Melalueca Lane/6th Avenue South and Lake Worth Road residential and commercial uses oriented to serve and support the educational and residential needs of Palm Beach Community College are allowed and encouraged. [Ord. 2010-022]

Notes:

> <u>Underlined</u> indicates <u>new</u> text. If being relocated destination is noted in bolded brackets [Relocated to:]. <u>Stricken</u> indicates text to be <u>deleted</u>.

4) Conditions of Approval

In granting approval of a rezoning to the SD District, the BCC may adopt conditions of approval that address the goals ands objectives of the PRA Master Plan and implementing Policies of the Plan. [Ord. 2010-022]

5. Prior Approvals, Non-conformities and Continuation/Change of Uses

The list of allowable uses permitted for any previously approved Development Orders that do not comply with the requirements of this section shall be in accordance with Table 3.B.16.F—PRA Permitted Use Schedule. [Ord. 2010-022]

C. Future Land Uses and Density/Intensity

Deviations from <u>FLU and Density/Intensity requirements</u> this section shall be prohibited. [Ord. 2010-022]

1. Density and Intensity

The maximum density and intensity for a PRA Development Order shall only be limited by any applicable site development requirements of this code, or the PRA TCEA (TE Policy 1.2-v of the Plan), and the physical constraints of the site. [Ord. 2010-022]

2. Density Bonus Program Prohibitions

The use of TDR, AFH or WHP density bonus incentives are not eligible within the PRAs. [Ord. 2010-022]

3. Required Workforce Housing Units

Residential projects comprised of 10 units or more shall comply with Art. 5.G.1, Workforce Housing Program. [Ord. 2010-022]

4. Mixed Use

Only those projects that are subject to the requirements of the PRA TCEA may be required to develop as mixed use. **[Ord. 2010-022]**

D. Application Requirements

1. Pre-Application Conference (PAC)

All PRA applications requiring DRO approval shall require a PAC pursuant to procedures in Art. 2.A.1.E, Pre-Application Conference, with exception to amendments to prior approvals and non-conformities that do not comply with the provisions of the URAO. **[Ord. 2010-022]**

2. Plan Requirements

Required plans shall comply with Art. 2.A.1.G.3, Plan Requirements , and the following: [Ord. 2010-022

a. Other Plans

The DRO shall approve a Master Sign Plan, and a Regulating Plan or Alternative Design Standards. [Ord. 2010-022]

3. Waivers

An applicant may apply for a waiver from a specific regulation if listed in Table 3.B.17.G, PRA Waivers. [Ord. 2010-022]

a. Standards

An application for a waiver shall be submitted in a form specified by the Zoning Director. When considering whether to approve, approve with conditions, or deny a waiver request, the Zoning Director shall consider the following standards: [Ord. 2010-022]

- 1) The waiver does not create additional conflicts with this Section of the ULDC, and is consistent with the stated purpose and intent for the URAO; [Ord. 2010-022]
- 2) The waiver will not cause a detrimental effect on the overall design and development standards of the project, and will be in harmony with the general site layout and design details of the development; and, [Ord. 2010-022]
- 3) The alternative design option recommended as part of the waiver approval, if granted, will not adversely impact adjacent properties. [Ord. 2010-022]

b. Appeal

An appeal of the Zoning Director's decision shall be made to the Zoning Commission pursuant to Art, 2.A.1.S.1, Non-Judicial Relief, in an application form specified by the Zoning Director. **[Ord. 2010-022]**

E. PRA General Design Standards

PRA Development Orders shall be designed in a manner that establishes an enhanced pedestrian environment by providing a functional interface with perimeter streets, existing neighborhoods and adjacent uses. This is accomplished by regulating the following: building and parking disposition, building configuration, function and intensity, site layout; interconnectivity; provision of an enhanced streetscape and usable pedestrian amenities. [Ord. 2010-022]

1. Built Form Regulates Uses Permitted

The PRA requirements are modeled after the concept of a form based code and seeks to establish a precise and predictable set of regulations to dictate the placement of buildings and site improvements with less emphasis on the regulation of uses. However, the PRAs also serve to implement the concepts of the TCRPC Corridor Plans by establishing limits on building height, mix of uses, and uses by floor, to ensure that development will serve the needs of residents while mitigating adverse impacts to existing neighborhoods. [Ord. 2010-022]

2. Streets, Access and Interconnectivity

Notes:

<u>Underlined</u> indicates <u>new</u> text. If being relocated destination is noted in bolded brackets [Relocated to:]. <u>Stricken</u> indicates text to be <u>deleted</u>.

Blocks, streets and alleys are the fundamental components for creating traditional neighborhoods. Blocks are formed by streets which provide an interconnected pedestrian and vehicular circulation system, while regulating the physical and functional relationship between buildings and open space. To improve the pedestrian environment are detailed with pedestrian crossings, street trees, and traffic calming measures such as on-street parking. Regulating block sizes, vehicular access points, and the use of alleys to access parking and service areas are intended to disperse traffic to create a more pedestrian friendly oriented form of development. The alley is located behind buildings, to allow buildings to face and have access directly from the street. Alleys lessen necessary trips on the thoroughfare and provide a physical separation between the existing residential neighborhoods and redevelopment. [Ord. 2010-022]

3. Frontage Classifications

Frontage classifications define the details of the pedestrian realm located between the public R-O-W or internal streets and the build facade. Three frontage types are established, as follows: Slip Street, Primary, and Secondary. The default location for the PRA Frontage Types shall be in accordance with Maps LU 9.1 and LU 9.2, Urban Redevelopment Area Regulating Plan. [Ord. 2010-022]

Slip Street Frontage

The Slip Street is an optional designation for areas that were determined to have sufficient depth to accommodate landscaping along the existing thoroughfare, a one-way vehicular lane, a parallel parking lane, and a wide pedestrian zone. Applicants in areas designated for Slip Streets are encouraged to utilize this frontage type when identified on Maps LU 9.1 and LU 9.2, or in the following instances:

- The parcel, or group of parcels, has 400 feet of frontage; or
- The parcel, or group of parcels, is located between two side streets; or
- The parcel, or group of parcels, is located adjacent to an existing slip street. Applicants may opt to utilize the slip street in areas not designated for slip street, provided the parcel or group of parcels has at least 400 feet of frontage where a Primary Frontage type is identified. [Ord. 2010-022]



Primary Frontage

Primary Frontages are located along adjacent thoroughfares or new internal streets, and commodate a wide pedestrian zone, lined by the main building façade and entrance(s). [Ord. 2010-022]

Notes:

31 32

33

34 35

36

<u>Underlined</u> indicates <u>new</u> text. If being relocated destination is noted in bolded brackets [Relocated to:]. Stricken indicates text to be deleted.

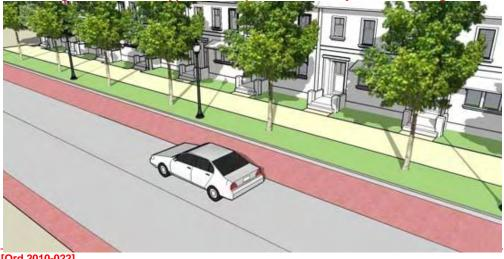
EXHIBIT V URBAN REDEVELOPMENT AREA OVERLAY (URAO) SUMMARY OF AMENDMENTS



Secondary Frontage

Secondary frontages are located along existing side streets that intersect the main commercial thoroughfare, or new internal side streets. Secondary frontages provide a planting strip for street trees and a pedestrian zone appropriate for less intense uses and building sides. [Ord. 2010-022]





[Ord.2010-022]

PRA Transect Zones (TZ)

Transect Zones are distinct categories that define and organize density and intensity ranging from the most urban to the least urban. The URAO establishes the Urban Center (UC) and Urban Infill (UI) FLU designations for the PRAs, and further refines these designations using sub-areas as transect zones. Transect zones facilitate the development of urban forms while providing for gradual transitions in building scale and use intensity, rather than rigid distinctions. The default location for the URAO Transect Zones shall be in accordance with the PRA GIS Regulating Plan maintained by PZB. [Ord. 2010-022]

This space left blank intentionally.

Notes:

<u>Underlined</u> indicates <u>new</u> text. If being relocated destination is noted in bolded brackets [Relocated to:]. Stricken indicates text to be deleted.

27

28

29

30

31

32

33 34

35

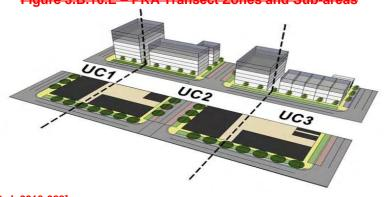
36

37

38

EXHIBIT V URBAN REDEVELOPMENT AREA OVERLAY (URAO) SUMMARY OF AMENDMENTS

Figure 3.B.16.E - PRA Transect Zones and Sub-areas



[Ord. 2010-022]

a. Urban Center (UC) Sub-area Transects

The UC is designated at prominent intersections and is the most intense PRA district, typically comprised of larger interconnected commercial and buildings containing a wide variety of uses, of at least two stories in height that create a continuous street wall along designated street frontages. A well-balanced mix of residential, commercial, civic, and recreational uses is encouraged, but may also be a requirement of the PRA TCEA. The UC is broken down into three distinct Sub-areas, as follows: [Ord. 2010-022]

1) UC 1 Sub-area

The most intense Sub-area accommodates the most intense types of uses and largest building scale permitted in the PRAs. Building heights shall be at least two stories and are permitted up to five stories by right, with green building incentives allowing up to eight stories for certain building types. [Ord. 2010-022]

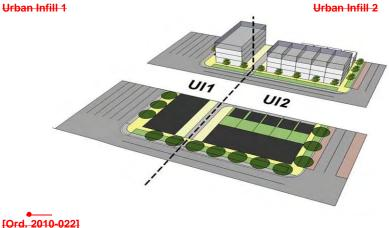
2) UC 2 Sub-area

This Sub-area allows for the same intensity of uses, but begins a physical transition to the UC 3 Sub-area. Buildings shall be at least two stories in height and are permitted up to four stories by right, with green building incentives allowing up to six stories for certain building types. [Ord. 2010-022]

3) UC 3 Sub-area

The least intense UC Sub-area intended to provide for a transition between the more intense UC 1 and 2 Sub-areas, and abutting residential neighborhoods or adjacent UI Sub-areas. Buildings shall be at least two stories in height and are limited to a maximum of three stories by right. [Ord. 2010-022]





•

b. Urban Infill (UI) Sub-area Transects

The UI accommodates mixed use redevelopment along the corridors, while providing a transition to the adjacent, existing residential neighborhoods. The UI is broken down into two distinct sub-areas, as follows: [Ord. 2010-022]

1) UI 1 Sub-area

A moderately intense Sub-area accommodating commercial, mixed use, and residential uses. Building heights up to three stories are permitted by right, with green building incentives allowing up to four stories for some building types. [Ord. 2010-022]

2) Ul 2 Sub-area

The least intense UI Sub-area providing for a gradual transition between the UI 1 Sub-area and adjacent residential areas. Buildings shall be at least two stories in height and are limited to a maximum of three stories by right. [Ord. 2010-022]

Notes:

<u>Underlined</u> indicates <u>new</u> text. If being relocated destination is noted in bolded brackets [Relocated to:]. <u>Stricken</u> indicates text to be <u>deleted</u>.

9

22

23

24 25

26

27

28

EXHIBIT V URBAN REDEVELOPMENT AREA OVERLAY (URAO) SUMMARY OF AMENDMENTS

c. TZ Sub-area Deviations

The DRO shall have to authority to allow deviations to the location and boundaries of the default UC or UI Sub-area Transects illustrated in the PRA GIS Regulating Plan, where in compliance with the standards of Table 3.B.16.E, PRA Sub-Area Transect Standards. [Ord. 2010-022]

Table 3.B.16.E - PRA Sub-area Transect Standards

		Transect Zone						
Parcel Standards	UC 1	UC 2	UI-1	UC 3	UI 2			
Minimum Setback from Abutting Residential	400 ft.	200 ft.	200 ft.	N/A	N/A			
[Ord. 2010-022]								

5. Building Types

Six general building types are permitted in the PRAs; however the variation of building height by transect zones in effect yields a wider range of buildings. Permitted building types are determined by Sub-area Transect, and deviations shall be prohibited unless except where permitted by the Specialized Development district. [Ord. 2010-022]

Mixed Use

A two to six story mixed use building having retail or other non-residential uses at street level, residential units or office uses located on the second floor, and exclusively residential uses on the remaining floors. [Ord. 2010-022]

Block Building

A two to eight story building limited to the UC Sub-areas, accommodating a predominant single use such as offices, other type of employment center, or residential uses. The provision of ground floor retail or non-residential uses serving the needs of building tenants is encouraged. [Ord. 2010-022]

Liner Building

A two to six story building limited to the UC 1 and 2 Sub-areas, used to conceal parking garages, offices or other non-residential structures from view of streets or residential neighborhoods. Liner buildings shall have retail or other non-residential uses at street level, with residential or office uses in the upper floors, may be attached to or have rear alley access between the structure to be concealed, and shall be the same height or greater than the use to be concealed. [Ord. 2010-022]

Civic Building

An architecturally distinctive building comprised of or appearing to be between two to six stories, of which a minimum of sixty percent of building area is used to accommodate public or private civic uses. Limited retail or non-residential uses in the form of storefronts or second floor offices serving the needs of the community or building tenants are encouraged. Residential uses providing for workforce of affordable housing are also encouraged. A civic building may also front a plaza, courtyard or square. [Ord. 2010-022]

Row House

A two to four story town house, or multi-family building built with similar characteristics, with accessory structures, vehicular access and parking located to the rear of the building. [Ord. 2010-022]

Apartment Building

A two to four story multi-family residential building. The principal entrance is typically recessed from the sidewalk via a courtyard, forecourt or other similar means. A limited amount of ground floor retail or non-residential uses may be permitted to provide for the needs of tenants where fronting usable open space areas or a primary street frontage. [Ord. 2010-022]

6. Parking and Loading

Parking and loading for each tenant shall be located behind buildings or a street wall. Parking shall only be permitted in front of buildings in the form of on-street parking. [Ord. 2010-022

Streetscape and Usable Open Space

Examples of required PRA streetscape improvements include: [Ord. 2010-022]

- A pedestrian oriented streetscape along all street frontages; [Ord. 2010-022]
- Plazas, squares and other forms of usable open space in front of or adjacent to buildings; b. [Ord. 2010-022]
- Additional sidewalks or pathways to establish a complete pedestrian circulation network that links all uses and parking lots to perimeter street frontages; and, [Ord. 2010-022]
- Accommodations for Art. [Ord. 2010-022]

Landscape and Open Space Transitional Elements

Landscaping in the PRA shall be in an urban form that compliments the intended intensity and density of the PRA corridors, with an emphasis on the use of materials and design that enhances pedestrian areas, allows for improved visual surveillance from building windows, but also minimizes impacts to adjacent residential developments. Drainage retention areas, preserves and other similar low intensity open space areas shall be located to provide a

Notes:

<u>Underlined</u> indicates <u>new</u> text. If being relocated destination is noted in bolded brackets [Relocated to:]. Stricken indicates text to be deleted.

transition between commercial uses and existing adjacent residential neighborhoods, or arcels with a residential FLU designation, when possible. [Ord. 2010-022]

E. PRA Use Matrix

1

2 3

4

5

6

7 8 9

10

11 12

13

14

15

16

17

18 19

20

21

22

23

24

25

26

27 28

29 30

31

32

33

34

35

36

37

38

39 40

41 42

43

44

45

46

47

48

49 50

51 52

53 54

55

56

57 58

59

60

61 62

63 64

65

66

67

68 69 The list of uses permitted within the URAO shall be in accordance with the following.

Standard Districts, PDDs, TDDs or Other Overlays

Uses permitted in standard Zoning districts, PDDs or other Zoning Overlays shall be in accordance with Table 4.A.3.A, Use Matrix, Table 3.E.1.B, PDD Use Matrix, Table 3.F.1.F, TDD Permitted Use Schedule, or any applicable Art. 3.B, Overlays use matrices or similar

UC or UI Districts

The list of permitted land uses for parcels with UC or UI Zoning shall be in accordance with Table 3.B.16.E, PRA Permitted Use Schedule, and the following:

Right to Continue or Change Uses

Those uses that were legally established prior to the adoption of Zoning Resolutions R-10-1344 and R-10-1345 (Applications 2010-00667 and 00668, UC and UI Districts, respectively) shall be permitted to continue in accordance with Art. 1.E., Prior Approvals, or 1.F, Non-conformities. A change in use shall only be permitted if the proposed use complies with all of the following:

- Listed in Table 3.B.16.E, PRA Use Matrix;
- Does not exceed the limitations of Art. 1.F, Non-conformities;
- Is entirely located within existing buildings; and,
- Parking is provided in accordance with the minimum parking requirements of Art. 6, Parking, inclusive of the minimum parking requirements of Table 6.A.1.B, Minimum Off Street Parking and Loading Requirements. Previously approved PDDs may apply any vested parking requirements in accordance with Art. 1.E, Prior Approvals, with exception to applications for Conditional Uses.

New Uses in Compliance PRA Requirements

New Uses for Development Orders for new construction of buildings, structures or outdoor uses that complies with all PRA requirements, including any approved Waivers, shall be permitted in accordance with Table 3.B.16.E, PRA Use Matrix for the applicable Zoning District and Transect Zone. Variances or Waivers from the requirements of Table 3.B.16.E, PRA Use Matrix shall be prohibited.

3. Residential Uses

Residential uses may be permitted on any floor, with exception to the following:

- Where located in the same building as non-residential uses, residential uses shall either be located above or internally separated from any non-residential uses; and,
- Single Family Dwelling Units shall not be permitted to front Slip Street or Primary Frontages.

4. Outdoor Uses

Additional standards are established for non-residential outdoor uses, excluding passive recreation areas, ATMs, or other similar uses, to ensure compatibility with the streetscape, usable open space areas, and any abutting residential uses or parcels with a residential FLU designation. [Ord. 2010-022]

[Relocated from Art. 3.B.16.F.6.e.6), Outdoor Uses]

Residential Setbacks

Outdoor uses shall be setback a minimum of 200 feet from any abutting non-PRA residential use or parcel with a residential future land use designation, unless approved by the BCC as a Type II URAO Waiver or in conjunction with a Conditional Use approval. This shall include vehicular access and parking for vehicular related uses such as gasoline sales, car washes, or drive through facilities, but shall not include drive through facilities for Financial Institutions or ATM lanes. [Ord. 2010-022]

[Relocated from Art. 3.B.16.F.6.e.6)a), Residential Setbacks]

Outdoor uses, excluding uses such as outdoor dining uses in compliance with Residential Setbacks, walk up Restaurant take out windows, shall be screened from all streets by the use of a Street Wall comprised of either or a combination of the following: [Ord. 2010-

- Buildings or similar structures; or, [Ord. 2010-022]
- A five foot wide landscape strip that includes a minimum 30 inch high hedge or concrete wall, and canopy, multi-trunk or flowering trees planted 30 feet on center. Breaks to allow for pedestrian or vehicular access shall be permitted. [Ord. 2010-

[Relocated from Art. 3.B.16.F.6.e.6)b), Screening]

Drive-through Uses and Gasoline Service Facilities

All drive-through lanes and gasoline service areas, inclusive of pump islands, canopies, and queuing areas shall be located behind buildings or the Street Wall screening requirements above, and shall be consistent with Figure 3.B.16.F, Typical Gasoline Service Facilities and Figure 3.B.16.F, Typical Drive-through Configurations. Exceptions shall be permitted for drive through facilities that are located inside a building or side

Notes:

<u>Underlined</u> indicates <u>new</u> text. If being relocated destination is noted in bolded brackets [Relocated to:]. Stricken indicates text to be deleted.

Italicized indicates text to be relocated. Source is noted in bolded brackets [Relocated from:].

façade, subject to approval by the County Engineer, where designed similar to Figure 3.B.16. $\underline{\mathsf{E}}$, Typical Drive Through Configurations. **[Ord. 2010-022]**

[Relocated from Art. 3.B.16.F.6.e.6)c), Drive Through Uses and Gasoline Service Facilities]

Figure 3.B.16. \underline{E} – Typical Gasoline Service Facilities



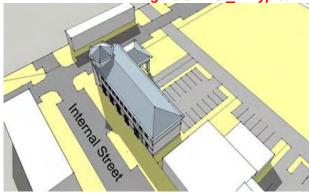


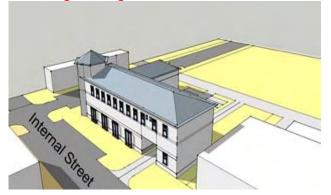
[Ord. 2010-022]

[Relocated from Fig. 3.B.16.F, Typical Gasoline Service Facilities]

6 7

Figure 3.B.16.<u>E</u> – Typical Drive Through Configurations





[Ord. 2010-022]

[Relocated from Fig. 3.B.16.F, Typical Gasoline Service Facilities]

14 15

8

9

20

(This space left blank intentionally.)

Notes:

<u>Underlined</u> indicates <u>new</u> text. If being relocated destination is noted in bolded brackets [Relocated to:]. <u>Stricken</u> indicates text to be <u>deleted</u>.

Table 3.B.16.E-F - PRA Permitted Use Matrix Schedule (1)(2)(3)

Table 3.B.16. <u>E</u> -F −	INA	CHIIII	t eu U:					1
Use Type	Transect Sub-Zones UC 1 UC 2 UC 3 UI 1 UI 2 SD (2) Non-Conforming (3)							
Residential Uses	IUC 1	UC 2	JUC 3	וטו ז	UI Z	SD (2)	Non-Conforming (3)	
Single Family	Р	Р	Р	Р	Р	1		122
Zero Lot Line	D	D	D	D	D			142
Townhouse	D	D	D	D	D	Đ		132
Multi-family	D	D	D	D	D	Đ		82
Accessory Dwelling	D	D	D	D	D	Đ		1
Congregate Living Facility, Type 1 +	D	D	D	D	D	Đ		34
Congregate Living Facility, Type 2 H	D	D	D	D	D	Đ		34
Congregate Living Facility, Type 3 ##	D	D	D	D	D	Đ		34
Estate Kitchen	<u>D</u>	<u>D</u>	<u>D</u>	<u>D</u>	<u>D</u>			<u>48</u>
Garage Sale	<u>P</u>	<u>P</u>	<u>P</u> D	<u>P</u> D	<u>P</u> D	Đ		60
Guest Cottage	<u>D</u>	<u>D</u>	D	D	D	Đ		66
Home Occupation	<u>P</u> D	<u>P</u> D	<u>P</u> Đ	<u>P</u> D	<u>P</u> D	Đ		70
Kennel, Type I (Private)	<u>D</u>	<u>D</u>	D D	D	D D	Đ		73
Nursing Convalescent Facility Security or Caretaker Quarters	D D	D D	D	D D	D	D D		90 119
Commercial Uses	_ U		ט		U	₽		119
			ı			_		
Adult Entertainment	S	S		S	<u> </u>	S		16
Auction, Enclosed (4) Auto Paint or Body Shop	<u>D</u> A	<u>D</u> A	<u>D</u>	<u>D</u> A	<u>D</u>	A		16 17
Auto Paint or Body Snop Auto Service Station <u>Gas and Fuel Retail</u>		A	<u>A</u> A	A	<u>A</u> A	A		18
Bed and Breakfast	D A	D A	D	D A	D	Đ		20
Broadcast Studio	D	D	D	D	D	Đ	Đ	21
Building Supplies				Ť		A	ر	22
Car Wash	D	D	D	D	D	A		25
Catering Services	D	D	D	D	D	Đ	Đ	26
Convenience Store	D	D	D	D	D	Đ		36
Convenience Store with Gas Sales	<u>D</u>	<u>D</u>	<u>D</u>	<u>D</u>	<u>D</u>	A		37
Day Labor Employment Service	<u>A</u>	<u>A</u>	<u>A</u>	<u>A</u>	<u>A</u>			<u>41</u>
Dispatching Office	D	D	D	D	D	Đ		42
Dog Daycare	D	D	D	D	D	Đ	Đ	43
Financial Institution	D₽	<u>D</u> Ł	D₽	D₽	<u>D</u>	Ł	Ł	55
Flea Market, Open	<u>A</u>	<u>A</u>	<u>A</u>	<u>A</u>	<u>A</u>	_		<u>58</u>
Flea Market, Enclosed	D A	D	D	D	D	Đ		57
Funeral Home or Crematory Green Market		A D	A D	A D	A D	A D		59 64
Hotel, Motel, SRO, Rooming and	D	D	D	U	U	₽		04
Boarding	D	D	D	D	D	Đ		72
Kennel, Type II (Commercial)				Đ		A		74-1
Kennel, Type III (Commercial Enclosed)	D	D	D	D	D	Đ		74-2
Kennel, Type IV (Animal Shelter)	Α	A	A	Α	A			74-3
Kiosk	D	D	D	D	D			<u>75</u>
Laundry Services (4)	D	D	D	D	D	₽	P	78
Lounge, Cocktail	D	D	Α	D	Α	Đ		79
Medical or Dental Office (4)	D	D	D	D	D	Đ	₽	83
Monument Sales, Retail	<u>D</u>	<u>D</u>	<u>D</u>	<u>D</u>	<u>D</u>			<u>86</u>
Note:								
1. Deviations from this table shall be								
Any outdoor uses shall comply wi	th Art. 4	.B.16.E	.4, Resi	<u>dential</u>	Setba	cks Fu	rther restrictions may de	epend o
building type and floor location.								
Any project that wishes to operateThose uses that were legally est								
1345 (Applications 2010-00667 a in accordance with Art. 1.E, Prior								
limitations of Art. 3.B.16.E.2.a, R	iaht to	Continu	e or Ch	<u>∝i-coni</u> iande	Use	New us	es permitted in non-co	nformin
prior approvals.	grac to	<u>Jornalia</u>	<u> </u>	.a.igu	<u> </u>	. 1011 - 40	oo pomintoa i n non-oo	
4. The change in use for a previous	usly an	proved	non-res	sidentia	al stru	cture sh	nall be permitted by ri	ght, if i
compliance with Art. 3.B.16.E.2.a	Right to	<u>Contir</u>	nue or C	hange	Use.			
Key:								
B Permitted subject to Zoning Comr		<u>Appr</u> ova	<u>al.</u>					
	Limited use - Permitted in the UC or UI districts only where allowed as a P or D under Supplementary							
Limited use - Permitted in the U Standards, and shall not include as fueling stations or vehicle sales	any drive	e throu g	jh uses	or oth				

(This space left blank intentionally.)

Notes:

<u>Underlined</u> indicates <u>new</u> text. If being relocated destination is noted in bolded brackets [Relocated to:]. <u>Stricken</u> indicates text to be <u>deleted</u>.

Table 3.B.16.E-F - PRA Permitted Use Matrix Schedule (1)(2)(3)

Table 3.B.16. <u>E</u> -F – PRA Permitted Use <u>Matrix</u> Schedule (1) <u>(2)(3)</u>									
Use Ty	ре	Transect Sub-Zones UC 1 UC 2 UC 3 UI 1 UI 2 SD (2) Non-Conforming (3)						Note	
Commo	erical Uses	00 1	00 2	003	101 1	UI Z	30 (2)	Non-Comorning (3)	<u> </u>
	Business or Professional (4)	D	D	D	D	D	Đ	P	91
	Garage, Commercial	D	D	D	D	D	Đ		95
	Lot, Commercial	<u>A</u>	<u>A</u>	<u>A</u>	<u>A</u>	<u>A</u>			<u>96</u>
	Pawnshop			<u>A</u>	Α	<u>A</u>	A		97
	al Services (4)	D	D	D	D	D	Đ	₽	98
	and Copying Services (4)	D	D	D	D	D	Đ	P	100
	state Sales Model and Maintenance, General	D	D	D	D	D	A		102 107
	Services, Limited (4)	D	D	D	D	D	Đ	P	107
	rant, Type I	DE	DŁ	DŁ	DŁ	DŁ	Ł	ŧ	109
Restau	rant, Type II	D	D	D	D	D	Đ		111
	Sales, Auto Accessories and Parts								
(4)	2-1 0	D	D	<u>D</u>	D	<u>D</u>	Đ		113
	Sales, General (4) Sales, Mobile or Temporary	D S	D S	D S	S	D S	Đ S	<u>P</u> \$	114 115
Self-Se	rvice Storage	D A	DA	D	DA	D	A	₹	120
	r, Indoor	D	D D	A	D	A	A		129
	Sales and Rental	D L	D Ł	D	D L	D	Ł		135
Veterin	ary Clinic	D⊨	D Ł	D	D⊾	D	Đ	L	136
	nal School (4)	D	D	<u>D</u>	D	<u>D</u>	₽	₽	137
	ive Space	<u>D</u>	<u>D</u>	<u>D</u>	<u>D</u>	D			141-1
Live/Wo		<u>D</u>	<u>D</u>	<u>D</u>	<u>D</u>	<u>D</u>			<u>141-2</u>
	and Civic Uses	7		_			1		4.4
	bly, Nonprofit Insitutional bly, Nonprofit Membership	D D	D D	D D	D D	D	Đ Đ		14 15
College	e or University ³	D	D	D	D	D	Đ		30
Day Ca		D	D	D	D	D	Đ		39
	ire, General	D	D	DA	D	DA	Đ		40
	re, Limited	D	D	D _A	D	<u>D</u> A	Đ		40
	ment Services	D	D	D	D	D	Đ	Đ	63
Helipad		<u>A</u>	<u>A</u>	_	<u>A</u>				<u>10</u>
	al or Medical Center	<u>D</u> A A	<u>D</u> A	<u>D</u>	<u>D</u> A A	<u>D</u>	A		71 70-1
Homeless Resource Center Place of Worship		D	A D	A D	D	<u>A</u> D	Đ		29
	Elementary or Secondary	D	D	D	D	D	Đ		118
	tional Uses								
Enterta	inment, Indoor	D	D	D	D	D	Đ	Ł	45
	inment, Outdoor	<u>A</u>	<u>A</u>	<u>A</u>	<u>A</u>	<u>A</u>			<u>46</u>
	Center	D	D	D	D	D	Đ	ŧ	56
	ub, Enclosed	A	A	<u>A</u>	A	<u>A</u>	A		67
Park, P Park, P		D	D	D	D	D	Đ		93
	leighborhood	D D	D D	D D	D	D	D D		94 92
Special		S	S	S	S	S	Ş		124
	Itural Uses								<u> </u>
	unity Vegetable Garden (4)	D	D	D	D	D	Đ		32
	s Market (4)	D	D	<u>D</u>	D	<u>D</u>	Đ		52
	/, Retail	<u>D</u>	<u>D</u>	<u>D</u>	<u>D</u>	<u>D</u>			88
	e Stand	<u>S</u>	<u>S</u>	<u>S</u>	<u>S</u>	<u>S</u>			<u>101</u>
Note:	Destruction 6 and 1 and 1 and 1								
1 <u>.</u>	Deviations from this table shall be			4 D'	dontic	Coth-	oke E	rthor rootrictions as as all	nond ar
<u>2</u> 1.	Any outdoor uses shall comply wit building type and floor location.	<u>11 AIG 4</u>	.D. 10.E	. 4 , Kesi	uentia	<u>sema</u>	icks Ful	rmer restrictions may de	рена оп
2.	Any project that wishes to operate	a use v	vith a di	rive-thru	must	receive	e a Spe	cialized District designat	ion.
3.	Those uses that were legally esta								
	1345 (Applications 2010-00667 at	nd 0066	88, UC a	and UI	Distric	ts, resp	pectively) shall be permitted to	continue
	in accordance with Art. 1.E, Prior								
	limitations of Art. 3.B.16.E.2.a, Right to Continue or Change Use. New uses permitted in non-conforming								
<u>4.</u>	prior approvals. The change in use for a previously approved non-residential structure shall be permitted by right, if in								
l ''	compliance with Art. 3.B.16.E.2.a, Right to Continue or Change Use.								
Key:		.,							
P									
S	Permitted subject to Special Permit approval.								
D	Permitted subject to DRO approval.								
<u>B</u>	Permitted subject to Zoning Comn								
Α	Permitted subject to Board of County Commission Approval. <u>Limited use - Permitted in the UC or UI districts only where allowed as a P or D under Supplementary</u>								
Ł	Standards, and shall not include a								
_	as fueling stations or vehicle sales						mai out t	ioor voriioui ai reiateu us	os s uch
				,	90.				

(This space left blank intentionally.)

Notes:

<u>Underlined</u> indicates <u>new</u> text. If being relocated destination is noted in bolded brackets [Relocated to:]. <u>Stricken</u> indicates text to be <u>deleted</u>.

1 2 3 4 5 6 7 8 9 10 11 12 13 14 15 16

17 18

EXHIBIT V URBAN REDEVELOPMENT AREA OVERLAY (URAO) SUMMARY OF AMENDMENTS

Table 3.B.16.E-F - PRA Permitted Use Matrix Schedule (1)(2)(3)

I		Transect Sub-Zones							
Use Type			UC 2	UC 3	UI 1	UI 2	SD (2)	Non-Conforming (3)	Note
Utilites	and Excavation	!		2	-	<u>.</u>			ů.
Air Stripper, Remedial			A	A	<u>A</u>	<u>A</u>			<u>11</u>
Commu	unication Cell Sites on Wheels								
(COWS		S	S	S	S	S	Ş		31
	unication Panels, or Antennas,	_							
Comme		A	Α	Α	Α	Α	A		31
	unication Tower, Commercial	<u>A</u>	<u>A</u>	<u>A</u>	<u>A</u>	<u>A</u>			<u>31</u>
	al Transmission Facility	<u>A</u>	<u>A</u>	<u>A</u>	<u>A</u>	<u>A</u>			<u>44-2</u>
	ng Collection Station	<u>S</u>	<u>S</u>	<u>S</u>	<u>S</u>	<u>S</u>			<u>106</u>
	ng Drop Off Bin	<u>S</u>		<u>S</u>	<u>S</u>	<u>S</u>			<u>104</u>
Utility, N		D	D	D	D	D	Đ		134
	or Treatment Plant	<u>A</u>	<u>A</u>	<u>A</u>	<u>A</u>	<u>A</u>	A		139
	ial Uses		1	•	1	1	1	T	1
	formation Processing	<u>D</u>	<u>D</u>	<u>D</u>	<u>D</u>	<u>D</u>			<u>38</u>
	oduction Studio	<u>D</u>	<u>D</u>	<u>D</u>	<u>D</u>	<u>D</u>	A		54
	tory, Industrial Research	D	D	Α	D	Α	A		76
	e or Welding Shop	D					A		80
Medical or Dental Laboratory (4)			D	<u>D</u>	D	<u>D</u>	A		84
Transportation Facility					<u>A</u>		A		133
[Ord. 2	010-022]								
Note:									
1 <u>.</u>	Deviations from this table shall be								
2 1.	Any outdoor uses shall comply wit	h Art. 4	.B.16.E	.4, Resi	dentia	Setba	icks Fu	rther restrictions may de	pend on
	building type and floor location.							•	
2.	Any project that wishes to operate								
3.	Those uses that were legally esta								
	1345 (Applications 2010-00667 at								
	in accordance with Art. 1.E, Prior	Appro	<u>vals, or</u>	<u>1.F, No</u>	n-cont	formitie	es. Cha	ange in use permitted si	<u>ubject to</u>
	limitations of Art. 3.B.16.E.2.a, R	ight to	<u>Continu</u>	e or Ch	nange	<u>Use.</u>	New us	ses permitted in non-co	nforming
	prior approvals.								
<u>4.</u>	The change in use for a previous						cture si	hall be permitted by rig	ght, if in
	compliance with Art. 3.B.16.E.2.a,	Right t	o Contir	nue or C	change	Use.			
Key:									
Р	Permitted by Right (limited to new uses permitted for non-conforming prior approvals).								
S	Permitted subject to Special Permit approval.								
D	Permitted subject to DRO approval.								
<u>B</u>	Permitted subject to Zoning Commission Approval.								
Α	Permitted subject to Board of Cou								
	Limited use - Permitted in the U								
L	Standards, and shall not include any drive through uses, or other similar outdoor vehicular related uses such								
	as fueling stations or vehicle sales or rental display or storage.								

F. PRA Design and Development Standards

1. General Uses Permitted by Building Type or Floor

Table 3.B.17.F, General Uses Permitted by Building Type or Floor, identifies permitted building types by Sub-area Transect, building height, and allowable uses by floor, to ensure development will serve the needs of residents while mitigating adverse impacts to existing neighborhoods. This section shall only apply to uses in the PRAs. See Art. 3.B.16.F.7, for a listing of specific uses permitted and related approval processes. [Ord. 2010-022]

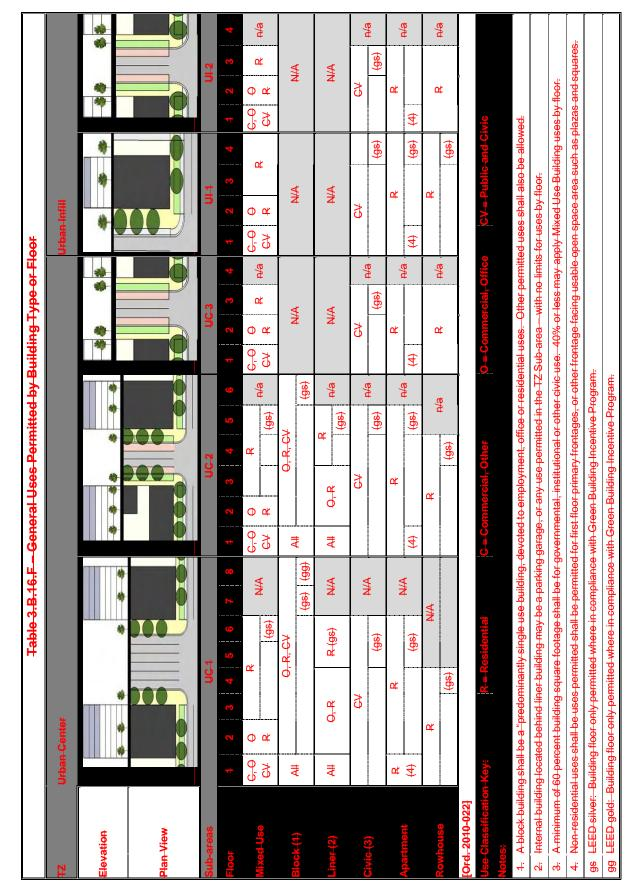
(This space left blank intentionally.)

Notes:

<u>Underlined</u> indicates <u>new</u> text. If being relocated destination is noted in bolded brackets [Relocated to:]. <u>Stricken</u> indicates text to be <u>deleted</u>.

1

EXHIBIT V URBAN REDEVELOPMENT AREA OVERLAY (URAO) SUMMARY OF AMENDMENTS



1. PRA Transect Zones (TZ)

Transect Zones are distinct categories that define and organize density and intensity ranging from the most urban to the least urban. The URAO establishes the Urban Center (UC) and Urban Infill (UI) FLU designations for the PRAs, and further refines these designations using sub-areas as transect zones. Transect zones facilitate the development of urban forms while providing for gradual transitions in building scale and use intensity, rather than rigid distinctions. The default location for the URAO Transect Zones shall be in accordance with the PRA GIS Regulating Plan maintained by PZB. [Ord. 2010-022]

[Relocated from Art. 3.B.16.E.4, PRA Transect Zones (TZ)]

a. Urban Center (UC) Sub-area Transects

Notes:

<u>Underlined</u> indicates <u>new</u> text. If being relocated destination is noted in bolded brackets [Relocated to:]. <u>Stricken</u> indicates text to be <u>deleted</u>.

26 27 28

29

30 31 32

33

34 35

36

37 38

8

EXHIBIT V URBAN REDEVELOPMENT AREA OVERLAY (URAO) SUMMARY OF AMENDMENTS

The UC is designated at prominent intersections and is the most intense PRA district, typically comprised of larger interconnected commercial and buildings containing a wide variety of uses, of at least two stories in height that create a continuous street wall along designated street frontages. A well-balanced mix of residential, commercial, civic, and recreational uses is encouraged, but may also be a requirement of the PRA TCEA. The UC is broken down into three distinct Sub-areas, as follows: [Ord. 2010-022]

Figure 3.B.16.F - PRA Transect Zones and Sub-areas



[Ord. 2010-022]

[Relocated from Table 3.B.16.E, PRA Transect Zones and Sub-areas]

1) UC 1 Sub-area

The most intense Sub-area accommodates the most intense types of uses and largest building scale permitted in the PRAs. [Ord. 2010-022]

This Sub-area allows for the same intensity of uses, but begins a physical transition to the UC 3 Sub-area. [Ord. 2010-022]

UC 3 Sub-area

The least intense UC Sub-area intended to provide for a transition between the more intense UC 1 and 2 Sub-areas, and abutting residential neighborhoods or adjacent UI Sub-areas. [Ord. 2010-022]

[Relocated from Art. 3.B.16.E.4.a, Urban Center (UC) Sub-area Transects]

Urban Infill (UI) Sub-area Transects

The UI accommodates mixed use redevelopment along the corridors, while providing a transition to the adjacent, existing residential neighborhoods. The UI is broken down into two distinct sub-areas, as follows: [Ord. 2010-022]





IOrd. 2010-0221

[Relocated from Table 3.B.16.E, PRA Transect Zones and Sub-areas]

1) UI 1 Sub-area

A moderately intense Sub-area accommodating commercial, mixed use, and residential uses. [Ord. 2010-022]

The least intense UI Sub-area intended to provide for a gradual transition between the UI 1 Sub-area and adjacent residential areas. [Ord. 2010-022]

[Relocated from Art. 3.B.16.E.4.b, Urban Infill Sub-area Transects]

TZ Sub-area Modifications

The DRO shall have the authority to allow modifications to the location and boundaries of the default UC or UI Sub-area Transects illustrated in the PRA GIS Regulating Plan, where in compliance with the standards of Table 3.B.16.F, PRA Sub-Area Transect **Standards**. [Ord. 2010-022]

Notes:

<u>Underlined</u> indicates <u>new</u> text. If being relocated destination is noted in bolded brackets [Relocated to:]. Stricken indicates text to be deleted.

Italicized indicates text to be relocated. Source is noted in bolded brackets [Relocated from:].

3 4 5

6

7

8

9

10

11 12

13

14

15

16

17 18

19 20

21

22

23

[Relocated from Art. 3.B.16.E.4.c, TZ Sub-area Deviations]

Table 3.B.16.F - PRA Sub-area Transect Standards

	Transect Zone						
Parcel Standards	UC 1	UC 2	UI 1	UC 3	UI 2		
Minimum Setback from Abutting Residential	400 ft.	200 ft.	200 ft.	N/A	N/A		
[Ord. 2010-022]					_		

[Relocated from Table 3.B.16.E, PRA Sub-area Transect Standards]

2. Access and Lot Frontage

Access shall be limited to minimize curb cuts to streets to improve traffic flow and reduce pedestrian-vehicular conflicts. Where available, access from rear alleys is required. [Ord. 2010-022]

a. External Access

One access point shall be permitted for each 160 linear feet of street frontage. Access shall be in the form of a street or alley, unless exempted otherwise herein. Parcels with secondary street frontages shall be required to provide rear alley access or a wider street, unless bounded by a street along the rear property line. [Ord. 2010-022]

b. Internal Access

No more than one access point or alley shall be permitted for each 160 linear feet of street frontage to allow for access to parking and loading, drive through facilities, or other similar uses. A maximum of two access points shall be permitted per block face. **[Ord. 2010-022]**

c. **Existing Small Parcel Exception**

Parcels that existing prior to the adoption of the URAO with less than 160 feet of frontage shall be permitted to establish one access point along a perimeter street; however, alley access shall be encouraged as the primary means of vehicular access where feasible. [Ord. 2010-022]

3. Block Standards Design

Blocks shall be created by utilizing streets and alleys to provide continuous pedestrian and vehicular circulation, interconnectivity and accessibility in PRA projects. Cul-de-sacs and other dead-end streets shall not be permitted unless it can be demonstrated that physical constraints prohibit practical alternatives. Any new blocks shall comply with the following: **[Ord. 2010-022]**

a. Applicability

Blocks are required for projects five or more acres in size, or where the subdivision of land is proposed, excluding lot recombination. [Ord. 2010-022]

b. Minimum Dimensions

Table 3.B.16.F. - Block Dimension Requirements (1)

		Block Face (2)		Block Perimeter				
Transect Zone		Average Maximum		Average	Maximum			
UC		300 – 500 ft.	600 ft.	1,500 – 1,800 ft.	2,500 ft.			
UI		000 000 11.	000 10	1,200 – 1,500 ft.	1,800 ft.			
Notes:								
Exceptions may be permitted only where PBC DEPW requirements preclude required vehicular access points necessary to complete the block structure.								
 A block face greater than 400 ft. shall provide for an alley, lobby, or other mid-block pedestrian pass through connecting to another street, alley, parking structure or other internal block use. 								
Deviations shall be prohibited.								
[Ord	[Ord. 2010-022]							

c. Block Frontage

All blocks shall have frontage on a perimeter or internal street. Streets shall be used to interconnect blocks. When using alleys to meet block requirements, they shall only be permitted along the side or rear of a block where streets are not required. [Ord. 2010-022]

d. Subdivision

Any subdivision of land shall comply with all lot dimensions applicable to the UC *or*, UI er SD district, with exception to townhouse or ZLL lots. [Ord. 2010-022]

e. PDD Subdivision Alternative

A PRA Development Order may apply for an exemption from subdivision recordation requirements and subdivide by fee title conveyance of individual lots in accordance with the approval process and requirements of Art. 11.A.6.B, Subdivision of Commercial and Industrial Building Sites. **[Ord. 2010-022]**

Figure 3.B.16.F - Typical Example of PRA Blocks, Streets and Subdivision

Example of Typical Block Structure

Notes:

<u>Underlined</u> indicates <u>new</u> text. If being relocated destination is noted in bolded brackets [Relocated to:]. <u>Stricken</u> indicates text to be <u>deleted</u>.



[Ord. 2010-022]

2

5

6

7 8

9

10

11

12

13

14 15

16

17

18

19 20

21 22

23

24 25

26

27

28

29

30 31

32 33

34

35

36

37

38 39

40 41 42

43 44

Frontage Classifications and Street Standards

This code addresses the design of perimeter and internal streets and establishes related standards to ensure that pedestrian amenities and walkways, buildings and other improvements are properly and safely situated. [Ord. 2010-022]

Frontage Classifications Perimeter Street Frontages

Perimeter streets are defined in accordance with the front age types of the GIS Regulating Plan, as slip street, primary or secondary frontages. [Ord. 2010-022]

Frontage classifications define the details of the pedestrian realm located between the public R-O-W or internal streets and the building facade. Three frontage types are established, as follows: Slip Street, Primary, and Secondary. The default location for the PRA Frontage Types shall be in accordance with Maps LU 9.1 and LU 9.2, Urban Redevelopment Area Regulating Plan. [Ord. 2010-022]

[Relocated from Art. 3.B.16.E.3, Frontage Classifications]

Slip Street Frontage Slip Streets

The slip street establishes a pedestrian oriented parallel street with on-street parking accommodations immediately abutting a commercial corridor. [Ord. 2010-022]

The Slip Street is an optional designation for areas that were determined to have sufficient depth to accommodate landscaping along the existing thoroughfare, a one-way vehicular lane, a parallel parking lane, and a wide pedestrian zone. [Ord. 2010-022]

[Relocated from Art. 3.B.16.E.3.a, Slip Street Frontage]

- **Applicability**
 - (1) The parcel, or group of parcels, has 400 feet of frontage; or
 - (2) The parcel, or group of parcels, is located between two side streets; or
 - (3) The parcel, or group of parcels, is located adjacent to an existing slip street. Applicants may opt to utilize the slip street in areas not designated for slip street, provided the parcel or group of parcels has at least 400 feet of frontage where a Primary Frontage type is identified. [Ord. 2010-022]

[Relocated from Art. 3.B.16.E.3.a.1, 2 and 3 (related to Slip Street Frontage)]

- **Standard**
 - Vehicular traffic shall be one way, in the direction of the closest lanes on <u>(1)-a)</u> the abutting R-O-W; [Ord. 2010-022]
 - The street shall be a minimum of 12 feet wide, or as required by the County Engineer; [Ord. 2010-022]
 - Vehicle stacking and interaction with any access points shall be as required by the County Engineer; and, [Ord. 2010-022]
 - On-street parking shall only be required on one side of the street. [Ord. 2010-022]

(This space left blank intentionally.)

Notes:

<u>Underlined</u> indicates <u>new</u> text. If being relocated destination is noted in bolded brackets [Relocated to:]. Stricken indicates text to be deleted.

Italicized indicates text to be relocated. Source is noted in bolded brackets [Relocated from:].

11

12 13

14

15

16

22

EXHIBIT V URBAN REDEVELOPMENT AREA OVERLAY (URAO) SUMMARY OF AMENDMENTS

Figure 3.B.16.F – Typical Example of Slip Street Frontage



[Relocated from Figure 3.B.16.E, Typical Example of Slip Street Frontage]

2) Primary Street Frontage

Primary Frontages are located along adjacent thoroughfares or new internal streets, and accommodate a wide pedestrian zone, lined by the main building façade and entrance(s). Shall comply with streetscape standards. [Ord. 2010-022] [Relocated from Art. 3.B.16.E.3.b, Primary Street Frontage]

Figure 3.B.16.F - Typical Example of Primary Frontage



[Relocated from Figure 3.B.16.E, Typical Example of Primary Frontage]

3) Secondary Street Frontage

Secondary frontages are located along existing side streets that intersect the main commercial thoroughfare, or new internal side streets. Secondary frontages provide a planting strip for street trees and a pedestrian zone appropriate for less intense uses and building sides. Shall comply with streetscape standards. [Ord. 2010-022] [Relocated from Art. 3.B.16.E.3.c, Secondary Frontage]

(This space intentionally left blank.)

Notes:

<u>Underlined</u> indicates <u>new</u> text. If being relocated destination is noted in bolded brackets [Relocated to:]. <u>Stricken</u> indicates text to be <u>deleted</u>.

4 5

6

7

8

9

10

11

12

13

14 15 16

17

18

19

20 21

22

23

24

25

26

27 28

29

30 31

32 33

34 35 36

37

38

39 40

41

42 43


44

45

46

47

48 49 Figure 3.B.16.F – Typical Example of Secondary Street Frontage



[Relocated from Figure 3.B.16.E, Typical Example of Secondary Street Frontage]

b. Internal Streets

The design for the street and on-street parking shall comply with Figure 3.F.2.A, TDD Commercial Street, or the TMD design exception summarized in Art. 3.F.4.D.2.a.1), Design Exception as illustrated in Figure 3.F.4.D, Typical Example of TMD Commercial Street with Angled Parking. Internal streetscapes shall be designed as either Primary or Secondary Frontages. Internal streets may include access ways designed to comply with minimum street standards. [Ord. 2010-022]

c. Alleys

Alleys shall provide primary access to parking lots, service areas, residential garages or driveways. A continuous network of alleys may shall serve as the primary means of vehicular ingress/egress to individual parcels. Alleys shall provide rear access to all buildings except for Block and Liner Buildings. Alleys shall conform to the requirements of Art. 3.F.2.A.a.1, Alleys. [Ord. 2010-022]

5. Interconnectivity Standards

Interconnectivity to adjacent residential parcels is encouraged, but not required. Interconnectivity shall be required between similar uses. In addition, the following shall apply. Deviations shall be prohibited unless stated otherwise herein. [Ord. 2010-022]

a. Street Connections

Parcels required to or proposing to establish a block structure, shall provide interconnectivity where any new internal intersections abut adjacent parcels. [Ord. 2010-022]

b. Parallel Alley

All parcels with frontage on a commercial corridor shall provide an alley running parallel to the corridor. The alley shall be generally located along the rear property line, or at a point that allows interconnectivity to shallower abutting lots. Where new blocks are not required or proposed, alleys may be incorporated as drive aisles within parking lots. In the event the adjacent parcel is undeveloped, a stub out shall be provided to accommodate future connections. [Ord. 2010-022]

c. Gates

The use of gates or other similar barriers is prohibited. Exceptions are permitted for the following: dumpsters, loading areas, and private garages or parking lots. **[Ord. 2010-022]**

d. Cross Access Agreement

When interconnectivity is required, an irrevocable cross access easement shall be provided prior to final DRO plan approval. [Ord. 2010-022]

e. Small Parcel Exemptions

<u>Legal lots of record of less than one acre in size prior to the adoption of the URAO, may be exempt from interconnectivity standards, by complying with any of the following standards:</u>

- 1) Interconnectivity has been provided to adjacent parcels establishing or allowing for a future parallel alley; or,
- Applicant can demonstrate that interconnectivity requirements, other than those allowing for the establishment of a parallel alley, would adversely impact the development potential of the project.

Notes:

<u>Underlined</u> indicates <u>new</u> text. If being relocated destination is noted in bolded brackets [Relocated to:]. <u>Stricken</u> indicates text to be <u>deleted</u>.

6. Building Standards

2

3

4

5 6

7

8

9 10

11

12

13

14

15

16 17

18

19

20

21 22

23

24

25

26

27

28 29

30

31

32

33 34

35

36 37

38

39

40

41 42

43 44 45

46

47

48

49 50

51

52 53

54

55

56

57

58 59

60

61 62

63 64

65

66 67

68

The provisions of this section shall be applied in conjunction with any other applicable ULDC standards or limitations for buildings or structures, unless stated otherwise herein. **[Ord. 2010-022]**

a. Building Placement

The provisions of this section shall be applied in conjunction with any other applicable ULDC standards or limitations for buildings or structures, unless stated otherwise herein. [Ord. 2010-022]

1) General

- a) All buildings shall be a minimum of two stories, except civic buildings, or other buildings approved as a Special Development district. [Ord. 2010-022]
- ab) To maximize the street frontage of buildings and minimize the visibility of parking areas from the street, a building should be articulated so that the longest side fronts the street. When located at an intersection, the façade with the greatest length shall be considered the front. This standard does not preclude two or more facades from being designated as front facades. [Ord. 2010-022]
- <u>be</u>) Taller buildings should not cast a shadow line on existing neighborhoods. To avoid this, building height should be compatible with adjacent development, which may require reducing building heights or stepping back upper stories in certain instances. [Ord. 2010-022]

2) Corners

Where a parcel is located at the intersection of two streets, at least one building shall be placed at the corner meeting the build-to-lines for both streets. **[Ord. 2010-022]**

3) Building Hierarchy

Building placement shall follow an established order, with initial buildings required to meet minimum placement and frontage requirements along the most intense perimeter streets. Additional buildings may be located on interior main streets, but shall be ordered so as to create a consistent streetscape. Frontage requirements must be addressed for the most intense perimeter streets first. [Ord. 2010-022]

4) Civic Buildings

If civic buildings are proposed they shall be located in visually prominent centralized locations, easily recognizable and accessible to the public. **[Ord. 2010-022]**

5) Parking Structures

Parking structures may be allowed within a block provided they are located in the interior of a block and are completely screened by buildings with habitable uses on all stories for Slip Street and Primary Frontages. Parking structures located on a secondary frontage Secondary Frontage shall be completely screened by habitable uses on at least the first story. Parking structures are allowed to face an alley without meeting the requirement for habitable screening on the alley façade. [Ord. 2010-022]

b. Building Property Development Regulations

The primary façade of all buildings shall front a street and shall be designed in compliance with the following: [Ord. 2010-022]

1) Perimeter Street Building Frontage

Building frontage is the percentage of the total width of a lot which is required to be occupied by the primary façade of a building. **[Ord. 2010-022]**

2) Perimeter Frontage Exceptions

Buildings located on secondary frontages, except for Row Houses, are not required to meet minimum building frontage requirements. Frontage requirements may be reduced for lots with no rear or side access to required parking as necessary to accommodate a drive aisle for ingress/egress. [Ord. 2010-022]

3) Internal Building Frontage

Internal buildings shall only be permitted when located facing an internal street frontage, unless exempted herein. [Ord. 2010-022]

4) Setback Measurement

Setbacks shall be in accordance with Table 3.B.16.F, PRA Liner Building Configuration PDRs, and the following: [Ord. 2010-022]

a) Perimeter Streets

Setbacks shall be measured from the edge of ultimate R-O-W, or from the property line, whichever is applicable. **[Ord. 2010-022]**

b) Internal Streets

Setbacks shall be measured from the proposed building frontage façade to the outside edge of curb. [Ord. 2010-022]

c) Row Houses Townhouse

Building placement setbacks shall be used to establish the location of fee simple townhouse lots. Additional building setbacks may be permitted. This Townhouse PDRs may also be applied to multi-family buildings that are constructed to row Townhouse house standards. [Ord. 2010-022]

Notes:

<u>Underlined</u> indicates <u>new</u> text. If being relocated destination is noted in bolded brackets [Relocated to:]. <u>Stricken</u> indicates text to be <u>deleted</u>.

Italicized indicates text to be relocated. Source is noted in bolded brackets [Relocated from:].

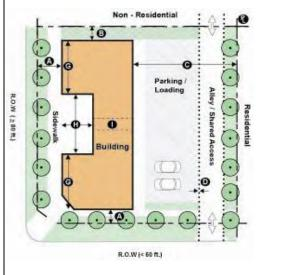
d) Side Setback Reduction

If permitted, a zero side setback reduction shall comply with the following: **[Ord. 2010-022]**

- (1) Windows, doors or other openings shall not be permitted. No portion of a building, including roof eaves, gutters and soffits may encroach onto adjacent parcels; [Ord. 2010-022]
- (2) Openings, attachments, or any item requiring maintenance other than cleaning and painting, when visible, shall not be permitted; and, [Ord. 2010-022]
- (3) A maintenance easement a minimum of two feet in width shall be provided to ensure access to exposed portions of the building. [Ord. 2010-022]

Table 3.B.16.F - PRA Mixed Use, Block, Civic and Apartment Building PDRs

Bui	Iding Placement	Min.	Max. (1)	
	Slip Street Frontage	45 ft.	50 ft.	l
A.	Primary Frontage	20 ft.	25 ft.	ı
	Secondary Frontage	10 ft.	20 ft.	
В.	Non-Residential	6 ft. (2)	N/A	
C.	Residential (PRA) (4)	6 ft. (2)	N/A	
ز	Residential (non PRA) (5)	30 ft.	N/A	
Ď.	Between rear parking and alley	5 ft. (3)	N/A	
Bui	lding Frontage % (6 4)	Min.	Max.	П
Ġ.	Slip Street and Primary	65%	100%	
Indi	ividual Building Length	Min.	Max.	П
G.		N/A	300 ft.	
Col	urtyard % of Footprint (Optional)	Min.	Max.	ı
H.		N/A	25%	
Cou	urtyard Dimensions (Optional)	Min.	Max.	П
Ė		30 ft.	N/A	
Ped	lestrian Pass Thru (<u>6</u> 4)(<u>7</u> 6)	Min.	Max.	
	Separation	100 ft.	300 ft.	ı
۱.	Width	10 ft.	N/A	H



[Ord. 2010-022]

Notes:

- Required maximum build to line may be increased, where necessary, to accommodate utility easements, landscape buffer, slip street, safe sight lines, corner clips, or other similar need as may be required by the County Engineer.
- 2. May be reduced to 0 ft. where in compliance with provisions for side setback reduction.
- 3. Shall be exempt for parcels eligible to use parking drive isles to comply with alley requirements.
- Shall apply for any PRA single-family or multi-family building 35 feet in height or less within 30 feet of property line.
- Shall be based upon length of applicable property line. Where multiple buildings are proposed, the applicable length shall be the
 result of the overall length divided by the number buildings.
- Means adjacent residential parcels that are not located within a development using PRA regulations. <u>Setbacks for Single-family</u> <u>Residential units shall be 7.5 feet for side setbacks and 25 feet for rear setbacks.</u>
- Shall be based upon length of applicable property line. Where multiple buildings are proposed, the applicable length shall be the result of the overall length divided by the number buildings.
- 76. Maximum pedestrian pass thru requirement does not apply for buildings with a length of 300 ft. or less.

14 15 16

13

22

23

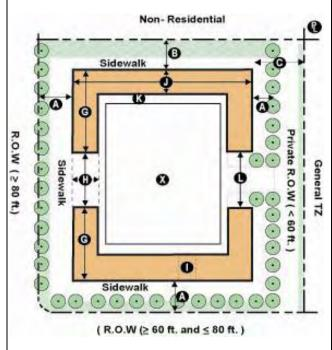
(This space intentionally left blank)

Notes:

<u>Underlined</u> indicates <u>new</u> text. If being relocated destination is noted in bolded brackets [Relocated to:]. <u>Stricken</u> indicates text to be <u>deleted</u>.

Table 3.B.16.F - PRA Liner Building Configuration PDRs

	<u> </u>		· · · · · · = · · ·
Build	ing Placement	Min.	Max. (1)
	Slip Street Frontage	45 ft.	50 ft.
A.	Primary Frontage	20 ft.	25 ft.
	Secondary Frontage	10 ft.	20 ft.
В.	Non-Residential	6 ft. (2)	N/A
C.	Residential (PRA)	6 ft.	N/A
٥.	Residential (Non-PRA) (4 7)	30 ft.	N/A
D.	Between rear parking and alley	5 ft. (3)	N/A
Build	ing Frontage % (5 4)	Min.	Max.
G.	Slip Street and Primary	65%	100%
Indivi	dual Building Length	Min.	Max.
G.		200 ft.	400 ft.
Court	yard % of Footprint	Min.	Max.
H.		N/A	10%
Court	yard Dimensions (Optional)	Min.	Max.
H.		15 ft.	30 ft.
Pedes	strian Pass Thru (<u>5</u> 4)(<u>6</u> 5)	Min.	Max.
I.	Separation ⁴	100 ft.	300 ft.
1.	Width	10 ft.	20 ft.
Liner	and Interior Standards	Min.	Max.
J. (<u>7</u>	Depth	30 ft.	100 ft.
6)	Length	75 %	100 %
K.	Separation	N/A	N/A
L.	Parking Access	N/A	10%
Χ.	Internal Use	N/A	N/A
[O-4	2040 022		



[Ord. 2010-022

Notes

1

- Required maximum build to line may be increased, where necessary, to accommodate utility easements, landscape buffer, slip street, safe sight lines, corner clips, or other similar need as may be required by the County Engineer. May be reduced to 0 ft. where in compliance with provisions for side setback reduction.
- Shall be exempt for parcels eligible to use parking drive isles to comply with alley requirements
- Percentage shall be based upon length of applicable property line. Where multiple buildings are proposed, the applicable length shall be result of the overall length divided by the number buildings.
- Maximum pedestrian pass thru requirement does not apply for buildings with a length of 300 ft. or less.
- Liner dimensions shall apply to all façades used to conceal a large footprint tenant that front a perimeter-street, slip-street, primary-street, and usable open space. Additional standards may apply to parking garage structures

15

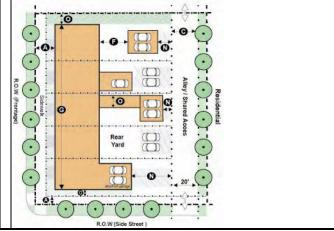
16

(This space left blank intentionally.)

Notes:

<u>Underlined</u> indicates <u>new</u> text. If being relocated destination is noted in bolded brackets [Relocated to:]. Stricken indicates text to be deleted.

	Table 3.D.To.T - TINA	TOWITTO	<u> 400</u> 11011
Buil	ding Lot Placement	Min.	Max. (2 1)
	Required Slip Street Frontage	45 ft.	50 ft.
A. <u>(1)</u>	Primary Street Frontage	15 ft.	25 ft.
ш	Secondary Street Frontage	10 ft.	15 ft.
В.	Non-Residential	6 ft.	N/A
C.	Residential (PRA)	6 ft.	N/A
	Residential (non PRA) (4)	<u>10</u> 30 ft.	N/A
F.	No minimum or maximum	N/A	N/A
Buil	ding Frontage % (3 2)	Min.	Max.
G.		70%	<u>N/A</u> 96%
Indi	vidual Building Length	Min.	Max.
G.		32 ft.	250 ft.
Win	g Standard (<u>5</u> 3)	Min.	Max.
М.	Wing Width	N/A	50%
Buil	ding Setbacks (4 3)	Min.	Max.
N.	Rear Setback to Alley	5 ft.	N/A
o.	Front/End Setbacks	5 ft.	10 ft.
	1. 2010-0221	•	•



Notes

2 3

4

5

6

7

8

9

10

11

12

13 14

15

16

17 18

19

20 21

22 23 24

25

- Dimension for building placement (A) regardless of whether or not streets
- Required maximum build to line may be increased, where necessary, to accommodate utility easements, landscape buffer, slip street, safe sight lines, corner clips, or other similar need as may be required by the County Engineer.
- Percentage shall be based upon length of applicable property line. Where multiple buildings are proposed, the applicable length shall be result of the overall length divided by the number buildings.
- Means adjacent residential parcels that are not located within a development using PRA IRO regulations.

 Townhouse, including wings, garages or accessory dwellings shall comply with minimum common wall requirements unless set back from the side PL a minimum of five feet; and, shall comply with Art. 3.D.2.C, Prohibited Openings and Attachments except for any first floor that is set back a minimum of ten feet from the PL

c. Building Height and Floors

1) Building Floors

a) Minimum Floors Required

All buildings shall be a minimum of two stories, except for legal lots of record in the UI district that are less than one acre in size and existing prior to the adoption of the URAO.

b) Maximum Floors

The maximum number of floors permitted in any building shall be determined by the parcels Zoning District and Transect Zone, as indicated in the following table:

Table 3.B.16.F - Maximum Building Floors

Zoning/ Floor # (1)							
<u>Transect Zone</u>	<u>2</u>	<u>3</u>	<u>4</u>	<u>5</u>	<u>6</u>	<u>7</u>	<u>8</u>
<u>UC 1</u>	<u>P</u>	<u>P</u>	<u>P</u>	<u>P</u>	<u>P</u>	<u>(2)</u>	<u>(3)</u>
<u>UC 2</u>	<u>P</u>	<u>P</u>	P	P	<u>(2)</u>		
<u>UC 3</u>	<u>P</u>	<u>P</u>	<u>P</u>				
<u>UI 1</u>	<u>P</u>	P.	P	<u>(2)</u>			
<u>UI 2</u>	<u>P</u>	<u>P </u>	<u>P</u>				
Notes:					-		
Permitted.							
Not permitt	<u>ed.</u>						
1. LEED Silve Incentive P	e <u>r or equivale</u> Program.	<u>nt</u> : Building	floor only pe	ermitted whe	re in complia	ance with Gre	een Building
 LEED Gold Incentive P 	<u>l or equivale:</u> Program.	nt: Building	floor only pe	rmitted whe	re in complia	nce with Gre	een Building
[Ord. 2011-]	•				•	•	•

24) Exterior Height

- a) All building frontages abutting Slip Street, Primary or Secondary Frontages a nary, secondary or side street shall be exempt from Art. 3.D.1.E.2, Multifamily, Nonresidential Districts and PDDs. [Ord. 2010-022]
- Maximum building height shall be in accordance with Table 3.B.16.F, Maximum Building Floors, Table 3.B.16.F, Maximum Building Height, the maximum floor al Uses Permitted by Building Type or Floor, and the following: [Ord. 2010-022]

(This space left blank intentionally.)

Notes:

<u>Underlined</u> indicates <u>new</u> text. If being relocated destination is noted in bolded brackets [Relocated to:]. Stricken indicates text to be deleted.

16 17

18 19

29

30

31

63

64

Table 3.B.16.F - Maximum Building Height

Floor #	2	3	4	5	6	7	8
Maximum Height	35 ft.	45 ft.	60 ft.	75 ft.	90 ft.	105 ft.	120 ft.
[Ord. 2010-022]							

32) Green Building Incentive Program

The Green Building Incentive Program is intended to stimulate private sector investment to construct sustainable buildings by allowing for "bonus height" for projects meeting industry criteria and standards for certification. Where applicable, bonus height shall only be permitted subject to the following: [Ord. 2010-022]

a) Applicability

Allowable increases in building height are indicated in Table 3.B.17.F, General Uses Permitted by Building Type or Floor. [Ord. 2010-022]

Standard for Certification

The standard for certification shall be the U.S. Green Building Council Leadership in Energy and Environmental Design (LEED) Green Building Rating System (LEED Silver or Gold/Platinum levels), or appropriate Florida Green Building Coalition designation standards, or other similar standard approved by the County. [Ord. 2010-022]

c) Application Procedures

All applications for bonus height shall be submitted concurrently with an application for Public Hearing or DRO approval, as applicable. The application form and requirements shall be submitted on forms specified by the PBC Official responsible for reviewing the application. [Ord. 2010-022]

d) Review Process

(1) Public Hearing Certification

If applicable, projects requiring BCC approval and including a request for bonus height shall provide a LEED scorecard accompanied by a detailed analysis of each credit and why the standard can or cannot be achieved.

[Ord. 2010-022]

(2) DRO Approval

Documentation indicating the project has been registered with the Green Building Certification Institute (GBCI) as a LEED project or other standard for certification as noted above. If applicable, bonus height requested at time of BCC approval may be reduced if the GBCI registration is inconsistent with the original LEED scorecard and proposed level of certification. [Ord. 2010-022]

(3) Monitoring

During plan review and construction, the applicant's LEED certified inspector or architect will provide documentation and submit quarterly reports to Planning/Monitoring demonstrating compliance with the LEED standards and scorecard and the approved site plan. If during construction, the developer is unable to include required green building components, or if the inspector/architect finds that the developer failed to include these components, the County shall pursue enforcement, actions which may include revocation of building permits, remand back to DRO to remove the bonus height awarded, or release of surety to the County. [Ord. 2010-022]

(4) Amendments

If during construction of the building, the developer is unable to include all of the approved green building components previously identified in the GBCI registration, the developer may be permitted to replace components not provided with other green building components where documented as approved by the GBCI for the project. Any amendment to an exterior component shall require DRO approval. [Ord. 2010-022]

(5) Completion

UGCI certification shall be obtained within two years of the date of issuance of Certificate of Occupancy. [Ord. 2010-022]

Surety

Prior to DRO approval of the site plan, the County (Planning Division) and the developer shall enter into a development agreement requiring that the green building components identified in the GBCI registration be constructed or installed in the building and that any third-party inspection fees will be paid for by the developer. Furthermore, the developer shall post a surety with the County. The amount of the surety shall be based on the number of dwelling units contained within the "bonus height" stories. Non-residential uses shall be based upon the equivalent of one dwelling unit for each 1,000 square feet of nonresidential use area (measured by gross square footage). The number of

Notes:

<u>Underlined</u> indicates <u>new</u> text. If being relocated destination is noted in bolded brackets [Relocated to:]. Stricken indicates text to be deleted.

dwelling units shall be multiplied by the BCC's established price for TDRs at the date of the application. **[Ord. 2010-022]**

(1) Default

If the applicant fails to comply with the requirements above after CO, the County may, at its discretion collect the surety and apply the funds to a TDR contract to purchase an equivalent number of units to those proposed for the original bonus height consideration. **[Ord. 2010-022]**

(2) Release of Surety

If in compliance with the review process requirements above, upon receipt of the GBCI certification by the County, the property owner shall submit a in writing to the Planning Director a request that the posted surety shall be returned. [Ord. 2010-022]

d. Special Civic Building Standards

A single story civic building shall be designed and constructed to have the appearance of a two to six story building for each facade fronting a street or usable open space area. The façade shall be designed to appear as a minimum of two stories, with additional floors based on the maximum height per floor indicated in Table 3.B.16.F, PRA Maximum Building Height. [Ord. 2010-022]

d e. Additional Architectural Design Standards

Architecture shall be in accordance with Art. 5.C, Design Standards, unless specified otherwise herein. [Ord. 2010-022]

1) Primary Entrances

A primary entrance shall occur at a minimum of every 75 feet for primary facades. The primary entrance for all 1st floor tenants must directly face a street, courtyard, plaza, square or other form of usable open space fronting a street. Access for tenants located on upper floors shall provide similar entrances, but may be permitted to deviate from this requirement on sites less than one acre in size. Street access may be in the form of common lobbies, elevators, stairwells, or other form of consolidated access. [Ord. 2010-022]

2) Secondary Entrances

Each tenant may be permitted to have additional entrances located at side or rear facades facing a parking lot or other area, subject to the following limitations: [Ord. 2010-022]

- a) Shall not exceed the number of primary entrances; and, [Ord. 2010-022]
- b) Limitations shall not apply to service access or emergency exits. [Ord. 2010-022]

3) Fenestration

Non-residential and multi-family building facades facing perimeter and primary streets or usable open space shall provide transparent windows covering a minimum of 35 percent of the wall area of each story as measured between finished floors, to allow transmission of visible daylight. **[Ord. 2010-022]**

4) Storefronts

The storefront is a first floor façade improvement required for all <u>non-residential</u> retail uses that face a street or usable open space area: [Ord. 2010-022]

- a) Storefronts shall extend across 70 percent of the <u>non-residential</u> commercial space; [Ord. 2010-022]
- Storefronts shall have transparent glazing of at least 70 percent of the <u>linear</u> width of the applicable façade area, comprised of storefront windows and doors; [Ord. 2010-022]
- c) Storefront windows shall have a base one and one-half feet to three feet high, with transparent glazed areas extending from the base to at least eight feet in height as measured from sidewalk grade. [Ord. 2010-022]
- d) A minimum of 50 percent of all required storefronts shall have an awning, gallery, or arcade shading the sidewalk. **[Ord. 2010-022]**

5) Architectural Appurtenances

Table 3.B.16.F, PRA Appurtenances by Building Type identifies where appurtenances shall be required, and what additional appurtenances are permitted. Where indicated by a checkmark, each building type shall be required to provide a minimum of one appurtenance. **[Ord. 2010-022]**

(This space left blank intentionally.)

Notes:

<u>Underlined</u> indicates <u>new</u> text. If being relocated destination is noted in bolded brackets [Relocated to:]. <u>Stricken</u> indicates text to be <u>deleted</u>.

Italicized indicates text to be relocated. Source is noted in bolded brackets [Relocated from:].

Table 3.B.16.F - PRA Appurtenances by Building Type

	rable dibition 11077 Appartenances by Banania 1990								
		Appurtenances (1)							
Building Type	Arcade (2)	Gallery (2)	Awning (2)	Balcony (2)	Bay (3)	Forecourt (3)	Patio (3)	Porch (3) (4)	Stoop (3) (4)
Mixed Use	√P	√P	√P	₽	₽	₽			
Block	√ P	√ P	√ P	Р	Р	P			
Liner	√ P	√ P	√ P	Р	Р	₽			
Civic		<u>Р</u>	<u></u> Р	₽	₽	₽	₽	₽	₽
Apartment	√P	√P	√P	₽	₽	₽	₽		
Townhouse Rowhouse				Р	Р		√ P	√ P	√ P

[Ord. 2010-022]

Notes:

1

2 3

4

5

6

7

8

9

10

11

12

13

14 15

16

17

18

19

20 21

22

23

24

25

26

27 28

29

30

31

32 33 34

35

36

37

38

39 40

41

42

43

44 45

46

47

48

49 50

- $rac{1}{2}$ minimum of one of the appurtenances checked shall be required for each building type.
- The appurtenance may also be permitted.
- The clear height of appurtenances that project or hang from a building shall be at a minimum eight feet above the sidewalk elevation, unless specified otherwise.
- Appurtenance may project into pedestrian circulation zone, subject to a minimum five foot setback from utility easements. Shall not encroach into the pedestrian circulation zone, and may only encroach into the shy zone for upper stories.
- (4) Shall not encroach into the pedestrian circulation zone.

Additional minimum standards shall apply to the following types of appurtenances [Ord. 2010-022]

a) Arcades and Galleries

Arcades shall comply with Figure 3.B.14.G, WCRAO Arcades and Galleries. [Ord. 2010-022]

b) Balcony

A balcony above a storefront shall be a minimum of three feet in depth. [Ord. 2010-022

Forecourt

- (1) May be elevated up to 18 inches above ground level. [Ord. 2010-022]
- (2) 20 percent (maximum) of the front facade may be recessed beyond the buildto zone at a depth no greater than the length, unless the forecourt serves as an entry to a courtyard. [Ord. 2010-022]
- (3) Prohibited at all street corners. [Ord. 2010-022]

cd) Porch or Stoop

- (1) Required to be open, un-air-conditioned. [Ord. 2010-022]
- (2) Minimum three feet deep by four feet wide. [Ord. 2010-022]
- (3) Minimum elevation 18 inches above the adjacent sidewalk elevation. [Ord. 2010-022]

6) Outdoor Uses

Additional standards are established for non-residential outdoor uses, excluding passive recreation areas or other similar uses, to ensure compatibility with the streetscape, usable open space areas, and any abutting residential uses or parcels with a residential FLU designation. [Ord. 2010-022]

a) Residential Setbacks

Outdoor uses shall be setback a minimum of 200 feet from any abutting non-PRA residential use or parcel with a residential future land use designation, unless approved by the BCC as or in conjunction with a Conditional Use approval. This shall include vehicular access and parking for vehicular related gasoline sales, car washes, or drive through facilities [Ord. 2010-022]

Outdoor uses shall be screened from all streets by the use of a streetwall comprised of either or a combination of the following: [Ord. 2010-022]

- (1) Buildings or similar structures; or, [Ord. 2010-022]
- (2) A five foot wide landscape strip that includes a four foot high concrete wall, a 30 inch high hedge, and multi-trunk or flowering trees planted 30 feet on center. Breaks to allow for pedestrian or vehicular access shall be permitted. [Ord. 2010-022]

Drive-through Uses and Gasoline Service Facilities

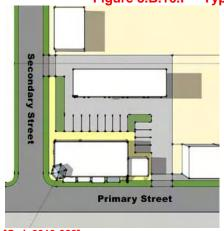
- (1) Shall only be permitted in the Specialized Development District or where approved by the BCC as a Conditional Use approval. [Ord. 2010-022]
- (2) All drive-through lanes and gasoline service areas, inclusive of pump islands, canopies, and queuing areas shall be located behind buildings that comply with minimum frontage standards, and shall be consistent with Figure 3.B.16.F, Typical Gasoline Service Facilities and Figure 3.B.16.F, Typical Drive-through Configurations. Exceptions shall be permitted for drive through facilities that are located inside a building or side façade where vehicular traffic exits onto a side street, subject to approval by the County

Notes:

<u>Underlined</u> indicates <u>new</u> text. If being relocated destination is noted in bolded brackets [Relocated to:]. Stricken indicates text to be deleted.

Italicized indicates text to be relocated. Source is noted in bolded brackets [Relocated from:].

Figure 3.B.16.F - Typical Gasoline Service Facilities





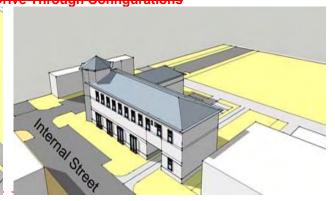
[Ord. 2010-022]

[Relocated to Art. 3.B.16.E, PRA Use Matrix]

5 6

Figure 3.B.16.F – Typical Drive Through Configurations

The state of t



[Ord. 2010-022]

[Relocated to Art. 3.B.16.E, PRA Use Matrix]

11

12

13

14

15 16

17

18

19 20

21

22

23 24

25

26

27 28

29

30

31 32

33

34 35

36

37

7. PRA Use Standards

If permitted, only those uses that have been indicated on a DRO approved final FSP or FSBP are eligible to apply for building permits or a business tax receipt (BTR), with exception to uses permitted for non-conforming prior approvals. Deviations from the use limitations of this section shall be prohibited unless permitted under the provisions for a Specialized Development District. Table 3.B.16.F, PRA Permitted Use Schedule, identifies the uses permitted in the PRA by TZ sub area, SD district, and for non-conforming prior approvals, and the required approval processes. [Ord. 2010-022]

[Relocated to new Art. 3.B.16.E, PRA Use Matrix]

7 8. Streetscape Standards

Streetscape standards are established to improve both the physical and visual appearance of the streetscape while creating a pedestrian friendly environment for the areas located between building facades and abutting streets. **[Ord. 2010-022]**

a. General Standards

The following standards shall apply to all streetscapes. [Ord. 2010-022]

- 1) Required street trees shall be located in the planting amenity zone; [Ord. 2010-022]
- 2) Required pedestrian sidewalks shall not be encumbered; [Ord. 2010-022]
- All paving materials for the pedestrian sidewalks shall be compliant with ADA accessibility standards, and shall be constructed of concrete acceptable to the Engineering Department; [Ord. 2010-022]
- 4) Consistent paving patterns and materials for streetscapes are required for all individual projects, and are encouraged for parcels abutting a PRA Development Order; [Ord. 2010-022]
- 5) Where a sidewalk or a path crosses curb cuts at ingress/egress points and internal drives, the pedestrian crossing shall be paved with a material that provides a different texture or a color contrast with the vehicular surface, but preferably consistent with the paving material of the path; [Ord. 2010-022]
- 6) Where a street tree planting area is required, improvements shall be in accordance with the requirements of the planting/amenity zone; **[Ord. 2010-022]**

Notes:

<u>Underlined</u> indicates <u>new</u> text. If being relocated destination is noted in bolded brackets [Relocated to:]. <u>Stricken</u> indicates text to be <u>deleted</u>.

- 7) Consistency in street tree species shall be encouraged within a block, if applicable, and shall be reflective of the character of the surrounding area; **[Ord. 2010-022]**
- 8) Where applicable, sidewalks located within a perimeter R-O-W may be incorporated into the streetscape requirements of this section, subject to a sidewalk easement agreement with the DEPW; [Ord. 2010-022]
- All paving materials in planting/amenity and pedestrian circulation zones shall be constructed entirely of pervious/porous materials, allowing some storm-water to percolate into the underlying soil and promote healthy street tree growth; and, [Ord. 2010-022]
- 10) If an existing or proposed utility easement is located adjacent to subject roadways, streetscape requirements shall be applied from the inner edge of the utility easement, and shall be landscaped with appropriate groundcover, with exception to the following: [Ord. 2010-022]
 - a) Utility easements may be improved hardscaped or landscaped to be consistent with required streetscape areas; [Ord. 2010-022]
 - b) Utility easements may encroach into required streetscape areas up to a maximum of five feet, subject to Engineering approval and consent from easement holder; and, [Ord. 2010-022]
 - c) Street trees may be located in utility easements subject to use of tree root barrier approved by County Landscape and easement holder. [Ord. 2010-022]

b. Streetscape Components

The area between a front facade and the vehicular lanes of required, primary, secondary and side streets shall include two distinct zones: planting/amenity zone and pedestrian circulation zone. **[Ord. 2010-022]**

1) Planting/Amenity Zone

The planting/amenity zone shall be a minimum of five feet in width, and serves as the transition between the vehicular and pedestrian areas. Bus stop locations, lighting, benches, trash receptacles, art, street trees, groundcovers and pavers may be placed in these areas. [Ord. 2010-022]

- a) Street trees shall be installed in accordance with 3.F.2.A.4.d, Street Trees. Exceptions to tree spacing may be permitted where necessary to accommodate bisecting utility easements, or other similar improvements; [Ord. 2010-022]
- b) Street lights shall be required for all perimeter and internal streets in accordance with Art. 3.F.2.A.1.f.2, Lighting; [Ord. 2010-022]
- c) Trees shall be planted in tree wells/grates with an approved groundcover or other acceptable treatment over the top to protect the roots, when planted along a street frontage. [Ord. 2010-022]
- One bench shall be provided for every 50 linear feet of street frontage. Signage or advertising is prohibited on benches. [Ord. 2010-022]
- e) A minimum of one trash receptacle shall be provided at each bench location. [Ord. 2010-022]
- Moveable chairs and sidewalk cafes are strongly encouraged in the planting/amenity zone, but may not encroach into the pedestrian circulation zone. [Ord. 2010-022]

2) Pedestrian Circulation Zone

The pedestrian circulation zone is a continuous unobstructed space reserved for pedestrian movement typically located adjacent to the planting/amenity zone. Minimum width shall be eight feet for slip street and primary frontages, and five feet for secondary frontages. [Ord. 2010-022]

- a) The surface shall be constructed entirely of plain poured concrete. [Ord. 2010-022]
- The pedestrian circulation zone shall function as a continuous unobstructed space along the street frontage, with the exception of an arcaded sidewalk and gallery. [Ord. 2010-022]

3) Slip Street Planting/Amenity Zone

The following standards shall apply for all slip street frontages: [Ord. 2010-022]

- a) A ten foot wide landscape planting area shall be required between a perimeter R-O-W and the slip street;
- Additional width may be permitted to accommodate utility easements or Engineering requirements, but shall not be increased otherwise;
- c) Street trees shall be planted in the landscape area in accordance with Art. 3.F.2.A.4.d, Street Trees, but shall be generally consistent with the tree species and spacing provided in the enhanced sidewalk area; and,
- d) Ground treatment shall comply with the standards for the planting/amenity zone.

89. Civic and Usable Open Space Standards

A minimum of five percent of the gross acreage of all PRA projects shall be dedicated or provided as usable open space. Plaza's or squares that provide a concentrated focal point for pedestrians shall be the preferred method for providing usable open space, but credit may be given for required pedestrian streetscapes or other similar usable open space amenities

Notes:

66

67 68

> <u>Underlined</u> indicates <u>new</u> text. If being relocated destination is noted in bolded brackets [Relocated to:]. <u>Stricken</u> indicates text to be <u>deleted</u>.

Italicized indicates text to be relocated. Source is noted in bolded brackets [Relocated from:].

19

20

21 22

23

5

32 33

34

35

36

37

44

45

EXHIBIT V URBAN REDEVELOPMENT AREA OVERLAY (URAO) SUMMARY OF AMENDMENTS

such as playgrounds and greens. All required usable open space areas shall meet the minimum dimensions provided under Table 3.B.17.F, PRA Dimensions for Usable Open Space, unless exempted otherwise herein. [Ord. 2010-022]

Table 3.B.17.F - PRA Dimensions for Usable Open Space

	Size Min.	Length Min.	Width Min.
Central Plaza or Square	10,000 s.f.	120 ft.	80 ft.
Other Plazas or Square	5,000 s.f.	60 ft.	40 ft.
Greens	0.25 acre	100	100
Playground	n/a	n/a	n/a
[Ord. 2010-022]			

a. General

- Required usable open space areas shall be provided prior to the issuance of CO for 1) 50 percent any residential units within the subject site, if applicable. [Ord. 2010-022]
- At least 95 percent of the residences within the subject site must be within a 1/4 mile walk of usable open space. [Ord. 2010-022]
- Usable open space areas shall feature visible, open, and unimpeded pedestrian access from adjacent streets and sidewalks, allowing passersby to see directly into the open space. [Ord. 2010-022]

b. Plazas and Squares

A plaza or square shall be defined by building facades or streets. It is primarily comprised of hardscape/pavers, with trees and containerized plants serving as the primary vegetative material. [Ord. 2010-022]

Playground

Playgrounds shall be interspersed within residential areas, and may be placed within a block, adjacent to street frontage. Playgrounds may also be included in greens. There is no minimum or maximum size. [Ord. 2010-022]

cd. Greens

Greens are commonly developed with grassy lawn areas unstructured recreation, intended for less intensive foot traffic. It shall be defined by building facades or streets on two or more sides. The minimum size shall be 0.25-acre and the maximum shall be 6 acres. It may also be partially depressed below the street grade for the purposes of accommodating temporary storm-water retention. [Ord. 2010-022]

- Minimum 80 percent unpaved surface area (turf, groundcover, soil or mulch). [Ord. 2010-0221
- The remaining balance may be any paved surface up to a maximum 20 percent of the green. [Ord. 2010-022]

de. Streetscape Credit

Projects that have net land areas of less than two and one-half acres in size may count all streetscape areas towards the usable open space requirement. All others may count up to fifty percent of streetscape areas towards usable open space requirements. [Ord. 2010-022]

Street Frontage

If applicable, required usable open space areas shall front on a secondary or side street frontage and be located in a prominent or central area internal to the development. Frontage on a required or primary frontage shall not be permitted unless there are no secondary or side streets abutting or internal to the development. [Ord. 2010-022]

A minimum of 15 percent of each plaza, square or other usable open space area shall be shaded by landscape material or shade structures at time of construction. Where applied to streetscape galleries, awnings or other building amenities may be counted towards shade requirement. [Ord. 2010-022]

Pervious Areas and Landscaping

A minimum of 30 percent of all usable open space areas, excluding streetscape where applicable, shall be pervious, and covered with appropriate ground cover in accordance with Art. 7, Landscaping. [Ord. 2010-022]

gi. Pedestrian Amenities

- 1) Required usable open space areas shall have a minimum of one linear foot of seating for each 200 square feet of overall area. Movable chairs are encouraged, and shall count as two-and one-half linear feet of seating area. [Ord. 2010-022]
- One trash receptacle for each 5,000 square feet of each physically separated Civic Open Space. [Ord. 2010-022]
- Art is encouraged to be placed within usable open space areas. [Ord. 2010-022]
- One drinkable water fountain for each 5,000 square feet of each landscaped Civic Open Space. [Ord. 2010-022]

9 10 **Parking and Loading Standards**

Parking and loading for each tenant shall be located behind buildings or a street wall. Parking shall only be permitted in front of buildings in the form of on-street parking. Parking

Notes:

<u>Underlined</u> indicates <u>new</u> text. If being relocated destination is noted in bolded brackets [Relocated to:]. Stricken indicates text to be deleted.

Italicized indicates text to be relocated. Source is noted in bolded brackets [Relocated from:].

28

29

30 31

32

33 34

35

36 37

38

39

40

41

42 43

44 45

46

47 48

49

50

51 52

53

EXHIBIT V URBAN REDEVELOPMENT AREA OVERLAY (URAO) SUMMARY OF AMENDMENTS

and loading shall comply with Art. 6, PARKING, unless otherwise stated below: [Ord. 2010-

[Relocated from Art. 3.B.16.E.6, Parking and Loading]

Location and Access

Parking may be provided in surface lots, attached/detached garages or outbuildings, or a parking structure. Parking and service areas shall be located along or at the rear of building(s) with exception to on-street parking, including required frontage streets. [Ord. 2010-022]

1) On-street Parking

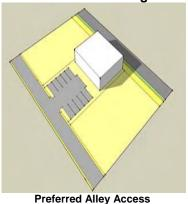
Parking in front of buildings shall only be permitted where on-street parking is allowed. [Ord. 2010-022]

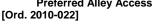
Parking Lots

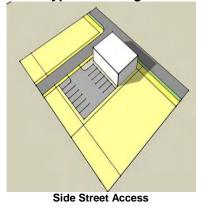
It is the intent that parking lots shall be located behind buildings to screen from view from all street frontages and usable open space areas, unless specified otherwise herein. Exceptions shall be permitted for parking lots adjacent to a building where a Street Wall is used, or lots on secondary streets. The perimeter of parking lots shall be framed by a street-wall using: [Ord. 2010-022]

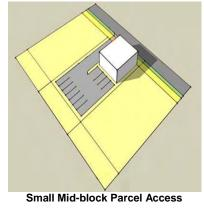
- a) Buildings; or,
- A five foot wide landscape strip that includes a minimum 30 inch high hedge or concrete street-wall, with canopy, multi-trunk or flowering trees planted 30 feet on center. Breaks to allow for pedestrian and vehicular access shall be permitted.
- Separation between parking and parallel alleys shall not be required for any project that does not have streets or blocks, and alleys may be incorporated into parking lots as standard drive isles.

Figure 3.B.16.F - Typical Parking Location and Access









3) Requirement for Parking Garages

Parking for any use in excess of five spaces per 1,000 square feet of non-residential floor area shall be located in a parking structure/garage. [Ord. 2010-022]

[Relocated from Art. 3.B.16.F.10.a.3)b), Threshold]

a) Liner Building Requirements

Parking garages shall not front a street unless constructed as a Liner Building, and shall comply with the following: [Ord. 2010-022]

- (1) Parking structures located on Slip Street and Primary frontages shall be completely screened by buildings with habitable uses on all stories. [Ord. 2010-022]
- (2) Parking tures located on a Secondary frontage shall be completely screened by buildings with habitable uses on at least the first story. [Ord. 2010-022]
- (3) Parking structures facing alleys do not have a habitable use screening requirement on the alley façade. [Ord. 2010-022]

b) Threshold

Parking for any use in excess of five spaces per 1,000 square feet of nonresidential floor area shall be located in a parking structure/garage.

4) Townhouse Row House

Parking for Row Houses Townhouses shall only be permitted to the rear and shall meet the requirements for town house parking. Garage setbacks shall be in accordance with PDRs for Row Houses. [Ord. 2010-022]

Service and Loading Areas

All service and loading areas shall be located along the rear or side of buildings, and shall not be visible from usable open space areas, streets or abutting residential neighborhoods. The service areas shall be located within the footprint of the building or immediately adjacent to the building. Required loading space areas may be

Notes:

<u>Underlined</u> indicates <u>new</u> text. If being relocated destination is noted in bolded brackets [Relocated to:]. Stricken indicates text to be deleted.

Italicized indicates text to be relocated. Source is noted in bolded brackets [Relocated from:].

waived, reduced in number or dimension, in accordance with Art. 6.B, Loading Standards, or by PRA waivers. [Ord. 2010-022]

- Waste and recycling containers shall be integrated within in the building or entirely screened from view. [Ord. 2010-022]
- 2) Loading docks, service areas and trash disposal facilities shall not face usable open space areas, a street frontage or an abutting residential neighborhood unless screened from view or integrated within a building. [Ord. 2010-022]
- Trash collection and other services shall be accessed through the alley <u>or other vehicular use areas behind buildings</u>. [Ord. 2010-022]

b. Parking Ratios

The required number of parking spaces shall correspond to broad uses and not to a specific use, and shall be responsive to the long term transition of tenants within a non-residential or mixed use development. The applicant may choose from the following parking requirements: [Ord. 2010-022]

1) Non-residential

- a) Minimum: one space per 333 square feet of GFA (3/1000) excluding assembly, and 1 space per 5 seats for assembly uses; **[Ord. 2010-022]**
- b) Where uses are not intended to allow for transition to other uses, the general parking standards outlined in Art. 6, PARKING, may be applied, provided that use limitations are identified on the DRO approved site plan; [Ord. 2010-022]
- c) Reduction in required parking through use of a shared parking study, as defined in Art. 6, Parking; or, [Ord. 2010-022]
- d) If eligible, credit may be given for any perimeter on-street parking spaces located along secondary streets, subject to approval by the County Engineer (use of this option may be limited to where the developer pays for required improvements), or for any new slip street or internal street parking developed. [Ord. 2010-022]

2) Residential

Multi-family residential parking ratios may be reduced in accordance with Table 3.B.14.I, WCRAO Mixed Use Parking Deviations. **[Ord. 2010-022]**

c. Bicycle Parking

One parking area shall be provided for every five units in multi-family housing and for every 20 vehicle parking spaces serving non-residential uses. Bicycle parking spaces shall be indicated on the site plan in visible, well-illuminated areas. For each bicycle parking space required, a stationary object shall be provided to which a user can secure the bicycle. The stationary object may either be a freestanding bicycle rack or a DRO approved alternative. [Ord. 2010-022]

10 11. Landscape Standards

Landscaping in the PRA shall be in an urban form that compliments the intended intensity and density of the PRA corridors, with an emphasis on the use of materials and design that enhances pedestrian areas, allows for improved visual surveillance from building windows, but also minimizes impacts to adjacent residential developments. Drainage retention areas, preserves and other similar low intensity open space areas shall be located to provide a transition between commercial uses and existing adjacent residential neighborhoods, or parcels with a residential FLU designation, when possible. Landscaping shall be in accordance with Art. 7, LANDSCAPING, unless stated otherwise herein: [Ord. 2010-022]

[Relocated from Art. 3.B.16.E.8, Landscape and Open Space Transitional Elements]

a. Perimeter Buffers

1) Streetscape Exemptions

Required landscape perimeter buffers pursuant to Art. 7, Landscaping shall not be required where an PRA streetscape is required. **[Ord. 2010-022]**

2) Compatibility Buffers

The PRAs shall be exempt from compatibility buffer requirements. [Ord. 2010-022]

3) Alternative Incompatibility Buffer

The following incompatibility buffer option may be utilized subject to the following: **[Ord. 2010-022]**

- a) Shall be a minimum of ten feet in width, and, easement encroachment shall be prohibited, with exception to drainage easements; [Ord. 2010-022]
- b) A An eight six foot tall solid concrete block or panel wall shall be installed along the affected property line, with a setback a minimum of two feet to allow for maintenance of the exterior side of the wall. Setback may be increased as needed to accommodate required footers; [Ord. 2010-022]
- c) The required wall shall be constructed of materials and with a design consistent with the principal building, and shall have the same architectural finish treatment and color on both sides of the wall. [Ord. 2010-022]
- d) Exterior landscape areas shall have groundcover that is low maintenance and does not impede necessary access for maintenance; [Ord. 2010-022]
- e) Canopy trees shall be planted along the internal side of the wall to be spaced a minimum of 20 feet on center; [Ord. 2010-022]

Notes:

<u>Underlined</u> indicates <u>new</u> text. If being relocated destination is noted in bolded brackets [Relocated to:]. <u>Stricken</u> indicates text to be <u>deleted</u>.

EXHIBIT V URBAN REDEVELOPMENT AREA OVERLAY (URAO) SUMMARY OF AMENDMENTS

- f) A hedge shall be installed in accordance with the standards for medium shrubs, as specified in Table 7.F.7, Shrub Planting Requirements; and, [Ord. 2010-022]
- g) A drainage easement may be permitted within the buffer on the interior side of the wall to be used as a storm-water management system, subject to approval by Land Development. [Ord. 2010-022]

b. Foundation Planting

The PRAs shall be exempt from foundation planting requirements, unless stated otherwise herein. [Ord. 2010-022]

c. Alternative Parking Lot Design Options

This section provides landscape or alternatives, or reductions for interconnectivity that allow for the use of innovative design or green building materials necessary for smaller sites or desired for larger projects. The following may be used individually or in combination: [Ord. 2010-022]

1) Option 1

Projects that are one-half acres or less in size, with 20 or fewer parking spaces may relocate all interior landscape parking materials into one open space preserve; [Ord. 2010-022]

2) Option 2

Projects that are two acre or less in size may reduce required terminal island landscape width to a minimum of five feet in width of landscape area; [Ord. 2010-022]

3) Option 3

Landscape area and shrub requirements for terminal, interior and divider median islands may be replaced with bio-swales and appropriate landscaping, provided that required canopy trees can be accommodated. Alterations to required curbing may be permitted subject to demonstration that vegetated areas are protected from vehicles and that there will be no adverse impacts to pedestrians; [Ord. 2010-022]

Option 4

Up to a maximum of 25 percent of required terminal, interior and divider median landscape areas shall not be required provided those parking areas provide shade by installing covered parking that utilizes materials with appropriate solar reflectance index (SRI) depending on the pitch of the roof of the structure. [Ord. 2010-022]

5) Option 5

Required terminal, interior and divider median landscape areas and required shrubs shall not be required, subject to the following: **[Ord. 2010-022]**

- a) The number of required terminal, interior and divider median trees are doubled;
 [Ord. 2010-022]
- b) Trees are protected by curbing, wheel stops or other similar methods of protection; [Ord. 2010-022]
- c) Green building standards for tree wells and related root growth areas are utilized; [Ord. 2010-022]
- d) All abutting parking spaces utilize pervious pavement that has an SRI of at least 29 to improve solar reflectance; and, [Ord. 2010-022]
- e) Land Development approval. [Ord. 2010-022]

6) Option 6

No interior island required if parking spaces are abutting landscape buffers, street walls or tree planting areas. [Ord. 2010-022]

d. Rear or Side Entrances

Buildings with secondary entrances located on the side or rear facades shall either apply the streetscape standards for a side street building frontage; or shall provide foundation planting along a minimum of 50 percent of the applicable façade, with a minimum depth of five feet, to be planted in accordance with Art. 7, LANDSCAPING, with a sidewalk a minimum of five feet in width as needed to separate pedestrians from abutting vehicle use areas along the building façade. **[Ord. 2010-022]**

11 12. Signage Standards

Signage shall be in accordance with Art. 8, SIGNAGE, unless stated otherwise herein. **[Ord. 2010-022]**

a. Freestanding Signage Prohibitions

Freestanding signs, including outparcel identification signs, shall be prohibited, with exception to Development Orders that include buildings located on internal streets that do not have any frontage on a perimeter street, subject to the limits of Table 8.G.2.A, Freestanding Sign Standards, or the following, whichever is more restrictive: **[Ord. 2010-022]**

- Signs shall not exceed 150 square feet of sign face area, and shall be limited to 15 feet in height; and, [Ord. 2010-022]
- 2) A maximum of one freestanding sign per right of way frontage shall be permitted. [Ord. 2010-022]

Notes:

<u>Underlined</u> indicates <u>new</u> text. If being relocated destination is noted in bolded brackets [Relocated to:]. <u>Stricken</u> indicates text to be <u>deleted</u>.

Italicized indicates text to be relocated. Source is noted in bolded brackets [Relocated from:].

G. Type I and II URAO PRA Waivers

1 2

3

4

5

6 7

8

9 10 The An applicant may apply for waivers for development standards in accordance with Article 2.B.2.G, Type II Waivers or Art. 2.D.5, Type I Waivers. Applications for Type I or Type II Waivers shall be expressly limited to those Articles or Requirements listed in Article 3.B.16.D.3, Waivers and Table 3.B.16.G, PRA URAO Type I and Type II Waivers. Type II Waiver requests shall be submitted concurrently with any other DRO application request for Public Hearing certification, where applicable. , and shall reviewed by the Zoning Director for denial, approval or approval with conditions, prior to either DRO certification or approval. The following table summaries the development standards that could be requested through a waiver process: [Ord. 2010-022]

Table 3.B.16.G - PRA Waivers

	1able 3.B.16.G -	PRA Waivers
Requirements	Maximum Waiver	Minimum Criteria of Review
	Street Star	dards
Article 3.B.16.F.4, Street Standards	Allow additional lanes, or minor	- Where required to accommodate traffic, or where required by the
,	increases in lane width.	DEPW or Palm Tran.
	more deces in lane main	 Minimum deviation required and remains generally consistent with
		TDD street standards.
		 Consistent with livable street standards that prioritize pedestrian
		· · · · · · · · · · · · · · · · · · ·
	Diagle Ctan	safety.
T	Block Stan	
Table 3.B.16.F, Block Dimension	Allow smaller block sizes.	 Location of existing streets precludes meeting desired average
Requirements		block face or perimeter; or,
		 Demonstration that smaller blocks are necessary for traffic
		circulation, and do not adversely impact pedestrian circulation or
		requirement that parking be located behind the street wall.
Interconnectivity Standards		
Article 3.B.16.F.5, Interconnectivity	No interconnectivity requirement.	- Document prohibition by Federal, State, local or other laws that
Standards		serve to establish limited access standards necessary to protect
		facilities such as water treatment plants, jails, or other similar
		facilities.
Article 3.B.16.F.5.c, Gates	Allow use of gates within the	- Special circumstances between adjacent uses.
Article 3.B. 10.1 .3.6, Gates	development.	 Special ordernatances between adjacent does. Specific user requirements within the PRA project requires the use
	чечеюртнень.	
		of gates, provided such does not impact the continuity of required
		blocks, streets or alleys.
Building Standards		
Art. 3.B.16.F.6.a.3), Building Hierarchy	Allow deviations from perimeter	 Internal streets shall be required to establish building frontage.
	placement.	 Necessary to allow for expansion of existing buildings or uses.
		 Will not result in inability of perimeter frontages to be developed in
		accordance with PRA requirements.
Article 3.B.16.F.6.e.1), Primary	Allow 100% increase in distance.	- Façade is less than 150 feet in length.
Entrances		,
Usable Open Space Standards		
Art. 3.B.16.F.9, Civic and Usable Open	Allow for reduction	- Lot less than 2.5 acres in size having insufficient frontage to
Space Standards	7 mon for roduction.	accommodate usable open space in pedestrian streetscape areas.
Parking Standards		decentificate asable open space in peacethan streetscape areas.
Article 3.B.16.F.10.a.5, Service and	Maire or reduce required leading	- Limitations due to access, lot size; location of residential uses;
Loading Areas, and, Article 6.B.1,		proximity to streets or alleys; or vehicular circulation.
Loading.	length, maneuvering area, and	 Document that any loading alternatives will not adversely impact
	location.	pedestrian or vehicular circulation, including alleyways, drive isles,
		handicapped accessibility, or other similar functional
		considerations.
		 Document that any loading alternatives will not conflict with DEPW
		or FDOT requirements.
	Landscape S	tandards
Article 7.F.9, Incompatibility Buffer	Allow use of Compatibility Buffer	Where abutting any PRA residential building type, provided that
and the second second second	in lieu of Incompatibility Buffer.	such buildings provide screening from any commercial or civic
	in not of moornpationity Danor.	USCS.
		 Upon demonstration of site design that uses preserves, passive
		open space areas, drainage retention areas a minimum of 50 feet
		CHORD SURGE AREAS CHAINAGE REPORTION AREAS A MINIMUM OF 5U TEST
		in width or other agreeming a minimum of C fact in height to
		in width, or other screening a minimum of 6 feet in height to create
		in width, or other screening a minimum of 6 feet in height to create buffers between non-residential uses and residential
[Ord. 2010-022]		in width, or other screening a minimum of 6 feet in height to create

Notes:

15 16

> <u>Underlined</u> indicates <u>new</u> text. If being relocated destination is noted in bolded brackets [Relocated to:]. <u>Stricken</u> indicates text to be <u>deleted</u>.

(This space left blank intentionally.)

1

Table 3.B.16.G - Type I and II URAO Waivers (1)

Art./Table Reference and Title	Type I Waivers Limitations/Criteria	Type II Waiver Limitations/Criteria
Art. 3.B.16.A, Purpose and Intent	No Marian	NI - MI- Mar
n/a	No Waiver	No Waiver
Art. 3.B.16.B, Applicability	No Waiver	No Waiver
Art. 3.B.16.C, Future Land Use and D		<u>140 Walvor</u>
n/a	No Waiver	No Waiver
Art. 3.B.16.D, Application Requirement		
<u>n/a</u>	<u>No Waiver</u>	No Waiver
Art. 3.B.16.E, PRA Use Matrix		
Art. 3.B.16.E.4.a, Residential Setbacks	10% reduction provided the use is screened.	Waiver Permitted.
Art. 3.B.16.E.4.c, Drive Through	Exceptions to Street Wall requirements may be	Waiver Permitted. Requires submittal of alternative
Uses and Gasoline Service Facilities	permitted for vehicular and pedestrian access	design that meets the intent of these provisions.
	points.	
Art. 3.B.16.F, PRA Design and Develo	pment Standards	
PRA Transect Zones Art. 3.B.16.F.1.a, Urban Center (UC)	T	Limited Waiver permitted only for reference to
Sub-area Transects	<u>No Waiver</u>	Limited Waiver permitted only for reference to minimum number of stories required in this TZ.
Table 3.B.16.F, PRA Sub-area		Limited Waiver permitted:
Transect Standards		Additional 25% deviation for minimum TZ
		minimum setback abutting residential: Minimum
	<u>No Waiver</u>	UC 1 = 300 ft.; UC-2 and UI 1 = 150 ft.
		 Subject to height of buildings, site layout, proposed uses, incompatibility buffer or other
		design alternative.
Block Design Standards		
Table. 3.B.16,F, Block Dimension	Allow 5% deviation due to unusual lot configuration.	Waiver Permitted
Requirements. Frontage Classifications and Street	t Standards	
Art. 3.B.16.F.4.a.1), Slip Street		
<u>Frontage</u>	<u>No Waiver</u>	Waiver Permitted
Art. 3.B.16.F.4.b, Internal Streets	Allow additional lanes or minor increases in lane	
	width:	
	 Where required by DEPW or Palm Tran; Minimum modification necessary and remains 	Waiver Permitted
	consistent with TDD street standards; and,	<u>waver remitted</u>
	Consistent with standards for Livable Streets	
	which emphasis pedestrian safety.	
Art. 3.B.16.F.4.c, Alleys	No Waiver.	Waiver Permitted.
Interconnectivity Standards		Waiver Permitted.
	No interconnectivity required for the following: Document prohibition by Federal, State, local or	Waiver Permitted.
Interconnectivity Standards Art. 3.B.16.F.5, Interconnectivity	No interconnectivity required for the following: Document prohibition by Federal, State, local or other laws that serve to establish limited access	Waiver Permitted. No Waiver
Interconnectivity Standards Art. 3.B.16.F.5, Interconnectivity	No interconnectivity required for the following: Document prohibition by Federal, State, local or other laws that serve to establish limited access standards necessary to protect facilities such as	
Interconnectivity Standards Art. 3.B.16.F.5, Interconnectivity Standards	No interconnectivity required for the following: Document prohibition by Federal, State, local or other laws that serve to establish limited access standards necessary to protect facilities such as water treatment plants, jails or other similar uses.	
Interconnectivity Standards Art. 3.B.16.F.5, Interconnectivity	No interconnectivity required for the following: Document prohibition by Federal, State, local or other laws that serve to establish limited access standards necessary to protect facilities such as water treatment plants, jails or other similar uses. Special circumstances between adjacent uses.	
Interconnectivity Standards Art. 3.B.16.F.5, Interconnectivity Standards	No interconnectivity required for the following: Document prohibition by Federal, State, local or other laws that serve to establish limited access standards necessary to protect facilities such as water treatment plants, jails or other similar uses. Special circumstances between adjacent uses. Specific user requirements within the PRA	No Waiver
Interconnectivity Standards Art. 3.B.16.F.5, Interconnectivity Standards	No interconnectivity required for the following: Document prohibition by Federal, State, local or other laws that serve to establish limited access standards necessary to protect facilities such as water treatment plants, jails or other similar uses. Special circumstances between adjacent uses. Specific user requirements within the PRA project requires the use of gates, provided such does not impact the continuity of required blocks,	
Interconnectivity Standards Art. 3.B.16.F.5, Interconnectivity Standards	No interconnectivity required for the following: Document prohibition by Federal, State, local or other laws that serve to establish limited access standards necessary to protect facilities such as water treatment plants, jails or other similar uses. Special circumstances between adjacent uses. Specific user requirements within the PRA project requires the use of gates, provided such does not impact the continuity of required blocks, streets or alleys.	No Waiver
Interconnectivity Standards Art. 3.B.16.F.5, Interconnectivity Standards Article 3.B.16.F.5.c, Gates	No interconnectivity required for the following: Document prohibition by Federal, State, local or other laws that serve to establish limited access standards necessary to protect facilities such as water treatment plants, jails or other similar uses. Special circumstances between adjacent uses. Specific user requirements within the PRA project requires the use of gates, provided such does not impact the continuity of required blocks,	No Waiver
Interconnectivity Standards Art. 3.B.16.F.5, Interconnectivity Standards Article 3.B.16.F.5.c, Gates Building Standards	No interconnectivity required for the following: Document prohibition by Federal, State, local or other laws that serve to establish limited access standards necessary to protect facilities such as water treatment plants, jails or other similar uses. Special circumstances between adjacent uses. Specific user requirements within the PRA project requires the use of gates, provided such does not impact the continuity of required blocks, streets or alleys. [Relocated from Table 3.B.16.G, PRA Waivers]	No Waiver
Interconnectivity Standards Art. 3.B.16.F.5, Interconnectivity Standards Article 3.B.16.F.5.c, Gates Building Standards Art. 3.B.16.F.6.a, Building Placement Art. 3.B.16.F.6.b, Building	No interconnectivity required for the following: Document prohibition by Federal, State, local or other laws that serve to establish limited access standards necessary to protect facilities such as water treatment plants, jails or other similar uses. Special circumstances between adjacent uses. Specific user requirements within the PRA project requires the use of gates, provided such does not impact the continuity of required blocks, streets or alleys. [Relocated from Table 3.B.16.G, PRA Waivers]	No Waiver No Waiver Waiver Permitted
Interconnectivity Standards Art. 3.B.16.F.5, Interconnectivity Standards Article 3.B.16.F.5.c, Gates Building Standards Art. 3.B.16.F.6.a, Building Placement Art. 3.B.16.F.6.b, Building Development Regulations	No interconnectivity required for the following: Document prohibition by Federal, State, local or other laws that serve to establish limited access standards necessary to protect facilities such as water treatment plants, jails or other similar uses. Special circumstances between adjacent uses. Specific user requirements within the PRA project requires the use of gates, provided such does not impact the continuity of required blocks, streets or alleys. [Relocated from Table 3.B.16.G, PRA Waivers]	<u>No Waiver</u>
Interconnectivity Standards Art. 3.B.16.F.5, Interconnectivity Standards Article 3.B.16.F.5.c, Gates Building Standards Art. 3.B.16.F.6.a, Building Placement Art. 3.B.16.F.6.b, Building Development Regulations Table 3.B.16.F, PRA Block Building	No interconnectivity required for the following: Document prohibition by Federal, State, local or other laws that serve to establish limited access standards necessary to protect facilities such as water treatment plants, jails or other similar uses. Special circumstances between adjacent uses. Specific user requirements within the PRA project requires the use of gates, provided such does not impact the continuity of required blocks, streets or alleys. [Relocated from Table 3.B.16.G, PRA Waivers]	No Waiver No Waiver Waiver Permitted
Interconnectivity Standards Art. 3.B.16.F.5, Interconnectivity Standards Article 3.B.16.F.5.c, Gates Building Standards Art. 3.B.16.F.6.a, Building Placement Art. 3.B.16.F.6.b, Building Development Regulations Table 3.B.16.F, PRA Block Building PDRs Table 3.B.16.F, PRA Liner Building	No interconnectivity required for the following: Document prohibition by Federal, State, local or other laws that serve to establish limited access standards necessary to protect facilities such as water treatment plants, jails or other similar uses. Special circumstances between adjacent uses. Specific user requirements within the PRA project requires the use of gates, provided such does not impact the continuity of required blocks, streets or alleys. [Relocated from Table 3.B.16.G, PRA Waivers] No Waiver	No Waiver No Waiver Waiver Permitted Waiver Permitted
Interconnectivity Standards Art. 3.B.16.F.5, Interconnectivity Standards Article 3.B.16.F.5.c, Gates Building Standards Art. 3.B.16.F.6.a, Building Placement Art. 3.B.16.F.6.b, Building Development Regulations Table 3.B.16.F, PRA Block Building PDRs Table 3.B.16.F, PRA Liner Building PDRs Table 3.B.16.F, PRA Townhouse Lot	No interconnectivity required for the following:	No Waiver No Waiver Waiver Permitted Waiver Permitted Waiver Permitted Waiver Permitted Waiver Permitted
Interconnectivity Standards Art. 3.B.16.F.5, Interconnectivity Standards Article 3.B.16.F.5.c, Gates Article 3.B.16.F.6.a, Building Placement Art. 3.B.16.F.6.b, Building Development Regulations Table 3.B.16.F, PRA Block Building PDRs Table 3.B.16.F, PRA Liner Building PDRs Table 3.B.16.F, PRA Townhouse Lot and Building PDRs	No interconnectivity required for the following:	No Waiver No Waiver Waiver Permitted Waiver Permitted Waiver Permitted Waiver Permitted Waiver Permitted
Interconnectivity Standards Art. 3.B.16.F.5, Interconnectivity Standards Article 3.B.16.F.5.c, Gates Building Standards Art. 3.B.16.F.6.a, Building Placement Art. 3.B.16.F.6.b, Building Development Regulations Table 3.B.16.F, PRA Block Building PDRs Table 3.B.16.F, PRA Liner Building PDRs Table 3.B.16.F, PRA Townhouse Lot and Building PDRs Art. 3.B.16.F.6.c.1), Building Floors	No interconnectivity required for the following:	No Waiver No Waiver Waiver Permitted Waiver Permitted Waiver Permitted Waiver Permitted Waiver Permitted Limited Waiver permitted from minimum number of floors required.
Interconnectivity Standards Art. 3.B.16.F.5, Interconnectivity Standards Article 3.B.16.F.5.c, Gates Building Standards Art. 3.B.16.F.6.a, Building Placement Art. 3.B.16.F.6.b, Building Development Regulations Table 3.B.16.F, PRA Block Building PDRs Table 3.B.16.F, PRA Liner Building PDRs Table 3.B.16.F, PRA Townhouse Lot and Building PDRs	No interconnectivity required for the following:	No Waiver No Waiver Waiver Permitted Waiver Permitted Waiver Permitted Waiver Permitted Waiver Permitted Limited Waiver permitted
Interconnectivity Standards Art. 3.B.16.F.5, Interconnectivity Standards Article 3.B.16.F.5.c, Gates Building Standards Art. 3.B.16.F.6.a, Building Placement Art. 3.B.16.F.6.b, Building Development Regulations Table 3.B.16.F, PRA Block Building PDRs Table 3.B.16.F, PRA Liner Building PDRs Table 3.B.16.F, PRA Townhouse Lot and Building PDRs Art. 3.B.16.F.6.c.1), Building Floors Table 3.B.16.F, Maximum Building Floors Table 3.B.16.F, Maximum Building Floors	No interconnectivity required for the following:	No Waiver No Waiver Waiver Permitted Waiver Permitted Waiver Permitted Waiver Permitted Waiver Permitted Limited Waiver permitted from minimum number of floors required. Limited Waiver permitted from minimum number of
Interconnectivity Standards Art. 3.B.16.F.5, Interconnectivity Standards Article 3.B.16.F.5.c, Gates Building Standards Art. 3.B.16.F.6.a, Building Placement Art. 3.B.16.F.6.b, Building Development Regulations Table 3.B.16.F, PRA Block Building PDRs Table 3.B.16.F, PRA Liner Building PDRs Table 3.B.16.F, PRA Townhouse Lot and Building PDRs Art. 3.B.16.F.6.c.1), Building Floors Table 3.B.16.F, Maximum Building Floors Table 3.B.16.F, Maximum Building Height Art. 3.B.16.F,6.c.3), Green Building	No interconnectivity required for the following:	No Waiver No Waiver
Interconnectivity Standards Art. 3.B.16.F.5, Interconnectivity Standards Article 3.B.16.F.5.c, Gates Building Standards Art. 3.B.16.F.6.a, Building Placement Art. 3.B.16.F.6.b, Building Development Regulations Table 3.B.16.F, PRA Block Building PDRs Table 3.B.16.F, PRA Liner Building PDRs Table 3.B.16.F, PRA Townhouse Lot and Building PDRs Art. 3.B.16.F.6.c.1), Building Floors Table 3.B.16.F, Maximum Building Floors Table 3.B.16.F, Maximum Building Height	No interconnectivity required for the following:	No Waiver No Waiver
Interconnectivity Standards Art. 3.B.16.F.5, Interconnectivity Standards Article 3.B.16.F.5.c, Gates Building Standards Art. 3.B.16.F.6.a, Building Placement Art. 3.B.16.F.6.b, Building Development Regulations Table 3.B.16.F, PRA Block Building PDRs Table 3.B.16.F, PRA Liner Building PDRs Table 3.B.16.F, PRA Townhouse Lot and Building PDRs Art. 3.B.16.F.6.c.1), Building Floors Table 3.B.16.F, Maximum Building Floors Table 3.B.16.F, Maximum Building Height Art. 3.B.16.F,6.c.3), Green Building Incentive Program Art. 3.B.16.F.6.d.1), Primary Entrance	No interconnectivity required for the following:	No Waiver No Waiver
Interconnectivity Standards Art. 3.B.16.F.5, Interconnectivity Standards Article 3.B.16.F.5.c, Gates Building Standards Art. 3.B.16.F.6.a, Building Placement Art. 3.B.16.F.6.b, Building Development Regulations Table 3.B.16.F, PRA Block Building PDRs Table 3.B.16.F, PRA Liner Building PDRs Table 3.B.16.F, PRA Townhouse Lot and Building PDRs Art. 3.B.16.F.6.c.1), Building Floors Table 3.B.16.F, Maximum Building Floors Table 3.B.16.F, Maximum Building Height Art. 3.B.16.F,6.c.3), Green Building Incentive Program Art. 3.B.16.F.6.d.1), Primary Entrance Art. 3.B.16.F.6.d.3), Fenestration	No interconnectivity required for the following:	No Waiver No Waiver
Interconnectivity Standards Art. 3.B.16.F.5, Interconnectivity Standards Article 3.B.16.F.5.c, Gates Building Standards Art. 3.B.16.F.6.a, Building Placement Art. 3.B.16.F.6.b, Building Development Regulations Table 3.B.16.F, PRA Block Building PDRs Table 3.B.16.F, PRA Liner Building PDRs Table 3.B.16.F, PRA Townhouse Lot and Building PDRs Art. 3.B.16.F, C.1), Building Floors Table 3.B.16.F, Maximum Building Floors Table 3.B.16.F, Maximum Building Height Art. 3.B.16.F,6.c.3), Green Building Incentive Program Art. 3.B.16.F.6.d.1), Primary Entrance Art. 3.B.16.F.6.d.3), Fenestration Art. 3.B.16.F.6.d.4), Storefronts Table 3.B.16.F.6.d.4), Storefronts Table 3.B.16.F.6.d.4), Storefronts Table 3.B.16.F.6.d.4), Storefronts	No interconnectivity required for the following:	No Waiver No Waiver
Interconnectivity Standards Art. 3.B.16.F.5, Interconnectivity Standards Article 3.B.16.F.5.c, Gates Article 3.B.16.F.6.a, Building Placement Art. 3.B.16.F.6.b, Building Development Regulations Table 3.B.16.F, PRA Block Building PDRs Table 3.B.16.F, PRA Liner Building PDRs Table 3.B.16.F, PRA Townhouse Lot and Building PDRs Art. 3.B.16.F.6.c.1), Building Floors Table 3.B.16.F, Maximum Building Floors Table 3.B.16.F, Maximum Building Height Art. 3.B.16.F,6.c.3), Green Building Incentive Program Art. 3.B.16.F.6.d.1), Primary Entrance Art. 3.B.16.F.6.d.3), Fenestration Art. 3.B.16.F.6.d.4), Storefronts	No interconnectivity required for the following:	No Waiver Waiver Permitted Waiver Permitted Waiver Permitted Waiver Permitted Waiver Permitted Waiver Permitted Limited Waiver permitted from minimum number of floors required. Limited Waiver permitted from minimum number of floors required. Waiver Permitted No Waiver Waiver Permitted Waiver Permitted Limited Waiver permitted to allow > 35% and < 75%
Interconnectivity Standards Art. 3.B.16.F.5, Interconnectivity Standards Article 3.B.16.F.5.c, Gates Building Standards Art. 3.B.16.F.6.a, Building Placement Art. 3.B.16.F.6.b, Building Development Regulations Table 3.B.16.F, PRA Block Building PDRs Table 3.B.16.F, PRA Liner Building PDRs Table 3.B.16.F, PRA Townhouse Lot and Building PDRs Art. 3.B.16.F, 6.c.1), Building Floors Table 3.B.16.F, Maximum Building Floors Table 3.B.16.F, Maximum Building Height Art. 3.B.16.F, 6.c.3), Green Building Incentive Program Art. 3.B.16.F.6.d.1), Primary Entrance Art. 3.B.16.F.6.d.3), Fenestration Art. 3.B.16.F.6.d.4), Storefronts Table 3.B.16.F.6.d.4), Storefronts Table 3.B.16.F.6.d.4), Storefronts Table 3.B.16.F.6.d.4), Storefronts	No interconnectivity required for the following:	No Waiver No Waiver

Notes:

<u>Underlined</u> indicates <u>new</u> text. If being relocated destination is noted in bolded brackets [Relocated to:]. <u>Stricken</u> indicates text to be <u>deleted</u>.

Italicized indicates text to be relocated. Source is noted in bolded brackets [Relocated from:].

Table 3.B.16.G - Type I and II URAO Waivers (1)

Art./Table Reference and Title	Type I Waivers Limitations/Criteria	Type II Waiver Limitations/Criteria
Art. 3.B.16.F.7.b.1), Planting Amenity	No Waiver	Waiver Permitted
<u>Zone</u>	<u>INO VVAIVEI</u>	<u>vvaivei Feitililled</u>
Art. 3.B.16.F.7.b.2), Pedestrian	No Waiver	Waiver Permitted
Circulation Zone	<u></u>	
Art. 3.B.16.F.7.b.3), Slip Street Planting Amenity Zone	No Waiver	Waiver Permitted
Civic and Usable Open Space Standa	arde	
Art. 3.B.16.F.8, Civic and Usable		
Open Space Standards	No Waiver	Waiver Permitted
Table 3.B.16.F, PRA Dimensions for	No Weige	Weiser Demoited
Usable Open Space	<u>No Waiver</u>	Waiver Permitted
Art. 3.B.16.F.8.a, General	<u>No Waiver</u>	Waiver Permitted
Art. 3.B.16.F.8.b, Plazas and	No Waiver	Waiver Permitted
Squares		
Art. 3.B.16.F.8.c, Greens	No Waiver	Waiver Permitted
Art. 3.B.16.F.8.d, Streetscape Credit	No Waiver	Waiver Permitted
Art. 3.B.16.F.8.e, Street Frontage Art. 3.B.16.F.8.f, Shade	<u>No Waiver</u> No Waiver	Waiver Permitted Waiver Permitted
Art. 3.B.16.F.8.g, Pedestrian		
Amenities	No Waiver	Waiver Permitted
Parking and Loading Standards		
Art. 3.B.16.F.9, Parking and Loading	No Weiver	Limited Waiver Permitted for location of parking only
<u>Standards</u>	No Waiver	Limited waiver Permitted for location of parking only
Art. 3.B.16.F.9.a.1), On Street	No Waiver	Waiver Permitted
Parking (Action 1) Parking		
Art. 3.B.16.F.9.a.2), Parking Lots	No Waiver	Waiver Permitted
Art. 3.B.16.F.9.a.3), Requirement for Parking Garages	No Waiver	Waiver Permitted
Art. 3.B.16.F.9.a.4), Townhouse	No Waiver	Waiver Permitted
Art. 3.B.16.F.9.a.5), Service and		
Loading Areas	No Waiver	Waiver Permitted
Art. 3.B.16.F.9.c, Bicycle Parking	<u>No Waiver</u>	Waiver Permitted
Signage Standards		
Art. 3.B.16.F.11.a, Freestanding	No Waiver	Waiver Permitted
Signage Prohibitions		TTAITOT T SITTING
Art. 3.B.16.G, Type I and II URAO Waiv		N. W.
<u>n/a</u>	No Waiver	<u>No Waiver</u>
[Ord. 2011-]		
Notes:		
1. Deviations from the limitations or pe	rmissions granted for Waivers shall be prohibited.	

Part 12. ULDC Art. 3.B.15. Infill Redevelopment Overlay, (pages 54-55 and 79 of 231), is hereby amended as follows:

4 CHAPTER B OVERLAYS

5 Section 15 INFILL REDEVELOPMENT OVERLAY (IRO)

.

D. Application Requirements

8 9

2

3

6 7

10

11

12 13

14 15

16 17

18

19 20

21

22

23 24

25

26

27

Zoning Director Waivers

An applicant may apply for a waiver from as specified in Table 3.B.15.G, IRO Waivers. [Ord. 2010-005]

a. Standards

An application for a waiver shall be submitted in a form specified by the Zoning Director. When considering whether to approve, approve with conditions, or deny a waiver request, the Zoning Director shall consider the following standards: **[Ord. 2010-005]**

- The waiver does not create additional conflicts with this Section of the ULDC, and is consistent with the stated purpose and intent and standards for the IRO; [Ord. 2010-005]
- 2) The waiver will not cause a detrimental effect on the overall design and development standards of the project, and will be in harmony with the general site layout and design details of the development; and, [Ord. 2010-005]
- 3) The alternative design option recommended as part of the waiver approval, if granted, will not adversely impact users of the IRO project or adjacent properties. [Ord. 2010-005]

b. Appeal

An appeal on any Zoning Director's decision shall be made to the Zoning Commission pursuant to Art. 2.A.1.S.1, Non-Judicial Relief, in an application form specified by the Zoning Director. **[Ord. 2010-005]**

Notes:

<u>Underlined</u> indicates <u>new</u> text. If being relocated destination is noted in bolded brackets [Relocated to:]. <u>Stricken</u> indicates text to be <u>deleted</u>.

Italicized indicates text to be relocated. Source is noted in bolded brackets [Relocated from:].

	1 2 3
	4 5 6
	7 8 9
1 1	0
	3
1	4
4	_

G. IRO Waivers

The applicant may apply for waivers for development standards in accordance with Art. 2.D.7, Type I Waiver Art. 3.B.15.D.3, Zoning Director Waivers and Table 3.B.15.G, IRO Waivers. Waiver requests shall be reviewed by the Zoning Director for denial, approval or approval with conditions, prior to either DRO certification or approval. The following table summarizes summaries the development standards that could be requested through a waiver process: [Ord. 2010-005]

Part 13. ULDC Art. 3.E.8, Lifestyle Commercial Center Development (LCC) (pages 184 and 190 of 231), is hereby amended as follows:

CHAPTER E PLANNED DEVELOPMENT DISTRICTS (PDDS)

Section 8 Lifestyle Commercial Center Development (LCC)

16 17

18 19

20

21 22

23 24

25

26

27

28 29

30 31

32

33 34

35 36

37

40

41

42 43

44

45

A. General

4. Waivers

An applicant may apply for a waiver from the design and dimensional requirements indicated in Article 3.E.8.C, Design and Development Standards pursuant to Table 3.E.8.D, LCC Waivers. [Ord. 2010-005]

a. Standards

An application for a waiver shall be submitted in a form specified by the Zoning Director. When considering whether to approve, approve with conditions, or deny a waiver request, the Zoning Director shall consider the following standards: [Ord. 2010-005]

- The waiver does not create additional conflicts with this Section of the ULDC, and is consistent with the stated purpose and intent and design principles of the LCC; [Ord. 2010-005]
- 2) The waiver will not cause a detrimental effect on the overall design and development standards of the project, and will be in harmony with the general site layout and design details of the development; and, [Ord. 2010-005]
- 3) The alternative design option recommended as part of the waiver approval, if granted, will not adversely impact LCC users and adjacent properties. [Ord. 2010-005]

b. Appeal

An appeal on any Zoning Director's decision shall be made to the Zoning Commission pursuant to Art. 2.A.1.S.1, Non-Judicial Relief, in an application form specified by the Zoning Director. [Ord. 2010-005]

38 39

D. LCC Waivers

An applicant may seek waivers from specific code requirements listed in accordance with Art.2.D.7, Type I Waiver, and Table 3.E.8.D, LCC Waivers, by submitting an application on forms provided by the Zoning Division. Waiver approval shall be granted prior to DRO certification. The Zoning Director shall consider the following "criteria of review" and any justification provided by the applicant in considering a waiver request. The following table summarizes the development standards that could be requested through a waiver process.

56

(This space left blank intentionally.)

Notes:

<u>Underlined</u> indicates <u>new</u> text. If being relocated destination is noted in bolded brackets [Relocated to:]. <u>Stricken</u> indicates text to be <u>deleted</u>.

EXHIBIT V URBAN REDEVELOPMENT AREA OVERLAY (URAO) SUMMARY OF AMENDMENTS

Part 14. ULDC Table 4.A.3.A – Thresholds for Projects Requiring Board of County Commission Approval (page 20 of 166), is hereby amended as follows:

Table 4.A.3.A – Thresholds for Projects Requiring Board of County Commission Approval (1)

FLU Designation (2) (3) ²	Number of Square Footage or Units (4)	Acreage
Residential (Excluding RR FLU)	200 du	50 acres
AGR (Residential Only)	-	250 acres
CLO	30,000	-
СНО	50,000	-
CL	30,000	=
CH	50,000	-
IND	100,000	-
INST	50,000	-
CR	100,000	-
MLU	50,000	-
EDC	100,000	-
Notes:	·	

- Land area devoted to retention pursuant to the requirements of the C-51 drainage basin, or land area devoted to vegetation preservation pursuant to the Environmentally Sensitive Lands Ordinance, excluding AGR or Sector Plan preserve areas, shall not be counted toward the maximum acreage threshold. [Ord. 2006-004]
- PDDs or TDDs in the AGR Tier are limited to the 80/20 PUD, 60/40 PUD or AGR TMD (FLUE Policy 1.5.1-a).
- Dwelling units shall include any density awarded as part of a density bonus program. [Ord. 2006-004]

6 7

8

9

10

11 12

13

14

15

16 17

ULDC Art. 4.B.1.A.29.b.1), DRO Approval (pages 40-41 of 166), is hereby amended as Part 15. follows:

SUPPLEMENTARY USE STANDARDS **CHAPTER B**

Section 1 Uses

A. Definitions and Supplementary Standards for Specific Uses

29. Place of Worship

- b. Use Limitations
 - 1) DRO Approval

A place of worship not exceeding 3,000 square feet of GFA or 150 seats, including collocated or accessory uses, shall be permitted in the CN, CC, CG, UC or UI, MUPD, MXPD, TMD districts, and a commercial pod in a PDD or TDD subject to DRO approval. [Ord. 2005 - 002] [Ord. 2006-013]

18 19 20

21 22 23

33

(This space left blank intentionally.)

Notes:

<u>Underlined</u> indicates <u>new</u> text. If being relocated destination is noted in bolded brackets [Relocated to:]. Stricken indicates text to be deleted.

Part 16. ULDC Table 4.B.1.A.55, Financial Institution (page 52 of 166), is hereby amended as follows:

4 **CHAPTER B** SUPPLEMENTARY USE STANDARDS

5 Section 1 Uses

> A. Definitions and Supplementary Standards for Specific Uses 55. Financial Institution

6 7 8

Table 4.B.1.A – Financial Institution Development Threshold and Approval Process

Zoning District	Development Thresholds			Approval Process
Zoning District	GFA		Drive-thru (1) (4)	
CN and CLO	5,000 s.f. max	and	Prohibited	DRO
UC or UI	N/A	and	Prohibited	DRO
CC and CHO; CL and CLO PDDs; COM Pod of PUD;	5,000 s.f. max	and	No drive thru lanes	Permitted by Right
SD	N/A	and	≤ 3 drive thru lanes	Class A Conditional Use
CC; and, CL and CLO PDDs, and COM Pod of PUD	5,000 s.f. max	and	\leq 3 drive thru lanes	DRO
CG; CH and CHO PDDs; PIPD COM Use Zone; and, TDDs	5,000 s.f. max	and	≤ 3 drive thru lanes	Permitted by Right
UC or UI (2)	<u>N/A</u>	<u>And</u>	Any number of drive thru lanes (3)	DRO (2)
CC, CHO and CG; CL, CH, CLO and CHO PDDs; COM Pod of PUD; PIPD COM Use Zone; and, TDDs	> 5,000 s.f.	or	> 3 drive thru lanes	Class A or Requested Use
[Ord. 2007-013] [Ord. 2009-040] [Ord.	2010-022]			
Notes:				

- An ATM lane shall not be considered a drive thru lane for purposes of development thresholds.
- Does not apply to Prior Approvals. See Art. 3.B.16.E.2.a, Right to Continue or Change Uses (Related to PRA Use Matrix).
- Drive thru facilities, including vehicular access and queuing shall not be located within 200 feet of abutting non-PR/ residential use or parcel with a residential FLU designation, unless permitted otherwise by Art. 3.B.16, URAC

9 10 11

14

15

16 17

18 19

20

21

22 23 Part 17. ULDC Art. 4.B.1.A.59, Funeral Home, (page 53 of 166), is hereby amended as follows:

12 **CHAPTER B** SUPPLEMENTARY USE STANDARDS

Section 1 13 Uses

A. Definitions and Supplementary Standards for Specific Uses

59. Funeral Home

An establishment which arranges and manages funeral and prepares the human deceased for burial.

CG, IL and MUPD Districts

A funeral home may include a crematorium located within the principal building.

b. IL District

A funeral home shall be limited to an embalming service. No public observances, sermons or funerals shall be permitted.

UC and UI Districts DRO Approval

A funeral home without a crematorium may be approved by the DRO.

25 26 27

28

29

31

32

33

34

24

ULDC Art. 4.B.1.A.109.b, Approval Process Exceptions, (page 83 of 166), is hereby **Part 18.** amended as follows:

SUPPLEMENTARY USE STANDARDS **CHAPTER B**

30 Section 1 Uses

> A. Definitions and Supplementary Standards for Specific Uses 109.Restaurant, Type I

- b. Approval Process Exceptions
 - 1) DRO Approval

Notes:

<u>Underlined</u> indicates <u>new</u> text. If being relocated destination is noted in bolded brackets [Relocated to:]. Stricken indicates text to be deleted.

	EXHIBIT V URBAN REDEVELOPMENT AREA OVERLAY (URAO) SUMMARY OF AMENDMENTS		
1 2 3 4 5 6 7 8	A Type I restaurant without a drive-through may be approved by the DRO in a district where the use is permitted by Table 3.E.1.B, PDD Use Matrix, Table 3.F.1.F. Traditional Development Permitted Use Schedule, Table 4.A.3.A, Use Matrix, or in a MUPD with a CL FLU designation, or in the UC or UI District, provided the subject the following: [Ord. 2006-004] [Ord. 2007-001] [Ord. 2007-013] a)—GFA including outdoor dining areas does not exceed 5,000 square feet.; an [Ord. 2007-013] b) The use is not located in an out parcel or freestanding building, unless it is the		
9 10 11 12 13 14 15 16 17	 sole use of the property. [Ord. 2007-013] 2) Permitted by Right A Type I restaurant without a drive-through or located in an out parcel, may be permitted by right in any PDD or TDD with a commercial or institutional FLI designation, Pod or Use Zone; the commercial or recreational pod of a PUD, MHPI or RVPD; or the IL and all commercial Zoning districts, provided: [Ord. 2006-004] a) GFA including outdoor dining areas does not exceed 1,500 square feet; and [Ord. 2006-004] b) All district specific requirements are addressed; [Ord. 2006-004] c) The total of all Type I restaurant uses does not exceed 25 percent of the overall 		
18 19 20 21 22 23	GFA of the development, unless it is the sole use of the property; and [Orc 2006-004] d) The restaurant is not located in a freestanding building, unless it is the sole us of the property. [Ord. 2006-004]		
24 25 26	Part 19. ULDC Art. 4.B.1.A.115, Mobile or Temporary Retail Sales, (page 85 of 186), is hereb amended as follows:		
27	CHAPTER B SUPPLEMENTARY USE STANDARDS		
28	Section 1 Uses		
29 30	A. Definitions and Supplementary Standards for Specific Uses 115.Retail Sales, Mobile or Temporary		
31 32	b. Temporary Sales		
33 34 35	1) Districts Limited to the CN, CC, CG, IPF, AGR, UC, UI, MUPD, or MXPD Zoning districts.		
36 37	d. Mobile Sales [Ord. 2005 – 002]		
38 9 4 1 4 2 3 4 4 5 5 5 5 5 5 5 5 5 5 6 6 6 6 6 6 6 6	1) District Mobile sales shall be limited to the CC, CG, IL, PO, UC, UI, and MUPD Zonin districts		
71 72	U:\Zoning\CODEREV\2011\BCC Hearing\Round 2011-01\3 Adoption 8-29-11\Exhibit V - Urban Redevelopment Area Overla (URAO).docx		

U:\Zoning\CODEREV\2011\BCC Hearing\Round 2011-01\3 Adoption 8-29-11\Exhibit V - Urban Redevelopment Area Overlay

Notes:

<u>Underlined</u> indicates <u>new</u> text. If being relocated destination is noted in bolded brackets [Relocated to:]. Stricken indicates text to be deleted.

Italicized indicates text to be relocated. Source is noted in bolded brackets [Relocated from:]. A series of four bolded ellipses indicates language omitted to save space.

<u>Board of County Commissioners</u> Karen T. Marcus, Chair

Karen T. Marcus, Chair Shelley Vana, Vice Chair Paulette Burdick Steven Abrams Burt Aaronson Jess Santamaria Priscilla A. Taylor



County Administrator Robert Weisman

Department of Planning, Zoning & Building

2300 North Jog Road West Palm Beach, FL 33411 Phone: 561-233-5200 Fax: 561-233-5165

TITLE: ADOPTION HEARING

UNIFIED LAND DEVELOPMENT CODE (ULDC) - AMENDMENTS TO ARTICLE 15, HEALTH REGULATIONS

SUMMARY: The proposed ordinance will account for specific amendments in Art. 15, Health Regulations, of the Unified Land Development Code (ULDC), to clarify that new buildings or structures cannot be occupied until final approval by the Health Department; include reference to Chapter 64E-6 of the Florida Administrative Code related to standards for sewage treatment and disposal system; eliminate loading rates for Wellfield Protection Zones; and, delete restrictions for commercial establishments where food is processed.

LDRAB/LDRC: The proposed code amendments were submitted for review to the Land Development Regulation Advisory Board (LDRAB) on April 27, 2011 and the Land Development Regulation Commission (LDRC) on May 25, 2011. All proposed ULDC amendments were found to be consistent with the Plan.

BCC Public Hearings:

- ➤ June 27, 2011 Request for Permission to Advertise for First Reading on July 28, 2011: Approved as amended, 6-0.
- ➤ July 28, 2011 1st Reading and Request for Permission to Advertise for Adoption Hearing on August 29, 2011: Approved as amended, 7-0

STAFF RECOMMENDATION: Staff recommends a motion to adopt an Ordinance of the Board of County Commissioners of Palm Beach County, Florida, sitting as the Environmental Control Board, amending the Unified Land Development Code, Ord. 2003-068, as amended.

MOTION: TO ADOPT AN ORDINANCE OF THE BOARD OF COUNTY COMMISSIONERS OF PALM BEACH COUNTY, FLORIDA, SITTING AS THE ENVIRONMENTAL CONTROL BOARD, AMENDING THE UNIFIED LAND DEVELOPMENT CODE, ORDINANCE 2003-068, AS AMENDED, AS FOLLOWS: **ARTICLE 15 – HEALTH REGULATIONS**; CHAPTER A, (ENVIRONMENTAL CONTROL RULE I) ONSITE SEWAGE TREATMENT AND DISPOSAL SYSTEMS (OSTDS); PROVIDING FOR: REPEAL OF LAWS IN CONFLICT; SEVERABILITY; A SAVINGS CLAUSE; INTERPRETATION OF CAPTIONS; INCLUSION IN THE UNIFIED LAND DEVELOPMENT CODE; AND, AN EFFECTIVE DATE.

1 2 3	ORDINANCE 2011
3 4 5 6 7 8 9 10 11 12	AN ORDINANCE OF THE BOARD OF COUNTY COMMISSIONERS OF PALM BEACH COUNTY, FLORIDA, SITTING AS THE ENVIRONMENTAL CONTROL BOARD, AMENDING THE UNIFIED LAND DEVELOPMENT CODE, ORDINANCE 2003-068, AS AMENDED, AS FOLLOWS: ARTICLE 15 – HEALTH REGULATIONS ; CHAPTER A, (ENVIRONMENTAL CONTROL RULE I) ONSITE SEWAGE TREATMENT AND DISPOSAL SYSTEMS (OSTDS); PROVIDING FOR: REPEAL OF LAWS IN CONFLICT; SEVERABILITY; A SAVINGS CLAUSE; INTERPRETATION OF CAPTIONS; INCLUSION IN THE UNIFIED LAND DEVELOPMENT CODE; AND, AN EFFECTIVE DATE.
13	WHEREAS, the Palm Beach County Environmental Control Act, Chapter 77-616, Laws
14	of Florida, as amended, authorized the Palm Beach County Board of County Commissioners to
15	sit as the Palm Beach County Environmental Control Board to adopt, amend, or repeal various
16	Environmental Control Rules; and
17	WHEREAS, pursuant to its authority, the Environmental Control Board adopted
18	Environmental Control Rule I, concerning Onsite Sewage Treatment and Disposal Systems, and
19	Environmental Control Rule II, concerning Drinking Water Supply Systems; and
20	WHEREAS, pursuant to Section 163.3202, Florida Statutes, the Board of County
21	Commissioners sitting as the Environmental Control Board codified these rules into the Unified
22	Land Development Code, Ordinance 03-068, as amended from time to time; and
23	WHEREAS, the County has received public participation and input regarding these
24	Environmental Control Rules through the Land Development Regulation Advisory Board; and
25	WHEREAS, the Board of County Commissioners hereby elects to conduct its public
26	hearings on this Ordinance at 9:30 a.m.; and
27	WHEREAS, public hearings have been held in conformance with the requirements set
28	forth in Section 125.66, Florida Statutes, and the Palm Beach County Environmental Control
29	Act.
30	
31	NOW, THEREFORE, BE IT ORDAINED BY THE BOARD OF COUNTY COMMISSIONERS OF
32	PALM BEACH COUNTY, FLORIDA, as follows:
33	
34	Section 1. Adoption
35	The amendments set forth in Exhibit A, attached hereto and made a part hereof, are
36	hereby adopted.
37	
38	Section 2. Providing for Repeal of Laws in Conflict
39	All local laws and ordinances in conflict with any provisions of this Ordinance are hereby
40	repealed to the extent of such conflict.

Section 3. Severability

If any section, paragraph, sentence, clause, phrase, word, map, diagram, or any other item contained in this Ordinance is for any reason held by the Court to be unconstitutional, inoperative, void, or otherwise invalid, such holding shall not affect the remainder of this Ordinance.

Section 4. Providing for a Savings Clause

All development orders, permits, enforcement orders, ongoing enforcement actions, and all other actions of the Board of County Commissioners, the Environmental Control Hearing Board, the Environmental Appeals Board, all other County decision-making, enforcement, and advisory boards, Special Masters, Hearing Officers, and all other County officials, issued pursuant to the regulations and procedures established by prior Palm Beach County land development regulations, shall remain in full force and effect.

Section 5. Interpretation of Captions

All headings of articles, sections, paragraphs, and sub-paragraphs used in this Ordinance are intended for the convenience of usage only and have no effect on the interpretations of the provisions of this Ordinance and may be renumbered or re-lettered to effectuate the codification of this Ordinance.

Section 6. Inclusion in the Unified Land Development Code

The provisions of this Ordinance shall be codified in the Unified Land Development Code and may be reorganized, renumbered or re-lettered to effectuate the codification of this Ordinance.

Section 7. Providing for an Effective Date

The provisions of this Ordinance shall become effective upon filing with the Department of State.

1	APPROVED and ADO	PIED by the	Board of County Commissioners of Palm
2	County, Florida, on this the	day of	, 20
	SHARON R. BOCK, CLERK & COMPTROLLER	ı	PALM BEACH COUNTY, FLORIDA, BY ITS BOARD OF COUNTY COMMISSIONERS
	By: Deputy Clerk		By: Karen T. Marcus, Chair
	Deputy Clerk		Karen T. Marcus, Chair
	APPROVED AS TO FORM AN LEGAL SUFFICIENCY	1D	
	By:		
3	By:County Attorney		
3 4 5			
6			Department of State on the day of
7	, 2	0	
8			
9			
10			
11			
12			
13			
14			
15 16			
17			
18			
19			
20			
21			
22			
23			
24			
25			

EXHIBIT A

ARTICLE 15 – HEALTH REGULATIONS SUMMARY OF AMENDMENTS

1	
2	ULDC Art. 15.A.4.C, [Related to Permit Conditions and Approvals for OSTDS] (page 4
3	of 23 and Ordinance 2011-02 page 5), is hereby amended as follows:

CHAPTER A (ENVIRONMENTAL CONTROL RULE I) - ONSITE SEWAGE TREATMENT AND DISPOSAL

Section 4 Permit Conditions and Approvals

C. The OSTDS shall not be used or covered with earth before it has passed an inspection by the Health Department and a notice of approval has been issued. Should the installer or general contractor fail to notify the Health Department prior to covering the system, the Health Department shall require that the system be uncovered for inspection. If the system is approved, the Health Department shall issue a notice of approval to the owner. Any new building or structure shall not be occupied until final approval has been issued by the Health Department. [Ord. 2011-002]

Part 2. ULDC Art. 15.A.5.A, [Related to Application Data for an OSTDS: Single Lot or Parcel and Application and Supporting Data Required for Approval] (page 4 of 23), is hereby amended as follows:

 CHAPTER A (ENVIRONMENTAL CONTROL RULE I) - ONSITE SEWAGE TREATMENT AND DISPOSAL

21 Section 5

Application Data for an OSTDS: Single Lot or Parcel

A. The application and supporting data required for approval of an OSTDS for a single lot or parcel of property shall be submitted to the Health Department by the owner or his authorized representative, or a contractor licensed under F.S. Chapter 489 in accordance with Chapter 64E-6, F.A.C. The completed application form shall be submitted together with the following:

Part 3. ULDC Art. 15.A.7, Approval Standards: OSTDS [Related to Minimum Net Usable Land Area of a Lot] (pages 6 of 23), is hereby amended as follows:

CHAPTER A (ENVIRONMENTAL CONTROL RULE I) - ONSITE SEWAGE TREATMENT AND DISPOSAL

33 Section 7 Approval Standards: OSTDS

In considering applications for permitting construction of an OSTDS, the <u>Health</u> Department shall be governed by the following standards:

- A. The lot, unless exempt under Art. 15.A.7.E, of this Article, shall have a minimum net usable land area of: [Ord. 2005 003]
 - 1. •One-half acre if the water supply is by means of a community well;
 - 2. eOne acre if the water supply is by means of an onsite well.

F. The following additional restrictions apply to OSTDS that are proposed within the 210 day travel time contour of an existing or proposed wellfield. These restrictions apply to requests for permits on individual lots, existing subdivisions and new subdivisions. (The zones of influence are indicated on the PBC Wellfield protection maps, which are available from the PBC ERM).

Table 15.A.7.F-1 – Sewage Loading Rates in Wellfield Protection Zones

Travel Time (Days)	Maximum Sewage Loading (Gallons/acre/day)
Less than or equal to 30 (Zone one)	350
Greater than 30, but less than or equal to 210 (Zone two)	600

[Renumber accordingly]

- GF. The following standards shall apply when the soil profile, as required under Art. 15.A.5.A.4, of this Article, shows the presence of hardpan or bedrock or of soils classified as sandy clay loam, clay loam, silty clay loam, sandy clay, silty clay, clay and organic soils. The PBC Soil Survey prepared by the USDA Soil Conservation Service or other available data may be used by the Health Department to determine the presence of the above noted soils. [Ord. 2005 003]
 - 1. The maximum sewage loading shall not exceed 450 gallons per acre per day ater is of satisfactory quality and is not threatened by a source of contamination.
 - 21. The OSTDS shall be placed no closer than the minimum distances indicated for the following:

Notes:

<u>Underlined</u> indicates <u>new</u> text. If being relocated destination is noted in bolded brackets [Relocated to:]. <u>Stricken</u> indicates text to be <u>deleted</u>.

EXHIBIT A

ARTICLE 15 – HEALTH REGULATIONS SUMMARY OF AMENDMENTS

Part 4. ULDC Art. 15.A.8.E [Related to Non-Approval of an OSTDS] (pages 7 of 23), is hereby amended as follows:

CHAPTER A (ENVIRONMENTAL CONTROL RULE I) - ONSITE SEWAGE TREATMENT AND DISPOSAL

Section 8 Conditions for Non-Approval of an OSTDS

An OSTDS shall not be approved:

E. For commercial establishments where food is processed, handled, prepared or served. This restriction does not apply to retail or prepackaged food stores and to convenience stores where food service is limited to coffee, soft drinks and hot dogs.

Notes:

<u>Underlined</u> indicates <u>new</u> text. If being relocated destination is noted in bolded brackets [Relocated to:]. <u>Stricken</u> indicates text to be <u>deleted</u>.