

# LAND DEVELOPMENT REGULATION ADVISORY BOARD (LDRAB) URBAN REDEVELOPMENT AREA OVERLAY (URAO) – SUB-COMMITTEE

# FRIDAY, MAY 06, 2011 AGENDA 2300 NORTH JOG ROAD KENNETH S. ROGERS HEARING ROOM – VC-1W-47 1ST FLOOR (8:30 AM – 10:00 AM)

# A. CALL TO ORDER

- 1. Roll Call/Introductions (as needed)
- 2. Additions, Substitutions and Deletions
- 3. Motion to Adopt Agenda
- 4. Adoption of April 18, 2011 Minutes (Exhibit A)

# B. General Overview of Proposed Amendments (Exhibit B)

- 1. Simplification of Uses Permitted for Prior Approvals (Non-conformities)
- 2. Analysis of List of Permitted Uses in PRA Zoning districts (Exhibit C)
- 3. Review/Discussion Type II Waivers (BCC "Alternative Standards") (Exhibit D)
- 4. Other Questions/Suggestions

# C. PUBLIC COMMENT

D. Adjourn

U:\Zoning\CODEREV\Research - Central\URA\2011\2 Meetings\5-6-11 Subcommittee\URAO Agenda.docx

# URBAN REDEVELOPMENT AREA OVERLAY (URAO) A SUBCOMMITTEE OF THE LAND DEVELOPMENT REGULATION ADVISORY BOARD (LDRAB)

# MINUTES OF THE APRIL 18, 2011 SUBCOMMITTEE MEETING

# Prepared by Zona Case, Zoning Technician

On Monday **April 18, 2011**, the Urban Redevelopment Area Overlay (URAO) Subcommittee met at the Vista Center, Room VC-1E-58 Conference Room, at 2300 North Jog Road, West Palm Beach, Florida.

Second meeting of the Urban Redevelopment Area Overlay (URAO) Subcommittee for Amendment Round 2011-01.

# A. Call to Order

Mr. Cross called the meeting to order at 2:10 p.m. and the participants introduced themselves.

1. Introduction

Subcommittee Members: Jim Knight and Michael Cantwell.

**Interested Parties:** Bradley Miller, Chip Carlson, Daniel Lewis, Jeff Brophy, Michael Falk, Ray Flow, and Thuy Shutt.

County Staff: William Cross, Bryan Davis, and Zona Case.

- 2 Additions, Substitutions and Deletions to Agenda None.
- **3. Motion to Adopt Agenda** Jim Knight made the motion to adopt the agenda. Mike Cantwell seconded.
- **4.** Adoption of March 30, 2011 Minutes Jim Knight made the motion to adopt the minutes. Mike Cantwell seconded.

# B. Schedule

# 1. Final Subcommittee Meeting

Mr. Cross stated that the final subcommittee meeting is scheduled for Monday, May 2, 2011 and proposed a time of 10:00 a.m. (note: meeting was subsequently rescheduled to May 6, 2011 from 8:30 – 10:00 a.m.).

# 2. LDRAB/LDRC – Wednesday, May 25, 2011

Mr. Cross said that the timeframe and schedule for adoption was set out in the previous meeting and he restated that the goal is to have the amendments ready for presentation to the LDRAB on May 25.

# C. Exhibit B – URAO Amendments

# 1. PRA Permitted Use Schedule

Mr. Cross said he would review the Exhibit page by page, but the focus for this meeting would be "Uses".

# • Page 2, Part 4

Mr. Carlson referred to Line 21 and questioned the language "specific uses" and "commonly identified alternative solutions" relating to the purpose of waivers. Mr.

Cross referred him to the PRA Waivers Table on Page 35 which contains a more detailed description of the criteria and processes for Waiver application.

Mr. Falk questioned "detrimental effect on the overall design" on line 42, related to Standards for IRO, URAO or LCC PDD, and expressed the opinion that the overriding reference is always to "subjective" standards and he did not wish to see "standards" go back to the purpose definition. Mr. Cross said that the language and the standards are the same as applied to the URA, IRO, etc.

Mr. Brophy continued the discussion by saying that it is most important that projects can be certified for Public Hearing, but he did not think this will be possible with the proposed language. Mr. Cross clarified that an application for Waivers that were in compliance with the criteria for applicable standards would be certified regardless of staff's recommendation to the ZC or BCC.

A discussion followed on the difficulties in getting certification if minimum standards are not met. Mr. Carlson suggested including the following language: "The review body shall consider applying the following standards in consideration of a waiver". Mr. Cross indicated that this language is not included in other similar processes such as Requested or Conditional Uses, and this has not proven to be an issue.

# • Page 4, Part 5

Mr. Cross explained that the amendment proposes allowing two Types of Waivers, Administrative Waivers which can be approved through the DRO process, and if unsuccessful, the request can be made for a Public Hearing Waiver. Ms. Shutt inquired about an appeal process, should the Waiver be denied at Public Hearing. Mr. Cross replied that the general processes and standards for Appeals are contained in Article 2, Development Review Procedures. Mr. Carlson stated that the DRO process will become overloaded, whereas applications made through the Public Hearing process would be (de novo) like a new appeal through a policymaking body that is accustomed to the process. Mr. Knight said he would like to see a simpler, shorter, more streamlined process.

Mr. Falk was of the opinion that the County is forcing developers to shoe-horn projects because everything has to go through Administrative Waivers. Trying to work within a structure that is under administrative consent will cause every project to fail and bog down the process. Ms. Shutt recommended that an effort be made to use the system and not invent another Board. Mr. Cross reminded members that this is relocated language that has been in the Code for years.

# • Page 5, Part 6

Purpose and Intent under the URAO was discussed by the subcommittee. Mr. Falk proposed the addition of text, to be numbered 12, which would state: "To the extent that there is a project to stimulate action in the URAO, that project will be pushed forward". Mr. Davis said that the overall purpose is to assist economic growth. Mr. Cross said that he will attempt to incorporate the suggested term "Economic Growth" into Line 42, Page 4.

Mr. Cross referred to line 16, "Interconnectivity". Mr. Lewis questioned how it could be possible to have interconnectivity between a church or school and retail. He said that if interconnectivity is for like uses and new development that is possible. Mr.

Cross concurred and indicated he would follow up on this concern. Mr. Lewis asked for further clarification as to how one property owner could be forced to connect to an existing development where interconnectivity was not feasible, unless the other site was redeveloped. He also voiced concerns with who would pay for the interconnectivity. Mr. Cross clarified that the requirement for interconnectivity would only be fulfilled if and when both property owners redeveloped under the provisions of the URAO. The first property owner would have the ability to establish the preferred location for interconnectivity.

As to cost, given the exemption from requirements for incompatibility buffers between like uses, there would be little to minimal additional cost to establishing interconnectivity between abutting properties. Mr. Cross used one of Mr. Faulk's projects as an example of a site that had a physical separation that would require substantial investment to ensure connectivity, where his project was separated from an adjacent parcel by a LWDD canal. He indicated that Mr. Faulk had agreed to provide the required interconnectivity, but that to date, staff was not recommending any conditions that would require construction of a bridge nor approvals from LWDD to allow such. The point, he said, is that there is no language that says that the owner has to ensure that there is connectivity in the future – the language states that the owner has to provide the connectivity.

Mr. Lewis also asked about "slip street frontage" being a requirement. Mr. Cross pointed out that Zoning staff had previously negotiated with Planning staff, which resulted in the slip streets shown on the Planning Map Series as being optional. Staff also established a minimum property frontage of 400 feet (per Traffic Division suggestions) where a slip street would be permitted, if not shown on the Planning map.

# • Pages 6 through 10, Part 6

Mr. Cross pointed out that Pages 6 through 10 contains relocated or deleted text.

# • Pages 11 and 12

Mr. Cross summarized the amendments in the Permitted Use Schedule. Mr. Falk referred to lines 35 to 41 of page 12, and questioned requirements for setbacks of Outdoor Uses from abutting non-PRA residential uses or neighborhoods, with emphasis on the number of PRA parcels that are slightly deeper than 200 feet. Mr. Cross replied that projects that met the minimum setbacks and all other PRA standards could be approved by the DRO, and projects that could not meet these standards would require BCC approval. Mr. Falk was of the opinion that this will also contribute to bogging down the system and inquired if banks with drive thru, restaurants, and gas stations fall into that category.

Mr. Falk continued by saying that these amendments are not workable and there should be a clear path to the BCC. Mr. Cross pointed out that the uses cited typically required BCC approval, and that the DRO approval option when in compliance with the Code provided an additional incentive to developers. He summarized that there was essentially no change to existing processes, but rather the creation of opportunities to expedite development. Mr. Miller asked whether an ATM is considered an outdoor use and Ms. Shutt inquired about areas where goods are displayed during the day and put away in the evenings. Mr. Cross said that these

were good questions and that he would look into clarifying the language to accommodate the uses mentioned.

Mr. Brophy referred to Line 47, related to Screening, and said that he did not see the need for a wall and a hedge. The screen, he said, is against residential and is unnecessary. He was of the opinion that a 4-foot wall should not be required and suggested that this requirement be removed. Mr. Cross indicated that he had previously simplified similar screening requirements for parking lots, and saw no reason why those provisions could not be made to the text Mr. Brophy referenced.

In answer to a question from Mr. Falk, Mr. Cross confirmed that every building does not have to have 2 stories and there can be exceptions, as specified. He clarified that Zoning had requested additional flexibility, and that Planning had acquiesced by proposing amendments to the Plan to allow for additional flexibility in the Urban Infill areas. Parcels in the Urban Infill that did not qualify for these exemptions, or projects in the Urban Center, can apply for Waivers from the BCC from the two-story requirements.

# 2. PRA Use Matrix

# • Pages 14 and 15

Mr. Cross pointed out the changes in the Permitted Use Schedule. Mr. Falk noted that most uses are "D", requiring DRO approval and very few "P", Permitted by Right. He expressed the view that unless the standard is achieved, the project has to go through the Administrative Waiver process.

Mr. Cross clarified that many of the uses listed as requiring DRO approval, would typically require ZC or BCC approval when located in other commercial districts – which in effect creates incentives as required by the Plan. He concurred that several uses that used to be permitted by right, now require DRO approval – however, an applicant would have the ability to list any potential uses they might wish to use the site for, which would be essentially similar to allowing the uses to be permitted by right after a one-time DRO review. He further clarified that the process was intended to allow for a tie-in to Building Permit review to ensure that the appropriate construction standards were applied for the list of uses permitted. As an example, one would not be permitted to list restaurants and residential if the proposed construction would not provide for the requisite fire safety standards required between these types of uses. Ultimately, this would better protect future tenants and expedite the Business Tax Receipt approval process.

Mr. Falk and Mr. Miller reiterated their concerns that DRO plans created additional cost to developers. Mr. Cross clarified that the site plan and submittal requirements for permitted uses and DRO approvals were very similar. Alternatively, he also clarified that the DRO approval requirements might be simplified in the near future if it was proven that planning professionals or other applicants were able to comply with the Code with minimal supervision. At this time, there is a limited number of staff available to help. It was also noted that increasing the number of uses permitted by right, would require additional Zoning staff positions to perform a review of Site Plans submitted to the Building Division for uses permitted by right. Mr. Cross reiterated his request from the first subcommittee meeting, that he be notified by participants if there are any uses omitted from the Schedule; however, he indicated that almost all of the commercial uses were included.

# 3. Landscape Alternatives

# • Page 33

Mr. Cross elaborated on the exemptions from some perimeter buffers and the alternatives for incompatibility buffers. He asked Mr. Brophy if he had developed suggested alternatives as discussed at the first subcommittee meeting. Referring to the alternatives, Mr. Brophy said that an 8-foot wall is very expensive and most people would prefer to do a 20 foot wide incompatibility buffer. He suggested reduction in incompatibility requirements and 6-foot hedge material. Mr. Cross indicated he understood, but that allowing for reductions in required buffer widths, required some form of alternative mitigation such as the 8 foot high wall. He had hoped that alternative criteria might be proposed to allow for reductions when there were more benign non-residential uses abutting existing residences or neighborhoods. Mr. Falk stated that residents do not like the wall, they prefer hedges, and he was of the view that the code should not restrict the wishes of neighbors. Mr. Cross responded that most residents abutting non-residential uses have typically requested fences, walls, or greatly increased incompatibility buffer widths to include berms and increased landscaping materials.

In conclusion, staff agreed to consider a request to allow for the wall to be reduced to 6 feet in height. Mr. Carlson suggested that members take up this issue directly with the LDRAB as it will not be resolved through the subcommittee meetings. Mr. Knight further suggested that the Zoning Director be asked to look at the language again.

# D. PUBLIC COMMENT

E. TOPICS FOR NEXT MEETING

No additional public comments were heard.

# F. Adjourn

The meeting adjourned at 12:00 p.m.

\\Pzb-fs2\d\data2\zoning\CODEREV\Research - Central\URA\2011\2 Meetings\5-6-11 Subcommittee\Exhibit A - Minutes of 4-18-11 Meeting URAO final.docx

1 2 3 4	Part 1. Art. 2.A.1.G.3.g.2)b) [Related to Regulating Plans] (page 15 of 80), is hereby amended as follows:
4	<b>Reason for amendments:</b> [Zoning] Correct minor scrivener's error regarding applicability for a Final Regulating Plan for any application requiring DRO approval.
5	CHAPTER A GENERAL
6	Section 1 Applicability
7 8 9	<ul> <li>G. Application Procedures</li> <li>3. Plan Requirements</li> <li>g. Regulating Plans</li> </ul>
10 11 12 13 14 15 16 17	<ul> <li>2) Final Regulating Plan (FRP) for Legislative Public Hearing Approval or Administrative Approval</li> <li>b) The DRO shall review and approve a FRP for any requests for uses that have a "D" in any Use Matrix in Art. 3.B, Overlays, or Table 4.A.3.A, Use Matrix; or any requests subject to Table 4.A.3.A, Thresholds for Project Requiring DRO Approval. [Ord. 2009-040]</li> </ul>
18 19 20	Part 2. Art. 2.A.1.I.1, Review [Related to Review and Certification] (page 17 of 80), is hereby amended as follows:
	Reason for amendments: [Zoning] Clarify requirement that DRO review Waivers.
21	CHAPTER A GENERAL
22	Section 1 Applicability
23 24 25 26 27 28 29 30	<ul> <li>Review and Certification</li> <li>Review         All <u>Rezoning, Conditional Use, Requested Use, Waivers, Development Order Amendment and concurrent Type II Variance rezoning, conditional use, requested use and development order amendment, and concurrent Type II variance applications, shall be reviewed and certified by the DRO. [Ord. 2006-036]     </u></li> </ul>
31 32 33	Part 3. Art. 2.A.1.K.3.a.2) Rezoning, Class A Conditional Use, Requested Use, DOA [Related to Review and Certification] (page 19 of 80), is hereby amended as follows:
	<b>Reason for amendments:</b> [Zoning] Clarify Zoning Commission shall also review and make recommendations on request for Public Hearing Waivers.
34	CHAPTER A GENERAL
35	Section 1 Applicability
36 37 38 39 40 41 42 43 44 45 46 47 48	<ul> <li>K. Public Hearing Procedures</li> <li>3. Board Action <ul> <li>a. Action by ZC</li> <li>2) Rezoning, Class A Conditional Use, Requested Use, DOA, Waivers</li> <li>The ZC shall consider the application, the staff report, the relevant support materials, the DRO certification and public testimony given at the hearing. After close of the public hearing, the ZC shall recommend to the BCC that the application be approved, approved with conditions, modified, continued, postponed or denied based upon the standards in Article 2.B.1.B, Standards, and Article 2.B.2.B, Standards, applicable to all Conditional Uses, Requested Uses; Rezonings, and DOA's and Waivers. [Ord. 2008-003]</li> </ul> </li> </ul>
49 50 51	Part 4. ULDC Art. 2.B.2, Conditional Uses, Requested Uses, Development Order Amendments, and Unique Structures (pages 25-26 of 80), is hereby amended as follows:
	<b>Reason for amendments:</b> [Zoning] 1) Consolidate Public Hearing Approval Processes for existing and proposed BCC Waivers, to include applicable standards for review; 2) Clarifies that existing BCC Waivers for Traditional Development Districts allowed are subject to the requirements for Public Hearing Processes; and, 3) Establish a new PRA Waiver to implement proposed amendments to the Plan under
	Notes: <u>Underlined</u> indicates <u>new</u> text. If being relocated destination is noted in bolded brackets [Relocated to: ].

<u>Underlined</u> indicates <u>new</u> text. If being relocated destination is noted in bolded brackets [Relocated to:]. Stricken indicates text to be deleted.

*Italicized* indicates text to be relocated. Source is noted in bolded brackets [Relocated from: ]. .... A series of four bolded ellipses indicates language omitted to save space.

Policy 1.2.2-c, PRA Standards for Approval, which will include both Administrative and Public Hearing Waivers.

# 1 CHAPTER B PUBLIC HEARING PROCESS

# Section 2 Conditional Uses, Requested Uses, Development Order Amendments, and Unique Structures and Type II Waivers

# A. Purpose

4

5

6 7

8

9 10

11

12

13 14

15

16 17 18

19 20

21 22 23

24

25

26 27

28

29

30

31 32

33

34 35

36

37

38

39

40 41

42

43 44

45

46 47

48

49

50

51

52

53

54 55

56 57

58

59 60

61

62 63 Conditional uses Uses, requested uses <u>Requested Uses</u>, and development order amendments <u>Development Order Amendments</u>, and <u>Type II Waivers</u> are generally compatible with the other uses <u>or site design</u> permitted in a district, but require individual review of their location, design, configuration, intensity <u>and/</u>or density and may require the imposition of conditions to ensure the appropriateness and compatibility of the use at a particular location. **[Ord. 2007-001]** 

B. Standards for Conditional Uses, Requested Uses and Development Order Amendments When considering a development order <u>Development Order</u> application for a conditional or requested use <u>Conditional or Requested Use</u>, or a development order amendment, the BCC and ZC shall consider standards 1 – 9 indicated below. A <u>Conditional or Requested Use</u> conditional or requested use, or <u>Development Order Amendment</u> development order amendment which fails to meet any of these standards shall be deemed adverse to the public interest and shall not be approved. [Ord. 2007-001]

# G. Type II Waivers

# <u>1. Purpose</u>

The purpose of Type II Waivers is to allow flexibility for mixed use or infill redevelopment projects, or site design or layout, where alternative solutions can be permitted, subject to performance criteria or limitations. Waivers are not intended to relieve specific financial hardship nor circumvent the intent of this Code. A Waiver may not be granted if it conflicts with other sections of this Code, or the Florida Building Code.

# 2. Applicability

Requests for Type II Waivers shall be limited to the Urban Redevelopment Area Overlay (URAO) in accordance with Art. 3.B.16.G, PRA Waivers.

# 3. Standards

When considering a Development Order application for a Type II Waiver, the BCC shall consider the standards indicated below. A Waiver, which fails to meet any of these standards, shall be deemed adverse to the public interest and shall not be approved.

- <u>a.</u> The waiver does not create additional conflicts with <u>other requirements</u> of the ULDC, and is consistent with the stated purpose and intent for the <u>Zoning district or Overlay</u>; **[Ord. 2010-022]**
- <u>b.</u> The waiver will not cause a detrimental effect on the overall design and development standards of the project, and will be in harmony with the general site layout and design details of the development; and, **[Ord. 2010-022]**
- <u>c.</u> The alternative design option recommended as part of the waiver approval, if granted, will not adversely impact adjacent properties. **[Ord. 2010-022]**

# HG. Development Order Amendment

# 1. General

A development order Development Order for a Class A conditional use Conditional Use, requested use Requested Use, or Class B conditional use Conditional Use, or Type II Waiver may be amended, extended, varied or altered only pursuant to the standards and procedures established for its original approval, or as otherwise set forth in this Section. Before any conditional/requested use such Development Order is amended, extended, varied or altered, the applicant shall demonstrate and the ZC/BCC shall find that a change of circumstances or conditional/requested use. [Ord. 2007-001]

# IH. Conditions of Approval

1. Class A. Conditional, / Requested Use, Type II Waiver, and Development Order Amendment

The DRO and ZC may recommend, and the BCC may impose, such conditions in a development order <u>Development Order</u> for a Class A conditional use <u>Conditional Use</u>, requested use <u>Requested Use</u>, <u>Type II Waiver</u>, or <u>development order amendment</u> <u>Development Order Amendment</u> that are necessary to accomplish the purposes of the Plan and this Code; ....

# Jł. Effect of Issuance of a Development Order

# 1. General

Issuance of a development order <u>Development Order</u> for a <u>conditional use</u> <u>Conditional Use</u>, requested use <u>Requested Use</u>, <u>Type II Waiver</u>, or DOA shall be deemed to authorize only the particular site configuration, layout and level of impacts ....

# Notes:

<u>Underlined</u> indicates <u>new</u> text. If being relocated destination is noted in bolded brackets [Relocated to:]. Stricken indicates text to be deleted.

# 2. Site Plan Compliance/Initiation of Use

The approval of a <u>development order</u> <u>Development Order</u> shall not ensure that subsequent approvals for other <u>development permits</u> <u>Development Permits</u> will be granted unless the relevant and applicable portions of this Code are met.

# Part 5. ULDC Art. 2.D.1, Development Review Officer (pages 34-37 of 80), is hereby amended as follows:

**Reason for amendments:** [Zoning] 1) Establish DRO Authority to amend BCC/ZC Approvals to incorporate Zoning Director Waivers; 2) Consolidate existing Zoning Director Waiver standards for Infill Redevelopment Overlay (IRO), Urban Redevelopment Area Overlay (URAO) and Lifestyle Commercial Center (LCC).

# 11 CHAPTER D ADMINISTRATIVE PROCESS

# 12 Section 1 Development Review Officer

# B. Application Types

- 1. The following types of development shall require approval of a master plan, site plan, subdivision plan, regulating plan and other types of plans listed in <u>Art. 2.A.1.G.3, Plan</u> <u>Requirements</u> by the DRO prior to the issuance of a building permit, commencement of any related land development activity, utilization of any use or approval granted by the BCC or ZC, or utilization of any use requiring approval by the DRO: **[Ord. 2009-040]** 
  - d. All proposed Development Orders within the UC<sub>7</sub> or UI or SD districts, excluding any improvements permitted under <u>Art. 1.E, Prior Approvals</u> or <u>Art. 1.F, Non-conformities</u>; [Ord. 2010-022]
  - j. Any amendment to a previously approved site plan; and
  - k. All subdivision of land, unless exempt; *and*,
  - I. All requests for Type I Waivers.

# G. Administrative Review

# 1. Amendments to BCC/ZC Approvals

- j. Modification to IRO or URAO Plans, provided that there are no conflicts with prior conditions of approval, any improvement or amenity used to garner support for a project, or testimony from Public Hearing(s); and, [Ord. 2010-005] [Ord. 2010-022]
- k. Requests for Type I Waivers.

1 2 3

4

5

6 7 8

9

10

13

14 15

16

17

18

19 20 21

22

23

24 25

26

27

28

29 30

31

32

33

34 35

36

38

39 40

41 42

43

44

45

46

47

48

49

50

51 52

53 54

55

56

57

58

# 37 Section 7 Type I Waiver

# <u>A.</u> Purpose

The purpose of Type I Waivers is to allow flexibility for mixed use or infill redevelopment projects, or site design or layout, where alternative solutions can be permitted, subject to performance criteria or limitations. Waivers are not intended to relieve specific financial hardship nor circumvent the intent of this Code. A Waiver may not be granted if it conflicts with other sections of this Code, or the Florida Building Code.

# B. Applicability

Requests for Type I Waivers shall apply to the following:

- 1. Infill Redevelopment Overlay (IRO), in accordance with Art. 3.B.15.G, IRO Waivers;
- 2. Urban Redevelopment Area Overlay (URAO), in accordance with Art. 3.B.16.G, PRA Waivers; and,
- 3. Lifestyle Commercial Center (LCC), in accordance with Art. 3.E.8.D, LCC Waivers.

# <u>C.</u> Standards

When considering whether to approve, approve with conditions, or deny a <u>Type I Waiver</u> request, the Zoning Director shall consider the following standards: **[Ord. 2010-022]** 

- 1. The waiver does not create additional conflicts with <u>other requirements</u> of the ULDC, and is consistent with the stated purpose and intent for the <u>Zoning district or Overlay</u>; [Ord. 2010-022]
- <u>2.</u> The waiver will not cause a detrimental effect on the overall design and development standards of the project, and will be in harmony with the general site layout and design details of the development; and, **[Ord. 2010-022]**

# Notes:

<sup>&</sup>lt;u>Underlined</u> indicates <u>new</u> text. If being relocated destination is noted in bolded brackets [Relocated to:]. Stricken indicates text to be deleted.

6

7

10

11

12

13

14 15

16

17

18

19

20

21 22

23

24

25

26

27

28 29

30 31

32 33

34

35 36

37 38

39 40

41

42

43

44

45

46 47

48

49

50

51

52 53

54

55

56

57

58

1

# 3. The alternative design option recommended as part of the waiver approval, if granted, will not adversely impact adjacent properties. [Ord. 2010-022]

#### Part 6. ULDC Art. 3.B.16, Urban Redevelopment Area Overlay (URAO) (pages 80-110 of 231), is hereby amended as follows:

Reason for amendments: [Zoning] The following amendments are being processed concurrently with amendments to the Comprehensive Plan being processed in Round 2011-01 with an anticipated effective date of Fall 2011. See "Summary of Key URAO Amendments."

#### 8 CHAPTER B **OVERLAYS**

#### 9 Section 16 Urban Redevelopment Area Overlay (URAO)

# A. Purpose and Intent

The purpose and intent of the Urban Redevelopment Area Overlay (URAO) is as follows: [Ord. 2010-022]

- Implement the concepts of the July 2007 Palm Beach County Urban Redevelopment Area Planning Study and Corridor Master Plan, prepared by the Treasure Coast Regional Planning 1. Council, inclusive of the 2009 Planning Division addendum; [Ord. 2010-022]
- Implement the Urban Redevelopment Area (URA) Objectives and Policies of the Plan, with 2. an emphasis on Priority Redevelopment Area (PRA) Policies; [Ord. 2010-022]
- Utilize Smart Growth and Form Based Coding principles to establish standards that create a 3. predictable regulatory framework and built form that improves the aesthetics of the streetscape and establishes, enhances the pedestrian realm and encourages redevelopment of the PRAs; [Ord. 2010-022]
- 4. Encourage a compact, mixed use and walkable development form, with an emphasis on safety, comfort and ecological responsibility; [Ord. 2010-022]
- Create an interconnected pedestrian-friendly street network that establishes parallel, 5. alternate vehicular routes between the PRAs and creates new blocks that are a walkable scale; [Ord. 2010-022]
- Advocate walking, cycling, mass transit or other modes of transportation as viable 6. alternatives to automobile use by encouraging the development of commercial, civic and recreational uses that provide for the daily needs of residents within walking distance; [Ord. 2010-022]
- 7. Promote mixed use development that balances housing with employment, commercial, and civic uses; [Ord. 2010-022]
- 8. Provide a variety of housing types to support residents of diverse ages, incomes, family sizes, ethnicities and lifestyles; [Ord. 2010-022]
- 9. Promote sustainability by integrating the social, economic and ecological needs of the community with overall regional, state and national policy advocating management of resources for future generations; **[Ord. 2010-022]** 10. Redevelop retail uses along the PRA corridors along stipulated street frontages; and, **[Ord.**
- 2010-022]
- 11. Simplify and facilitate the permitting process: and, [Ord. 2010-022]
- 12. To encourage redevelopment and revitalization of commercial corridors by establishing standards that recognize various opportunities, challenges and constraints. **Certain** standards may be altered through a Waiver process.

Reason for amendments: [Zoning] 1) Clarify that interconnectivity requirement applies to all Development Orders within the URAO; and, 2) All other URAO requirements only apply to the Priority Redevelopment Areas (PRAs) - meaning parcels having an Urban Center (UC) or Urban Infill (UI) FLU designation and corresponding Zoning district.

# **B.** Applicability

#### **FLU Designation** 1.

The requirements of the URAO shall only apply to parcels having an Urban Center (UC) or Urban Infill (UI) FLU designation, with exception to general requirements for interconnectivity in the URA between complementary neighboring land uses, unless permitted otherwise under Art. 1.E, Prior Approvals, Art. 1.F, Non-Conformities, or any other provisions herein. [Ord. <del>2010-022]</del>

# 1. Interconnectivity

Any Development Order within the boundaries of the URAO shall be subject to the requirements of Art. 3.B.16.F.5, Interconnectivity Standards.

**Priority Redevelopment Areas (PRAs)** <u>2.</u>

Any application for a Development Order or change in use for parcels with an Urban Center (UC) or Urban Infill (UI) FLU designation shall comply will all URAO requirements, unless

# Notes:

<u>Underlined</u> indicates <u>new</u> text. If being relocated destination is noted in bolded brackets [Relocated to:]. Stricken indicates text to be deleted.

1	permitted otherwise under Art. 1.E, Prior Approvals, Art. 1.F, Non-Conformities, or any other
2	provisions herein.
3	<u>3</u> 2. Boundaries
4	The exact boundaries of the URA are depicted in Map LU 3.1 of the Plan, but can be
5 6	generally described as being bound by Community Drive to the north, the Lake Worth Drainage District L-14 Canal to the south, I-95 to the east, and extending as far west as Jog
7	Road at some points. The UC and UI parcels are located within the Priority Redevelopment
8	Area, generally located along the east and west sides of Military Trail and Congress Avenue
9	and bordered by Southern Boulevard to the north and extend as far south as the Lake Worth
10	Drainage District L-8 Canal. Additional locations are along Lake Worth Road and 10th
11 12	Avenue North. The PRA boundaries are depicted in Maps LU 9.1 and 9.2 of the Plan. [Ord. 2010-022]
13	43. Other Overlays
14	Development Orders with UC or UI FLU designation may not be used in conjunction with any
15	other overlays. [Ord. 2010-022]
16	
	<b>Reason for amendments:</b> [Zoning] Deletion of Specialized Development (SD) District from the Plan allows for Zoning District Requirements to be simplified (consolidation prevents a list of one item "a" that
	would have been created due to deletion of SD district "b").
17	
18	<u>5</u> 4. Zoning District Requirements
19	The There are three Zoning districts permitted within the PRAs are as follows: Urban Center
20	(UC), and Urban Infill (UI) and Specialized Development (SD) districts. As of August 2010,
21 22	all parcels that opted in to the PRA and have a UC or UI FLU designation, were rezoned to the corresponding UC and UI districts (Zoning applications 2010-00667 and 00668,
23	respectively). Rezoning applications shall only be required for parcels which initially opted
24	out of the PRA and are applying for a concurrent FLU amendment to the UC or UI FLU
25	designation. [Ord. 2010-022]
26	a. UC and UI Districts
27 28	As of August 2010, all parcels that opted in to the PRA and have a UC or UI FLU designation, were rezoned to the corresponding UC and UI districts (Zoning applications
29	2010-00667 and 00668, respectively). Rezoning applications shall only be required for
30	parcels which initially opted out of the PRA, and have since processed or are applying for
31	a concurrent FLU amendment to the UC or UI FLU designation. [Ord. 2010-022]
32 33	<ul> <li>b. SD District The SD district is an optional district to accommodate projects that cannot conform to the</li> </ul>
33 34	mixed use requirements of the PRAs, or are generally desirable and contribute to the
35	furthering of County directions and characteristics of a livable community. Application for
36	a rezoning to the SD district shall be optional, and subject to the standards below: [Ord.
37	2010-022]
38 39	<ol> <li>Permitted Deviations The following deviations from the requirements of Art. 3.B.16, URAO shall be         Output         Description:         Descritting:         Descript</li></ol>
40	permitted within a SD district where approved by the BCC at time of a rezoning, or as
41	a DOA: [Ord. 2010-022]
42	a) Minimum standards for building types (new or existing structures), including
43 44	requirements for two stories, frontage, build to line, and other general placement
44 45	standards; and, <b>[Ord. 2010-022]</b> b) Location and configuration of uses. <b>[Ord. 2010-022]</b>
46	2) Standards for Approval of Deviations
47	When considering a Development Order application that includes any requests for
48	deviations, the BCC shall consider the extent to which development meets standards
49 50	a) through e) below. <b>[Ord. 2010-022]</b> a) The extent to which development of new buildings demonstrates similar mass
50 51	and disposition as illustrated in the PRA Master Plan. [Ord. 2010-022]
52	b) Redevelopment or expansion of existing structures that do not meet the building
53	placement requirements of the PRAs shall utilize innovative site design elements,
54	such as the introduction of plazas, squares, streets, or other urban configurations
55 56	to minimize any deviation from the purpose and intent of the URAO. [Ord. 2010- 022]
56 57	c) The density, intensity and maximum building height shall not exceed that which
58	would be allowed by the building types permitted in the applicable PRA Sub-area
59	Transect. [Ord. 2010-022]
60	d) The extent to which buildings front a street or usable open space area, and
61	should not feature principal entrances accessible from parking lots. [Ord. 2010-
62 63	0 <del>22]</del> e) Surface parking lots and outdoor uses shall be screened from view of streets,
64	usable open space areas, and abutting residential neighborhoods to the

# Notes:

<sup>&</sup>lt;u>Underlined</u> indicates <u>new</u> text. If being relocated destination is noted in bolded brackets [Relocated to:]. Stricken indicates text to be deleted.

1	maximum extent feasible by the use of a street-wall or incompatibility buffers.
2	[Ord. 2010-022]
3	3) Specific Deviations- Congress Avenue
4	The following deviations shall be allowed by right upon approval of a rezoning to the
5	SD: [Ord. 2010-022]
6	a) Between the L-14 Canal and Melaleuca Lane/6th Avenue South - office and
7	other medical related uses are exempt from use restrictions for Mixed Use Type
8	II Buildings for the 2nd story; or, [Ord. 2010-022]
9	b) Between Melalueca Lane/6th Avenue South and Lake Worth Road - residential
10	and commercial uses oriented to serve and support the educational and
11	residential needs of Palm Beach Community College are allowed and
12	encouraged. [Ord. 2010-022]
13	4) Conditions of Approval
14	In granting approval of a rezoning to the SD District, the BCC may adopt conditions
15	of approval that address the goals ands objectives of the PRA Master Plan and
16	implementing Policies of the Plan. [Ord. 2010-022]
17	5. Prior Approvals, Non-conformities and Continuation/Change of Uses
18	The list of allowable uses permitted for any previously approved Development Orders that do
19	not comply with the requirements of this section shall be in accordance with Table 3.B.16.F -
20	PRA Permitted Use Schedule. [Ord. 2010-022]
21	C. Future Land Uses and Density/Intensity
22	Deviations from <u>FLU and Density/Intensity requirements</u> this section shall be prohibited. <b>[Ord.</b>
23	2010-022]
24	1. Density and Intensity
25	The maximum density and intensity for a PRA Development Order shall only be limited by
26	any applicable site development requirements of this code, or the PRA TCEA (TE Policy 1.2-
27	v of the Plan), and the physical constraints of the site. [Ord. 2010-022]
28	2. Density Bonus Program-Prohibitions
29	The use of TDR, AFH or WHP density bonus incentives are not eligible within the PRAs.
30	[Ord. 2010-022]
31	3. Required Workforce Housing Units
32	Residential projects comprised of 10 units or more shall comply with Art. 5.G.1, Workforce
33	Housing Program. [Ord. 2010-022]
34	4. Mixed Use
35	Only those projects that are subject to the requirements of the PRA TCEA may be required to
36	develop as mixed use. [Ord. 2010-022]
37	D. Application Requirements
38	1. Pre-Application Conference (PAC)
39	All PRA applications requiring DRO approval shall require a PAC pursuant to procedures in
40	Art. 2.A.1.E, Pre-Application Conference, with exception to amendments to prior approvals
40 41	and non-conformities that do not comply with the provisions of the URAO. [Ord. 2010-022]
42	
74	<b>Reason for amendments:</b> [Zoning] Deletion of redundant requirements listed under Art. 2.A.1.G.3, Plan
	Requirements – which is sufficiently referenced here.
43	
43 44	2. Plan Requirements
44 45	Required plans shall comply with Art. 2.A.1.G.3, Plan Requirements , and the following:
45 46	[Ord. 2010-022
	a. Other Plans
47 48	The DRO shall approve a Master Sign Plan, and a Regulating Plan or Alternative Design
48 49	Standards. [Ord. 2010-022]
49 50	<del>Standards. [Ord. 2010-022]</del> 3. Waivers
50 51	An applicant may apply for a waiver from a specific regulation if listed in Table 3.B.17.G, PRA
52	Waivers. [Ord. 2010-022]
53	
55	Dessen for emendmenter [Zerical 1] Administrative Maiver Chanderde have been releasted and
	<b>Reason for amendments:</b> [Zoning] 1) Administrative Waiver Standards have been relocated and
	consolidated with other similar standards in Art. 2, Development Review Procedures; and, 2) The deletion
	of the SD District and the subsequent creation of "Alternative Standards" in the Plan will allow for the
	creation of Legislative Waivers, for which standards will also be added into Art. 2, while the scope and
	limitations will be added to existing Table 3.B.17.G, PRA Waivers, as included toward the end of this
E A	amendment.
54	e Ctenderde
55 50	a. Standards
56 57	An application for a waiver shall be submitted in a form specified by the Zoning Director.
57	When considering whether to approve, approve with conditions, or deny a waiver
58	request, the Zoning Director shall consider the following standards: [Ord. 2010-022]
59 60	1) The waiver does not create additional conflicts with this Section of the ULDC, and is
60	consistent with the stated purpose and intent for the URAO; [Ord. 2010-022]
	Notes:
	<u>Underlined</u> indicates <u>new</u> text. If being relocated destination is noted in bolded brackets [Relocated to:].
	Stricken indicates text to be deleted.

design details of the development; and, [Ord. 2010-022]

2) The waiver will not cause a detrimental effect on the overall design and development

An appeal of the Zoning Director's decision shall be made to the Zoning Commission pursuant to Art, 2.A.1.S.1, Non-Judicial Relief, in an application form specified by the

granted, will not adversely impact adjacent properties. [Ord. 2010-022]

standards of the project, and will be in harmony with the general site layout and

The alternative design option recommended as part of the waiver approval, if

3)

Appeal

9

10

11 12

13

14

15 16

17

18

19

20

21 22

23 24

25

26

27

28 29

30 31

32

33

34

35 36

37

38 39

40

41

42 43

44

45

46 47

48

49

50

51

52

53 54

55

56 57 58

59 60

Reason for amendments: [Zoning] 1) Deletes redundant language addressed under Purpose and Intent; and, 2) Relocates specific requirements to Art. 3.B.16.F, PRA Design and Development Standards, to improve ease of use.

**PRA General Design Standards** PRA Development Orders shall be designed in a manner that establishes an enhanced strian environment by providing a functional interface with perimeter streets, neighborhoods and adjacent uses. This is accomplished by regulating the following: building and parking disposition, building configuration, function and intensity, site layout; interconnectivity; provision of an enhanced streetscape and usable pedestrian amenities. [Ord. 2010-022] **Built Form Regulates Uses Permitted** 4.

The PRA requirements are modeled after the concept of a form based code and seeks to establish a precise and predictable set of regulations to dictate the placement of buildings and site improvements with less emphasis on the regulation of uses. However, the PRAs also serve to implement the concepts of the TCRPC Corridor Plans by establishing limits on building height, mix of uses, and uses by floor, to ensure that development will serve the needs of residents while mitigating adverse impacts to existing neighborhoods. [Ord. 2010-022]

# 2. Streets, Access and Interconnectivity

Zoning Director. [Ord. 2010-022]

Blocks, streets and alleys are the fundamental components for creating traditional neighborhoods. Blocks are formed by streets which provide an interconnected pedestrian and vehicular circulation system, while regulating the physical and functional relationship between buildings and open space. To improve the pedestrian environment are detailed with pedestrian crossings, street trees, and traffic calming measures such as on-street parking. Regulating block sizes, vehicular access points, and the use of alleys to access parking and service areas are intended to disperse traffic to create a more pedestrian friendly oriented form of development. The alley is located behind buildings, to allow buildings to face and have access directly from the street. Alleys lessen necessary trips on the thoroughfare and provide a physical separation between the existing residential neighborhoods and redevelopment. [Ord. 2010-022]

# **Frontage Classifications**

Frontage classifications define the details of the pedestrian realm located between the public R-O-W or internal streets and the build facade. Three frontage types are established, as follows: Slip Street, Primary, and Secondary. The default location for the PRA Frontage Types shall be in accordance with Maps LU 9.1 and LU 9.2, Urban Redevelopment Area Regulating Plan. [Ord. 2010-022]

#### Slip Street Frontage a.

The Slip Street is an optional designation for areas that were determined to have sufficient depth to accommodate landscaping along the existing thoroughfare, a one-way vehicular lane, a parallel parking lane, and a wide pedestrian zone. Applicants in areas designated for Slip Streets are encouraged to utilize this frontage type when identified on Maps LU 9.1 and LU 9.2, or in the following instances:

1. The parcel, or group of parcels, has 400 feet of frontage; or

2. The parcel, or group of parcels, is located between two side streets; or

3. The parcel, or group of parcels, is located adjacent to an existing slip street.

Applicants may opt to utilize the slip street in areas not designated for slip street, provided the parcel or group of parcels has at least 400 feet of frontage where a Primary Frontage type is identified. [Ord. 2010-022]

This space intentionally left blank.

# Notes:

<u>Underlined</u> indicates <u>new</u> text. If being relocated destination is noted in bolded brackets [Relocated to:]. Stricken indicates text to be deleted.

Figure 3.B.16.E – Typical Example of Slip Street Frontage



[Ord. 2010-022]

# b. Primary Frontage

Primary Frontages are located along adjacent thoroughfares or new internal streets, and accommodate a wide pedestrian zone, lined by the main building façade and entrance(s). [Ord. 2010-022]



# Figure 3.b.16.E - Typical Example of Primary Frontage

[Ord. 2010-022]

# Secondary Frontage

Secondary frontages are located along existing side streets that intersect the main commercial thoroughfare, or new internal side streets. Secondary frontages provide a planting strip for street trees and a pedestrian zone appropriate for less intense uses and building sides. **[Ord. 2010-022]** 

This space intentionally left blank.

# Notes:

<u>Underlined</u> indicates <u>new</u> text. If being relocated destination is noted in bolded brackets [Relocated to:]. Stricken indicates text to be deleted.

*Italicized* indicates text to be relocated. Source is noted in bolded brackets [Relocated from: ]. .... A series of four bolded ellipses indicates language omitted to save space.

Figure 3.B.16.E – Typical Example of Secondary Street Frontage

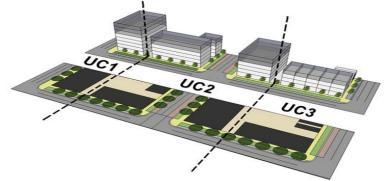


# [Ord.2010-022]

# 4. PRA Transect Zones (TZ)

Transect Zones are distinct categories that define and organize density and intensity ranging from the most urban to the least urban. The URAO establishes the Urban Center (UC) and Urban Infill (UI) FLU designations for the PRAs, and further refines these designations using sub-areas as transect zones. Transect zones facilitate the development of urban forms while providing for gradual transitions in building scale and use intensity, rather than rigid distinctions. The default location for the URAO Transect Zones shall be in accordance with the PRA GIS Regulating Plan maintained by PZB. **[Ord. 2010-022]** 





# [Ord. 2010-022]

12	
13	a. Urban Center (UC) Sub-area Transects
14	The UC is designated at prominent intersections and is the most intense PRA district,
15	typically comprised of larger interconnected commercial and buildings containing a wide
16	variety of uses, of at least two stories in height that create a continuous street wall along
17	designated street frontages. A well-balanced mix of residential, commercial, civic, and
18	recreational uses is encouraged, but may also be a requirement of the PRA TCEA. The
19	UC is broken down into three distinct Sub-areas, as follows: [Ord. 2010-022]
20	1) UC 1 Sub-area
21	The most intense Sub-area accommodates the most intense types of uses and
22	largest building scale permitted in the PRAs. Building heights shall be at least two
23	stories and are permitted up to five stories by right, with green building incentives
24	allowing up to eight stories for certain building types. [Ord. 2010-022]
25	2) UC 2 Sub-area
26	This Sub-area allows for the same intensity of uses, but begins a physical transition
27	to the UC 3 Sub-area. Buildings shall be at least two stories in height and are
28	permitted up to four stories by right, with green building incentives allowing up to six
29	stories for certain building types. [Ord. 2010-022]
30	<del>3) UC 3 Sub-area</del>
31	The least intense UC Sub-area intended to provide for a transition between the more
32	intense UC 1 and 2 Sub-areas, and abutting residential neighborhoods or adjacent UI
33	Sub-areas. Buildings shall be at least two stories in height and are limited to a
34	maximum of three stories by right. [Ord. 2010-022]
35	

# Notes:

<u>Underlined</u> indicates <u>new</u> text. If being relocated destination is noted in bolded brackets [Relocated to:]. Stricken indicates text to be deleted.

Figure 3.B.16.e – PRA Transect Zones and Sub-areas

# [Ord. 2010-022]

1

0

21

22

23 24

25

26 27

28

29

30

31

32

33

34

35

36 37

38

39

40

41 42

43

44

2	
3	b. Urban Infill (UI) Sub-area Transects
4	The UI accommodates mixed use redevelopment along the corridors, while providing a
5	transition to the adjacent, existing residential neighborhoods. The UI is broken down into
6	two distinct sub-areas, as follows: [Ord. 2010-022]
7	1) UI 1 Sub-area
8	A moderately intense Sub-area accommodating commercial, mixed use, and
9	residential uses. Building heights up to three stories are permitted by right, with
10	green building incentives allowing up to four stories for some building types. [Ord.
11	<del>2010-022]</del>
12	2) UI 2 Sub-area
13	The least intense UI Sub-area providing for a gradual transition between the UI 1
14	Sub-area and adjacent residential areas. Buildings shall be at least two stories in
15	height and are limited to a maximum of three stories by right. [Ord. 2010-022]
16	c. TZ Sub-area Deviations
17	The DRO shall have to authority to allow deviations to the location and boundaries of the
18	default UC or UI Sub-area Transects illustrated in the PRA GIS Regulating Plan, where in
19	compliance with the standards of Table 3.B.16.E, PRA Sub-Area Transect Standards.
20	[Ord. 2010-022]

## Table 3.B.16.E – PRA Sub-area Transect Standards

		Ŧ	ransect Zone		
Parcel Standards	UC 1	UC 2	UI 1	UC 3	UI 2
Minimum Setback from Abutting Residential	400 ft.	<del>200 ft.</del>	<del>200 ft.</del>	N/A	<del>N/A</del>
[ORD. 2010-022]					

**Reason for amendments:** [Zoning] Building type requirements are proposed to be deleted in Plan text amendments, and do not need to be relocated.

## 5. Building Types

Six general building types are permitted in the PRAs; however the variation of building height by transect zones in effect yields a wider range of buildings. Permitted building types are determined by Sub-area Transect, and deviations shall be prohibited unless except where permitted by the Specialized Development district. **[Ord. 2010-022]** 

a. Mixed Use

A two to six story mixed use building having retail or other non-residential uses at street level, residential units or office uses located on the second floor, and exclusively residential uses on the remaining floors. **[Ord. 2010-022]** 

# b. Block Building

A two to eight story building limited to the UC Sub-areas, accommodating a predominant single use such as offices, other type of employment center, or residential uses. The provision of ground floor retail or non-residential uses serving the needs of building tenants is encouraged. **[Ord. 2010-022]** 

c. Liner Building

A two to six story building limited to the UC 1 and 2 Sub-areas, used to conceal parking garages, offices or other non-residential structures from view of streets or residential neighborhoods. Liner buildings shall have retail or other non-residential uses at street level, with residential or office uses in the upper floors, may be attached to or have rear alley access between the structure to be concealed, and shall be the same height or greater than the use to be concealed. **[Ord. 2010-022]** 

# Notes:

<u>Underlined</u> indicates <u>new</u> text. If being relocated destination is noted in bolded brackets [Relocated to:]. Stricken indicates text to be deleted.

d. Civic Building 1 An architecturally distinctive building comprised of or appearing to be between two to six 2 3 stories, of which a minimum of sixty percent of building area is used to accommodate 4 public or private civic uses. Limited retail or non-residential uses in the form of 5 storefronts or second floor offices serving the needs of the community or building tenants are encouraged. Residential uses providing for workforce of affordable housing are also 6 7 encouraged. A civic building may also front a plaza, courtyard or square. [Ord. 2010-8 **022]** 9 **Row House** 10 A two to four story town house, or multi-family building built with similar characteristics, 11 with accessory structures, vehicular access and parking located to the rear of the building. [Ord. 2010-022] 12 **Apartment Building** 13 f. A two to four story multi-family residential building. The principal entrance is typically 14 recessed from the sidewalk via a courtyard, forecourt or other similar means. A limited 15 amount of ground floor retail or non-residential uses may be permitted to provide for the 16 needs of tenants where fronting usable open space areas or a primary street frontage. 17 18 [Ord. 2010-022] 19 **Parking and Loading** 6. Parking and loading for each tenant shall be located behind buildings or a street wall. 20 Parking shall only be permitted in front of buildings in the form of on-street parking. [Ord. 21 22 2010-022 23 7. Streetscape and Usable Open Space Examples of required PRA streetscape improvements include: [Ord. 2010-022] 24 25 A pedestrian oriented streetscape along all street frontages; [Ord. 2010-022] 26 Plazas, squares and other forms of usable open space in front of or adjacent to buildings; b. 27 [Ord. 2010-022] 28 Additional sidewalks or pathways to establish a complete pedestrian circulation network 6. 29 that links all uses and parking lots to perimeter street frontages; and, [Ord. 2010-022] 30 Accommodations for Art. [Ord. 2010-022] d. 31 Landscape and Open Space Transitional Elements 8-Landscaping in the PRA shall be in an urban form that compliments the intended intensity 32 and density of the PRA corridors, with an emphasis on the use of materials and design that 33 enhances pedestrian areas, allows for improved visual surveillance from building windows, 34 35 but also minimizes impacts to adjacent residential developments. Drainage retention areas, preserves and other similar low intensity open space areas shall be located to provide a 36 transition between commercial uses and existing adjacent residential neighborhoods, or 37 38 parcels with a residential FLU designation, when possible. [Ord. 2010-022] 39 Reason for amendments: [Zoning] 1) Relocate permitted use schedule for PRAs; 2) Clarify applicability of URAO for parcels located outside of the PRA or having opted out of the PRA Future Land Use Amendment process; and, 3) Clarify applicability of PRA Use Matrix for existing development for parcels with UC or UI Zoning.

# E. PRA Use Matrix

40 41

42 43 44

45

46 47 48

53

54

60

61

62

63 64

<u></u>	<u>rn</u>	A OSE MALTIX
	The	e list of uses permitted within the URAO shall be in accordance with the following.
	<u>1.</u>	Standard Districts, PDDs or Other Overlays
		Uses permitted in standard Zoning districts, PDDs or other Zoning Overlays shall be in
		accordance with Table 4.A.3.A, Use Matrix, Table 3.E.1.B, PDD Use Matrix, or any applicable
		Art. 3.B, Overlays, use matrices.
	2.	UC or UI Districts
	_	The list of permitted land uses for parcels with UC or UI Zoning shall be in accordance with
		Table 3.B.16.F, PRA Permitted Use Schedule, and the following:
		a. Right to Continue or Change Uses
		Those uses that were legally established prior to the adoption of Zoning Resolutions R-
		10-1344 and R-10-1345 (Applications 2010-00667 and 00668, UC and UI Districts,
		respectively) shall be permitted to continue in accordance with Art. 1.E, Prior Approvals,
		or 1.F, Non-conformities. A change in use shall only be permitted if the proposed use
		complies with all of the following:
		1) Listed in Table 3.B.16.F, PRA Use Matrix;
		2) Does not exceed the limitations of Art. 1.F, Non-conformities;
		3) Is entirely located within existing buildings; and,
		4) Sufficient parking is provided in accordance with the minimum parking requirements
		of Art. 6, Parking, inclusive of the minimum parking requirements of Table 6.A.1.B,
		Minimum Off Street Parking and Loading Requirements. Previously approved PDDs
		may apply any vested parking requirements in accordance with Art. 1.E, Prior
		Approvals, with exception to applications for Conditional Uses.
		b. New Uses in Compliance PRA Requirements

# Notes:

<u>Underlined</u> indicates <u>new</u> text. If being relocated destination is noted in bolded brackets [Relocated to:]. Stricken indicates text to be deleted.

Italicized indicates text to be relocated. Source is noted in bolded brackets [Relocated from: ]. .... A series of four bolded ellipses indicates language omitted to save space.

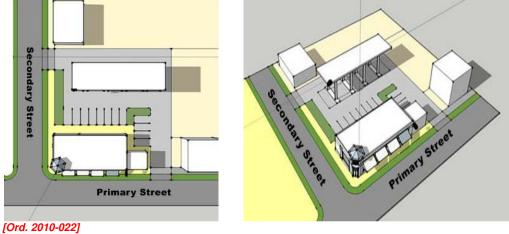
<u>3.</u>	New Uses for Development Orders for new construction of buildings, structures or outdoor uses that complies with all PRA requirements, including any approved Waivers shall be permitted in accordance with Table 3.B.16.F, PRA Use Matrix for the applicable Zoning District and Transect Zone. Variances or Waivers shall not be permitted from the requirements of Table 3.B.16.F, PRA Permitted Use Schedule. Uses Permitted by Building Floor	<u>s.</u> e
	<u>a.</u> <u>Non-residential Uses</u> <u>Non-residential uses shall be limited to the first floor, except for the following:</u>	
	1) 2 <sup>nd</sup> floor: general retail sales, restaurants, dispatching office, cocktail lounge	э,
	personal services, printing and copying services, self service storage, assembly	
	uses, fitness center, and laboratory uses;	
	2) <u>All other floors: broadcast studio, financial institution, hotel, medical or dental office</u> business or professional office, college or university, elementary or secondary	
	schools, hospital or medical center, and data information processing; and,	Y
	3) Parking garages shall be permitted on all floors when in compliance with Line	er
	Building or Street Wall requirements.	_
	b. <u>Residential Uses</u>	
	Residential uses may be permitted on any floor, with exception to the following: <u>1)</u> Where located in the same building as non-residential uses, residential uses shall	л
	either be located above or internally separated from any non-residential uses; and,	<u>.11</u>
	2) Single Family Dwelling Units shall not be permitted to front Slip Street or Primary	y
	Frontages.	
<u>4.</u>		
	Additional standards are established for non-residential outdoor uses, excluding passive recreation areas. <u>ATMs</u> , or other similar uses, to ensure compatibility with the streetscape	
	usable open space areas, and any abutting residential uses or parcels with a residential FL	
	designation. [Ord. 2010-022]	
	a. Residential Setbacks	
	Outdoor uses shall be setback a minimum of 200 feet from any abutting non-PRA	
	residential use or parcel with a residential future land use designation, unless approved by the BCC as <u>a Waiver</u> or in conjunction with a Conditional Use approval. This sha include vehicular access and parking for vehicular related uses such as gasoline sales	all S,
	car washes, or drive through facilities, excluding uses such as passive parks, plazas and squares. [Ord. 2010-022]	<u>a</u>
	<u>b.</u> Screening	
	Outdoor uses excluding uses such as outdoor dining uses in compliance with Posidentia	ы
	Outdoor uses, excluding uses such as outdoor dining uses in compliance with Residentia Setbacks, walk up Restaurant take out windows, shall be screened from all streets by the	
	Outdoor uses, excluding uses such as outdoor dining uses in compliance with Residentia Setbacks, walk up Restaurant take out windows, shall be screened from all streets by the use of a Street Wall comprised of either or a combination of the following: [Ord. 2010	e
	Setbacks, walk up Restaurant take out windows, shall be screened from all streets by the use of a Street Wall comprised of either or a combination of the following: [Ord. 2010 022]	e
	<u>Setbacks, walk up Restaurant take out windows, shall be screened from all streets by the use of a Street Wall comprised of either or a combination of the following:</u> [Ord. 2010 022] <u>1)</u> Buildings or similar structures; or, [Ord. 2010-022]	)-
	Setbacks, walk up Restaurant take out windows, shall be screened from all streets by the use of a Street Wall comprised of either or a combination of the following: [Ord. 2010 022]	e )- )r r.
	<ul> <li><u>Setbacks, walk up Restaurant take out windows, shall be screened from all streets by the use of a Street Wall comprised of either or a combination of the following:</u> [Ord. 2010 022]         <ol> <li><u>Buildings or similar structures; or, [Ord. 2010-022]</u></li> <li><u>A five foot wide landscape strip that includes a minimum 30 inch high hedge o concrete wall, and canopy, multi-trunk or flowering trees planted 30 feet on center Breaks to allow for pedestrian or vehicular access shall be permitted.</u> [Ord. 2010 022]</li> <li><u>Drive-through Uses and Gasoline Service Facilities</u></li> </ol> </li> </ul>	0r r.
	<ul> <li><u>Setbacks, walk up Restaurant take out windows, shall be screened from all streets by the use of a Street Wall comprised of either or a combination of the following:</u> [Ord. 2010 022]         <ol> <li>Buildings or similar structures; or, [Ord. 2010-022]</li> <li>A five foot wide landscape strip that includes a minimum 30 inch high hedge o concrete wall, and canopy, multi-trunk or flowering trees planted 30 feet on center Breaks to allow for pedestrian or vehicular access shall be permitted. [Ord. 2010 022]</li> <li>Drive-through Uses and Gasoline Service Facilities</li></ol></li></ul>	9 )- )- <i>r.</i> )-
	<ul> <li><u>Setbacks, walk up Restaurant take out windows, shall be screened from all streets by the use of a Street Wall comprised of either or a combination of the following:</u> [Ord. 2010 022]         <ol> <li><u>Buildings or similar structures; or, [Ord. 2010-022]</u></li> <li><u>A five foot wide landscape strip that includes a minimum 30 inch high hedge o concrete wall, and canopy, multi-trunk or flowering trees planted 30 feet on center Breaks to allow for pedestrian or vehicular access shall be permitted.</u> [Ord. 2010 022]</li> </ol> </li> <li><u>Drive-through Uses and Gasoline Service Facilities</u>         All drive-through lanes and gasoline service areas, inclusive of pump islands, canopies and queuing areas shall be located behind buildings or the Street Wall screening         Content Street Wall complexity of the street Wall screening         Content Street Wall Complexity of the street Wall screening         Content Street Wall Complexity of the street Wall screening         Content Street Wall Complexity of the street Wall screening         Content Structures         Content Structures</li></ul>	<u>or</u> )- <i>r</i> . )-
	<ul> <li><u>Setbacks, walk up Restaurant take out windows, shall be screened from all streets by the use of a Street Wall comprised of either or a combination of the following:</u> [Ord. 2010 022]         <ol> <li><u>Buildings or similar structures; or, [Ord. 2010-022]</u></li> <li><u>A five foot wide landscape strip that includes a minimum 30 inch high hedge o</u> concrete wall, and <u>canopy, multi-trunk or flowering trees planted 30 feet on center Breaks to allow for pedestrian or vehicular access shall be permitted. [Ord. 2010 022]</u></li> </ol> </li> <li><u>Drive-through Uses and Gasoline Service Facilities</u>         All drive-through lanes and gasoline service areas, inclusive of pump islands, canopies and queuing areas shall be located behind buildings <u>or the Street Wall screening requirements above</u>, and shall be consistent with Figure 3.B.16.F, Typical Gasoline     </li> </ul>	<u>or</u> )- <i>r.</i> )-
	<ul> <li><u>Setbacks, walk up Restaurant take out windows, shall be screened from all streets by the use of a Street Wall comprised of either or a combination of the following:</u> [Ord. 2010 022]         <ol> <li><u>Buildings or similar structures; or, [Ord. 2010-022]</u></li> <li><u>A five foot wide landscape strip that includes a minimum 30 inch high hedge o</u> concrete wall, and <u>canopy, multi-trunk or flowering trees planted 30 feet on center Breaks to allow for pedestrian or vehicular access shall be permitted. [Ord. 2010 022]</u></li> </ol> </li> <li><u>Drive-through Uses and Gasoline Service Facilities</u>         All drive-through lanes and gasoline service areas, inclusive of pump islands, canopies and queuing areas shall be located behind buildings <u>or the Street Wall screening requirements above</u>, and shall be consistent with Figure 3.B.16.F, Typical Gasoline Service Facilities.     </li> </ul>	or r. )- s, g e ss
	<ul> <li><u>Setbacks, walk up Restaurant take out windows, shall be screened from all streets by the use of a Street Wall comprised of either or a combination of the following:</u> [Ord. 2010 022]         <ol> <li><u>Buildings or similar structures; or, [Ord. 2010-022]</u></li> <li>A five foot wide landscape strip that includes a minimum 30 inch high hedge of concrete wall, and canopy, multi-trunk or flowering trees planted 30 feet on center Breaks to allow for pedestrian or vehicular access shall be permitted. [Ord. 2010 022]</li> </ol> </li> <li><u>Drive-through Uses and Gasoline Service Facilities</u>         All drive-through lanes and gasoline service areas, inclusive of pump islands, canopies and queuing areas shall be located behind buildings or the Street Wall screening requirements above, and shall be consistent with Figure 3.B.16.F, Typical Gasoline Service Facilities that are located inside a building or side façade, subject to approval by the County Engineer, where designed similar to Figure     </li> </ul>	or )- )- s, g e s le
	<ul> <li><u>Setbacks, walk up Restaurant take out windows, shall be screened from all streets by the use of a Street Wall comprised of either or a combination of the following:</u> [Ord. 2010 022]         <ol> <li><u>Buildings or similar structures; or, [Ord. 2010-022]</u></li> <li><u>A five foot wide landscape strip that includes a minimum 30 inch high hedge of concrete wall, and canopy, multi-trunk or flowering trees planted 30 feet on center Breaks to allow for pedestrian or vehicular access shall be permitted.</u> [Ord. 2010 022]</li> </ol> </li> <li><u>Drive-through Uses and Gasoline Service Facilities</u>         All drive-through lanes and gasoline service areas, inclusive of pump islands, canopies and queuing areas shall be located behind buildings or the Street Wall screening requirements above, and shall be consistent with Figure 3.B.16.F, Typical Gasoline Service Facilities and Figure 3.B.16.F, Typical Drive-through Configurations. Exceptions shall be permitted for drive through facilities that are located inside a building or side     </li> </ul>	or )- )- s, g e s le

Notes:

<sup>&</sup>lt;u>Underlined</u> indicates <u>new</u> text. If being relocated destination is noted in bolded brackets [Relocated to:]. Stricken indicates text to be deleted.

*Italicized* indicates text to be relocated. Source is noted in bolded brackets [Relocated from: ]. .... A series of four bolded ellipses indicates language omitted to save space.

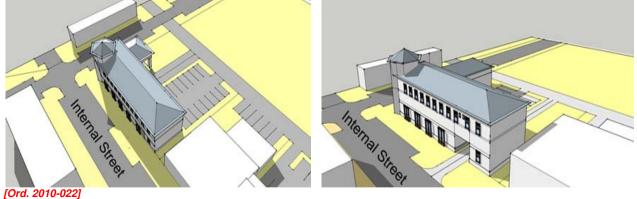




2

1





This space left blank intentionally.

Notes:

<u>Underlined</u> indicates <u>new</u> text. If being relocated destination is noted in bolded brackets [Relocated to:]. Stricken indicates text to be deleted.

1

2

**Reason for amendments:** [Zoning] 1) Delete Specialized Development (SD) District category; 2) Allow for uses previously limited to the SD District to be permitted in UC and UI; 3) Require Class A Conditional Use Approval for uses that might adversely impact the public or adjacent residential properties; and, 4) Provide for streamlined approvals of some uses that typically require BCC approval where located in the more intense Transect Zones, as a redevelopment incentive; and, 5) Add new uses previously not permitted, based on public or interested party input, as permitted by concurrent amendments to the Plan.

# Table 3.B.16.E-F – PRA Permitted Use Matrix Schedule (1)(2)

						b-Zone	. ,	
Use Type	UC 1	UC 2	UC 3	UI 1			Non-Conforming (3)	Note
Residential Uses								
Single Family	P	P	<u>P</u>	<u>P</u>	<u>P</u>			<u>122</u>
Zero Lot Line	D	D	D	<u>D</u>	<u>D</u>			<u>142</u>
Townhouse	<u>D</u>	D	D	D	D	Đ		132
Multi-family	D	D	D D	D	D	₽		82
Accessory Dwelling Congregate Living Facility, Type <u>1</u>	D D	D D	D	D	D	₽		1 34
Congregate Living Facility, Type 2 II	D	D	D	D	D	Ð		34
Congregate Living Facility, Type 2 III	D	D	D	D	D	Ð		34
Estate Kitchen	D	D	D	D	D			48
Garage Sale	Р	Р	₽₽	₽₽	<u>P</u> <del>D</del>	₽		60
Guest Cottage	<u>D</u>	D	D	D	D	Ð		66
Home Occupation	<u>P</u> Đ	₽₽	<u>₽</u> ₽	<u>₽</u> ₽	<u>P</u> Đ	Đ		70
Kennel, Type I (Private)	<u>D</u>	<u><u>D</u></u>	D	D	D	₽		73
Nursing Convalescent Facility Security or Caretaker Quarters	D	D D	D D	D	D	Ð		90 119
Commercial Uses						•		113
Adult Entertainment	S	S		S	1	Ş		2
Auction, Enclosed	D	D	D	D	D	•		16
Auto Paint or Body Shop	A	A	A	Ā	Ā	A		17
Auto Service Station Gas and Fuel Retail	Ā	A	Ā	A	Ā	A		18
Bed and Breakfast	D	D	D	D	D	₽		20
Broadcast Studio	D	D	D	D	D	Đ	Ð	21
Building Supplies						A		22
Car Wash	<u>D</u>	<u><u>D</u></u>		D		A	D	25
Catering Services Convenience Store	D	D D	D D	D	D	Ð	Ð	26 36
Convenience Store with Gas Sales	D	D	D	D	D	A		30
Day Labor Employment Service	Ā	A	A	Ā	Ā			41
Dispatching Office	D	D	D	D	D	Ð		42
Dog Daycare	D	D	D	D	D	Ð	₽	43
Financial Institution	DF	<u>D</u> F	<u>D</u> F	DF	DF	F	Ł	55
Flea Market, Open	<u>A</u>	<u>A</u>	<u>A</u>	<u>A</u>	<u>A</u>			<u>58</u>
Flea Market, Enclosed	D	D	D	D	D	Đ		57
Funeral Home or Crematory Green Market	D D	D D	D D	D D	D D	A D		59 64
Hotel, Motel, SRO, Rooming and	D	D	D	U		Ð		04
Boarding	D	D	D	D	D	Ð		72
Kennel, Type II (Commercial)				Ð		A		74-1
Kennel, Type III (Commercial Enclosed)	D	D	D	D	D	₽		74-2
Kennel, Type IV (Animal Shelter)	<u>A</u>	<u>A</u>	<u>A</u>	<u>A</u>	<u>A</u>			<u>74-3</u>
<u>Kiosk</u>	<u>D</u>	<u>D</u>	<u>D</u>		D		<b>D</b>	<u>75</u>
Laundry Services	D D	D D	D	D	D	Ð	₽	78
Lounge, Cocktail Medical or Dental Office	D	D	A D	D	A D	₽ ₽	<u>P</u>	79 83
Monument Sales, Retail	D	D	D	D	D	•	<b>F</b>	86
Office, Business or Professional	D	D	D	D	D	Ð	P	91
Parking Garage, Commercial	D	D	D	D	D	Đ		95
Note:								
<ol> <li>Any outdoor uses shall comply with building type and floor location.</li> </ol>	<u>h Art. 4</u> .	<u>B.16.E.</u>	4, Resid	dential	Setba	<u>cks</u> <del>Fu</del>	rther restrictions may de	<del>pend on</del>
2. Any project that wishes to operate	a use v	vith a dr	ive-thru	must	receive	e a Spec	cialized District designat	ion.
<b><u>2</u> 3.</b> Those uses that were legally esta	ablished	prior to	the ac	loption	n of Zo	ning Re	esolutions R-10-1344 an	d R-10-
1345 (Applications 2010-00667 a								
in accordance with Art. 1.E, Prior limitations of Art. 3.B.16.E.2.a, R	Approv	ais, or Continue	<u>1.F, NO</u> 2 or Ch	ange	ormitie Lise	<u>is. Cha</u> Naw us	inge in use permitted su	oforming
prior approvals.	ignt to t	Jonunu		ange	036.	1 <del>10 W US</del>		<del>orming</del>
Key:								
P Permitted by Right (limited to new	uses pr	ermitted	for non	-confo	rmina	prior an	provals).	
S Permitted subject to Special Perm				20110		ener up	<u> </u>	
D Permitted subject to DRO approva								
<u>B</u> Permitted subject to Zoning Comm								
A Permitted subject to Board of Cou								
Limited use - Permitted in the L								
E Standards, and shall not include a as fueling stations or vehicle sales					i <del>er sim</del>	Har outo	aoor venicular related us	es such
as tubing stations of vehicle sales		ai uispie	y or sit	nay <del>u</del> .				

# Notes:

<u>Underlined</u> indicates <u>new</u> text. If being relocated destination is noted in bolded brackets [Relocated to:]. Stricken indicates text to be deleted.

# Table 3.B.16.E-F – PRA Permitted Use Matrix Schedule (1)(2)

	<u> </u>					b-Zone		
Use Туре	UC 1	UC 2	UC 3				Non-Conforming (3)	Note
Commerical Uses						(-/	<u> </u>	
Parking Lot, Commercial	Α	Α	Α	Α	Α			<u>96</u>
Pawnshop	A	A	A	Α	A	A		97
Personal Services	D	D	D	D	D	₽	₽	98
Printing and Copying Services	D	D	D	D	D	₽	Р	100
Repair and Maintenance, General	<u>D</u>	<u>D</u>	<u>D</u>	<u>D</u>	<u>D</u>	A	_	107
Repair Services, Limited	D	D	D	D	D	Đ	P	108
Restaurant, Type I Restaurant, Type II	D D	D D	DF	D D	<u>D</u> ⊾ D	_ <u>⊦</u> ₽	L	109 111
Retail Sales, Auto Accessories and Parts	D	D	D	D	D	Đ		113
Retail Sales, General	D	D	D	D	D	Ð	Р	113
Retail Sales, Mobile or Temporary	S	S	S	S	S	Ş	S	115
Self-Service Storage	DA	DA	D	Ā	D	Ă		120
Theater, Indoor	D	D	A	D	A	A		129
Vehicle Sales and Rental	D₽	DŁ	D	<u>D</u> ₽	<u>D</u>	F		135
Veterinary Clinic	DF	DŁ	D	DF	D	₽	L	136
Vocational School	D	D	D	D	D	₽	Р	137
Work/Live Space	<u>D</u>	<u>D</u>	<u>D</u>	D	<u>D</u>			<u>141-1</u>
Live/Work	<u>D</u>	<u>D</u>	<u>D</u>	D	<u>D</u>			<u>141-2</u>
Public and Civic Uses								1
Assembly, Nonprofit Insitutional	D	D	D	D	D	Đ		14
Assembly, Nonprofit Membership	D	D	D	D	D	Đ		15
College or University <sup>3</sup>	D	D	D	D	D	₽		30
Day Camp Day Care, General	D D	D	D	D D	D	Ð		39 40
Day Care, General Day Care, Limited	D	D	<u>D</u> A DA	D	<u>D</u> A DA	Ð		40
Government Services	D	D	D	D	D	Đ	Đ	63
Hospital or Medical Center	DA	DA	D	DA	D	A	<u> </u>	71
Homeless Resource Center	A	A	A	A	Ā	~~~		70-1
Place of Worship	D	D	D	D	D	Ð		29
School, Elementary or Secondary	D	D	D	D	D	Ð		118
Recreational Uses								
Entertainment, Indoor	D	D	D	D	D	Ð	F	45
Entertainment, Outdoor	<u>A</u>	<u>A</u>	<u>A</u>	A	A			<u>46</u>
Fitness Center	D	D	D	D	D	₽	ŧ	56
Gun Club, Enclosed	Α	Α	<u>A</u>	Α	<u>A</u>	A		67
Park, Passive	D	D	D	D	D	₽		93
Park, Public	D	D	D	D	D	Đ		94
Park, Neighborhood	D	D	D	D	D	Đ		92
Special Event	S	S	S	S	S	Ş		124
Agricultural Uses		<b>_</b>	_					
Community Vegetable Garden	D	D	D	D	D	Đ		32
Farmers Market	D	D	<u> </u>	D	<u> </u>	₽		52 88
<u>Nursery, Retail</u> Produce Stand	<u>D</u>	<u>D</u>	<u>D</u> S	<u>D</u> S	<u>D</u> S			<u>00</u> 101
Utilites and Excavation	<u> </u>	<u> </u>	<u> </u>	<u> </u>	<u> </u>			<u>101</u>
Air Stripper, Remedial	Α	Α	Δ	Δ	Α			11
Communication Cell Sites on Wheels		~	<u>A</u>	<u>A</u>	-			<u> </u>
(COWS)	s	S	S	s	s	S		31
Communication Panels, or Antennas,		-	-			-		<u> </u>
Commercial	А	А	А	А	Α	A		31
Communication Tower, Commercial	<u>A</u>	<u>A</u>	<u>A</u>	<u>A</u>	<u>A</u>			<u>31</u>
Electrical Transmission Facility	A	A	A	A	A			<u>44-2</u>
Recycling Collection Station	<u>S</u>	<u>S</u>	<u>S</u>	<u>S</u>	<u>S</u>			<u>106</u>
Recycling Drop Off Bin	<u>S</u>	<u>S</u>	<u>S</u>	<u>S</u>	<u>S</u>			<u>104</u>
Utility, Minor	D	D	D	D	D	Đ		134
Water or Treatment Plant	<u>A</u>	<u>A</u>	<u>A</u>	<u>A</u>	<u>A</u>	A		139
Industrial Uses	<u> </u>				_			
Data Information Processing	<u>D</u>	<u>D</u>		D	<u>D</u>			<u>38</u>
Film Production Studio		<u>D</u>	<u>D</u>	D	<u>D</u>	A		54
Laboratory, Industrial Research	D	D	A	D	A	A		76
Machine or Welding Shop Medical or Dental Laboratory	D	D	D	D	D	A A		<mark>80</mark> 84
Transportation Facility	A			A		A	L	04 133
[Ord. 2010-022]	~			<u>~</u>		7		100
[014. 2010-022]								

<sup>1</sup> 2 3 4 5 6

7

8

# F. PRA Design and Development Standards

1. General Uses Permitted by Building Type or Floor

Table 3.B.17.F, General Uses Permitted by Building Type or Floor, identifies permitted building types by Sub-area Transect, building height, and allowable uses by floor, to ensure development will serve the needs of residents while mitigating adverse impacts to existing neighborhoods. This section shall only apply to uses in the PRAs. See Art. 3.B.16.F.7, for a listing of specific uses permitted and related approval processes. **[Ord. 2010-022]** 

Notes:

<sup>&</sup>lt;u>Underlined</u> indicates <u>new</u> text. If being relocated destination is noted in bolded brackets [Relocated to:]. Stricken indicates text to be deleted.

		Table	3.B.16.F -	- Gené	Table 3.B.16.F – General Uses permitted by Building type or Floor	rmitted by	Building	type o	r Floo	L			
21				URBAN CENTER	CENTER						URBAN INFILL	NFILL	
ELEVATION	*	*	*	*	40 40		40 40	*		*	*	*	**
PLAN VIEW				6									
SUB-AREAS		HC1			UC2			NC3		τIN		<del>UI 2</del>	
FLOOR	4 2 3 4	9 9	8 2	+	2 3	9 9	+	e4	4	<b>1</b> 2 3	4	3 1	4
Mixed Use	с, о сv в	( <del>s6)</del> Ħ	M/A	6, 0 6V	t O t	<del>68)</del>	С, О СV В	¢	<del>п/а</del> С	с, о СV в В		с, 0 СV д д	n/a
BLOCK (1)	All	<mark>о,                                    </mark>	<del>(66)</del> ( <del>s6)</del>	All	<mark>o, R, CV</mark>	CV ( <del>gs)</del>		N/A		W/N		N/A	
Liner (2)	All O, R	<del>R (gs)</del>	N/A	HA	0, R	д ( <del>gs)</del>		A/A		V/N		N/A	
CIVIC (3)	CV	<del>(SB)</del>	N/A		CV	<del>(3s)</del>	CV	<del>(s0)</del>	n/a	CN	<del>(38)</del>	CV ( <del>gs</del> )	n/a
APARTMENT	д (4)	<del>(SB)</del>	N/A	(4)	Ħ	<del>n/a</del>	<del>д</del> ( <del>1)</del>		n/a	д <del>(1)</del>	<del>(s6)</del>	д ( <del>()</del>	n/a
Rowhouse	H ( <del>(38)</del>		A/A		<del>(s6)</del> Ħ	<del>,</del> n/a	¢		n/a	ď	<del>(sɓ)</del>	đ	<del>n/a</del>
[ORD. 2010-022] USE CLASSIFICATIO	N-KEY:- R=	RESIDENTIAL		<del>C = Col</del>	AMERCIAL, OTHER		0 = COMM	ERCIAL, O	OFFICE	CV = PUBLIC A	ND-CIVIC	HC	
Nores <del>:</del> 1- <u>A block buildir</u>	lores: 1 - A block building shall be a "predominantly single use	anthy cindle us	se bruilding of		to employment	office or resid	antial uses	Other pc	armitted	auildina. devoted to employment, office ar residential uses. Other normitted uses shall also he allowed.	awolle	<del>-</del>	
2. Internal buildir	Internal building located behind liner building may be a parking garage, or any use permitted in the TZ Sub-area – with no limits for uses by floor.	auilding may t	<del>se a parking</del>	garage,	or any use pern	nitted in the T	Z Sub-area	- with no	limits fo	or uses by floor.		ġ	
3. A minimum of	A minimum of 60 percent building square footage shall be for governmental, institutional or other civic use.	<u> lare footage €</u>	shall be for g	overnm	ental, institutione	il or other civi	c use. 40%	or less n	<del>lay app</del>	40% or less may apply Mixed Use Building uses by floor.	ling use	<del>es by floor.</del>	
4. Non-residentic	Non-residential uses shall be uses permitted shall be	itted shall	be permitted	for first	floor primary fro	ntages, or oth	ner frontage	facing us	<del>able op</del>	permitted for first floor primary frontages, or other frontage facing usable open space area such as plazas and squares.	<del>h as pl</del>	lazas and square	ö
<u>99 LEEU 9013: E</u>	<u>а</u> д <u>LEEU gold: Building thoor only permitted where in compliance with Green Building Incentive Program.</u>	tted where in	compliance v	with Gre	en Building Ince	intive Prograf	÷						

2 3

1

# Notes:

<u>Underlined</u> indicates <u>new</u> text. If being relocated destination is noted in bolded brackets [Relocated to:]. Stricken indicates text to be deleted.

# 1. PRA Transect Zones (TZ)

Transect Zones are distinct categories that define and organize density and intensity ranging from the most urban to the least urban. The URAO establishes the Urban Center (UC) and Urban Infill (UI) FLU designations for the PRAs, and further refines these designations using sub-areas as transect zones. Transect zones facilitate the development of urban forms while providing for gradual transitions in building scale and use intensity, rather than rigid distinctions. The default location for the URAO Transect Zones shall be in accordance with the PRA GIS Regulating Plan maintained by PZB. [Ord. 2010-022]

Figure 3.B.16.E – PRA Transect Zones and Sub-areas



# [Ord. 2010-022]

# a. Urban Center (UC) Sub-area Transects

The UC is designated at prominent intersections and is the most intense PRA district, typically comprised of larger interconnected commercial and buildings containing a wide variety of uses, of at least two stories in height that create a continuous street wall along designated street frontages. A well-balanced mix of residential, commercial, civic, and recreational uses is encouraged, but may also be a requirement of the PRA TCEA. The UC is broken down into three distinct Sub-areas, as follows: [Ord. 2010-022]

# 1) UC 1 Sub-area

The most intense Sub-area accommodates the most intense types of uses and largest building scale permitted in the PRAs. [Ord. 2010-022]
2) UC 2 Sub-area

This Sub-area allows for the same intensity of uses, but begins a physical transition to the UC 3 Sub-area. [Ord. 2010-022]

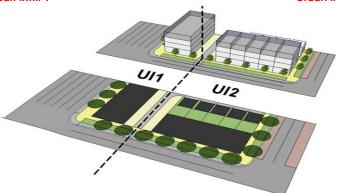
# 3) UC 3 Sub-area

The least intense UC Sub-area intended to provide for a transition between the more intense UC 1 and 2 Sub-areas, and abutting residential neighborhoods or adjacent UI Sub-areas. [Ord. 2010-022]

Urban Infill 2

Figure 3.B.16.e – PRA Transect Zones and Sub-areas

Urban Infill 1



## [Ord. 2010-022]

b. Urban Infill (UI) Sub-area Transects

The UI accommodates mixed use redevelopment along the corridors, while providing a transition to the adjacent, existing residential neighborhoods. The UI is broken down into two distinct sub-areas, as follows: [Ord. 2010-022]

- 1) UI 1 Sub-area
  - A moderately intense Sub-area accommodating commercial, mixed use, and residential uses. [Ord. 2010-022]
- 2) UI 2 Sub-area

# Notes:

<u>Underlined</u> indicates <u>new</u> text. If being relocated destination is noted in bolded brackets [Relocated to:]. Stricken indicates text to be deleted.

*Italicized* indicates text to be relocated. Source is noted in bolded brackets [Relocated from: ]. .... A series of four bolded ellipses indicates language omitted to save space.

29

30 31

32

33

34 35

36

37 38

11 12

13

14

1

2

3 4

5 6

7 8 9

The least intense UI Sub-area intended to provide for a gradual transition between the UI 1 Sub-area and adjacent residential areas. [Ord. 2010-022]

c. TZ Sub-area Modifications

The DRO shall have the authority to allow modifications to the location and boundaries of the default UC or UI Sub-area Transects illustrated in the PRA GIS Regulating Plan, where in compliance with the standards of Table 3.B.16.<u>F</u>, PRA Sub-Area Transect Standards. [Ord. 2010-022]

	Transect Zone						
Parcel Standards	UC 1	UC 2	<b>UI</b> 1	UC 3	UI 2		
Minimum Setback from Abutting Residential	400 ft.	200 ft.	200 ft.	N/A	N/A		
[Ord. 2010-022]							

# 2. Access and <u>Lot</u> Frontage

Access shall be limited to minimize curb cuts to streets to improve traffic flow and reduce pedestrian-vehicular conflicts. Where available, access from rear alleys is required. **[Ord. 2010-022]** 

# a. External Access

One access point shall be permitted for each 160 linear feet of street frontage. Access shall be in the form of a street or alley, unless exempted otherwise herein. Parcels with secondary street frontages shall be required to provide rear alley access or a wider street, unless bounded by a street along the rear property line. [Ord. 2010-022]

# b. Internal Access

No more than one access point or alley shall be permitted for each 160 linear feet of street frontage to allow for access to parking and loading, drive through facilities, or other similar uses. A maximum of two access points shall be permitted per block face. **[Ord. 2010-022]** 

# c. Existing Small Parcel Exception

Parcels <u>that existing prior to the adoption of the URAO</u> with less than 160 feet of frontage shall be permitted to establish one access point along a perimeter street; however, alley access shall be encouraged as the primary means of vehicular access where feasible. [Ord. 2010-022]

# 3. Block Standards Design

Blocks shall be created by utilizing streets and alleys to provide continuous pedestrian and vehicular circulation, interconnectivity and accessibility in PRA projects. Cul-de-sacs and other dead-end streets shall not be permitted unless it can be demonstrated that physical constraints prohibit practical alternatives. Any new blocks shall comply with the following: **[Ord. 2010-022]** 

# a. Applicability

Blocks are required for projects five or more acres in size, or where the subdivision of land is proposed, excluding lot recombination. **[Ord. 2010-022]** 

# b. Minimum Dimensions

		BLOCK FACE (2)		BLOCK PERIMETER				
TRANSEC	T ZONE	AVERAGE	ΜΑΧΙΜΟΜ	AVERAGE	ΜΑΧΙΜυΜ			
UC		300 – 500 ft.	600 ft.	1,500 – 1,800 ft.	2,500 ft.			
UI		000 000 11.	000 11.	1,200 – 1,500 ft.	1,800 ft.			
NOTES:								
	<ol> <li>Exceptions may be permitted only where PBC DEPW requirements preclude required vehicular access points necessary to complete the block structure.</li> </ol>							
<ol> <li>A block face greater than 400 ft. shall provide for an alley, lobby, or other mid-block pedestrian pass through connecting to another street, alley, parking structure or other internal block use.</li> </ol>								
Deviation	n <mark>s shall be</mark>	prohibited.						
[ORD. 20	[ORD. 2010-022]							

# Table 3.B.16.F. - Block Dimension Requirements (1)

## c. Block Frontage

All blocks shall have frontage on a perimeter or internal street. Streets shall be used to interconnect blocks. When using alleys to meet block requirements, they shall only be permitted along the side or rear of a block where streets are not required. **[Ord. 2010-022]** 

# d. Subdivision

Any subdivision of land shall comply with all lot dimensions applicable to the UC *or*, UI or SD district, with exception to townhouse or ZLL lots. [Ord. 2010-022]

# e. PDD Subdivision Alternative

# Notes:

<u>Underlined</u> indicates <u>new</u> text. If being relocated destination is noted in bolded brackets [Relocated to:]. <u>Stricken</u> indicates text to be <u>deleted</u>.

*Italicized* indicates text to be relocated. Source is noted in bolded brackets [Relocated from: ]. .... A series of four bolded ellipses indicates language omitted to save space.

40 41

42 43

44 45

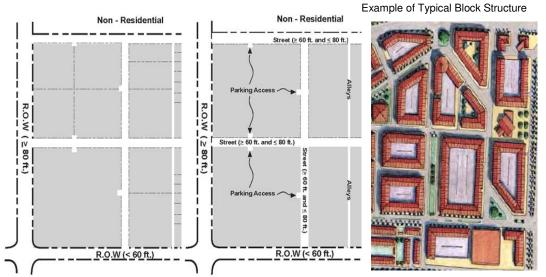
46

47

48

A PRA Development Order may apply for an exemption from subdivision recordation requirements and subdivide by fee title conveyance of individual lots in accordance with the approval process and requirements of Art. 11.A.6.B, Subdivision of Commercial and Industrial Building Sites. [Ord. 2010-022]

Figure 3.B.16.F – Typical Example of PRA Blocks, Streets and Subdivision



[Ord. 2010-022]

# 4. Frontage Classifications and Street Standards

This code addresses the design of perimeter and internal streets and establishes related standards to ensure that pedestrian amenities and walkways, buildings and other improvements are properly and safely situated. **[Ord. 2010-022]** 

# a. Perimeter Street Frontages

Perimeter streets are defined in accordance with the frontage types of the GIS Regulating Plan, as slip street, primary or secondary frontages. [Ord. 2010-022]

# a. Frontage Classifications

Frontage classifications define the details of the pedestrian realm located between the public R-O-W or internal streets and the building facade. Three frontage types are established, as follows: Slip Street, Primary, and Secondary. The default location for the PRA Frontage Types shall be in accordance with Maps LU 9.1 and LU 9.2, Urban Redevelopment Area Regulating Plan. [Ord. 2010-022]

## 1) Slip Streets

The slip street establishes a pedestrian oriented parallel street with on-street parking accommodations immediately abutting a commercial corridor. **[Ord. 2010-022]** 

# 1) Slip Street Frontage

The Slip Street is an optional designation for areas that were determined to have sufficient depth to accommodate landscaping along the existing thoroughfare, a oneway vehicular lane, a parallel parking lane, and a wide pedestrian zone.

# a) Applicability

- (1) The parcel, or group of parcels, has 400 feet of frontage; or
- (2) The parcel, or group of parcels, is located between two side streets; or
- (3) The parcel, or group of parcels, is located adjacent to an existing slip street. Applicants may opt to utilize the slip street in areas not designated for slip street, provided the parcel or group of parcels has at least 400 feet of frontage where a Primary Frontage type is identified. [Ord. 2010-022] Standards
- <u>Standards</u>

   (<u>1)-a</u>) Vehicular traffic shall be one way, in the direction of the closest lanes on the abutting R-O-W; [Ord. 2010-022]
  - (2) b) The street shall be a minimum of 12 feet wide, or as required by the County Engineer; [Ord. 2010-022]
  - (3) c) Vehicle stacking and interaction with any access points shall be as required by the County Engineer; and, [Ord. 2010-022]
  - (4) d) On-street parking shall only be required on one side of the street. [Ord. 2010-022]

# Notes:

<u>Underlined</u> indicates <u>new</u> text. If being relocated destination is noted in bolded brackets [Relocated to:]. Stricken indicates text to be deleted.

*Italicized* indicates text to be relocated. Source is noted in bolded brackets [Relocated from: ]. .... A series of four bolded ellipses indicates language omitted to save space.

40

41

Figure 3.B.16.E – Typical Example of Slip Street Frontage



[Ord. 2010-022]

# 2) Primary Street Frontage

Primary Frontages are located along adjacent thoroughfares or new internal streets, and accommodate a wide pedestrian zone, lined by the main building façade and entrance(s). Shall comply with streetscape standards. [Ord. 2010-022]



# Figure 3.b.16.E - Typical Example of Primary Frontage

#### [Ord. 2010-022]

# 3) Secondary Street Frontages

Secondary frontages are located along existing side streets that intersect the main commercial thoroughfare, or new internal side streets. Secondary frontages provide a planting strip for street trees and a pedestrian zone appropriate for less intense uses and building sides. Shall comply with streetscape standards. [Ord. 2010-022]

This space intentionally left blank.

# Notes:

<u>Underlined</u> indicates <u>new</u> text. If being relocated destination is noted in bolded brackets [Relocated to:]. Stricken indicates text to be deleted.

*Italicized* indicates text to be relocated. Source is noted in bolded brackets [Relocated from: ]. .... A series of four bolded ellipses indicates language omitted to save space.

Figure 3.B.16.E – Typical Example of Secondary Street Frontage



# [Ord.2010-022]

1

2 3

4

5

6 7

8

9

10

11

12 13

14 15

16

17

18

19

20

21

22 23

24

25

26 27

28

29

30 31

32

33

34

35

36 37

38

39 40 41

42 43

44

45

# b. Internal Streets

The design for the street and on-street parking shall comply with Figure 3.F.2.A, TDD Commercial Street, or the TMD design exception summarized in Art. 3.F.4.D.2.a.1), Design Exception as illustrated in Figure 3.F.4.D, Typical Example of TMD Commercial Street with Angled Parking. Internal streetscapes shall be designed as either Primary or Secondary Frontages. Internal streets may include access ways designed to comply with minimum street standards. **[Ord. 2010-022]** 

## c. Alleys

Alleys shall provide primary access to parking lots, service areas, residential garages or driveways. A continuous network of alleys <u>may shall</u> serve as the primary means of vehicular ingress/egress to individual parcels. Alleys shall provide rear access to all buildings except for Block and Liner Buildings. Alleys shall conform to the requirements of Art. 3.F.2.A.a.1, Alleys. **[Ord. 2010-022]** 

# 5. Interconnectivity Standards

Interconnectivity to adjacent residential parcels is encouraged, but not required. Interconnectivity shall be required between similar uses. In addition, the following shall apply. Deviations shall be prohibited unless stated otherwise herein. **[Ord. 2010-022]** 

# a. Street Connections

Parcels required to or proposing to establish a block structure, shall provide interconnectivity where any new internal intersections abut adjacent parcels. **[Ord. 2010-022]** 

# b. Parallel Alley

All parcels with frontage on a commercial corridor shall provide an alley running parallel to the corridor. The alley shall be generally located along the rear property line, or at a point that allows interconnectivity to shallower abutting lots. Where new blocks are not required or proposed, alleys may be incorporated as drive aisles within parking lots. In the event the adjacent parcel is undeveloped, a stub out shall be provided to accommodate future connections. **[Ord. 2010-022]** 

# c. Gates

The use of gates or other similar barriers is prohibited. Exceptions are permitted for the following: dumpsters, loading areas, and private garages or parking lots. [Ord. 2010-022]

# d. Cross Access Agreement

When interconnectivity is required, an irrevocable cross access easement shall be provided prior to final DRO plan approval. **[Ord. 2010-022]** 

**Reason for amendments:** [Zoning] Requested amendments to Plan FLUE Policy 1.2.2-h to allow Zoning to establish exemptions from inter-connectivity for small parcels where multiple connections would adversely impact ability for site to develop. Emphasis is to be placed on establishing a parallel alley system with existing or new blocks being the preferred method to address improved vehicular circulation.

	е.	Small	<b>Parcel</b>	Exemptions
--	----	-------	---------------	------------

Legal lots of record of less than one acre in size prior to the adoption of the URAO, may be exempt from interconnectivity standards, by complying with any of the following standards:

1) Interconnectivity has been provided to adjacent parcels establishing or allowing for a future parallel alley; or,

# Notes:

<u>Underlined</u> indicates <u>new</u> text. If being relocated destination is noted in bolded brackets [Relocated to:]. Stricken indicates text to be deleted.

1	<u>2)</u>	Applicant can be demonstrated that interconnectivity requirements, other than those
2		allowing for the establishment of a parallel alley, would adversely impact the
3		development potential of the project.
4		ng Standards
5	The pro	ovisions of this section shall be applied in conjunction with any other applicable ULDC
6		rds or limitations for buildings or structures, unless stated otherwise herein. [Ord.
7	2010-02	22]
8		
		dments: [Zoning] 1) Deletion of redundant text; and, 2) Relocate minimum story
	requirements to sub	psequent section for building height.
9		
10		ilding Placement
11		e provisions of this section shall be applied in conjunction with any other applicable
12	ULI	DC standards or limitations for buildings or structures, unless stated otherwise herein.
13	[Or	<del>'d. 2010-022]</del>
14	1)	General
15		a) All buildings shall be a minimum of two stories, except civic buildings, or other
16		buildings approved as a Special Development district. [Ord. 2010-022]
17		<u>ab</u> ) To maximize the street frontage of buildings and minimize the visibility of parking
18		areas from the street, a building should be articulated so that the longest side
19		fronts the street. When located at an intersection, the facade with the greatest
20		length shall be considered the front. This standard does not preclude two or
21		more facades from being designated as front facades. [Ord. 2010-022]
22		be) Taller buildings should not cast a shadow line on existing neighborhoods. To
23		avoid this, building height should be compatible with adjacent development,
24		which may require reducing building heights or stepping back upper stories in
25		certain instances. [Ord. 2010-022]
26	2)	Corners
27		Where a parcel is located at the intersection of two streets, at least one building shall
28		be placed at the corner meeting the build-to-lines for both streets. [Ord. 2010-022]
29	3)	Building Hierarchy
30		Building placement shall follow an established order, with initial buildings required to
31		meet minimum placement and frontage requirements along the most intense
32		perimeter streets. Additional buildings may be located on interior main streets, but
33		shall be ordered so as to create a consistent streetscape. Frontage requirements
34		must be addressed for the most intense perimeter streets first. [Ord. 2010-022]
35	4)	Civic Buildings
36		If civic buildings are proposed they shall be located in visually prominent centralized
37		locations, easily recognizable and accessible to the public. [Ord. 2010-022]
38	5)	Parking Structures
39		Parking structures may be allowed within a block provided they are located in the
40		interior of a block and are completely screened by buildings with habitable uses on all
41		stories for Slip Street and Primary Frontages. Parking structures located on a
42		secondary frontage Secondary Frontage shall be completely screened by habitable
43		uses on at least the first story. Parking structures are allowed to face an alley without
44		meeting the requirement for habitable screening on the alley façade. [Ord. 2010-
45		022]
46		ilding Property Development Regulations
47		e primary façade of all buildings shall front a street and shall be designed in
48		npliance with the following: [Ord. 2010-022]
49	1)	Perimeter Street Building Frontage
50		Building frontage is the percentage of the total width of a lot which is required to be
51	•	occupied by the primary façade of a building. [Ord. 2010-022]
52	2)	Perimeter Frontage Exceptions
53		Buildings located on secondary frontages, except for Row Houses, are not required
54		to meet minimum building frontage requirements. Frontage requirements may be
55		reduced for lots with no rear or side access to required parking as necessary to
56	0)	accommodate a drive <u>a</u> isle for ingress/egress. [Ord. 2010-022]
57	3)	Internal Building Frontage
58		Internal buildings shall only be permitted when located facing an internal street
59 60	4)	frontage, unless exempted herein. [Ord. 2010-022]
60 61	4)	Setback Measurement Setbacks shall be in accordance with Table 3.B.16.F, PRA Liner Building
61 62		Setbacks shall be in accordance with Lable 3.B.16.F, PRA Liner Building Configuration PDRs, and the following: [Ord. 2010-022]
62 63		
63 64		a) Perimeter Streets Sotbacks shall be measured from the edge of ultimate B-O-W, or from the
64 65		Setbacks shall be measured from the edge of ultimate R-O-W, or from the property line, whichever is applicable. [Ord. 2010-022]
66		b) Internal Streets
50		

# Notes:

<u>Underlined</u> indicates <u>new</u> text. If being relocated destination is noted in bolded brackets [Relocated to:]. Stricken indicates text to be deleted.

Setbacks shall be measured from the proposed building frontage façade to the 1 2 outside edge of curb. [Ord. 2010-022] 3 Row Town Houses C) 4 Building placement setbacks shall be used to establish the location of fee simple 5 townhouse lots. Additional building setbacks may be permitted. This 6 Townhouse PDRs may also be applied to multi-family buildings that are 7 constructed to row Townhouse house standards. [Ord. 2010-022] 8 d) Side Setback Reduction 9 If permitted, a zero side setback reduction shall comply with the following: [Ord. 2010-0221 10 11 (1) Windows, doors or other openings shall not be permitted. No portion of a 12 building, including roof eaves, gutters and soffits may encroach onto adjacent parcels; [Ord. 2010-022] 13 14 (2) Openings, attachments, or any item requiring maintenance other than 15 cleaning and painting, when visible, shall not be permitted; and, [Ord. 2010-022] 16 17 (3) A maintenance easement a minimum of two feet in width shall be provided to 18 ensure access to exposed portions of the building. [Ord. 2010-022] 19 Reason for amendments: [Zoning] Deletion of building types allows for removal of restrictions for specific building types; 2) Allows standards to apply to building shapes to address compatibility, screening

**Reason for amendments:** [Zoning] Deletion of building types allows for removal of restrictions for specific building types; 2) Allows standards to apply to building shapes to address compatibility, screening of parking garages, or ensure minimum frontage requirements are addressed; and, 3) Clarify that increased setbacks from non-PRA residential properties do not apply to residential PRA buildings (i.e. single-family dwelling, townhouse or multi-family dwellings, where less than 35 feet in height.

Table 3.B.16.F. – PRA Mixed Use, Block, Civic and Apartment Building PDRs

Max.

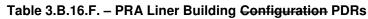
Buil	ding Placement	Min.	(1)	Non - Residential
	Slip Street Frontage	45 ft.	50 ft.	
Α.	Primary Frontage	20 ft.	25 ft.	
	Secondary Frontage	10 ft.	20 ft.	
В.	Non-Residential	6 ft. (2)	N/A	
C.	Residential (PRA) (4)	6 ft. (2)	N/A	Parking / Loading >
С.	Residential (non PRA) (5)	30 ft.	N/A	
D.	Between rear parking and alley	5 ft. (3)	N/A	Residenti
Buil	ding Frontage % ( <u>6</u> 4)	Min.	Max.	
G.	Slip Street and Primary	65%	100%	
Indi	vidual Building Length	Min.	Max.	
G.		N/A	300 ft.	
Cou	rtyard % of Footprint (Optional)	Min.	Max.	
H.		N/A	25%	
	rtyard Dimensions (Optional)	Min.	Max.	
H.		30 ft.	N/A	A 0.0 - 0 - 0 - 0 - 0 - 0 - 0 - 0 - 0 - 0
Ped	estrian Pass Thru ( <u>6</u> 4)( <u>7</u> 6)	Min.	Max.	
h	Separation	100 ft.	300 ft.	R.O.W (< 60 ft.)
••	Width	10 ft.	N/A	
	I. 2010-022]			
Note				
1.				necessary, to accommodate utility easements, landscape buffer, slip may be required by the County Engineer.
2.	May be reduced to 0 ft. where in complia	ance with p	provisions	s for side setback reduction.
3.	Shall be exempt for parcels eligible to us			
4.				g 35 feet in height or less within 30 feet of property line.
4 <del>.</del>				ere multiple buildings are proposed, the applicable length shall be the
_	result of the overall length divided by the			
5.				nin a development using PRA regulations. <u>Setbacks for Single-family</u>
6.	Residential units shall be 7.5 feet for sid			eet for rear setbacks. ere multiple buildings are proposed, the applicable length shall be the
<u>o.</u>	result of the overall length divided by the			ere muluple buildings are proposed, the applicable length shall be the
7 <del>6</del> .				for buildings with a length of 300 ft. or less.
÷				


20

(This space intentionally left blank)

# Notes:

<u>Underlined</u> indicates <u>new</u> text. If being relocated destination is noted in bolded brackets [Relocated to:]. Stricken indicates text to be deleted.





(This space intentionally left blank)

Notes:

<sup>&</sup>lt;u>Underlined</u> indicates <u>new</u> text. If being relocated destination is noted in bolded brackets [Relocated to:]. <u>Stricken</u> indicates text to be <u>deleted</u>.

*Italicized* indicates text to be relocated. Source is noted in bolded brackets [Relocated from: ]. .... A series of four bolded ellipses indicates language omitted to save space.

# Table 3.B.16.F. – PRA Townhouse Rowhouse Lot and Building Configuration PDRs

Duil	ding Let Discoment	Min	Max /0 1
DUII	Iding Lot Placement	Min.	Max. ( <mark>2</mark> 1)
	Required Slip Street Frontage	45 ft.	50 ft.
A.	Primary Street Frontage	15 ft.	25 ft.
<u> </u>	Secondary Street Frontage	10 ft.	15 ft.
₿.	Non-Residential	<del>6 ft.</del>	N/A
C.	Residential (PRA)	6 ft.	N/A
С.	Residential (non PRA) (4)	<u>10</u> <del>30</del> ft.	N/A
F.	No minimum or maximum	N/A	N/A
Buil	ding Frontage % (3 2)	Min.	Max.
G.		70%	<u>N/A-96%</u>
Indi	vidual Building Length	Min.	Max.
G.		32 ft.	250 ft.
Win	g Standard ( <u>5</u> 3)	Min.	Max.
М.	Wing Width	N/A	50%
Buil	ding Setbacks ( <u>4</u> 3)	Min.	Max.
N.	Rear Setback to Alley	5 ft.	N/A
0.	Front/End Setbacks	<del>5 ft.</del>	<del>10 ft.</del>

[Ord. 2010-022] Notes:

Dimension for building placement (A) regardless of whether or not streetscape, alleys or other similar uses are included on the lo as a separate trac

2 1. Required maximum build to line may be increased, where necessary, to accommodate utility easements, landscape buffer, slip street, safe sight lines, corner clips, or other similar need as may be required by the County Engineer. Percentage shall be based upon length of applicable property line. Where multiple buildings are proposed, the applicable length

shall be result of the overall length divided by the number buildings.

Means adjacent residential parcels that are not located within a development using PRA IRO regulations.

Townhouse, including wings, garages or accessory dwellings shall comply with minimum common wall requirements unless set back from the side PL a minimum of five feet; and, shall comply with Art. 3.D.2.C, Prohibited Openings and Attachments except for any first floor that is set back a minimum of ten feet from the PL.

Reason for amendments: [Zoning] Relocate and clarify minimum number of stories required by FLUE Policy 1.2.2-a, including requested amendments to allow for exemptions from minimum 2-story requirements.

# c. Building Height and Floors

- 1) Building Floors
  - Minimum Floors Required <u>a)</u>
  - All buildings shall be a minimum of two stories, except for legal lots of record less than one acre in size existing prior to the adoption of the URAO.
  - Maximum Floors <u>b)</u>
  - The maximum number of floors permitted in any building shall be determined by the parcels Zoning District and Transect Zone, as indicated in the following table:

	<u>Zoning/</u>				FLOOR # (1)					
Tra	nsect Zone	2	3	4	<u>5</u>	<u>6</u>	<u>7</u>	<u>8</u>		
	<u>UC 1</u>	<u>P</u>	<u>P</u>	P	<u>P</u>	<u>P</u>	<u>(2)</u>	<u>(3)</u>		
	<u>UC 2</u>	<u>P</u>	<u>P</u>	P	<u>P</u>	<u>(2)</u>				
	<u>UC 3</u>	<u>P</u>	<u>P</u>	P						
	<u>UI 1</u>	P	P.	P	<u>(2)</u>					
	<u>UI 2</u>	<u>P</u>	<u>P. </u>	P						
Note	<u>s:</u>		-	-	-	-	-			
<u>P</u>	Permitted.									
	Not permitted.									
<u>1.</u>	LEED Silve Incentive P		ent: Building	floor only pe	ermitted whei	re in complia	ance with Gro	een Building		
<u>2.</u>	LEED Gold		<u>nt</u> : Building	floor only pe	ermitted wher	re in complia	nce with Gro	een Building		
[Ord	l. 2010-]									

# Table 3.B.16.F - Maximum Building Floors

# **21) Exterior Height**

- a) All building frontages abutting Slip Street, Primary or Secondary Frontages a ary, secondary or side street shall be exempt from Art. 3.D.1.E.2, Multifamily, Nonresidential Districts and PDDs. [Ord. 2010-022]
- b) Maximum building height shall be in accordance with the maximum floor limitations of Table 3.B.17.F, General Uses Permitted by Building Type or Floor, and the following: [Ord. 2010-022]

1

2 3

4

5

Notes:

<u>Underlined</u> indicates <u>new</u> text. If being relocated destination is noted in bolded brackets [Relocated to:]. Stricken indicates text to be deleted.

Table 3.B.16.F -	Maximum	<b>Building Heigh</b>	nt
	MULLING	Dunung norgi	•••

				-	-		
Floor #	2	3	4	5	6	7	8
Maximum Height	35 ft.	45 ft.	60 ft.	75 ft.	90 ft.	105 ft.	120 ft.
[Ord. 2010-022]							

[Ord. 2010-02	22]
22) Gr	oon Building Incontivo Brogram
	een Building Incentive Program e Green Building Incentive Program is intended to stimulate private sector
	estment to construct sustainable buildings by allowing for "bonus height" for
	pjects meeting industry criteria and standards for certification. Where applicable,
	nus height shall only be permitted subject to the following: [Ord. 2010-022]
a)	Applicability
	Allowable increases in building height are indicated in Table 3.B.17.F, General
• .	Uses Permitted by Building Type or Floor. [Ord. 2010-022]
b)	Standard for Certification
	The standard for certification shall be the U.S. Green Building Council Leadership in Energy and Environmental Design (LEED) Green Building Rating
	System (LEED Silver or Gold/Platinum levels), or appropriate Florida Green
	Building Coalition designation standards, or other similar standard approved by
	the County. [Ord. 2010-022]
c)	Application Procedures
	All applications for bonus height shall be submitted concurrently with an
	application for Public Hearing or DRO approval, as applicable. The application
	form and requirements shall be submitted on forms specified by the PBC Official
d)	responsible for reviewing the application. [Ord. 2010-022] Review Process
u)	(1) Public Hearing Certification
	If applicable, projects requiring BCC approval and including a request for
	bonus height shall provide a LEED scorecard accompanied by a detailed
	analysis of each credit and why the standard can or cannot be achieved.
	[Ord. 2010-022]
	(2) DRO Approval
	Documentation indicating the project has been registered with the Green
	Building Certification Institute (GBCI) as a LEED project or other standard for certification as noted above. If applicable, bonus height requested at time of
	BCC approval may be reduced if the GBCI registration is inconsistent with
	the original LEED scorecard and proposed level of certification. [Ord. 2010-
	022]
	(3) Monitoring
	During plan review and construction, the applicant's LEED certified inspector
	or architect will provide documentation and submit quarterly reports to
	Planning/Monitoring demonstrating compliance with the LEED standards and
	scorecard and the approved site plan. If during construction, the developer is unable to include required green building components, or if the
	inspector/architect finds that the developer failed to include these
	components, the County shall pursue enforcement, actions which may
	include revocation of building permits, remand back to DRO to remove the
	bonus height awarded, or release of surety to the County. [Ord. 2010-022]
	(4) Amendments
	If during construction of the building, the developer is unable to include all of
	the approved green building components previously identified in the GBCI registration, the developer may be permitted to replace components not
	provided with other green building components where documented as
	approved by the GBCI for the project. Any amendment to an exterior
	component shall require DRO approval. <b>[Ord. 2010-022]</b>
	(5) Completion
	UGCI certification shall be obtained within two years of the date of issuance
	of Certificate of Occupancy. [Ord. 2010-022]
e)	Surety
	Prior to DRO approval of the site plan, the County (Planning Division) and the
	developer shall enter into a development agreement requiring that the green
	building components identified in the GBCI registration be constructed or
	installed in the building and that any third-party inspection fees will be paid for by the developer. Furthermore, the developer shall post a surety with the County.
	The amount of the surety shall be based on the number of dwelling units
	contained within the "bonus height" stories. Non-residential uses shall be based
	upon the equivalent of one dwelling unit for each 1,000 square feet of non-
	residential use area (measured by gross square footage). The number of

# Notes:

> <u>Underlined</u> indicates <u>new</u> text. If being relocated destination is noted in bolded brackets [Relocated to:]. Stricken indicates text to be deleted.

1 2 3 4 5 6 7 8 9 10 11 12 13	<ul> <li>dwelling units shall be multiplied by the BCC's established price for TDRs at the date of the application. [Ord. 2010-022]</li> <li>(1) Default <ul> <li>If the applicant fails to comply with the requirements above after CO, the County may, at its discretion collect the surety and apply the funds to a TDR contract to purchase an equivalent number of units to those proposed for the original bonus height consideration. [Ord. 2010-022]</li> </ul> </li> <li>(2) Release of Surety <ul> <li>If in compliance with the review process requirements above, upon receipt of the GBCI certification by the County, the property owner shall submit a in writing to the Planning Director a request that the posted surety shall be returned. [Ord. 2010-022]</li> </ul> </li> </ul>
14	<b>Reason for amendments:</b> [Zoning] Deleted by removal of Building Types from the Plan.
15 16 17 18 19 20 21 22	<ul> <li>d. Special Civic Building Standards         A single story civic building shall be designed and constructed to have the appearance of             a two to six story building for each facade fronting a street or usable open space area.             The façade shall be designed to appear as a minimum of two stories, with additional             floors based on the maximum height per floor indicated in Table 3.B.16.F, PRA Maximum             Building Height. [Ord. 2010-022]     </li> <li>d e. Additional Architectural Design Standards             Architecture shall be in accordance with Art. 5.C, Design Standards, unless specified</li> </ul>
23	otherwise herein. [Ord. 2010-022]
24	1) Primary Entrances
25	A primary entrance shall occur at a minimum of every 75 feet for primary facades.
26	The primary entrance for all 1st floor tenants must directly face a street, courtyard,
27	plaza, square or other form of usable open space fronting a street. Access for
28	tenants located on upper floors shall provide similar entrances, but may be permitted
29	to deviate from this requirement on sites less than one acre in size. Street access
30	may be in the form of common lobbies, elevators, stairwells, or other form of
31	consolidated access. [Ord. 2010-022]
32	2) Secondary Entrances
33	Each tenant may be permitted to have additional entrances located at side or rear
34	facades facing a parking lot or other area, subject to the following limitations: [Ord.
35	2010-022]
36	a) Shall not exceed the number of primary entrances; and, [Ord. 2010-022]
37	b) Limitations shall not apply to service access or emergency exits. [Ord. 2010-
38	<del>022]</del>
39	3) Fenestration
40	Non-residential and multi-family building facades facing perimeter and primary streets
41	or usable open space shall provide transparent windows covering a minimum of 35
42	percent of the wall area of each story as measured between finished floors, to allow
43	transmission of visible daylight. [Ord. 2010-022]
44	4) Storefronts
45	The storefront is a first floor façade improvement required for all non-residential retail
46	uses that face a street or usable open space area: [Ord. 2010-022]
47	a) Storefronts shall extend across 70 percent of the <u>non-residential</u> commercial
48	space; [Ord. 2010-022]
49	b) Storefronts shall have transparent glazing of at least 70 percent of the linear
50	width of the applicable façade area, comprised of storefront windows and doors;
51	[Ord. 2010-022]
52	c) Storefront windows shall have a base one and one-half feet to three feet high,
53	with transparent glazed areas extending from the base to at least eight feet in
54	height as measured from sidewalk grade. [Ord. 2010-022]
55	d) A minimum of 50 percent of all required storefronts shall have an awning, gallery,
56	or arcade shading the sidewalk. [Ord. 2010-022]
57	5) Architectural Appurtenances
58	Table 3.B.16.F, PRA Appurtenances by Building Type identifies where
59	appurtenances shall be required, and what additional appurtenances are permitted.
60	Where indicated by a checkmark, each building type shall be required to provide a
61	minimum of one appurtenance. [Ord. 2010-022]
62	

# Notes:

<u>Underlined</u> indicates <u>new</u> text. If being relocated destination is noted in bolded brackets [Relocated to:]. Stricken indicates text to be deleted.

# Table 3.B.16.F – PRA Appurtenances by Building Type

Appurtenances (1)										
	Arcade	Gallery	Awning	Balcony	Bay	Forecourt	Patio	Porch	Stoop	
Building Type	(2)	(2)	(2)	(2)	(3)	<del>(3)</del>	(3)	(3) (4)	(3) (4)	
Mixed Use	- <del>√</del> − P	- <del>√</del> -P	- <b>√</b> -P	₽	₽	₽				
Block	√ P	√ P	✓Р	Р	Р	₽				
Liner	✓ P	✓Р	✓Р	Р	Р	₽				
Civic	P	P	P	₽	₽	₽	₽	₽	₽	
Apartment	<b>√</b> ₽	<b>√</b> ₽	<b>√</b> ₽	₽	₽	P	₽			
Townhouse <del>Rowhouse</del>				Р	Р		✓ P	VР	✓ P	
[Ord. 2010-022]				I	I		V I	V I	V I	
Notes:										
✓ Means that a m	ninimum of o	ne of the ap	purtenance	s checked s	shall be requ	ired for each	building type	Э.		
P Means that the	appurtenan	ce may also	be permitte	ed.						
(1) The clear heigh	nt of appurte	nances that	project or h	hang from a	building sha	all be at a min	imum eight f	eet above t	he sidewal	
elevation, unles (2) Appurtenance			ian airaulati	00 7000 011	bioct to a mi	nimum fivo fo	ot cothook fi	om utility o	acomonto	
<ul><li>(2) Appurtenance</li><li>(3) Shall not encro</li></ul>										
(4) Shall not encro					ay only onlo		0119 20110 10			
	[Or b) Bai A t 201 c) For (1) (2) <u>cd) Por</u> (1) (2)	rd. 2010-6 lcony palcony a 10-022 recourt May be 20 perce to zone an entry Prohibite rch or St Required Minimum	bove a s elevated- ont (maxin at a dept to a cour od at all s oop d to be op n three fe n elevatio	torefront : num) of ti h no grea tyard. <b>[O</b> treet corn pen, un-ai et deep b	shall be a nches abo ne front fa ter than th rd. 2010- ors. [Ord r-condition y four fee	14.G, WC a minimum ove ground cade may- ne length, 022] a 2010-022 hed. [Ord. t wide. [Ord. t wide. [Ord.	of three Hevel. <b>[O</b> be recess unloss the 2] . 2010-022 rd. 2010-022	feet in de rd. 2010- ed beyon forecour forecour 2] 2]	opth. <b>[O</b> 022] d the bui t sorves	
<del>6</del> ,	passive	n <mark>al stanc</mark> e recreati	on areas	s or othe	<del>r similar</del>	<del>ion-reside</del> i uses, to	ensure co	mpatibili	t <del>y with t</del>	
					reas, and [Ord. 20	any abutti	ing reside	ntial uses	or parc	
		sidential			- <u>[Oiu. 20</u>	<del>10-022]</del>				
					a minimu	m of 200 fe	ot from a	av abuttin	a non-Pl	
						ntial future				
						on with a C				
	apt chr	all include	vehicul	as or itt	and nor	king for ve	phicular re	<u>lated</u> us	<u>novai.</u> I	
	0110 020		ac car we	a access	drive thro	ugh facilitie	s [Ord_?	0 <u>10-022</u> 1	55 <del>- 50011</del>	
		reening	, .u <del>. m</del>	201100 <del>, 01</del>		agii iu <del>ointi</del>		• • • • • • • • • • • • • • • • • • •		
		<b>_</b>	ns shall	he scree	ned from	all street	s hv the	use of a	streetv	
						he followin				
						)rd. 2010-(			•	
						includes a		high conc	rete wal	
	(-)					k or flowe				
		center.	Breaks to	allow for	pedestria	in or vehic	ular acces	s shall be	permitte	
		[Ord. 20			-					
	<del>c) Dri</del>			and Gas	oline Serv	vice Facili	ties			
						cialized D		nt Distric	t or whe	
	(-)					al Use app				
	(2)					service ar				
	121					ui	behind b	uildinge t		
	(4)	canopie	s, and or	ieuina are	as shall	be located	- ренина п	<del>ununus i</del>	<del>hat com</del>	
	(2)	canopie	s, and qu	leuing are	<del>as shall</del>	be located and sha	<del>ll be cor</del>	uliulings ( Isistent V	hat com vith Ficu	
	(~)	canopies with mi	<del>s, and qu</del> nimum fi	ieuing are ontage इ	<del>bas shall- tandards,</del>	and sha	<del>II be cor</del>	nsistent v	vith Figu	
	(2)	canopies with min 3.B.16.F	<del>s, and qu</del> nimum fi <sup>:</sup> , Typical	ieuing are ontage s Gasoline	eas shall standards, e Service	and sha Facilities	<del>ll be cor</del> and Figu	nsistent v re 3.B.16	vith Figu .F, Typi	
	(2)	canopies with mit 3.B.16.F Drive-th	s, and qu nimum fi ;, Typical rough Co	ieuing are contage s Gasoline onfiguratie	<del>bas shall standards, b Service bns. Ex</del>	and sha Facilities ceptions	<del>II be cor</del> and Figu shall be	n <del>sistent v</del> re 3.B.1€ permitteo	vith Figu i.F, Typi I for dr	
	(~)	canopies with min 3.B.16.F Drive-the through	s, and qu nimum fi ; Typical rough Co facilities	ieuing are contage s Gasoline onfiguratie that are	eas shall standards, Service ons. Ex located i	and sha Facilities	<del>II be cor</del> and Figu shall be uilding or	nsistent v re 3.B.16 permitteo side faç	vith Figu <del>).F, Typi</del> I for dr ade who	

# Notes:

<u>Underlined</u> indicates <u>new</u> text. If being relocated destination is noted in bolded brackets [Relocated to:]. <u>Stricken</u> indicates text to be <u>deleted</u>.

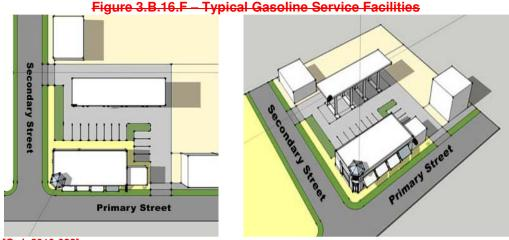
*Italicized* indicates text to be relocated. Source is noted in bolded brackets [Relocated from: ]. .... A series of four bolded ellipses indicates language omitted to save space.

# **EXHIBIT B URBAN REDEVELOPMENT AREA OVERLAY (URAO)** SUMMARY OF AMENDMENTS

(Updated 5-1-11)

Engineer, where designed similar to Figure 3.B.16.F, Typical Drive Through Configurations. [Ord. 2010-022]

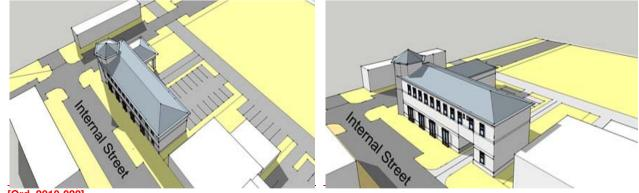
# [Relocated to Art. 3.B.16.E, PRA Permitted Use Schedule]



[Ord. 2010-022]

# [Relocated to Art. 3.B.16.E, PRA Permitted Use Schedule]





# . [Ord. 2010-022]

# [Relocated to Art. 3.B.16.E, PRA Permitted Use Schedule]

# 7. PRA Use Standards

If permitted, only those uses that have been indicated on a DRO approved final FSP or FSBP are eligible to apply for building permits or a business tax receipt (BTR), with exception to uses permitted for non-conforming prior approvals. Deviations from the use limitations of this section shall be prohibited unless permitted under the provisions for a Specialized Development District. Table 3.B.16.F, PRA Permitted Use Schedule, identifies the uses permitted in the PRA by TZ sub-area, SD district, and for non-conforming prior approvals, and the required approval processes. [Ord. 2010-022]

# [Relocated to new Art. 3.B.16.E, Permitted Use Schedule]

## 68. Streetscape Standards

Streetscape standards are established to improve both the physical and visual appearance of the streetscape while creating a pedestrian friendly environment for the areas located between building facades and abutting streets. [Ord. 2010-022]

#### **General Standards** а.

- The following standards shall apply to all streetscapes. [Ord. 2010-022]
- Required street trees shall be located in the planting amenity zone; [Ord. 2010-022] 1)
- Required pedestrian sidewalks shall not be encumbered; [Ord. 2010-022] 2)
- All paving materials for the pedestrian sidewalks shall be compliant with ADA 3) accessibility standards, and shall be constructed of concrete acceptable to the Engineering Department; [Ord. 2010-022]
- 4) Consistent paving patterns and materials for streetscapes are required for all individual projects, and are encouraged for parcels abutting a PRA Development Order; [Ord. 2010-022]

# Notes:

<u>Underlined</u> indicates <u>new</u> text. If being relocated destination is noted in bolded brackets [Relocated to:]. Stricken indicates text to be deleted.

5) Where a sidewalk or a path crosses curb cuts at ingress/egress points and internal drives, the pedestrian crossing shall be paved with a material that provides a different texture or a color contrast with the vehicular surface, but preferably consistent with the paving material of the path; [Ord. 2010-022] Where a street tree planting area is required, improvements shall be in accordance with the requirements of the planting/amenity zone; [Ord. 2010-022] Consistency in street tree species shall be encouraged within a block, if applicable, 7) and shall be reflective of the character of the surrounding area; [Ord. 2010-022] 8) Where applicable, sidewalks located within a perimeter R-O-W may be incorporated into the streetscape requirements of this section, subject to a sidewalk easement agreement with the DEPW; [Ord. 2010-022] 9) All paving materials in planting/amenity and pedestrian circulation zones shall be constructed entirely of pervious/porous materials, allowing some storm-water to percolate into the underlying soil and promote healthy street tree growth; and, [Ord. 2010-0221 10) If an existing or proposed utility easement is located adjacent to subject roadways, streetscape requirements shall be applied from the inner edge of the utility easement, and shall be landscaped with appropriate groundcover, with exception to the following: [Ord. 2010-022] Utility easements may be improved hardscaped or landscaped to be consistent a) with required streetscape areas; [Ord. 2010-022] b) Utility easements may encroach into required streetscape areas up to a maximum of five feet, subject to Engineering approval and consent from easement holder; and, [Ord. 2010-022] Street trees may be located in utility easements subject to use of tree root barrier C) approved by County Landscape and easement holder. [Ord. 2010-022] b. Streetscape Components The area between a front facade and the vehicular lanes of required, primary, secondary and side streets shall include two distinct zones: planting/amenity zone and pedestrian circulation zone. [Ord. 2010-022] Planting/Amenity Zone 1) The planting/amenity zone shall be a minimum of five feet in width, and serves as the transition between the vehicular and pedestrian areas. Bus stop locations, lighting, benches, trash receptacles, art, street trees, groundcovers and pavers may be placed in these areas. [Ord. 2010-022] a) Street trees shall be installed in accordance with 3.F.2.A.4.d, Street Trees. Exceptions to tree spacing may be permitted where necessary to accommodate bisecting utility easements, or other similar improvements; [Ord. 2010-022] Street lights shall be required for all perimeter and internal streets in accordance b) with Art. 3.F.2.A.1.f.2, Lighting; [Ord. 2010-022] Trees shall be planted in tree wells/grates with an approved groundcover or other C) acceptable treatment over the top to protect the roots, when planted along a street frontage. [Ord. 2010-022] d) One bench shall be provided for every 50 linear feet of street frontage. Signage or advertising is prohibited on benches. [Ord. 2010-022] A minimum of one trash receptacle shall be provided at each bench location. e) [Ord. 2010-022] Moveable chairs and sidewalk cafes are strongly encouraged in the f) planting/amenity zone, but may not encroach into the pedestrian circulation zone. [Ord. 2010-022] 2) Pedestrian Circulation Zone The pedestrian circulation zone is a continuous unobstructed space reserved for pedestrian movement typically located adjacent to the planting/amenity zone. Minimum width shall be eight feet for slip street and primary frontages, and five feet for secondary frontages. [Ord. 2010-022] The surface shall be constructed entirely of plain poured concrete. [Ord. 2010a) 0221 The pedestrian circulation zone shall function as a continuous unobstructed b) space along the street frontage, with the exception of an arcaded sidewalk and gallery. [Ord. 2010-022] Slip Street Planting/Amenity Zone The following standards shall apply for all slip street frontages: [Ord. 2010-022] A ten foot wide landscape planting area shall be required between a perimeter Ra) O-W and the slip street; Additional width may be permitted to accommodate utility easements or b) Engineering requirements, but shall not be increased otherwise;

1 2

3

4

5 6

7

8

9

10

11 12

13

14 15

16 17

18

19

20

21

22 23

24

25

26

27

28

29 30

31

32

33 34

35 36 37

38 39

40

41

42

43

44

45

46

47

48

49

50

51 52

53 54

55 56

57

58

59

60

61

62 63

64

65

66

<sup>&</sup>lt;u>Underlined</u> indicates <u>new</u> text. If being relocated destination is noted in bolded brackets [Relocated to:]. Stricken indicates text to be deleted.

c) Street trees shall be planted in the landscape area in accordance with Art. 3.F.2.A.4.d, Street Trees, but shall be generally consistent with the tree species and spacing provided in the enhanced sidewalk area; and,

d) Ground treatment shall comply with the standards for the planting/amenity zone.

# 79. Civic and Usable Open Space Standards

A minimum of five percent of the gross acreage of all PRA projects shall be dedicated or provided as usable open space. Plaza's or squares that provide a concentrated focal point for pedestrians shall be the preferred method for providing usable open space, but credit may be given for required pedestrian streetscapes or other similar usable open space amenities such as playgrounds and greens. All required usable open space areas shall meet the minimum dimensions provided under Table 3.B.17.F, PRA Dimensions for Usable Open Space, unless exempted otherwise herein. **[Ord. 2010-022]** 

Table 3.B.17.F - PR	A Dimensions	s for Usable Ope	en Space
	0. 11.		14/2 121 842

	Size Min.	Length Min.	Width Min.
Central Plaza or Square	10,000 s.f.	120 ft.	80 ft.
Other Plazas or Square	5,000 s.f.	60 ft.	40 ft.
Greens	0.25 acre	100	100
Playground	n/a	n/a	n/a
[Ord. 2010-022]			

#### a. General

- 1) Required usable open space areas shall be provided prior to the issuance of CO for 50 percent any residential units within the subject site, if applicable. **[Ord. 2010-022]**
- 2) At least 95 percent of the residences within the subject site must be within a 1/4 mile walk of usable open space. [Ord. 2010-022]
- 3) Usable open space areas shall feature visible, open, and unimpeded pedestrian access from adjacent streets and sidewalks, allowing passersby to see directly into the open space. [Ord. 2010-022]

#### b. Plazas and Squares

A plaza or square shall be defined by building facades or streets. It is primarily comprised of hardscape/pavers, with trees and containerized plants serving as the primary vegetative material. **[Ord. 2010-022]** 

#### c. Playground

Playgrounds shall be interspersed within residential areas, and may be placed within a block, adjacent to street frontage. Playgrounds may also be included in greens. There is no minimum or maximum size. **[Ord. 2010-022]** 

#### cd. Greens

Greens are commonly developed with grassy lawn areas unstructured recreation, intended for less intensive foot traffic. It shall be defined by building facades or streets on two or more sides. The minimum size shall be 0.25-acre and the maximum shall be 6 acres. It may also be partially depressed below the street grade for the purposes of accommodating temporary storm-water retention. **[Ord. 2010-022]** 

- 1) Minimum 80 percent unpaved surface area (turf, groundcover, soil or mulch). [Ord. 2010-022]
- 2) The remaining balance may be any paved surface up to a maximum 20 percent of the green. [Ord. 2010-022]

# de. Streetscape Credit

Projects that have net land areas of less than two and one-half acres in size may count all streetscape areas towards the usable open space requirement. All others may count up to fifty percent of streetscape areas towards usable open space requirements. **[Ord. 2010-022]** 

## ef. Street Frontage

If applicable, required usable open space areas shall front on a secondary or side street frontage and be located in a prominent or central area internal to the development. Frontage on a required or primary frontage shall not be permitted unless there are no secondary or side streets abutting or internal to the development. **[Ord. 2010-022]** 

#### fg. Shade

A minimum of 15 percent of each plaza, square or other usable open space area shall be shaded by landscape material or shade structures at time of construction. Where applied to streetscape galleries, awnings or other building amenities may be counted towards shade requirement. **[Ord. 2010-022]** 

# h. Pervious Areas and Landscaping

A minimum of 30 percent of all usable open space areas, excluding streetscape where applicable, shall be pervious, and covered with appropriate ground cover in accordance with Art. 7, Landscaping. **[Ord. 2010-022]** 

gi. Pedestrian Amenities

#### Notes:

<u>Underlined</u> indicates <u>new</u> text. If being relocated destination is noted in bolded brackets [Relocated to:]. <u>Stricken</u> indicates text to be <u>deleted</u>.

- 1) Required usable open space areas shall have a minimum of one linear foot of seating for each 200 square feet of overall area. Movable chairs are encouraged, and shall count as two-and one-half linear feet of seating area. **[Ord. 2010-022]**
- 2) One trash receptacle for each 5,000 square feet of each physically separated Civic Open Space. [Ord. 2010-022]
- 3) Art is encouraged to be placed within usable open space areas. [Ord. 2010-022]
- 4) One drinkable water fountain for each 5,000 square feet of each landscaped Civic Open Space. [Ord. 2010-022]

# **<u>8</u> 10.** Parking and Loading Standards

Parking and loading for each tenant shall be located behind buildings or a street wall. Parking shall only be permitted in front of buildings in the form of on-street parking. Parking and loading shall comply with Art. 6, PARKING, unless otherwise stated below: [Ord. 2010-022]

# a. Location and Access

Parking may be provided in surface lots, attached/detached garages or outbuildings, or a parking structure. Parking and service areas shall be located along or at the rear of building(s) with exception to on-street parking, including required frontage streets. [Ord. 2010-022]

# 1) On-street Parking

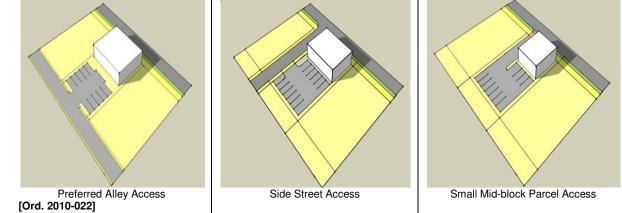
Parking in front of buildings shall only be permitted where on-street parking is allowed. [Ord. 2010-022]

# 2) Parking Lots

It is the intent that parking lots shall be located behind buildings to screen from view from all street frontages and usable open space areas, unless specified otherwise herein. Exceptions shall be permitted for parking lots <u>adjacent to a building where a</u> <u>Street Wall is used, or</u> lots on secondary streets. The perimeter of parking lots shall be framed by a street-wall using: **[Ord. 2010-022]** 

- a) Buildings; or,
- b) A five foot wide landscape strip that includes a minimum 30 inch high hedge or concrete street-wall, with canopy, <u>multi-trunk or flowering</u> trees planted 30 feet on center. Breaks to allow for pedestrian <u>and vehicular</u> access shall be permitted.
- c) Separation between parking and parallel alleys shall not be required for any project that does not have streets or blocks, and alleys may be incorporated into parking lots as standard drive isles.





## 3) Requirement for Parking Garages

Parking for any use in excess of five spaces per 1,000 square feet of non-residential floor area shall be located in a parking structure/garage.

#### a) Liner Building Requirements

- Parking garages shall not front a street unless constructed as a Liner Building, and shall comply with the following: [Ord. 2010-022]
- (1) Parking structures located on Slip Street and Primary frontages shall be completely screened by buildings with habitable uses on all stories. [Ord. 2010-022]
- (2) Parking structures located on a Secondary frontage shall be completely screened by buildings with habitable uses on at least the first story. [Ord. 2010-022]
- (3) Parking structures facing alleys do not have a habitable use screening requirement on the alley façade. [Ord. 2010-022]

## b) Threshold

Parking for any use in excess of five spaces per 1,000 square feet of nonresidential floor area shall be located in a parking structure/garage.

# Notes:

<u>Underlined</u> indicates <u>new</u> text. If being relocated destination is noted in bolded brackets [Relocated to:]. Stricken indicates text to be deleted.

*Italicized* indicates text to be relocated. Source is noted in bolded brackets [Relocated from: ]. .... A series of four bolded ellipses indicates language omitted to save space.

53

36

1 2

3

4

5

6

7

8 9

10 11

12

13

14

15

16

17 18

19

20 21

22

23

24

25

26

27 28

29

30

31

32

33 34

35

4) Town Row House Parking for Row Town Houses shall only be permitted to the rear and shall meet the requirements for town house parking. Garage setbacks shall be in accordance with PDRs for Row Houses. [Ord. 2010-022] 5) Service and Loading Areas All service and loading areas shall be located along the rear or side of buildings, and shall not be visible from usable open space areas, streets or abutting residential neighborhoods. The service areas shall be located within the footprint of the building or immediately adjacent to the building. Required loading space areas may be waived, reduced in number or dimension, in accordance with Art. 6.B, Loading Standards, or by PRA waivers. [Ord. 2010-022] 1) Waste and recycling containers shall be integrated within in the building or entirely screened from view. [Ord. 2010-022] Loading docks, service areas and trash disposal facilities shall not face usable 2) open space areas, a street frontage or an abutting residential neighborhood unless screened from view or integrated within a building. [Ord. 2010-022] Trash collection and other services shall be accessed through the alley or other 3) rehicular use areas behind buildings. [Ord. 2010-022] Parking Ratios b. The required number of parking spaces shall correspond to broad uses and not to a specific use, and shall be responsive to the long term transition of tenants within a nonresidential or mixed use development. The applicant may choose from the following parking requirements: [Ord. 2010-022] 1) Non-residential a) Minimum: one space per 333 square feet of GFA (3/1000) excluding assembly, and 1 space per 5 seats for assembly uses; [Ord. 2010-022] Where uses are not intended to allow for transition to other uses, the general b) parking standards outlined in Art. 6, PARKING, may be applied, provided that use limitations are identified on the DRO approved site plan; [Ord. 2010-022] Reduction in required parking through use of a shared parking study, as defined C) in Art. 6, Parking; or, [Ord. 2010-022] If eligible, credit may be given for any perimeter on-street parking spaces located d) along secondary streets, subject to approval by the County Engineer (use of this option may be limited to where the developer pays for required improvements), or for any new slip street or internal street parking developed. [Ord. 2010-022] 2) Residential Multi-family residential parking ratios may be reduced in accordance with Table 3.B.14.I, WCRAO Mixed Use Parking Deviations. [Ord. 2010-022] **Bicycle Parking** c. One parking area shall be provided for every five units in multi-family housing and for every 20 vehicle parking spaces serving non-residential uses. Bicycle parking spaces shall be indicated on the site plan in visible, well-illuminated areas. For each bicycle parking space required, a stationary object shall be provided to which a user can secure the bicycle. The stationary object may either be a freestanding bicycle rack or a DRO approved alternative. [Ord. 2010-022] 9 11. Landscape Standards Landscaping in the PRA shall be in an urban form that compliments the intended intensity and density of the PRA corridors, with an emphasis on the use of materials and design that enhances pedestrian areas, allows for improved visual surveillance from building windows, but also minimizes impacts to adjacent residential developments. Drainage retention areas, preserves and other similar low intensity open space areas shall be located to provide a transition between commercial uses and existing adjacent residential neighborhoods, or parcels with a residential FLU designation, when possible. Landscaping shall be in accordance with Art. 7, LANDSCAPING, unless stated otherwise herein: [Ord. 2010-022] **Perimeter Buffers** а. 1) Streetscape Exemptions Required landscape perimeter buffers pursuant to Art. 7. Landscaping shall not be required where an PRA streetscape is required. [Ord. 2010-022] **Compatibility Buffers** 2) The PRAs shall be exempt from compatibility buffer requirements. [Ord. 2010-022] Alternative Incompatibility Buffer 3) The following incompatibility buffer option may be utilized subject to the following: [Ord. 2010-022] a) Shall be a minimum of ten feet in width, and, easement encroachment shall be prohibited, with exception to drainage easements; [Ord. 2010-022] A An eight six foot tall solid concrete block or panel wall shall be installed along b) the affected property line, with a setback a minimum of two feet to allow for

# Notes:

1 2

3

4

5

6

7

8

9

10 11 12

13

14

15

16 17

18

19

20 21

22

23

24

25 26

27

28 29 30

31

32

33

34 35

36

37

38 39

40

41

42

43

44

45

46

47

48

49

50

51 52

53 54

55

56

57

58

59

60

61

62 63

64

65

66

67

<sup>&</sup>lt;u>Underlined</u> indicates <u>new</u> text. If being relocated destination is noted in bolded brackets [Relocated to:]. <u>Stricken</u> indicates text to be <u>deleted</u>.

maintenance of the exterior side of the wall. Setback may be increased as needed to accommodate required footers; [Ord. 2010-022]

- The required wall shall be constructed of materials and with a design consistent C) with the principal building, and shall have the same architectural finish treatment and color on both sides of the wall. [Ord. 2010-022]
- Exterior landscape areas shall have groundcover that is low maintenance and d) does not impede necessary access for maintenance; [Ord. 2010-022]
- Canopy trees shall be planted along the internal side of the wall to be spaced a e) minimum of 20 feet on center; [Ord. 2010-022]
- A hedge shall be installed in accordance with the standards for medium shrubs, f) as specified in Table 7.F.7, Shrub Planting Requirements; and, [Ord. 2010-022]
- A drainage easement may be permitted within the buffer on the interior side of a) the wall to be used as a storm-water management system, subject to approval by Land Development. [Ord. 2010-022]

# b. Foundation Planting

1 2

3

4

5

6

7

8

9

10

11

12

13

14 15

16 17

18

19 20 21

22

23

24

25

26

27

28

29

30

31

32

33

34 35

36 37

38

39

40

41

42

43

44

45

46

47

48

49

50

51

52

53

54

55

56

57

58 59

60

61

62

63

64 65

66

67 68

The PRAs shall be exempt from foundation planting requirements. [Ord. 2010-022] C.

# **Alternative Parking Lot Design Options**

This section provides landscape or alternatives, or reductions for interconnectivity that allow for the use of innovative design or green building materials necessary for smaller sites or desired for larger projects. The following may be used individually or in combination: [Ord. 2010-022]

#### 1) Option 1

Projects that are one-half acres or less in size, with 20 or fewer parking spaces may relocate all interior landscape parking materials into one open space preserve; [Ord. 2010-0221

# 2) Option 2

Projects that are two acre or less in size may reduce required terminal island landscape width to a minimum of five feet in width of landscape area; [Ord. 2010-0221

# 3) Option 3

Landscape area and shrub requirements for terminal, interior and divider median islands may be replaced with bio-swales and appropriate landscaping, provided that required canopy trees can be accommodated. Alterations to required curbing may be permitted subject to demonstration that vegetated areas are protected from vehicles and that there will be no adverse impacts to pedestrians; [Ord. 2010-022]

#### 4) Option 4

Up to a maximum of 25 percent of required terminal, interior and divider median landscape areas shall not be required provided those parking areas provide shade by installing covered parking that utilizes materials with appropriate solar reflectance index (SRI) depending on the pitch of the roof of the structure. [Ord. 2010-022]

#### **Option 5** 5)

Required terminal, interior and divider median landscape areas and required shrubs shall not be required, subject to the following: [Ord. 2010-022]

- The number of required terminal, interior and divider median trees are doubled; a) [Ord. 2010-022]
- Trees are protected by curbing, wheel stops or other similar methods of b) protection; [Ord. 2010-022]
- Green building standards for tree wells and related root growth areas are utilized; C) [Ord. 2010-022]
- All abutting parking spaces utilize pervious pavement that has an SRI of at least d) 29 to improve solar reflectance; and, [Ord. 2010-022]
- Land Development approval. [Ord. 2010-022] e)

# 6) Option 6

No interior island required if parking spaces are abutting landscape buffers, street walls or tree planting areas. [Ord. 2010-022]

#### d. Rear or Side Entrances

Buildings with secondary entrances located on the side or rear facades shall either apply the streetscape standards for a side street building frontage; or shall provide foundation planting along a minimum of 50 percent of the applicable façade, with a minimum depth of five feet, to be planted in accordance with Art. 7, LANDSCAPING, with a sidewalk a minimum of five feet in width as needed to separate pedestrians from abutting vehicle use areas along the building façade. [Ord. 2010-022]

#### **Signage Standards** 10 <del>12</del>.

Signage shall be in accordance with Art. 8, SIGNAGE, unless stated otherwise herein. [Ord. 2010-022]

#### **Freestanding Signage Prohibitions** а.

Freestanding signs, including outparcel identification signs, shall be prohibited, with exception to Development Orders that include buildings located on internal streets that do

## Notes:

<u>Underlined</u> indicates <u>new</u> text. If being relocated destination is noted in bolded brackets [Relocated to:]. Stricken indicates text to be deleted.

not have any frontage on a perimeter street, subject to the limits of Table 8.G.2.A, Freestanding Sign Standards, or the following, whichever is more restrictive: [Ord. 2010-022]

- 1) Signs shall not exceed 150 square feet of sign face area, and shall be limited to 15 feet in height; and, [Ord. 2010-022]
- 2) A maximum of one freestanding sign per right of way frontage shall be permitted. [Ord. 2010-022]

**Reason for amendments:** [Zoning] 1) Establish new Type II Waiver to implement proposed amendments to the Plan under Policy 1.2.2-c, Alternative Standards; 2) Amend former PRA Waivers to Type I Waivers to match amendments in Part 5, and in accordance with "Alternative Standards" expand the list of Type I Waivers; and, 3) Add new T

, which will include both standards for Administrative Waivers and the SD District PPM standards for Legislative Waivers, as may be amended.

# G. PRA Waivers

The applicant may apply for waivers for development standards in accordance with <u>Article</u> 2.B.2.G, Type II Waivers or Art. 2.D.5, Type I Waivers. Applications for Type II or Type I Waivers shall be limited in accordance with <u>Article 3.B.16.D.3</u>, Waivers and Table 3.B.16.G, <u>PRA Type I</u> and Type II Waivers. Waiver requests shall be submitted concurrently with any DRO application, and shall reviewed by the Zoning Director for denial, approval or approval with conditions, prior to either DRO certification or approval. The following table summaries the development standards that could be requested through a waiver process: [Ord. 2010-022]

16 17 18

9 10

11

12

13 14

15

# Table 3.B.16.G – PRA Type I Waivers

Requirements	Maximum Waiver		Minimum Criteria of Review
Permitted Use Schedule (Waivers			
Art. 3.B.16.E.2.a.3) [Related to Right			No decrease in parking.
		Ξ.	
to Continue or Change Uses]	expansion of drop off spaces or	Ξ.	Location of outdoor play area complies with URAO
	outdoor play areas for a Day Care		provisions for outdoor uses.
	use.		
Art. 3.B.16.E.4, Outdoor Uses	Allow for required Day Care	Ξ.,	Submittal of a line of sight survey that demonstrates
	playgrounds or Restaurant dining		that the building placement within the subject parcel
	areas.		screens all use areas from abutting residential uses,
			provided there are no amplified music or other similar
			nuisances.
	Street Standar	ds	
Article 3.B.16.F.4, Street Standards	Allow additional lanes, or minor	-	Where required to accommodate traffic, or where
	increases in lane width.		required by the DEPW or Palm Tran.
		-	Minimum modification deviation required and remains
			generally consistent with TDD street standards.
		-	Consistent with livable street standards that prioritize
			pedestrian safety.
	Block Standar	ds	
Table 3.B.16.F, Block Dimension	Allow smaller block sizes.	-	Location of existing streets precludes meeting desired
Requirements			average block face or perimeter; or,
		-	Demonstration that smaller blocks are necessary for
			traffic circulation, and do not adversely impact
			pedestrian circulation or requirement that parking be
			located behind the street wall.
	Interconnectivity Sta	anc	lards
Article 3.B.16.F.5, Interconnectivity		-	Document prohibition by Federal, State, local or other
Standards			laws that serve to establish limited access standards
			necessary to protect facilities such as water treatment
			plants, jails, or other similar facilities.
	No interconnectivity requirement.	-	Upon documentation by applicant that a proposed non-
		-	residential use is not compatible with another abutting
			non-residential use, such as a school or place of
			worship adjacent to a site with an approval for a Lounge
			or other similar uses.
		-	Provision for future interconnectivity is established buty
		-	Provision for future interconnectivity is established buty limited by barriers such as bollards, fence or wall.
		Ξ	limited by barriers such as bollards, fence or wall,
		-	limited by barriers such as bollards, fence or wall, subject to requirement that such shall be removed
		-	limited by barriers such as bollards, fence or wall,
Article 3.B.16.F.5.c. Gates	Allow use of gates within the	-	limited by barriers such as bollards, fence or wall, subject to requirement that such shall be removed should either uses change and no longer require separation.
Article 3.B.16.F.5.c, Gates	Allow use of gates within the development.	-	limited by barriers such as bollards, fence or wall, subject to requirement that such shall be removed should either uses change and no longer require separation. Special circumstances between adjacent uses.
Article 3.B.16.F.5.c, Gates		-	limited by barriers such as bollards, fence or wall, subject to requirement that such shall be removed should either uses change and no longer require separation. Special circumstances between adjacent uses. Specific user requirements within the PRA project
Article 3.B.16.F.5.c, Gates		-	limited by barriers such as bollards, fence or wall, subject to requirement that such shall be removed should either uses change and no longer require separation. Special circumstances between adjacent uses. Specific user requirements within the PRA project requires the use of gates, provided such does not
Article 3.B.16.F.5.c, Gates		-	limited by barriers such as bollards, fence or wall, subject to requirement that such shall be removed should either uses change and no longer require separation. Special circumstances between adjacent uses. Specific user requirements within the PRA project requires the use of gates, provided such does not impact the continuity of required blocks, streets or
Article 3.B.16.F.5.c, Gates	development.	-	limited by barriers such as bollards, fence or wall, subject to requirement that such shall be removed should either uses change and no longer require separation. Special circumstances between adjacent uses. Specific user requirements within the PRA project requires the use of gates, provided such does not impact the continuity of required blocks, streets or alleys.
	development. Building Standa	rd	limited by barriers such as bollards, fence or wall, subject to requirement that such shall be removed should either uses change and no longer require separation. Special circumstances between adjacent uses. Specific user requirements within the PRA project requires the use of gates, provided such does not impact the continuity of required blocks, streets or alleys. s
Art. 3.B.16.F.6.a.1)a) [Related to	development. Building Standa Allow for alternative proportions to	rd	limited by barriers such as bollards, fence or wall, subject to requirement that such shall be removed should either uses change and no longer require <u>separation</u> . Special circumstances between adjacent uses. Specific user requirements within the PRA project requires the use of gates, provided such does not impact the continuity of required blocks, streets or alleys. <b>S</b> Exceptions shall be permitted for buildings on legal lots
	development. Building Standa Allow for alternative proportions to accommodate irregular shaped	rd	limited by barriers such as bollards, fence or wall, subject to requirement that such shall be removed should either uses change and no longer require separation. Special circumstances between adjacent uses. Specific user requirements within the PRA project requires the use of gates, provided such does not impact the continuity of required blocks, streets or alleys. <b>s</b> Exceptions shall be permitted for buildings on legal lots of record existing prior to the adoption of the URAO that
Art. 3.B.16.F.6.a.1)a) [Related to	development. Building Standa Allow for alternative proportions to	rd	limited by barriers such as bollards, fence or wall, subject to requirement that such shall be removed should either uses change and no longer require <u>separation</u> . Special circumstances between adjacent uses. Specific user requirements within the PRA project requires the use of gates, provided such does not impact the continuity of required blocks, streets or alleys. <b>S</b> Exceptions shall be permitted for buildings on legal lots

## Notes:

<u>Underlined</u> indicates <u>new</u> text. If being relocated destination is noted in bolded brackets [Relocated to:]. Stricken indicates text to be deleted.

Table 3.B.16.G – PRA <u>Type I</u> Waivers

Requirements	Maximum Waiver	Minimum Criteria of Review							
Art. 3.B.16.F.6.a.3), Building									
	from perimeter placement.	<ul> <li>frontage.</li> <li>Necessary to allow for expansion of existing buildings or uses.</li> <li>Will not result in inability of perimeter frontages to be developed in accordance with PRA requirements.</li> </ul>							
Article 3.B.16.F.6.e.1), Primary Entrances	Allow 100% increase in distance.	<ul> <li>Façade is less than 150 feet in length.</li> </ul>							
	Usable Open Space S								
Art. 3.B.16.F. <u>7</u> 9, Civic and Usable Open Space Standards	Allow for reduction.	<ul> <li>Lot less than 2.5 acres in size having insufficient frontage to accommodate usable open space in pedestrian streetscape areas.</li> </ul>							
	Parking Standa	rds							
and Loading Areas, and, Article 6.B.1, Loading.	length, maneuvering area, and location.	<ul> <li>uses; proximity to streets or alleys; or vehicular circulation.</li> <li>Document that any loading alternatives will not adversely impact pedestrian or vehicular circulation, including alleyways, drive isles, handicapped accessibility, or other similar functional considerations.</li> <li>Document that any loading alternatives will not conflict with DEPW or FDOT requirements.</li> </ul>							
	Landscape Stand								
	Allow use of Compatibility Buffer in lieu of Incompatibility Buffer.	<ul> <li>Where abutting any PRA residential building type, provided that such buildings provide screening from any commercial or civic uses.</li> <li>Upon demonstration of site design that uses preserves, passive open space areas, drainage retention areas a minimum of 50 feet in width, or other screening a minimum of 6 feet in height to create buffers between non-residential uses and residential neighborhoods.</li> </ul>							

5

8

9

# Part 7. ULDC Art. 3.B.15.D.3, Zoning Director Waivers [Related to IRO] (page 54-55 of 231), is hereby deleted as follows:

**Reason for amendments:** [Zoning] Delete redundant waiver provisions and relocate/consolidate under Art. 2.D, Administrative Approval.

# 6 CHAPTER B OVERLAYS

# 7 Section 15 INFILL REDEVELOPMENT OVERLAY (IRO)

### D. Application Requirements

# 3. Zoning Director Waivers

When considering request, the Zoning I 1) The waiver does consistent with the <b>005</b> ]	waiver shall be submitted in a form specified by the Zoning Director. whether to approve, approve with conditions, or deny a waiver Director shall consider the following standards: <b>[Ord. 2010-005]</b> not create additional conflicts with this Section of the ULDC, and is ne stated purpose and intent and standards for the IRO; <b>[Ord. 2010-</b>
When considering request, the Zoning I 1) The waiver does consistent with the <b>005</b> ]	whether to approve, approve with conditions, or deny a waiver Director shall consider the following standards: [Ord. 2010-005] - not create additional conflicts with this Section of the ULDC, and is
request, the Zoning I 1) The waiver does consistent with th 005]	Director shall consider the following standards: <b>[Ord. 2010-005]</b> not create additional conflicts with this Section of the ULDC, and is
<ol> <li>The waiver does consistent with the 005]</li> </ol>	not create additional conflicts with this Section of the ULDC, and is
consistent with the second sec	
<del>005]</del>	
<del>2)</del> The waiver will n	ot cause a detrimental effect on the overall design and development
standards of the	project, and will be in harmony with the general site layout and
design details of	the development; and, [Ord. 2010-005]
	design option recommended as part of the waiver approval, if
granted, will not	adversely impact users of the IRO project or adjacent properties.
<del>[Ord. 2010-005]</del>	
<del>b.</del> Appeal	
	oning Director's decision shall be made to the Zoning Commission
	.1.S.1, Non-Judicial Relief, in an application form specified by the
Zoning Director. [Or	<del>d. 2010-005]</del>

# Notes:

<u>Underlined</u> indicates <u>new</u> text. If being relocated destination is noted in bolded brackets [Relocated to:]. Stricken indicates text to be deleted.

1 2 3	Part 8. UI	DC Art. 3.E.8.A.4, Waivers [Related to LCC] (page 184 of 231), is hereby deleted:
		mendments: [Zoning] Delete redundant waiver provisions and relocate/consolidate under nistrative Approval.
4	CHAPTER E	PLANNED DEVELOPMENT DISTRICTS (PDDS)
5	Section 8	Lifestyle Commercial Center Development (LCC)
6	A. Gener	
7		aivers
8		applicant may apply for a waiver from the design and dimensional requirements indicated
9		Article 3.E.8.C, Design and Development Standards pursuant to Table 3.E.8.D, LCC
10		aivers. [Ord. 2010-005]
11	a.	Standards
12		An application for a waiver shall be submitted in a form specified by the Zoning Director.
13 14		When considering whether to approve, approve with conditions, or deny a waiver request, the Zoning Director shall consider the following standards: [Ord. 2010-005]
15		1) The waiver does not create additional conflicts with this Section of the ULDC, and is
16		consistent with the stated purpose and intent and design principles of the LCC; [Ord.
17		2010-005]
18		2) The waiver will not cause a detrimental effect on the overall design and development
19		standards of the project, and will be in harmony with the general site layout and
20		design details of the development; and, [Ord. 2010-005]
21		3) The alternative design option recommended as part of the waiver approval, if
22		granted, will not adversely impact LCC users and adjacent properties. [Ord. 2010-
23		<del>005]</del>
24	<del>b.</del>	Appeal
25		An appeal on any Zoning Director's decision shall be made to the Zoning Commission
26		pursuant to Art. 2.A.1.S.1, Non-Judicial Relief, in an application form specified by the
27		Zoning Director. [Ord. 2010-005]
28		
29		DC Table 4.4.2.4. Threaded do for Drainate Dequiring Board of County Commission
30 31		DC Table 4.A.3.A – Thresholds for Projects Requiring Board of County Commission proval (page 20 of 166), is hereby amended as follows:
32	А	prioval (page 20 of 100), is hereby amended as follows.
52	Reason for a	mendments: [Zoning] Clarify that there are no additional square footage or acreage

Reason for amendments: [Zoning] Clarify that there are no additional square footage or acreage thresholds that trigger requirement to obtain BCC approval in accordance with the directions of FLUE Policy 1.2.2-e, which encourages administrative approvals (note that projects that don't comply with the Form Based Code requirements of this Policy may require BCC approval as a Type II Waiver).

33

# Table 4.4.3.4 – Thresholds for Projects Requiring Board of County Commission Approval (1) $^{1}$

FLU Designation (2) (3)	Number of Square Footage or Units (4)	Acreage						
Residential (Excluding RR FLU)	200 du	50 acres						
AGR (Residential Only)	-	250 acres						
CLO	30,000	-						
СНО	50,000	-						
CL	30,000	-						
СН	50,000	-						
IND	100,000	-						
INST	50,000	-						
CR	100,000	-						
MLU	50,000	-						
EDC	100,000	-						
Notes:	· · · · · · · · · · · · · · · · · · ·							

vegetation preservation pursuant to the Environmentally Sensitive Lands Ordinance, excluding AGR or Sector Plan preserve areas, shall not be counted toward the maximum acreage threshold. **[Ord. 2006-004]** PDDs or TDDs in the AGR Tier are limited to the 80/20 PUD, 60/40 PUD or AGR TMD (FLUE Policy 1.5.1-a). 2.

for the or UI FL

Dwelling units shall include any density awarded as part of a density bonus program. [Ord. 2006-004]

34

Part 10. ULDC Art. 4.B.1.A.29.b.1), DRO Approval (pages 40-41 of 166), is hereby amended as follows:

Reason for amendments: [Zoning] Expand administrative approval for small places of assembly to include UC and UI Districts, which would include provisions for change in use for prior approvals predating the adoption of the URAO.

# Notes:

4.3

<u>Underlined</u> indicates <u>new</u> text. If being relocated destination is noted in bolded brackets [Relocated to:]. Stricken indicates text to be deleted.

# 1 CHAPTER B SUPPLEMENTARY USE STANDARDS

2 Section 1 Uses

# A. Definitions and Supplementary Standards for Specific Uses

- 29. Place of Worship
  - b. Use Limitations

# 1) DRO Approval

A place of worship not exceeding 3,000 square feet of GFA or 150 seats, including collocated or accessory uses, shall be permitted in the CN, CC, CG, <u>UC or UI</u> (including Prior Approvals), MUPD, MXPD, TMD districts, and a commercial pod in a PDD or TDD subject to DRO approval. **[Ord. 2005 – 002] [Ord. 2006-013]** 

# Part 11. ULDC Table 4.B.1.A.55, Financial Institution (page 52 of 166), is hereby amended as follows:

**Reason for amendments:** [Zoning] 1) Incorporate deletion of Specialized Development District and change in list of uses permitted in UC and UI Districts; and, 2) Note that financial institutions in the PRA's may be approved by the DRO unless drive through facilities are located adjacent to existing non-PRA residential uses, which would require approval by the BCC in accordance with Art. 3.B.16.F.6.E.6), Outdoor Uses.

# 16 CHAPTER B SUPPLEMENTARY USE STANDARDS

# 17 Section 1 Uses

# 18

3

4

5

6

7

8

9 10

11 12

13

14

15

19 20

# A. Definitions and Supplementary Standards for Specific Uses

55. Financial Institution

# Table 4.B.1.A – Financial Institution Development Threshold and Approval Process

Zoning District	Dev	elopme	Approval Process					
	GFA		Drive-thru (1) <sup>(4)</sup>					
CN and CLO	5,000 s.f. max	and	Prohibited	DRO				
<del>UC or UI</del>	N/A	and	Prohibited	DRO				
CC and CHO; CL and CLO PDDs; COM Pod of PUD;	5,000 s.f. max	and	No drive thru lanes	Permitted by Right				
<del>SD</del>	N/A	and	≤ 3 drive thru lanes	Class A Conditional Use				
CC; and, CL and CLO PDDs, and COM Pod of PUD	5,000 s.f. max	and	$\leq$ 3 drive thru lanes	DRO				
CG; CH and CHO PDDs; PIPD COM Use Zone; and, TDDs	5,000 s.f. max	and	$\leq$ 3 drive thru lanes	Permitted by Right				
<u>UC or UI (2)</u>	<u>N/A</u>	And	Any number of drive thru lanes (3)	<u>DRO (2)</u>				
CC, CHO and CG; CL, CH, CLO and CHO PDDs; COM Pod of PUD; PIPD COM Use Zone; and, TDDs	> 5,000 s.f.	or	> 3 drive thru lanes	Class A or Requested Use				
[Ord. 2007-013] [Ord. 2009-040] [Ord.	2010-022]							
Notes:								
1. An ATM lane shall not be consider	ed a drive thru lane	for purp	oses of development threshold	s.				
2. Does not apply to Prior Approvals. Schedule].	See Art. 3.B.16.E.2	<u>2.a, Righ</u>	nt to Continue or Change Uses	[Related to PRA Permitted Use				
3. Drive thru facilities, including veh residential use or parcel with a resi								

27

# Part 12. ULDC Art. 4.B.1.A.59, Funeral Home, (page 53 of 166), is hereby amended as follows:

Reason for amendments: [Zoning]

# 25 CHAPTER B SUPPLEMENTARY USE STANDARDS

# 26 Section 1 Uses

# A. Definitions and Supplementary Standards for Specific Uses

#### Notes:

<u>Underlined</u> indicates <u>new</u> text. If being relocated destination is noted in bolded brackets [Relocated to:]. <u>Stricken</u> indicates text to be <u>deleted</u>.

1 59. Funeral Home 2 An establishment which arranges and manages funeral and prepares the human deceased 3 for burial 4 CG, IL and MUPD Districts a. 5 A funeral home may include a crematorium located within the principal building. 6 b. IL District 7 A funeral home shall be limited to an embalming service. No public observances, sermons or funerals shall be permitted. 8 9 UC and UI Districts DRO Approval С. 10 A funeral home without a crematorium may be approved by the DRO. 11 12 Part 13. ULDC Art. 4.B.1.A.109.b, Approval Process Exceptions, (page 83 of 166), is hereby 13 14 amended as follows: 15 Reason for amendments: [Zoning] 1) Allow Type I Restaurants without drive through lanes to be permitted in existing buildings (e.g. Prior Approvals) in the UC and UI Districts; and, 2) Delete 25% limitation for Type I Restaurants without drive through lanes, as originally intended purpose of preventing large clusters of unhealthy "fast food" restaurants unduly restricts free market opportunity nor guarantees the intended outcome. 16 **CHAPTER B** SUPPLEMENTARY USE STANDARDS 17 Section 1 Uses A. Definitions and Supplementary Standards for Specific Uses 18 109.Restaurant, Type I 19 20 b. Approval Process Exceptions **DRO** Approval 21 1) 22 A Type I restaurant without a drive-through may be approved by the DRO in a district 23 where the use is permitted by Table 3.E.1.B, PDD Use Matrix, Table 3.F.1.F, Traditional Development Permitted Use Schedule, Table 4.A.3.A, Use Matrix, or in an 24 25 MUPD with a CL FLU designation, or in the UC or UI District, provided the subject to the following: [Ord. 2006-004] [Ord. 2007-001] [Ord. 2007-013] 26 27 a) GFA including outdoor dining areas does not exceed 5,000 square feet. ; and 28 [Ord. 2007-013] 29 The use is not located in an out parcel or freestanding building, unless it is the b) sole use of the property. [Ord. 2007-013] 30 31 2) Permitted by Right 32 A Type I restaurant without a drive-through or located in an out parcel, may be 33 permitted by right in any PDD or TDD with a commercial or institutional FLU 34 designation, Pod or Use Zone; the commercial or recreational pod of a PUD, MHPD 35 or RVPD; or the IL and all commercial Zoning districts, provided: [Ord. 2006-004] 36 a) GFA including outdoor dining areas does not exceed 1,500 square feet; and, 37 [Ord. 2006-004] 38 All district specific requirements are addressed; [Ord. 2006-004] b) 39 The total of all Type I restaurant uses does not exceed 25 percent of the overall 40 GFA of the development, unless it is the sole use of the property; and [Ord. 41 2006-004] 42 The restaurant is not located in a freestanding building, unless it is the sole use of the property. [Ord. 2006-004] 43 44 45 46 47 Part 14. ULDC Art. 4.B.1.A.115, Mobile or Temporary Retail Sales, (page 85 of 186), is hereby 48 amended as follows: 49 **Reason for amendments:** [Zoning] Recognize prevalence of existing Mobile or Temporary Retail Sales existing in the URAO and allow for continuation of uses. SUPPLEMENTARY USE STANDARDS 50 CHAPTER B 51 Section 1 Uses 52 A. Definitions and Supplementary Standards for Specific Uses 53 115.Retail Sales, Mobile or Temporary 54

- b. Temporary Sales
- ....

#### Notes:

55

56

<u>Underlined</u> indicates <u>new</u> text. If being relocated destination is noted in bolded brackets [Relocated to:]. Stricken indicates text to be deleted.

		( <b>Updated 5-1-11</b> )
1 2		<ol> <li>Districts Limited to the CN, CC, CG, IPF, AGR, UC, UI, MUPD, or MXPD Zoning districts.</li> </ol>
3 4	d.	Mobile Sales [Ord. 2005 – 002]
5 6 7 8 9 10		<ul> <li>1) District</li> <li>Mobile sales shall be limited to the CC, CG, IL, PO, UC, UI, and MUPD Zoning districts Districts.</li> </ul>
11 12 13		DC Art. 4, (page of ), is hereby amended as follows:
	Reason for an	nendments: [Zoning]
14	CHAPTER B	SUPPLEMENTARY USE STANDARDS
15	Section 1	Uses
$\begin{array}{c} 16\\ 17\\ 18\\ 9\\ 20\\ 22\\ 23\\ 24\\ 25\\ 26\\ 7\\ 8\\ 9\\ 30\\ 31\\ 23\\ 34\\ 56\\ 37\\ 8\\ 9\\ 01\\ 42\\ 34\\ 45\\ 67\\ 8\\ 9\\ 51\\ 52\\ 34\\ 55\\ 56\\ 7\\ 8\\ 9\\ 01\\ 23\\ 4\\ 6\\ 7\\ 8\\ 9\\ 01\\ 23\\ 4\\ 5\\ 56\\ 7\\ 8\\ 9\\ 01\\ 23\\ 4\\ 5\\ 5\\ 5\\ 5\\ 5\\ 5\\ 5\\ 5\\ 6\\ 7\\ 8\\ 9\\ 01\\ 23\\ 4\\ 5\\ 5\\ 5\\ 5\\ 5\\ 5\\ 5\\ 5\\ 5\\ 5\\ 5\\ 5\\ 5\\$		tions and Supplementary Standards for Specific Uses

# Notes:

<u>Underlined</u> indicates <u>new</u> text. If being relocated destination is noted in bolded brackets [Relocated to:]. Stricken indicates text to be deleted.

#### ANALYSIS OF LIST OF PERMITTED USES PERMITTED OR PROHIBTED IN PRA ZONING DISTRICTS (May 1, 2011)

1 Summary: The following represents the list of permitted uses for Standard Districts. The uses have 2 3 been highlighted in accordance with the list of permitted uses for the Urban Center and Urban Infill Zoning districts within the Priority Redevelopment Area (PRA) Corridors of the Urban Redevelopment Area 4 Overlay (URAO).

5

6 7 Uses that are incompatible with mixed use commercial and residential development have been prohibited so as to minimize the potential for adverse impacts to existing residential neighborhoods, and future commercial or mixed use development.

8 9

Key:	
Permitted Uses	
Prohibited Uses	

10

	•	Tabl	le 4.	A.3	.A	- U:	se I	Mat	rix											
							Zo	ning	j Dis	stric	t/Ov	erla	у							
		Agriculture/ Conservation		Residential						omn	nerc	ial		Ind	N					
Use Type	Р	Α	Α	Α	R	R	R	R	R	С	С	С	С	С	С	Ι	I	Ρ	Ι	0
	с	G	Р	R	U	Е	т	s	м	Ν	L	с	н	G	R	L	G	ο	Р	т
		R		s	s						ο		ο		Е				F	Е
				Α	Α															
	<u>.</u>		Re	esid	entia	al U	ses	<u> </u>		<u>  </u>				-			<u> </u>			
Single Family		Р		Р	Р	Р	Р	Р	Р										Α	122
Zero Lot Line Home								D	D										Α	142
Townhouse								D	D										Α	132
Multi-Family				-					Ρ										Α	87
Mobile Home Dwelling		S	S	S																85
Accessory Dwelling		S	Ρ	Ρ	Р	Р	Ρ	Ρ	Р											1
Congregate Living Facility, Type 1				Ρ	Ρ	Ρ	Ρ	Ρ	Ρ										Ρ	34
Congregate Living facility, Type 2				Α	Α			Α	В	В		В							В	34
Congregate Living Facility, Type 3								Α	Α	Α		Α		Α					Α	34
Estate Kitchen		Ρ	Ρ	Ρ	Ρ	Ρ	Ρ	Ρ	Ρ											48
Farm Residence		Ρ	Ρ																	50
Farm Workers Quarters		D	D																	51
Garage Sale		Ρ		Ρ	Ρ	Ρ	Ρ	Ρ	Ρ											60
Guest Cottage		Ρ		Ρ	Ρ	Ρ	Ρ	Ρ	Ρ											66
Home Occupation		Ρ	Ρ	Ρ	Ρ	Ρ	Ρ	Ρ	Ρ											70
Kennel, Type I (Private)		Ρ	Ρ	Ρ	Ρ	Ρ	D	D	D											73
Nursing Convalescent Facility								Α	Α	Α		Α		Α						90
Security or Caretaker Quarters		S	S	S	S	S	S	S	S	S	S	S	S	S	S	S	S	S	S	119
[Ord. 2005-002] [Ord. 2005-041] [Ord. 200	7-001	l] [Or	d. 20	08-0	037]															
Кеу:																				
P Permitted by right																				
D Permitted subject to DRO approval																				
S Permitted subject to Special Permit a	approv	/al																		
B Permitted subject to Zoning Commis	sion	appro	oval																	
A Permitted subject to Board of County	Com	micei	ion ai	onro	val															

Permitted subject to Board of County Commission approval Α

(This space intentionally left blank)

#### Notes:

<u>Underlined</u> indicates <u>new</u> text. If being relocated destination is noted in bolded brackets [Relocated to: ]. Stricken indicates text to be deleted.

### **ANALYSIS OF LIST OF PERMITTED USES** PERMITTED OR PROHIBTED IN PRA ZONING DISTRICTS (May 1, 2011)

	<u> </u>	able	4.A	.3.4	<u>۱ - ۱</u>	Jse	Ма	atrix	x Co	onti	inue	ed								16
							Z	onin	ıg Di	istri	ct/O	verla	ay							
		ricult serva			R	esid	lenti	al			Co	omn	nerci	ial		Ind	ustr	/Puł	N	
Use Type	Р	Α	Α	Α	R	R	R	R	R	С	С	С	С	С	С	Т	Ι	Ρ	I	0
	с	G	Р	R	U	Е	т	s	м	Ν	L	с	н	G	R	L	G	ο	Р	т
		R		s	s						ο		ο		Е				F	Е
				Δ	A						_		_							
				C		mer	cial	Use												J
Adult Entertainment										1				s		s	s			2
Auction, Enclosed		Р										в		D	D	-	-			16
Auction, Outdoor		P								-		_		Α	Α	Α	в			16
Auto Paint or Body Shop		-								-				Α		Р	P			17
Auto Service Station Gas and Fuel																	-			
Retail												Α		Α		В	D			18
Bed and Breakfast				S	S	S	S	S	S						S					20
Broadcast Studio												В	D	D		Ρ				21
Building Supplies												Α		В		D	Ρ			22
Butcher Shop, Wholesale														Α		Р	Ρ			23
Car Wash												Α		В		D				25
Catering Service										Ρ	Ρ	Ρ	Ρ	Ρ	Ρ	Р	Ρ			26
Contractor Storage Yard																D	Ρ			35
Convenience Store										Α		в		Ρ						36
Convenience Store with Gas Sales												Α		Α						37
Day Labor Employment Service														Α		D	Ρ			41
Dispatching Office														В		Р	Ρ			42
Dog Daycare														Α		Р				43
Financial Institution										D	D	Α	Α	Α						55
Flea Market, Enclosed														В						57
Flea Market, Open														Α	Α	в				58
Funeral Home or Crematory												Α		Α		D				59
Green Market		Р								S		S		S						64
Hotel, Motel, SRO, Rooming and Boarding									Α			Α	в	в	D					72
Kennel, Type II (Commercial)		в												в		в	D			74-1
Kennel, Type III (Commercial		_										•		В		В	D			
Enclosed)												Α								74-2
Kiosk										Ρ	Ρ	Ρ	Ρ	Ρ	Ρ	Ρ	Ρ			75
[Ord. 2005-002] [Ord. 2006-036] [Or	d. 20	07-00	01] [0	rd. 2	2008	8-037	7] [C	ord.	2009	9-04	0]									
Кеу:																				
P Permitted by right																				
D Permitted subject to DRO app																				
S Permitted subject to Special P																				
B Permitted subject to Zoning C																				
A Permitted subject to Board of	Count	ty Co	mmis	sion	app	rova														

(This space intentionally left blank)

Notes:

<u>Underlined</u> indicates <u>new</u> text. If being relocated destination is noted in bolded brackets [Relocated to: ]. Stricken indicates text to be deleted.

# **ANALYSIS OF LIST OF PERMITTED USES** PERMITTED OR PROHIBTED IN PRA ZONING DISTRICTS (May 1, 2011)

	T	able	4.A	.3./	۱ - ۱	Jse	Ма	atrix	x Co	ont	inu	ed								
Zoning District/Overlay																				
		ricult serva			R	esid	lenti	al			С	omn	nerc	ial		Ind	N			
		1	1						_								Γ.	N		
Use Type	Ρ	Α	Α		R	R	R	R	R	С	С	С	С	С	С	I	I	Р	1	0
	С	G	Р	R	U	Е	т	s	М	Ν	L	С	н	G	R	L	G	0	Р	Т
		R		s	s						0		0		Е				F	Е
				Α	Α															
	r		•	С	omr	nerc	ial l	Jses	5	1	•							-	7	1
Landscape Service		D		Α								В		В		Ρ	Ρ			77
Laundry Services										Ρ		Ρ	Ρ	Ρ		Р	Ρ			78
Live/Work																				141-2
Lounge, Cocktail										Α		Α	Α	Ρ	Α					79
Medical or Dental Office										D	Α	Ρ	D	Ρ				Ρ	D	83
Monument Sales Retail												Α		Ρ		Ρ				86
Office, Business or Professional										Ρ	Ρ	Ρ	Ρ	Ρ						91
Pain Management Clinic																				91-1
Parking Garage, Commercial														Α		Ρ				95
Parking Lot, Commercial												В	В	D	Ρ	Р		Ρ		96
Pawnshop														Α						97
Personal Services										Ρ		Ρ	Ρ	Ρ	Ρ					98
Printing and Copying Services										Ρ	Ρ	Ρ	Ρ	Ρ		Р				100
Real Estates Sales Model, Non- PDD																				102
Repair and Maintenance, General										-		Α		Α		Р	Р	Р		107
Repair Services, Limited										Ρ		Р	Р	Р		Р	Р	Р		108
Restaurant, Type I												Α	Α	Α	Α					109
Restaurant, Type II										Α		D	Α	D	Α					111
Retail Sales, Auto Accessories and Parts										Р		Р		Р						113
Retail Sales, General										Ρ		Ρ		Ρ						114
Retail Sales, Mobile or Temporary		S								S	S	S	S	S	S	S	S	S		115
Self-Service Storage										-		Α		Α		D	D			120
Theater, Drive-In										-				Α	D					128
Theater, Indoor										Α		в		D	Ρ					129
Towing Service and Storage																Р	Р			130
Vehicle Sales and Rental						1				-	1	Α		Α		Α				135
Veterinary Clinic		D		в	в	1				Α	Α	в	в	Р		Р				136
Vocational School						1				-	1	Α	Р	Р		Р	Р	Р	Α	137
Work/Live Space										-										141-1
[Ord. 2005-002] [Ord. 2006-004] [Ord. 2006-036] [Ord. 2007-001] [Ord. 2010-005] [Ord. 2010-022]																				
Key:																				
P Permitted by right																				
D Permitted subject to approval by the DRO																				
S Permitted in the district only if a	-		/ Spe	cial I	Pern	nit														
<b>P</b> Dormitted in the district only if a		-	-																	

#### .... Matrix Contin -1

**B** Permitted in the district only if approved by the Zoning Commission (ZC)

Permitted in the district only if approved by the Board of County Commissioners (BCC) Α

(This space intentionally left blank)

Notes:

Underlined indicates new text. If being relocated destination is noted in bolded brackets [Relocated to: ]. Stricken indicates text to be deleted.

### **ANALYSIS OF LIST OF PERMITTED USES** PERMITTED OR PROHIBTED IN PRA ZONING DISTRICTS (May 1, 2011)

	Zoning District/Overlay																			
	Aar	icult							9-				,							
		serva			R	esid	enti	al			Co	omm	nerci	ial		Ind	Ν			
Use Type	Р	Α	Α		R	R	RR		R	с	с	с	с	С	С	1	1	Р	1	0
ose type	c	G	P	R	n U	E	т	s	м	N	L	c	н	G	R	Ľ	G	0	P	т
	C	R	F	n S	s	E	•	3	141		0	C	0	a	E	-	a	U	F	E
		n		-							0		0		E				Г	E
				A	A		Civi													
A low and	1		1	Pub	onc a	ana		c Us	ses	1						-				10
Airport		•		•				•	•	•		•		•	Α		Α	A P	A	10
Assembly, Nonprofit Institutional		Α		Α	^			Α	Α	Α	^	A A	^	A A				Р	A	14
Assembly, Nonprofit Membership				Α	A	Α	•	•	•	-	Α	B	Α	B				в		15 27
Cemetery		Α		A	A A	A	A	A	A	Α	•	A	Α	A	Α			Р	A	27
Place of Worship		A		A	A	A	A	Α	A	A	Α	A			A			Р		_
College or University Day Camp												A	Α	A A	D			P	A D	30 39
		в		Α	^	^	^	^	Α	Α	^	A	в	A B	D	в	в	P D	B	39 40
Day Care, General Day Care, Limited	<u> </u>	D		A	A A	A A	A	A A	A B	B	A B	A D	В D	В D	D	D	D	D	D	40
Government Services		D	Α	A	A	A	A	A	A	D	D	D	D	D	D	P	P	P	D	63
Kennel, Type IV (Animal Shelter)		U	A	A	A	A	A	A	A	U	U	A	U	A	U	P A	г D	Р А	A	74-3
Helipad		в	в	Α	Α	Α			Α			~	в	В	D	D	D	P	D	10
Homeless Resource Center		Б	Б	A	A	A			A			в	В	В	U	D	U	F	В	70-1
												A	A	A		U		Р	A	70-1
Hospital or Medical Center Landing Strip		В	в	в								A	A	A	в		в	Г	B	10
School, Elementary or Secondary		A		A	Α	Α	Α	Α	Α	A	Α	Α	Α	Α	Б	Α	5	Р	A	118
School, Liementary of Secondary							on U				_	<u>^</u>	_	<u> </u>			<u> </u>	F	^	110
Arena, Auditorium or Stadium						cath		363						Α	Α			D	Α	12
Campground	D		D											A	D			P	D	24
Entertainment, Indoor										A		Α		В	D	D		P	D	45
Entertainment, Outdoor										~		A		A	D	D		P	U	45
Fitness Center									Α	в		A	Α	A	P	P		P		56
Golf Course						Α	A	Α	A			Ā	~	В	D	D		В	в	62
Gun Club, Enclosed						^	~	~	~			~		В	P	D	Р	D	D	67
Gun Club, Open														D	A	U	F	В		67
Gun Range, Private			D	Α						-					^			P		68
Marine Facility				^									в	в	в	Р	Р	D		82
Park, Passive	Р	Р	Р	D	D	D	D	D	D	D	Р	Р	P	P	P	P	P	P	Р	93
Park, Public	D	F	F	В	B	A	A	A	В	В	F	D	F	D	D	D	D	P	D	94
Park, Neighborhood	P			P	P	P	P	P	P	P		P		P	P	P	P	P	P	92
Special Event	-		S	г S	г S	-	•	-	•	г S	S	S	S	г S	г S	S	•	S	S	124
Zoo				A										в	D	5		P	В	143
[Ord. 2005-002] [Ord. 2006-013] [Ord	1.200	)8-U3	7] [O		000	-040	1							-	-				2	
	u. 200	,0-03	110	u. 2	009	0+0	1													
Key: P Permitted by right																				
S Permitted in the district only if a	-		/ Sne	cial I	Pern	nit														
	PPIOV	cu by	oper	orari	CIII	iii.														

B Permitted in the district only if approved by the Zoning Commission (ZC)

A Permitted in the district only if approved by the Board of County Commissioners (BCC)

#### Notes:

<u>Underlined</u> indicates <u>new</u> text. If being relocated destination is noted in bolded brackets [Relocated to:]. Stricken indicates text to be deleted.

### **ANALYSIS OF LIST OF PERMITTED USES** PERMITTED OR PROHIBTED IN PRA ZONING DISTRICTS (May 1, 2011)

Table 4.A.3.A - Use Matrix Continued																				
	Zoning District/Overlay																			
		ricult			B	ocid	lenti	al			<u> </u>	- - mm	nerci	ial		Ind				
	Con	serva	tion		11	esiu	enti	ai								inc	Ν			
Use Type	Р	Α	Α	Α	R	R	R	R	R	С	С	С	С	С	С	Т	Т	Ρ	Т	0
	С	G	Р	R	U	Е	т	s	М	Ν	L	С	н	G	R	L	G	0	Ρ	Т
		R		s	s						ο		0		Е				F	Е
				Α	Α															
				Α	gric	ultu	ral l	Jses	5	1										
Agriculture, Bona Fide		Ρ	Ρ	Р	Α	Α	Α	Α	Α	Α	Α	Α	Α	Α	Α	Α	Α	Ρ	Α	3
Agriculture, Light Manufacturing		D	D	Α												Ρ	Ρ			4
Agriculture, Packing Plant		D	D	Α										Α		D	D			5
Agriculture, Research/ Development		D	D													Р	Р	Р	в	3.1
Agriculture, Renewable Fuels Production			Р																	3.2
Agriculture, Sales and Service		в										Α		Р						6
Agriculture, Storage		Р	Р	Р	Р	D	D	D	D	Р		Р		Р		Р	Р	Р	Р	7
Agriculture, Transshipment		D	D													D	Р			8
Aviculture, Hobby Breeder		Р	Р	Р	Ρ					-										19
Community Vegetable Garden		Ρ	Ρ	Р	Ρ	Р	Р	Р	Ρ	Ρ	Р	Р	Ρ	Ρ	Ρ	Ρ	Ρ	Ρ	Ρ	32
Equestrian Arena, Commercial		D		в	В	в				Α	Α	в	В	В	Ρ	В	В	D	D	47
Farmers Market		D		D						Ρ		Ρ		Ρ		Ρ	Ρ	Ρ	D	52
Farrier		Р	Р	Ρ	Ρ					Ρ		Ρ		Ρ						53
Groom's Quarters		Α	Α	Α	Α	Α	Α	Α	Α	Α	Α	Α	Α	Α	Α	A	Α	Α	Α	65
Nursery, Retail		Р		в	Α	Α	Α	Α	Α	Ρ		Ρ		Ρ		В	В			88
Nursery, Wholesale		Р	Р	D	В	в	в	В	В	В		Ρ		Ρ	Ρ	Ρ	Ρ	Ρ		89
Potting Soil Manufacturing		D	D													В	D	Ρ		99
Produce Stand		S	S	S	S	Α	Α	Α	Α	S	S	S	S	S	S	S	S	S	S	101
Shadehouse		Р	Ρ	Ρ	Ρ	Ρ	Ρ	Ρ	Ρ	Ρ	Ρ	Ρ	Ρ	Ρ	Ρ	Ρ	Ρ	Ρ	Ρ	121
Stable, Commercial		D	D	D	D	Α	Α	Α	Α	В	В	D	D	D	Ρ	D	D	D	D	125
Stable, Private		Ρ	Ρ	Ρ	Ρ	Ρ	В	В	В											126
Sugar Mill Or Refinery			Ρ														Α			127
[Ord. 2006-036] [Ord, 2008-037] [Or	d. 200	)9-04	0]																	
Кеу:																				
P Permitted by right																				
D Permitted subject to approval b	•		~		_															
S Permitted in the district only if approved by Special Permit																				
<ul> <li>B Permitted in the district only if a</li> <li>Dermitted in the district only if a</li> </ul>		-			-								•							
A Permitted in the district only if a	approv	ed by	the l	∃oar	d of	COU	inty	Com	mis	sione	ers (I	RCC	)							

(This space intentionally left blank)

Notes:

<u>Underlined</u> indicates <u>new</u> text. If being relocated destination is noted in bolded brackets [Relocated to: ]. Stricken indicates text to be deleted.

*Italicized* indicates text to be relocated. Source is noted in bolded brackets [Relocated from: ]. .... A series of four bolded ellipses indicates language omitted to save space.

### ANALYSIS OF LIST OF PERMITTED USES PERMITTED OR PROHIBTED IN PRA ZONING DISTRICTS (May 1, 2011)

Table 4.A.3.A -	<b>Use Matrix</b>	Continued
-----------------	-------------------	-----------

	Zoning District/Overlay																			
	Agr	ricult	ure/						-				-			l in d	ustry			
	Con	serva	ation		п	esio	lenti	ai	-			2000	nerci	a	_	ina	Ν			
Use Type	Р	Α	Α	Α	R	R	R	R	R	С	С	С	С	С	С	Т	Т	Ρ	Т	0
	С	G	Р	R	U	Е	т	s	м	Ν	L	С	н	G	R	L	G	0	Ρ	т
		R		s	s						0		0		Е				F	Е
				Α	Α															
	u		-	Util	ities	5 & E	Exca	vati	on	1		-	-	-		-				
Air Curtain Incinerator			Α													Α	Α	Α		9
Air Stripper, Remedial		Р	Р							Ρ	Ρ	Ρ	Ρ	Ρ	Ρ	Ρ	Ρ	Ρ	Ρ	11
Chipping and Mulching		D	В													В	D	D		28
Communication Cell Sites on Wheels (COW) Tower, Mobile	S	S	s	s	s	s	s	s	s	S	s	s	s	s	S	S	s	s	s	31
Communication Panels, or Antennas, Commercial		D	Р	в	в	в	в	в	D	D	D	D	D	D	D	Ρ	Ρ	Р	В	31
Communication Tower, Commercial	Α	Α	D	Α	Α	Α	Α	Α	Α	Α	Α	в	в	в	в	D	D	D	A	31
Composting Facility		D	D													D	D	D		33
Electric Power Facility	-		Α							Α	Α	Α	Α	Α	Α	Α	Α	Р	Α	44-1
Electric Transmission Facility		Α	Α	Α	Α	Α	Α	Α	Α	Α	Α	Α	Α	Α	Α	Α	Α	Р	Α	44-2
Excavation, Agriculture		D	D	D	D	D	D	D	D	D	D	D	D	D	D	D	D	Ρ	D	49
Excavation, Type I		Ρ	Ρ	Ρ	Ρ	Ρ	Ρ	Ρ	Ρ										Ρ	49
Excavation, Type II		D	D	D	D	D	D	D	D	D	D	D	D	D	D	D	D	D	D	49
Excavation, Type III A			Α	Α										A	Α	Α	Α	Α		49
Excavation, Type III B			Α	Α										Α	Α	Α	Α	Α		49
Recycling Center										Α		в		D		Ρ	Ρ	Ρ		103
Recycling Collection Station										D	D	D	D	D		D	D	D	D	106
Recycling Drop Off Bin			D							D	D	D	D	D	D	D	D	D	D	104
Recycling Plant																в	D	Ρ		105
Renewable Energy Facility, Solar		D	D	D	D	D	D	в	В	D	D	D	D	D	D	D	D	D	D	106-1
Renewable Energy Facility, Wind		Α	Α	Α	Α	Α	Α	Α	Α	Α	Α	Α	Α	Α	Α	Α	Α	Α	Α	106-2
Sanitary Landfill or Incinerator																		Ρ		117
Solid Waste Transfer Station			Α	Α	Α									Α		Α	В	Ρ	Α	123
Utility, Minor		D	D	D	D	D	D	D	D	D	D	D	D	D	D	D	D	Ρ	D	134
Water or Treatment Plant			Α	Α	Α	Α	Α	Α	Α	Α	Α	Α	Α	Α	Α	D	D	Ρ	Α	139
[Ord. 2006-004] [Ord. 2007-001] [Ord	d. 200	9-04	0] [O	rd. 2	010	-005	]													
Key:																				
P Permitted by right																				
D Permitted subject to approval by			_																	
S Permitted in the district only if an	nrove	hy he	Snec	ial P	erm	it														

S Permitted in the district only if approved by Special Permit

**B** Permitted in the district only if approved by the Zoning Commission (ZC)

A Permitted in the district only if approved by the Board of County Commissioners (BCC)

(This space intentionally left blank)

Notes:

<u>Underlined</u> indicates <u>new</u> text. If being relocated destination is noted in bolded brackets [Relocated to:]. Stricken indicates text to be deleted.

### ANALYSIS OF LIST OF PERMITTED USES PERMITTED OR PROHIBTED IN PRA ZONING DISTRICTS (May 1, 2011)

Table 4.A.3.A - Use Matrix Continued	
--------------------------------------	--

Table 4.A.J.A - Use Matrix Continued																				
	Zoning District/Overlay																			
		ricult serva		Residential							Co	omn	nerc	ial		Ind	N			
Use Type	Р	Α	Α	Α	AR		R	R	R	С	С	С	С	С	С	Ι	Ι	Ρ	Ι	0
	С	G	Р	R	U	Е	т	s	м	Ν	L	С	н	G	R	L	G	0	Р	т
		R		s	s						ο		ο		Е				F	Е
				Α	Α															
Industrial Uses																				
Asphalt or Concrete Plant																Α	В			13
Data Information Processing											D	D	Ρ	Ρ		Ρ	Ρ			38
Film Production Studio													D	D	Α	Ρ	Ρ	Ρ	Α	54
Gas and Fuel, Wholesale																Α	В	Ρ		61
Heavy Industry																Α	D			69
Laboratory, Industrial Research																В	Ρ			76
Machine or Welding Shop																Ρ	Ρ			80
Manufacturing And Processing																Ρ	Ρ			81
Medical or Dental Laboratory													В	Ρ		Ρ				84
Salvage or Junk Yard																	Α			116
Transportation Facility														В		D	D	Ρ	В	133
Truck Stop																Α	Α			131
Warehouse																Ρ	Ρ			138
Wholesaling, General																Ρ	Ρ			140
Key:																				
P Permitted by right																				
D Permitted subject to approval by																				
S Permitted in the district only if a	oprove	ed Sp	ecial	Perr	nit															

**B** Permitted in the district only if approved by the Zoning Commission (ZC)

A Permitted in the district only if approved by the Board of County Commissioners (BCC)

(This space intentionally left blank)

 $\label{eq:coning} U:\CODEREV\Research - Central\URA\2011\2 Meetings\5-6-11 Subcommittee\Exhibit C - Analysis of PRA Uses FINAL.docx$ 

#### Notes:

<u>Underlined</u> indicates <u>new</u> text. If being relocated destination is noted in bolded brackets [Relocated to:]. Stricken indicates text to be deleted.