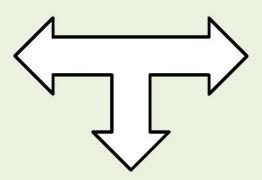
# PALM BEACH COUNTY ZONING DIVISION CODE REVISION SECTION

# PRODUCE STAND AND RELATED USES SUBCOMMITTEE

OCTOBER 2011

#### TOPICS OF DISCUSSION

PRODUCE STAND IN U/S TIER




PRODUCE STAND IN AGR TIER

**NEW USE?** 

# CONSISTENCY WITH THE PLAN

#### COUNTY LEVEL

#### **COMPREHENSIVE PLAN**



**UNIFIED LAND DEVELOPMENT CODE (ULDC)** 

### MANAGED GROWTH TIER SYSTEM

The Comprehensive Plan implemented the Managed Growth Tier System to protect existing communities and to direct the location and timing of future development within 5 tiers.

#### COMPREHENSIVE PLAN

#### TIER SYSTEM

Urban / Suburban Tier

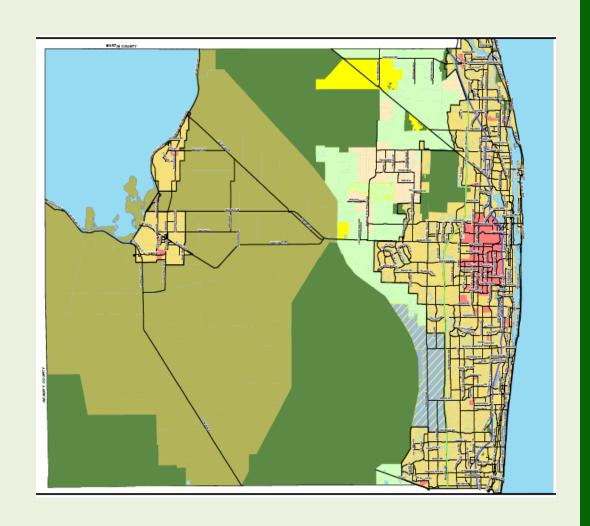
> Exurban Tier

> > Rural Tier

Agricultural Reserve Tier

Glades Tier

Conservation Area



# FUTURE LAND USE ATLAS REGULATIONS

#### AGRICULTURAL USES IN THE <u>URBAN/SUBURBAN TIER</u>

- **1.** The Plan considers conforming any existing agricultural uses within the Tier.
- 2. Agricultural uses are expected to convert to other uses when the agricultural uses are not longer economically viable.
- 3. Plan allows agricultural uses to be permitted in this Tier subject to conditions of approval to support agricultural industry as long as the land uses and operations are compatible with adjacent and surrounding uses.

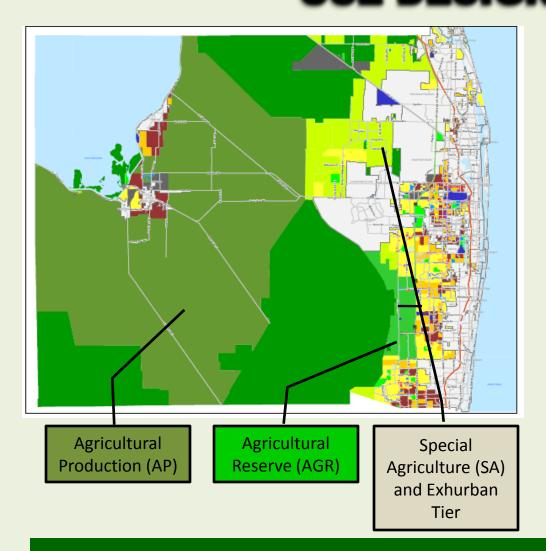
#### PRODUCE STANDS IN AGRICULTURAL RESIDENTIAL

#### **VESTED BY ORDINANCE 95-38**

All stands with a valid permit in effect on **July 11, 1995**, and which have been operating continually with a valid occupational license since issuance of the valid permit, shall be grandfathered.

- CONTINUE OPERATION IN THE CONFIGURATION AS EXISTED. EXPANSIONS ARE NOT PERMITTED.
- NOT TO EXCEED 300 SF
- NOT TO SELL OTHER PRODUCTS UNLESS THOSE PERMITTED IN THE AGRICULTURAL STAND.
- NO VENDING MACHINES

# AGRICULTURAL FUTURE LAND USE DESIGNATIONS



## FUTURE LAND USE DESIGNATION

The land use designations and provisions included in this Element are designed to support the Agricultural Industry while satisfying other goals of the County.

# FUTURE LAND USE ATLAS REGULATIONS

#### **COMMERCIAL USES IN THE AGRICULTURAL TIER**

- **1. Policy 1.5-j** states "Commercial uses permitted in Agricultural Reserve Tier shall be limited to those, which serve the needs of the farmworker community, existing residents, and future residents of an AGR-PDD."
- 2. Policy 1.5-K allows limited Commercial Low FLU in the AGR Tier only for three specific areas to be developed in the form of Agricultural Reserve Traditional Marketplace Development (AGR-TMD).

#### **CURRENT SITUATION**

#### PRODUCE STAND IN U/S TIER

PRODUCE STAND IN AGR TIER

- Expansion of sales represent General Retail = Commercial
- Commercial uses are consistent with the U/S Tier.
- Commercial uses are CC, CG, CN, and Commercial PDD such as MUPD, MXPD, LCC, and commercial pod of PUD.

 Commercial uses are only permitted in CL FLU subject to specific areas and to be developed as TMD.