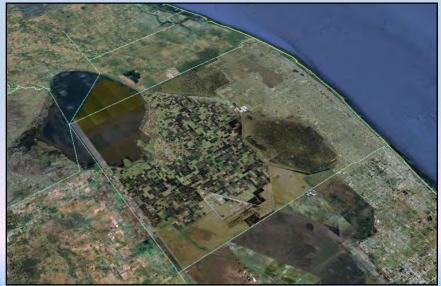
Palm Beach County Evaluation and Appraisal Report 2011





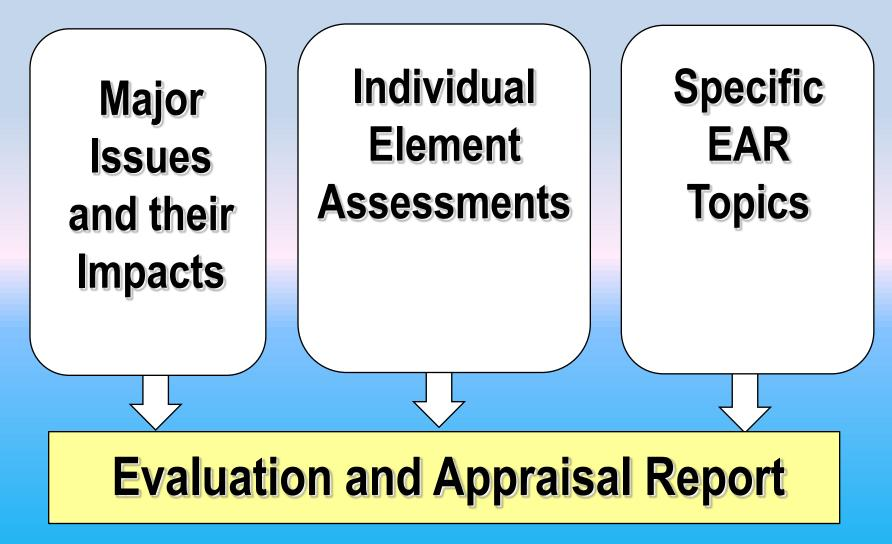
Scoping Meeting Overview

Background EAR Process Comp Plan Major Issues Preliminary List > Additional Potential Issues Wrap-up Data Resources >Questions





Major Components of the EAR





Following the Scoping Meeting

- Finalize List of Major Issues
- Conduct Issue Meetings
 - -Data and analysis
 - -Alternatives
 - -Public Input
- BCC Workshop for Direction

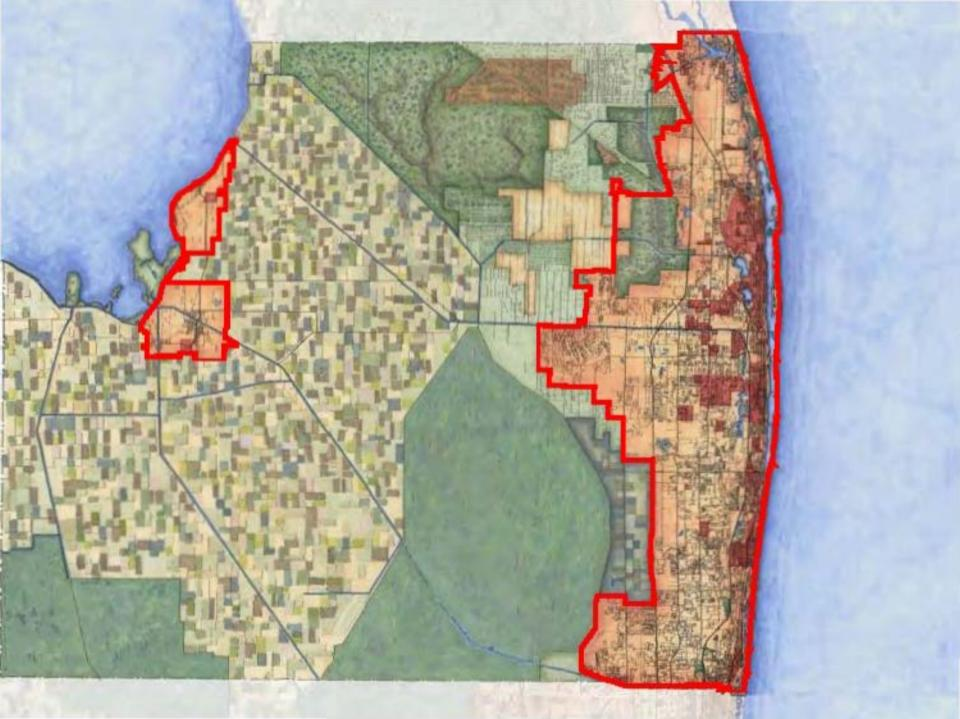


The Comprehensive Plan

- 15 Elements
 - 10 required
- Adopted in 1989



- Reflected patterns from '72 and '80 plans
- Urban Service Area Concept
 - Efficient service delivery
 - Preserve quality of life

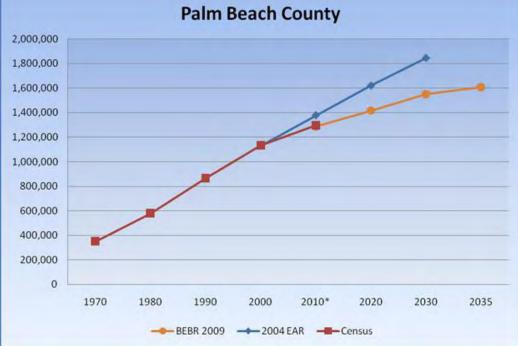




Median Value Existing Single-family Home:

In 2004: \$300 k In 2010: \$245 k





2030 BEBR Population Projections In 2004: 1.91 M In 2010: 1.55 M

000 000 000 000 000 000 000

Potential Major Issues





Demonstration of Need

• State Rule 9J-5.006(2) – Future Land Use based on:

- Availability of facilities and services
- Character of undeveloped lands / Need for redevelopment
- Amount of land needed to accommodate population
- State revising rule
 - Accommodate anticipated growth considering goals & objectives
- Latest BEBR Projections
 - Adequate supply through 2030 and beyond
- Which Plan goals merit approval of additional density?



Strengthening Managed Growth

Managed Growth Tier System

- 5 Tiers Established (1999)
- Maintain Character of Tiers
- Optional Mixed-Use Districts

Regulations vs. Pro-active Strategies

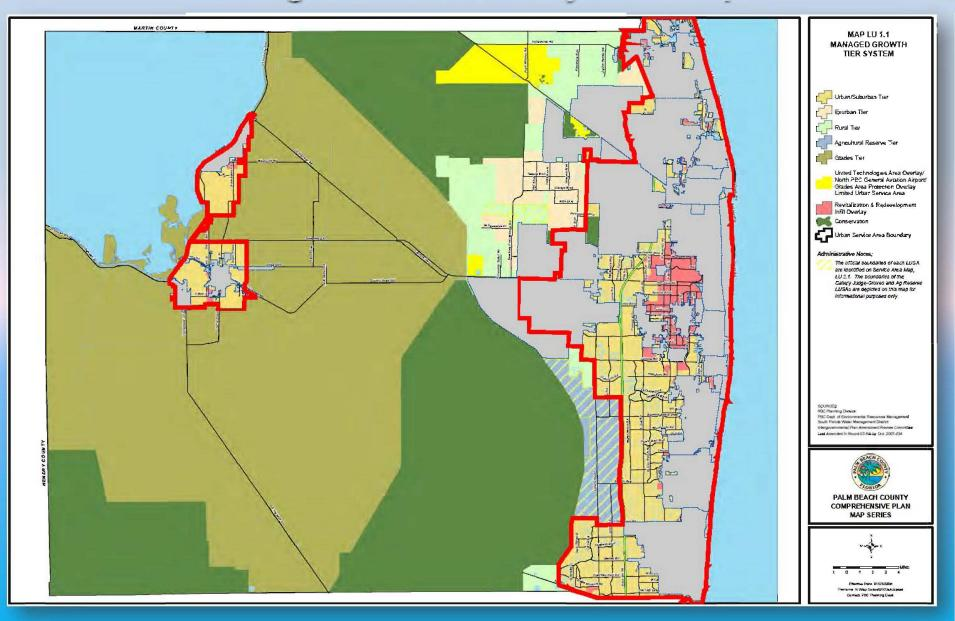
- Protect rural/exurban lifestyle
- Incentivize infill & redevelopment in U/S Tier
- Preserve Agriculture
- Protect Environmentally Sensitive Lands






How will the County protect the character of areas and enhance sustainability?


Managed Growth Tier System Map





New Requirements for Energy Efficiency



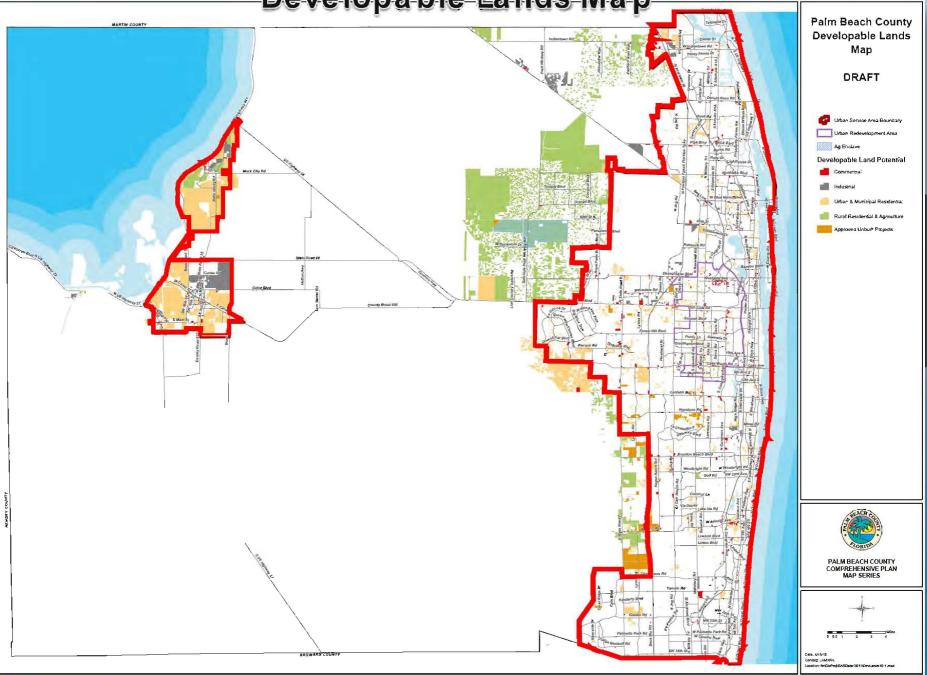


• HB 697

- Promote energy efficient land use patterns
- Reduce transportation-related Greenhouse Gas (GHG) emissions
- Reduce energy expenses for residents and businesses
- What strategies will the County employ to meet these requirements?



Developable-Lands-Map





General to Local Planning


- Land Use and Development Regulations
 - Generalized by Tier, address Ag. lands converting to suburban
 - · Formulated when more land available for development
- Developable land within established pattern
 - Surrounded by neighbors Urban, Suburban & Rural Infill

Public Involvement

- Existing opportunities are near end of the process
- Five existing Neighborhood plans Hundreds of Neighborhoods
- Active/vocal community groups Delray Alliance, COBWRA, & others
- How can the County best enhance public participation in the land development process?



Future of the Glades



•The Glades

• EAA, Conservation & Cities

Since 2004 EAR

- Everglades restoration
- •Mine approvals
- ILC proposal
- Continued economic development efforts

Status of Activities/Issues

- •ILC approved in Glades communities
- Restoration purchase decision
- Mining concerns addressed

Focus shifts to Glades Communities





Glades Communities

•Glades Communities require

- Viable development options
- Annexation Planning
- County and Municipal Coordination



•What Comprehensive Plan changes are required?



Public Comment

Process:

- Complete Issue Form
- Comment at Podium if desired (focus on major issues)
- Submit Issue Form to staff

Preliminary List of Issues:

- Demonstration of Need
- Strengthening Managed Growth
- New Energy Requirements
- General to Local Planning
- Future of the Glades

"Major Issues" are ...those few things with the potential to significantly affect the community in the next planning period...

Thank you for participating!



Scoping Meeting Wrap-Up

- Shared Data Resources
- Additional Opportunities for Participation
- Questions