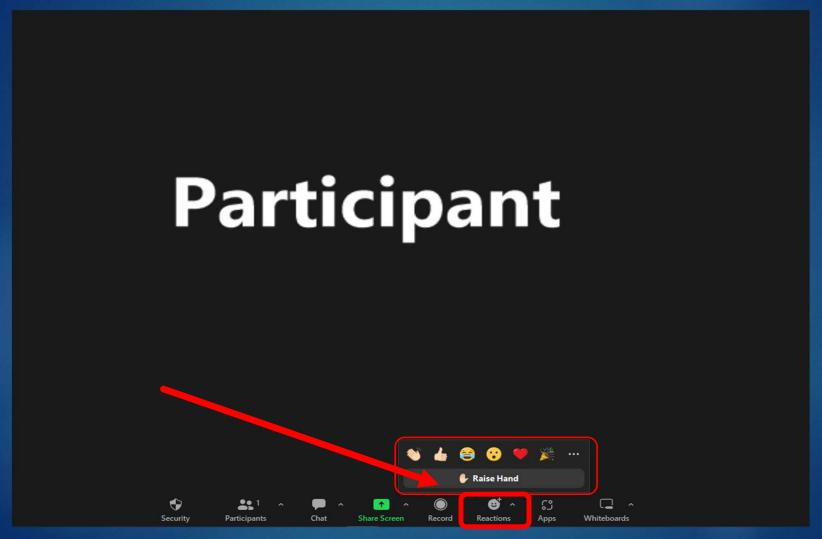
Biltmore Acres Lantana Rural Enclave Overlay

INFORMATIONAL MEETING #2 JANUARY 18, 2023 3:00PM-4:00PM

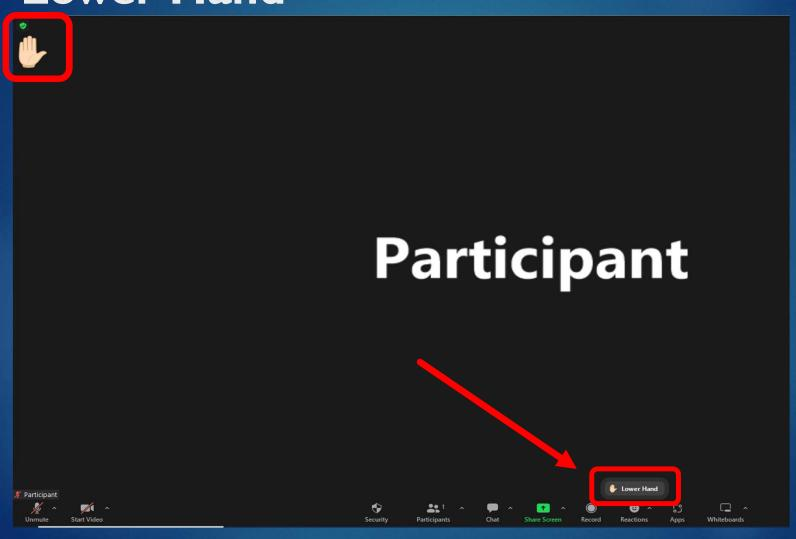
Agenda

- 1. Opening Remarks & Introductions
- 2. Recap Comprehensive Plan & Related Policies
- 3. Biltmore Acres Lantana Rural Enclave Overlay
 - a. Proposed Boundaries
 - b. Proposed Policy Language
- 4. Next Steps & Timeline
- 5. Comments & Questions

Raise Hand



Lower Hand



Opening Remarks

- I. Purpose of this meeting is to:
 - a. Relay information about the proposed Overlay
 - b. Provide opportunity for comments & questions
- 2. Meeting announced at the 11/17/22 virtual meeting, and posted to the Biltmore Acres Lantana Rural Enclave Overlay webpage
- 3. Meeting will conclude by 4:00PM
- 4. Questions & comments at end of staff presentation
 - a. Time will be allotted to speak and ask questions
- 5. Staff Introductions

Comprehensive Plan & Related Polices

Comprehensive Plan Structure

Goals

▶ Long-term end toward which effort is directed

Objectives

Specific & measurable end that is achievable, and marks progress toward a goal

Policies

 Guide action on current and future decision making to achieve identified Goals & Objectives

Policies in the Comprehensive Plan

Policy 2.1-k: Palm Beach County shall utilize a series of overlays to implement more focused policies that address specific issues within unique identified areas as depicted on the Special Planning Areas Map in the Map Series.

Policies in the Comprehensive Plan

Policy 2.2.1-p: Rural Enclaves in Urban Service Area. The County recognizes that there are long established rural residential enclave communities and homesteads in locations within the Urban Suburban Tier that have Low Residential future land use designation. The County supports the continuation of these rural areas in order to encourage a high quality of life and lifestyle choices for County residents. In addition, within these areas the County may apply the ULDC standards for rural residential development as follows:

- I. in low density areas in Urban Residential future land use categories;
- 2. on parcels presently used for agricultural purposes; or
- 3. on parcels with a Special Agricultural future land use category.

Biltmore Acres Lantana Rural Enclave Overlay

NEW Sub-Objective 1.2.8: Rural Enclave Overlay

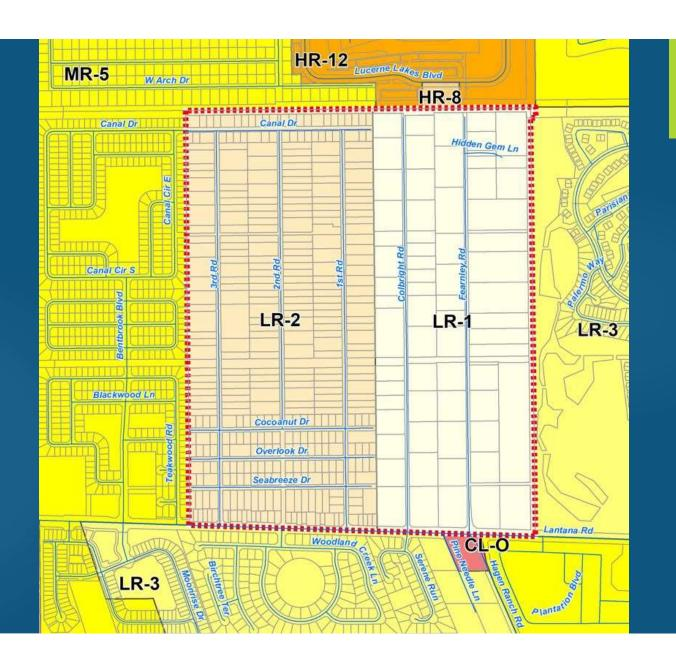
The purpose of the Rural Enclave Overlay is to establish policies in the Urban/Suburban Tier to recognize the unique, low density character of communities within the Tier that assist in providing a diversity of lifestyles and promotes the continuation of agriculture.

NEW Policy 1.2.8-a: Boundaries. The County supports and recognizes the following communities as Rural Enclaves, which further Policy 2.2.1-p:

a. Biltmore Acres and Fernley/Colbright Road

The specific boundaries of **the** Rural Enclave Overlay are depicted on the Special Planning Areas Map, LU 3.1.

Proposed Boundaries



NEW Policy 1.2.8-b: Residential Density. The County encourages low residential densities within the Rural Enclave Overlay. Applications requiring approval by the Board of County Commissioners (BCC) that result in a higher residential density including but not limited to tier changes, future land use amendments, and residential rezoning shall require approval by at least five members of the BCC.

NEW Policy 1.2.8-c: Agriculture. The continuation of agricultural uses is encouraged within the Rural Enclave Overlay.

NEW <u>Policy I.2.8-d: Natural Environment.</u> The retention of native vegetation within the Rural Enclave Overlay is encouraged.

Next Steps & Tentative Timeline

- I. Informational Meetings
 - ✓ Thursday, November 17 at 3pm
 - ✓ Wednesday, January 18 at 3pm
- 2. Planning Commission Hearing
 - > Preceded by mail notice with dates of public hearings
 - ➤ March or April, 2023 at 9:00AM (Vista Center)
- 3. Board of County Commissioners Transmittal Hearing
 - > Wednesday, May 3, 2023 at 9:30AM (Downtown WPB)
- 4. Board of County Commissioners Adoption Hearing
 - > TBD (if transmitted)

Questions?

Jerry Lodge, Planner II
561-233-5315
glodge@pbcgov.org

2300 N. Jog Rd West Palm Beach, FL 33411

Visit the Overlay Webpage:

https://discover.pbcgov.org/pzb/planning/Projects-Programs/Biltmore Acres Rural Enclave Overlay.aspx