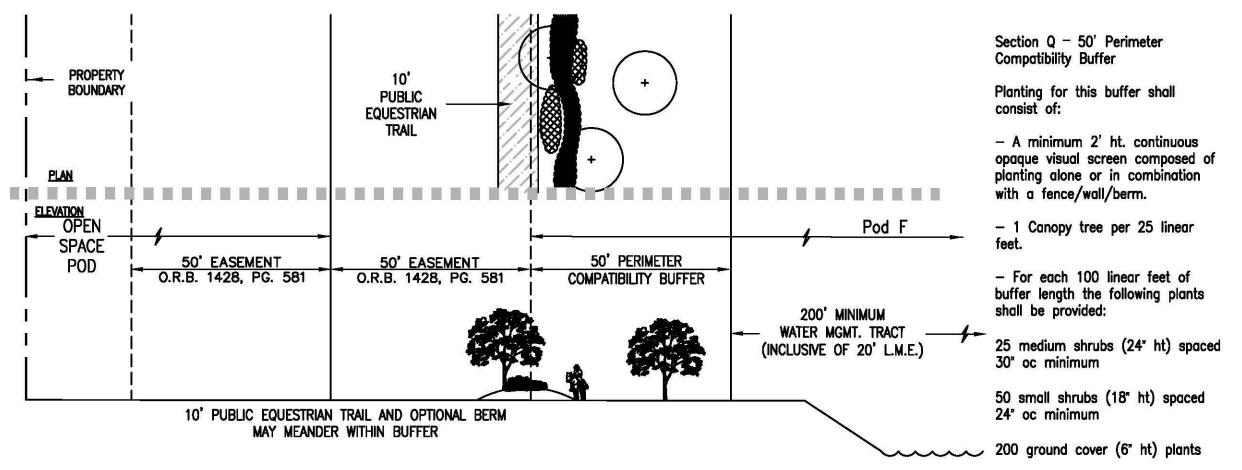
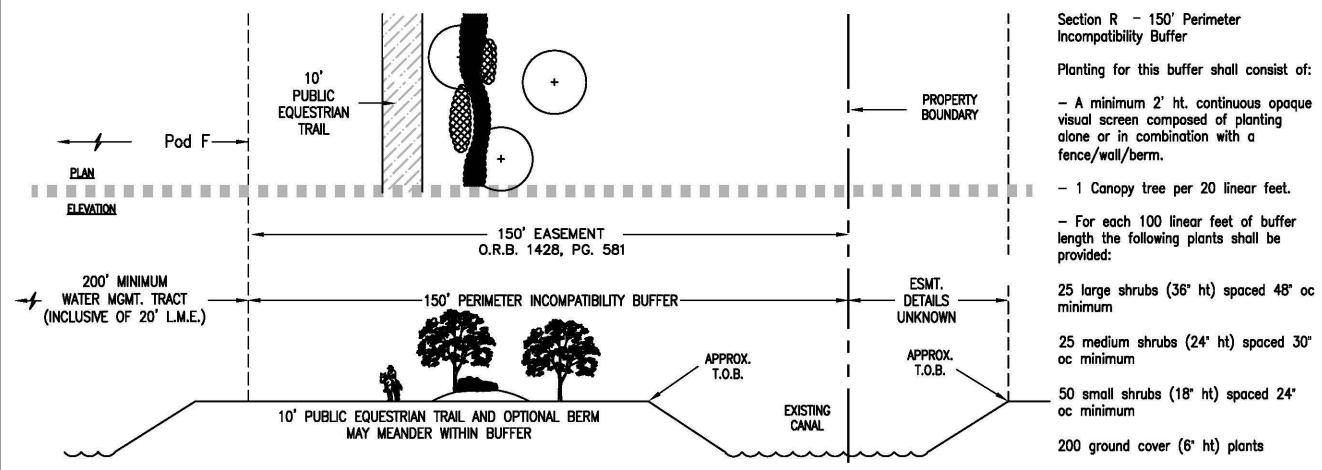


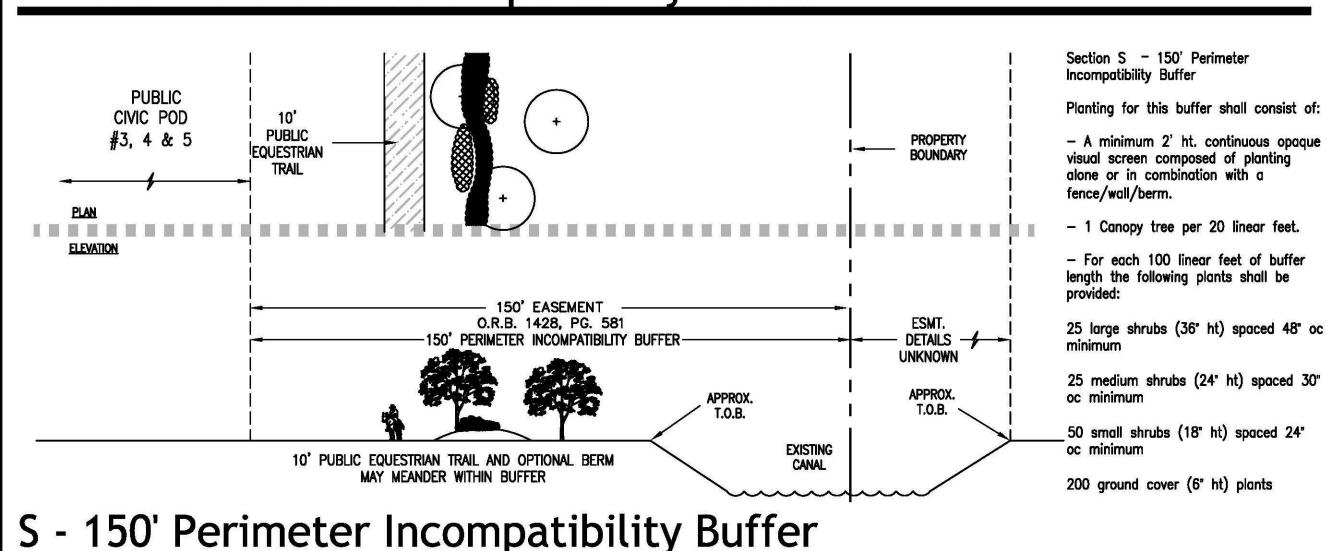
P - 50' Perimeter Compatibility Buffer (North Boundary Pod F)



Q - 50' Perimeter Compatibility Buffer (West Boundary Pod F)

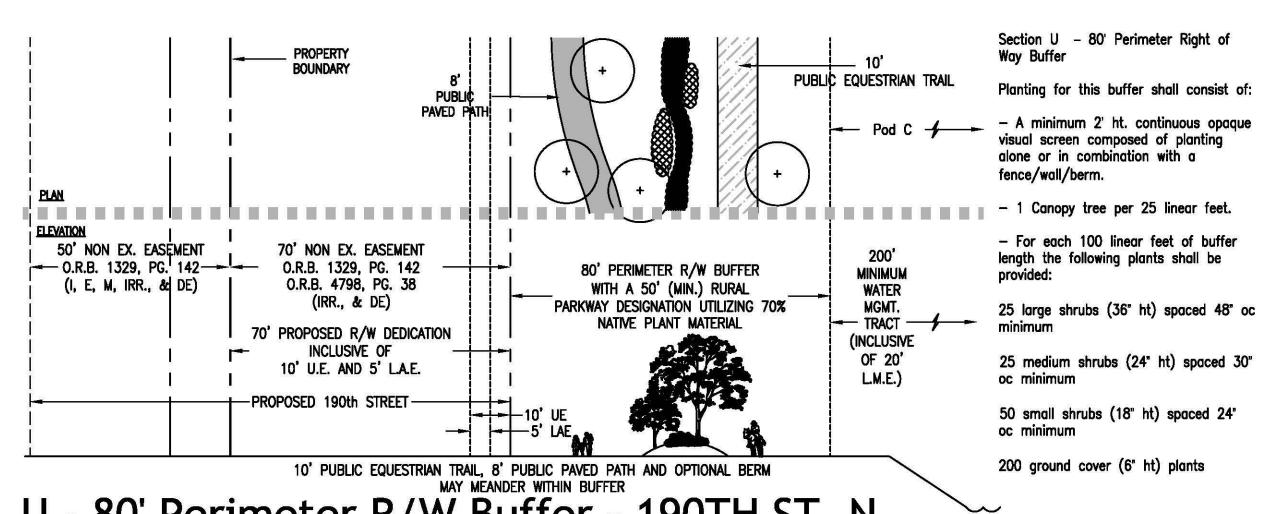


R - 150' Perimeter Incompatibility Buffer




Section S - 150' Perimeter PRIVATE Planting for this buffer shall consist of: RECREATION POD #2 PROPERTY BOUNDARY - A minimum 2' ht. continuous opaque **IEQUESTRIAN** visual screen composed of planting alone or in combination with a fence/wall/berm. - 1 Canopy tree per 20 linear feet. - For each 100 linear feet of buffer 150' EASEMENT length the following plants shall be O.R.B. 1428, PG. 581 25 large shrubs (36" ht) spaced 48" oc DETAILS + 25 medium shrubs (24" ht) spaced 30" T.O.B. 50 small shrubs (18" ht) spaced 24" **EXISTING** 10' PUBLIC EQUESTRIAN TRAIL AND OPTIONAL BERM CANAL MAY MEANDER WITHIN BUFFER 200 ground cover (6" ht) plants

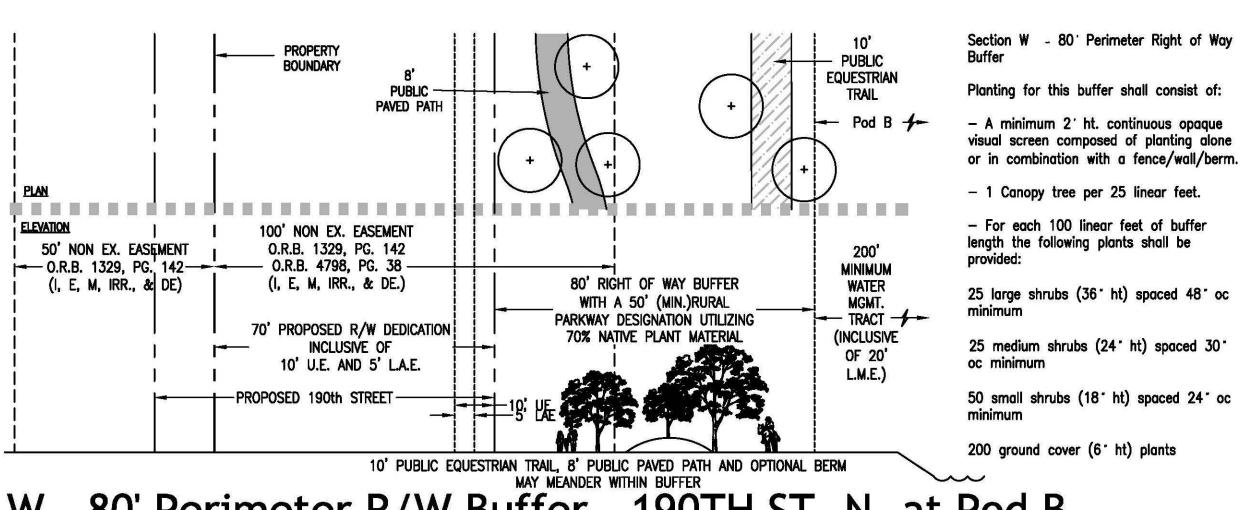
T - 150' Perimeter Incompatibility Buffer



U - 80' Perimeter R/W Buffer - 190TH ST. N.



V - 50' Perimeter R/W Buffer - 190TH ST. N. at Commercial Pod



W - 80' Perimeter R/W Buffer - 190TH ST. N. at Pod B

Consultants: **CIVIL ENGINEER**

BEACH

PALM BEACH ASSOCIATES

GLH Engineering, LLC 1600 Sawgrass Corporate Pkwy Suite 400 Sunrise, FL 33323 954-753-1730

SURVEYOR Sand and Hills Survey, Inc. 8461 Lake Worth Road, Suite 410 Lake Worth, FL 33467 (561) 209-6048

TRAFFIC ENGINEER Simmons and White 2581 Metrocentre Blvd. Suite West Palm Beach, FL 33407 (561) 478-7848

PLANNERS Urban Design Kilday Studios 610 Clematis Street, Suite CU02 West Palm Beach, FL 33401

(561) 366-1100

INDIAN TRAILS **GROVE - PUD**

Palm Beach County, Florida Sheet title: **PRELIMINARY**

2015-07-15

Revisions: 2015-09-28 Resubmittal 2016-01-25 Resubmittal 2016-02-22 Resubmittal

Regulating Plan

Sheet number:

PRP-5

Zoning Stamps: