

County Administration P.O. Box 1989 West Palm Beach, FL 33402-1989 (561) 355-2040 FAX: (561) 355-3982 www.pbcgov.com

Palm Beach County Board of County Commissioners

Robert S. Weinroth, Mayor

Gregg K. Weiss, Vice Mayor

Maria G. Marino

Dave Kerner

Maria Sachs

Melissa McKinlay

Mack Bernard

County Administrator

Verdenia C. Baker

"An Equal Opportunity Affirmative Action Employer"

Official Electronic Letterhead

February 7, 2022

Natalie Kraft Lead Scientist, Applied Sciences Bureau South Florida Water Management District 3301 Gun Club Road West Palm Beach, Florida 33406

Dear Ms. Kraft,

Subject: Palm Beach County Comments on Rulemaking to Protect Water Made Available by the Loxahatchee River Watershed Restoration Project

Palm Beach County (County) supports South Florida Water Management District (SFWMD or District) efforts to advance Comprehensive Everglades Restoration Plan (CERP) projects within the County. More specifically, the County supports the District's ongoing rulemaking effort related to implementing the Loxahatchee River Watershed Restoration Project (LRWRP) and its associated forward momentum. This letter is intended to communicate the County's initial concerns and other comments to SFWMD based on the County's review of the proposed rule, published in the Florida Administrative Register on December 21, 2021, revisions to the Applicant's Handbook for Water Use Permit Applications (Applicant's Handbook), released January 12, 2022, the Draft Technical Document Supporting Rulemaking to Protect Water Made Available by the Loxahatchee River Watershed Restoration Project (Technical Document), dated January 2022, and the County's participation in Rule Development Workshop #1, held virtually on January 25, 2022.

Overall, the County has some key concerns and would like a clear understanding of the proposed rule's potential impacts on the County's natural areas, future water resources projects, and existing and future legal uses of water. In addition to the comments provided herein, Attachment 1 is the Applicant's Handbook with detailed County comments and Attachment 2 is the Technical Document with detailed County comments. Attachment 3 is a map of the SFWMD-proposed North Palm Beach County/Loxahatchee River Watershed Water Body boundaries along with boundaries of County Natural Areas that is intended to assist in communicating the inconsistencies in the above-referenced documents described below. Ms. Natalie Kraft February 7, 2022 Page 2 of 5

The County is an integral partner and stakeholder in the joint state-federal process to restore and protect the Loxahatchee River watershed. The County, in collaboration with state and local partners, has invested well over \$400 million to acquire, restore and manage over 30,700 acres of land within the watershed. The County recognizes the District's obligation to allocate or reserve water related to this CERP project and the desire of SFWMD to move quickly with this rulemaking effort in advance of negotiating and executing a Project Partnership Agreement with the United States Army Corps of Engineers (USACE) later this year. However, public engagement activities and the quality of final rule language should not be sacrificed to meet arbitrary administrative deadlines and therefore the County urges the District to allocate sufficient time for this rulemaking effort.

Below are the County's observations, suggestions and questions compiled to date on the subject rulemaking effort:

- 1. The County seeks a better understanding regarding why the District chose to meet its statutory obligations to allocate or reserve water made available by LRWRP by expanding the Lower East Coast Everglades Waterbodies and Northern Palm Beach County/Loxahatchee River Watershed Waterbodies Restricted Allocation Area instead of implementing a water reservation. This decision seems to deviate from the District's previous practice of implementing a water reservation to meet its statutory requirements for other CERP projects, even when the area was already subject to a restricted allocation area. During Rule Development Workshop #1, District staff stated that duplicative rulemaking concerns and Governor DeSantis' Executive Order 19-12 influenced the District's current position. As such, the County requests additional information on this SFWMD decision because the stated concerns and Executive Order 19-12 existed during the District's prior rulemaking efforts in 2020 (e.g. Everglades Agricultural Area Reservoir) and yet the District chose to enact water reservations.
- 2. Section 1.1 (Definitions) of the Applicant's Handbook needs substantial revisions. First, some of the terms are "short-hand" and not the proper nor legal names of the identified areas/waterbodies. For example, the County owns and the County's Environmental Resources Management Department manages Loxahatchee Slough Natural Area, Hungryland Slough Natural Area, and Pine Glades Natural Area, not the Loxahatchee Slough, Hungryland Slough, and Pine Glades. Additionally, the reliance on the proposed Figure 3-2 within the Applicant's Handbook leads to significant confusion because the proposed Figure 3-2 is vague and inaccurately labeled. To highlight this confusion, the purple-shaded area immediately southeast of the Hungryland Slough Natural Area label and east of the C-18W Reservoir Area appears to incorporate portions of a privately-owned development and County's Sweetbay Natural Area, both of which are not labeled in proposed Figure 3.2 or defined in Section 1.1. In addition, the County's Cypress Creek and Pine Glades Natural Areas are not labeled on proposed Figure 3.2. The County suggests the District reevaluate the proposed definition and Figure 3-2 and revise both accordingly. Any revisions to the proposed definition and Figure 3-2 should also be included in the Technical Document.
- 3. Additional terms within the Applicant's Handbook are also unclear, undefined, or unnecessary. As presented, the proposed rule addresses impacts to the proposed use of

surface water and groundwater from integrated conveyance systems that are hydraulically connected to the defined waterbodies and the waterbodies themselves. The proposed rule identifies "integrated conveyance systems" as primary canals as well as secondary and tertiary canals that derive water from the defined waterbodies. Because proposed Figure 3-2 is the basis for these defined waterbodies, the confusion noted above leads to more confusion on what waterbodies are included as part of the "integrated conveyance systems". The District's reference to the "Central and Southern Florida Project Canals" provides little assistance because this term is not defined within the proposed rule nor within the larger definition section of the Applicant's Handbook. The County suggests the District provide additional clarity on these terms. Additionally, the County suggests removal of "Acceler8 projects" and including a definition for "State Water Quality Standards" within the final rule as the first term is likely unnecessary and the second is undefined.

- 4. The County requests additional discussion on how the proposed rule may affect the surrounding natural areas. The Technical Document recognizes "[a]pproximately 63% of the watershed is natural area" and at least one County natural area, the Loxahatchee Slough Natural Area, is identified as one of the "eight major natural areas" within the Loxahatchee River watershed. The County would like clarification on how the proposed rule language's expanded restrictions on consumptive uses will impact the surface water, groundwater, and the potential for excess or "available wet season water" within the watershed and specifically the County's natural areas. As stated above, the County, in collaboration with state and local partners, has invested over \$400 million in the acquisition, restoration and management of its natural areas and is concerned that the proposed rule could negatively impact these efforts. This concern is highlighted by the Technical Document's failure to discuss any potential impacts to the Florida Fish and Wildlife Conservation Commission's J.W. Corbett Wildlife Management Area (Corbett WMA) or the County's Hungryland Slough Natural Area. As identified in Figures 5-4 and 5-5 of the Technical Document, LRWRP's modeled Aquifer Storage and Recovery (ASR) wells will create a 1-foot drawdown of groundwater. This drawdown will impact both the Corbett WMA and Hungryland Slough Natural Area, however, there is no discussion or analysis within the Technical Document on this point. The current unknowns created by the proposed rule language could lead to significant ramifications to the County's natural areas. Please provide further discussion on the potential impacts of the proposed ASR wells and confirm the proposed rule language will not adversely affect the hydrology of these natural areas.
- 5. The County hopes to further understand the interplay between the proposed rule language and potential for excess or "available wet season water." The USACE's LRWRP Final Integrated Project Implementation Report and Environmental Impact Statement (PIR/EIS) identifies that water for LRWRP needs to be protected in 5 locations; one of those locations is flows from Indian Trial Improvement District (ITID) to the C-18W Reservoir. The M-0 Canal seems to be identified within proposed Figure 3-2 in the Applicant's Handbook to meet this requirement. Because the proposed rule expands a restricted allocation area, the finalized rule language will apply when evaluating consumptive uses. The County seeks a better understanding on the consequences of the proposed rule, when applied in conjunction with the rest of the Applicant's Handbook Section 3.2.1.E's current criteria. Applicant's Handbook Section

3.2.1.E.5 identifies that an applicant can identify "available wet season water" (i.e. excess water) and obtain allocations for the same under the conditions listed in Section 3.2.1.E.6. The County would like to understand what surface water and groundwater flows are restricted and how these restrictions may marry with the "available wet season water" that could be allocated to future consumptive uses and users. The County is currently evaluating the feasibility of implementing water storage projects to capture and store excess water from this area that is currently discharged in an undesirable manner to the Lake Worth Lagoon Estuary. Such projects may capture flows from the M-0 Canal and other ITID canals. Without additional clarity from the District, the proposed rule could hinder the County's ability to initiate a water storage project within the watershed.

- 6. The County also seeks clarification on the groundwater restrictions within the proposed rule. This is the first time the District is required to protect or restrict groundwater for ASR wells included as part of a CERP project. Recognizing the precedential nature of this rule language, the County has concerns with the proposed rule, as written. The District's reliance on proposed Figure 3-4 within the Applicant's Handbook to define not only the lands for the C-18W Reservoir, but also the associated buffer zone, is vague and confusing. First, the County recommends the District add a definition for the C-18W Reservoir. Additionally, terms and restrictions within proposed Section G of the Applicant's Handbook are inconsistent. For example, the Section G of the Applicant's Handbook discusses an "associated buffer zone", but Figure 3-4 includes a red dashed box labeled as the "Groundwater Protection Area Perimeter." Further, the proposed language in the second paragraph of Section G states "[t]he applicant shall provide reasonable assurance that the requested allocation will not withdraw from the portion of the upper F[loridan] A[quifer] S[ystem] underlying the C-18W Reservoir and associated buffer zone...", however, a later paragraph appears to allow groundwater allocations that "...will not result in 1-foot or more of drawdown..." from the exact same area. Additional definitions should be included and these inconsistencies should be rectified before the rule is finalized.
- 7. The County requests further discussion in the Technical Document regarding the methodologies used to determine the 1-foot drawdown and the groundwater bubble for the ASR wells. The Technical Document simply concludes that a "1-mile buffer from the boundaries of the C-18W Reservoir parcel was determined as the area necessary to protect the project water stored via ASR" and this conclusion seems to be the basis for the proposed rule's new groundwater restrictions. Additional analysis within the Technical Document will be helpful for stakeholders.
- 8. Based on the County's review of the SFWMD documents provided to date, additional time is needed for public comment, stakeholder engagement, and to allow the District to revise the proposed rule language within the rulemaking schedule. The District's public comment period ending February 7, 2022 should be an initial comment period. Additional public comment periods are needed as well as sufficient time for discussion between stakeholders and the District. Additional time will go a long way to address not only the County's current questions and initial concerns but also allow time for improvements to the proposed rule language before it is finalized. In addition, the District should present the proposed rule language to

Ms. Natalie Kraft February 7, 2022 Page 5 of 5

the Loxahatchee River Management Coordinating Council (LRMCC) and solicit its feedback in accordance with the LRMCC's enacting legislation which empowers the LRMCC to "review, make recommendations... and render non-binding advisory opinions to the board [SFWMD] and the department [FDEP]."¹

The County will continue to monitor and actively engage in this rule development process and looks forward to participating in the upcoming Rule Development Workshop #2 scheduled for February 22, 2022.

Sincerely,

Mals

Jeremy McBryan, PE, CFM County Water Resources Manager

Attachments (3)

cc: Lawrence Glenn, South Florida Water Management District
 Sky Notestein, South Florida Water Management District
 Jennifer Brown, South Florida Water Management District
 Simon Sunderland, South Florida Water Management District
 Jay Steinle, South Florida Water Management District
 Patrick Rutter, Assistant County Administrator, Palm Beach County
 Todd Bonlarron, Assistant County Administrator, Palm Beach County
 Deborah Drum, Director, Environmental Resources Management, Palm Beach County
 Michael W. Jones, Chief Assistant County Attorney
 Scott A. Stone, Assistant County Attorney
 Laura S. Olympio, Manson Bolves Donaldson Varn
 Sheryl G. Wood, Manson Bolves Donaldson Varn

¹ See Laws of Florida 83-358 §5(3)(o).

Attachment 1

Applicant's Handbook for Water Use Permit Applications with Detailed Comments from Palm Beach County

replace with "Loxahatchee Slough Natural Area"

add comma and delete the word "and"

1.1 Definitions

Additional definitions can be found in Chapter 373, F.S., and Chapters 40E-3, 40E-8, and 62-40, F.A.C.

add Cypress Creek Natural Area

North Palm Beach County /Loxahatchee River Watershed Waterbodies - as used in

Subsection 3.2.1.E, is defined as the surface and groundwater from the <u>City of West Palm</u> <u>Beach</u> Grassy Waters Preserve, Water Catchment Area, Pal-Mar and J.W. Corbett Wildlife Management Area, Loxahatchee Slough, Loxahatchee River, Riverbend Park, Dupuis Reserve, Jonathan Dickenson State Park, Kitching Creek, Moonshine Creek, Cypress Creek, and Hobe Grove Ditch, <u>Hungryland Slough</u>, Pine Glades, and the C-18W <u>Reservoir</u>, as depicted in Figure 3-2.

> replace with "Hungryland Slough Natural Area"

replace with "Pine Glades Natural Area"

3.2 Source Specific Criteria

3.2.1 Restricted Allocation Areas

Due to concerns regarding water availability, the following geographic areas are restricted with regard to the utilization of specific water supply sources. These areas and sources include the following: Figure 3.1 identifies the area as the North Palm Beach County Service Area. Since the following: Figure 3.1 identifies the area as the North Palm Beach County Service Area.

Wing: Figure 3.1 identifies the area as the North Palm Beach County Service Area. Since Martin County is included, perhaps the "Loxahatchee River Service Area" would be a better term.

E. Lower East Coast Regional Water Availability

In addition to all other applicable consumptive use statutory and rule provisions, the following restrictions shall apply when allocating water by permit for water use withdrawals within the Northern Palm Beach County Service Area and Lower East Coast Service Areas 1, 2 or 3.

Subsection 3.2.1.E is a component of recovery strategies for MFLs for the Everglades and the Northwest Fork of the Loxahatchee River, as set forth in Chapter 40E-8, F.A.C., and assists in implementing the objective of the District to ensure that water necessary for Everglades restoration and restoration of the Loxahatchee River Watershed is not allocated for consumptive use upon permit renewal or modification under this rule.

1. - 2. No Change.

The evaluation of water withdrawn from Waterbodies under this section shall address the impacts of the proposed use on surface water and groundwater from: a) integrated conveyance systems that are hydraulically connected to the subject Waterbodies and are tributary to or receive water from such Waterbodies; and b) the Waterbodies. Integrated conveyance systems that are hydraulically connected to the subject Waterbodies include primary canals used for water supply including, but not limited to, the Central and Southern Florida Project Canals, and secondary and tertiary canals that derive water from primary canals.

3. - 7. No Change.

Where are these defined? (I could not find a definition in the full version of the Handbook.)

Should the title be amended to add the words "and Northern Palm Beach County" (or as amended)?

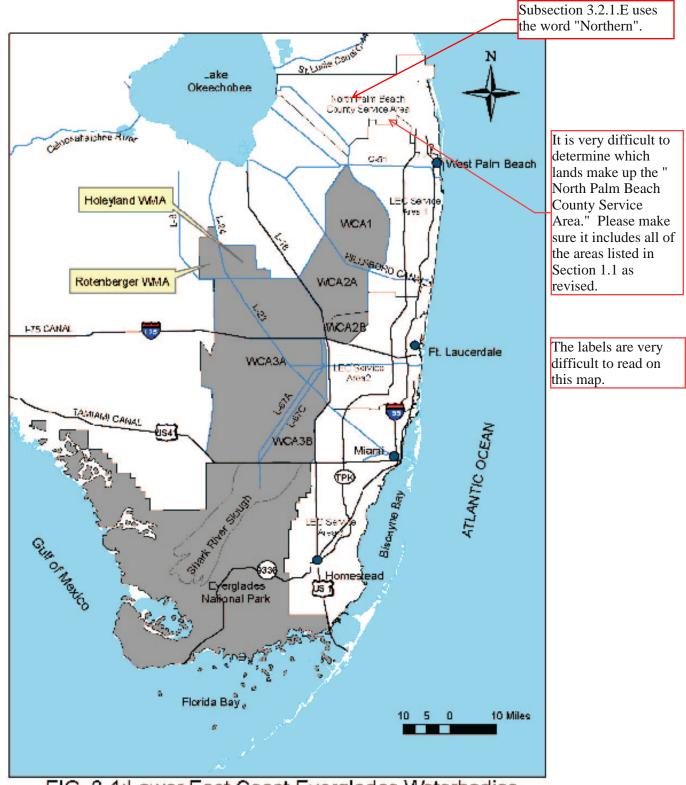
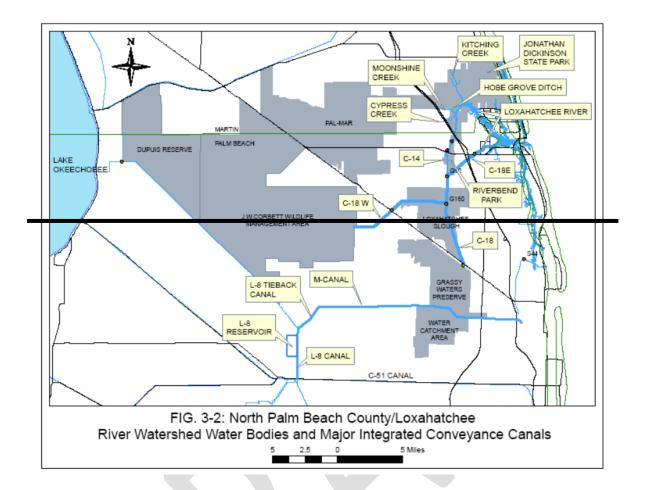


FIG. 3-1:Lower East Coast Everglades Waterbodies and Major Integrated Conveyance Canals



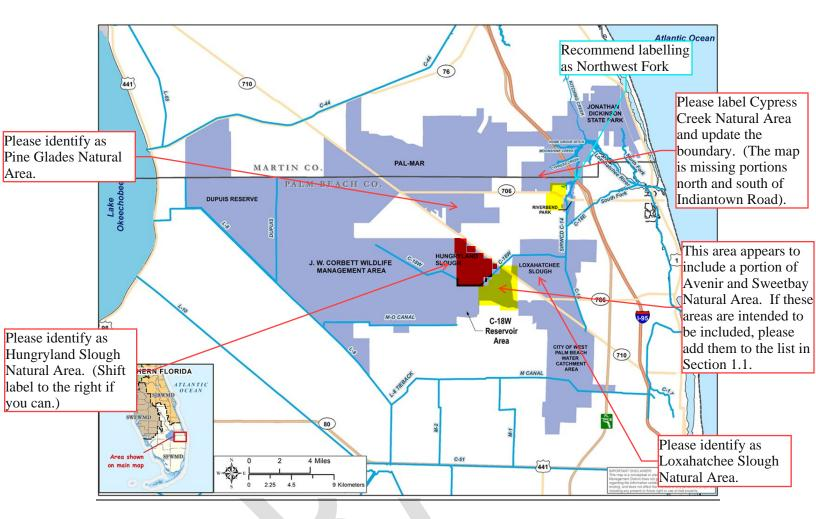


Figure 3-2. North Palm Beach County/Loxahatchee River Watershed Water Bodies and Major Integrated Conveyance Canals.

<u>G.</u> Aquifer Storage and Recovery Systems Utilizing the Upper Floridan Aquifer System

The following restrictions shall apply when allocating groundwater stored in the upper Floridan aquifer system (upper FAS) beneath the C-18W Reservoir, as depicted in Figure 3-4. This subsection assists in implementing the District's objective of ensuring that water necessary for the restoration of the Loxahatchee River Watershed is not allocated to consumptive use upon permit issuance, renewal, or modification under these

criteria. This text says "will not withdraw", however, subsection 2 below allows up to 1 foot of water to be removed from the upper FAS for non-river restoration purposes.

The applicant shall provide reasonable assurance that the requested allocation will not withdraw from the portion of the upper FAS underlying the C-18W Reservoir and associated buffer zone delineated in Figure 3-4. This demonstration is provided when the following criteria, pursuant to the impact evaluation provisions in Subsection 3.1.2, are met:

- 1. <u>The requested allocation will not interfere with the C-18 W Reservoir ASR</u> wells as described in Section 3.7, below; or,
- 2. <u>The requested allocation will not result in 1-foot or more of drawdown to</u> <u>the portion of the upper FAS that underlies the C-18W Reservoir</u> <u>groundwater buffer zone delineated in Figure 3-4.</u>

For existing legal users of the upper FAS as of [rule effective date] whose cone of depression intersects the zone delineated in Figure 3-4, the use may be renewed. However, no additional allocations that increase the withdrawal's impact beyond that of the previously permitted use as of [rule effective date] will be authorized.

recommend that this text be changed to "...allocation, in combination with prior permitted allocations, will not..." I don't see a definition of the C-18W Reservoir in Section 3.7. Please move the label for "Hungryland Slough Natural Area" to this portion of the figure.

This label is in the wrong location. This area is part of the Avenir Development.

APPLICANT'S HANDBOOK FOR WATER USE PERMIT APPLICATIONS

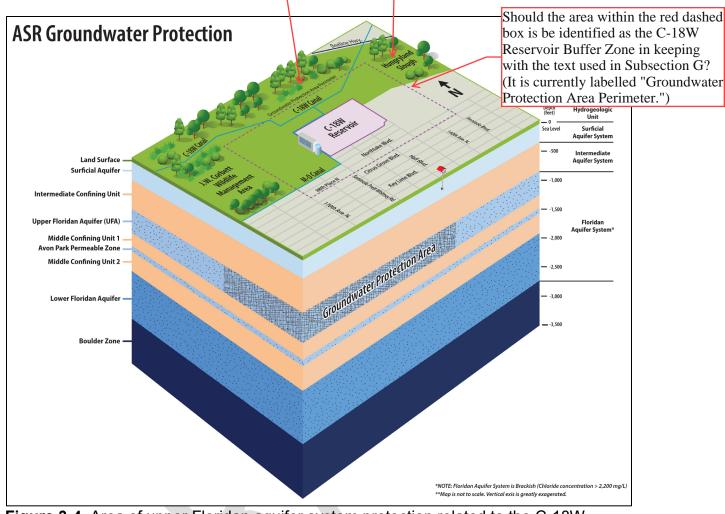


Figure 3-4. Area of upper Floridan aquifer system protection related to the C-18W Reservoir and associated aquifer storage and recovery (ASR) wells.

3.7 Interference with Existing Legal Users

To obtain a water use permit the applicant must provide reasonable assurance that it will not interfere with any existing legal use of water, pursuant to Section 373.223(1)(b), F.S. In general, an applicant must provide reasonable assurances that the proposed withdrawal of water, together with other exempt or permitted <u>uses</u> withdrawals within the cone of influence of the proposed withdrawal, will not result in interference with <u>those</u> existing legal uses.

3.7.2 Definition of Interference with an Existing Legal Use

Interference to an existing legal use is defined as an impact that occurs under hydrologic conditions equal to or less severe than a 1-in-10 year drought event that results in the:

- A. Inability to withdraw water consistent with provisions of the permit or exempt use, such as when remedial structural or operational actions not materially authorized by existing permits must be taken to address the interference;
- B. Change in the quality of water pursuant to primary State Drinking Water Standards to the extent that the water can no longer be used for its authorized purpose, or when such change is imminent; or,
- C. Inability of an existing legal user to meet its permitted demands without exceeding the permitted allocation:-
- D. If the proposed use is an ASR system, the applicant shall identify all existing legal uses within the area of influence and provide reasonable assurance that the operation of the proposed ASR system will not cause interference per the criteria contained in Subsections 3.7 and Subsection 3.10<u>; or,-</u>

is this a reduction by the applicant? the existing legal use? or both? E. If the existing legal use is an ASR system, 1) the transmittance of ASR waters away from the delineated project area by changing or accelerating the flow velocity or flow direction; or 2) a change in the concentration of total dissolved solids recommend "increase" instead of "change"

3.7.3 Mitigation Requirements for Interference with Existing Legal Uses If the applicant cannot provide reasonable assurance that a proposed withdrawal will not interfere with existing legal uses, the applicant must submit a mitigation plan. The mitigation plan shall identify actions necessary to mitigate for interference once the impact has occurred, or is imminent. Such actions must be sufficient to provide water consistent with the authorized use and will require a permit modification if required by Rule 40E-2.331, F.A.C. As necessary to offset the interference, mitigation will include pumpage reduction, replacement of the impacted individual's equipment, relocation of wells, change in withdrawal source, or other means. If the existing legal use is an ASR system, replacement of the impacted user's equipment shall not be included in the mitigation plan.

applicant's withdrawl source?

Once the permit is issued, the permittee shall mitigate interference with existing legal uses that was caused in whole or in part by the permittee's withdrawals, consistent with the approved mitigation plan. The mitigation plan will require a permittee to mitigate

Perhaps change to	
"the applicant's	
mitigation plan".	

relocation of the applicant's wells?

Suggest that you insert the word "applicant's" here.

immediately, or upon the actual occurrence of an interference. The determination of when mitigation is required is based upon the likelihood that the interference is projected to occur.

Attachment 2

Draft Technical Document Supporting Rulemaking to Protect Water Made Available by the Loxahatchee River Watershed Restoration Project with Detailed Comments from Palm Beach County

TECHNICAL DOCUMENT SUPPORTING RULEMAKING TO PROTECT WATER MADE AVAILABLE BY THE LOXAHATCHEE RIVER WATERSHED RESTORATION PROJECT

Draft Report

January 2022



South Florida Water Management District West Palm Beach, FL

5

10 **EXECUTIVE SUMMARY**

11 This technical document supports amending the South Florida Water Management District (SFWMD or

12 District) consumptive use permitting criteria to protect water made available by the Loxahatchee River

13 Watershed Restoration Project (LRWRP), a component of the Comprehensive Everglades Restoration Plan

14 (CERP). CERP is the framework to restore the Greater Everglades ecosystem, and the LRWRP aims to

- 15 improve the quantity, quality, timing, and distribution of water flows to the Northwest Fork of the 16 Loxahatchee River. The LRWRP is also a component of the Northwest Fork of the Loxahatchee River
- 17 minimum flow and minimum water level (MFL) recovery strategy [Subsection 40E-8.421(6), Florida
- 18 Administrative Code].
- 19 The SFWMD will design and construct the LRWRP as the non-federal sponsor of the project. The United

20 States Army Corps of Engineers (USACE) and SFWMD plan to execute a project partnership agreement

by September 2022. Project design is scheduled to begin in 2022, with construction occurring between 2023

- and 2029. The operational testing and monitoring periods are expected to end in 2031.
- 23 The need to protect water for CERP projects arises from the Water Resources Development Act of 2000
- 24 (Public Law 106-541) and Section 373.470(3)(c), Florida Statutes, which require the SFWMD to allocate

25 or reserve the increase in water for the natural system resulting from a CERP project. The SFWMD fulfills

this requirement by adopting water reservations, consumptive use permitting rules, or both.

27 Specific rule development to protect water made available by the LRWRP involves amending the existing

28 Lower East Coast Regional Water Availability restricted allocation area (RAA) criteria to expand the

definition of North Palm Beach County/Loxahatchee River Watershed Waterbodies to include the project

30 components identified in the LRWRP. Including the project components increases the areal extent of the

31 RAA approximately 10%.

The rule development effort will also adopt new rules to protect the groundwater associated with the LRWRP aquifer storage and recovery (ASR) wells. The ASR wells are anticipated to be constructed along

the western perimeter of the C-18W Reservoir. However, the final locations of the ASR wells have vet to

be determined. To account for this contingency, a conservative distance of 1 mile from the perimeter of the

reservoir is proposed to protect the project water stored via ASR wells. Existing legal users of surface water

and groundwater shall be protected so long as such use is not contrary to the public interest.

38 **TABLE OF CONTENTS**

39	1 Int	roduction1
40	1.1	Overview and Purpose
41	1.2	Identification of the Existing Restricted Allocation Area
42	1.3	Northwest Fork of the Loxahatchee River MFL
43	1.4	Comprehensive Everglades Restoration Plan
44	1.5	Loxahatchee River Watershed Restoration Project
45	1.5	1 Project Components and Authorized Plan
46	1.5	2 Benefits of the Loxahatchee River Watershed Restoration Project
47	2 Bas	is for the Restricted Allocation Area Rules13
48	2.1	Definition and Statutory Authority
49	2.1	1 Protecting Water for CERP Projects
50	2.2	Rulemaking Process
51	3 Exi	sting Condition of the Loxahatchee River Watershed17
52	3.1	Description of Watershed17
53	3.1	
54	3.1	.2 Habitats
55	3.1	.3 Fish and Wildlife Resources
56	3.2	Description of Northwest Fork of the Loxahatchee River
57	3.3	Geology and Hydrogeology of Aquifer Systems in the Vicinity of the C-18W Reservoir21
58	3.3	.1 Floridan Aquifer System
59	3.3	
60	3.3	3 Conclusions
61	4 Im	provements to Hydrology, Habitats, and Fish and Wildlife Resources
62	4.1	Hydrology
63	4.2	Habitats27
64	4.3	Fish and Wildlife Resources
65	5 Ide	ntification of Water to be Protected
66	5.1	Surface Water
67	5.2	Groundwater
68	5.2	.1 Surficial Aquifer System
69	5.2	2 Floridan Aquifer System
70	5.3	Effects of the Amended and New Rules on Existing Legal Users
71	5.3	.1 Surface Water Use Permits
72	5.3	.2 Groundwater Use Permits
73	Literatu	re Cited46

74 LIST OF TABLES

75	Table 5-1.	Existing legal users and sources in the vicinity of the Loxahatchee River Watershed	
76		Restoration Project footprint	.39

77 LIST OF FIGURES

78	Figure 1-1.	Current extent of the North Palm Beach County/Loxahatchee River Watershed	
79		Waterbodies and major integrated conveyance canals	2
80	Figure 1-2.	Northwest Fork of the Loxahatchee River MFL area.	
81	Figure 1-3.	Map of the Loxahatchee River Watershed Restoration Project and natural lands	
82	-	included in the project	7
83	Figure 1-4.	Project components and flow-ways of the Authorized Plan for the Loxahatchee	
84	C	River Watershed Restoration Project	8
85	Figure 2-1.	Restricted allocation areas within the South Florida Water Management District	
86	Figure 2-2.	Key steps in the rule development process.	16
87	Figure 3-1.	River mile designations for the Loxahatchee River	21
88	Figure 3-2.	Generalized geologic and hydrogeologic framework of South Florida	
89	Figure 3-3.	The C-18W Reservoir and nearby Floridan aquifer system wells	25
90	Figure 5-1.	The proposed, expanded restricted allocation area boundaries for the North Palm	
91	-	Beach County/Loxahatchee River Watershed Waterbodies under the Lower East	
92		Coast Regional Water Availability rule	30
93	Figure 5-2.	Graphic representation of the hydrogeology beneath the C-18W Reservoir (not to	
94	-	scale)	31
95	Figure 5-3.	Conceptual design of the C-18W Reservoir and aquifer storage and recovery (ASR)	
96	-	wells.	33
97	Figure 5-4.	Estimated lateral extent of a 30,000-acre-foot groundwater bubble (light blue) in the	
98	-	upper Floridan aquifer system beneath the western border of the C-18W Reservoir	
99		parcel where four ASR wells are planned for construction	34
100	Figure 5-5.	The estimated lateral extent of 1-foot drawdown contour lines from simulated	
101	-	withdrawals from the four aquifer storage and recovery (ASR) wells for 90 days	
102		with no recharge	35

103 ACRONYMS, ABBREVIATIONS, AND UNITS OF MEASURE

104	ac-ft	acre-foot
105	APPZ	Avon Park permeable zone
106	ASR	aquifer storage and recovery
107	bls	below land surface
108	C&SF Project	Central and Southern Florida Flood Control Project
109	CERP	Comprehensive Everglades Restoration Plan
110	cfs	cubic feet per second
111	District	South Florida Water Management District
112	F.A.C.	Florida Administrative Code
113	F.S.	Florida Statutes
114	FAS	Floridan aquifer system
115	ft	foot
116	LRWRP	Loxahatchee River Watershed Restoration Project
117	MFL	minimum flow and minimum water level
118	mg/L	milligrams per liter
119	mgd	million gallons per day
120	NGVD29	National Geodetic Vertical Datum of 1929
121	PIR-EIS	Project Implementation Report and Environmental Impact Statement
122	PPA	project partnership agreement
123	RAA	restricted allocation area
124	RM	river mile
125	SAS	surficial aquifer system
126	SFWMD	South Florida Water Management District
127	UFA	Upper Floridan aquifer
128	USACE	United States Army Corps of Engineers
129	WRDA	Water Resources Development Act

INTRODUCTION 1 130

C&SF Project should be defined more robustly.

The South Florida Water Management District (SFWMD or District) is a regional governmental agency 131 132 charged with safeguarding the water resources in 16 counties, from Orlando to the Florida Keys. With a population of approximately 9 million permanent residents, the District covers 17,930 square miles (31%) 133 of the state) and includes vast areas of urban development, agricultural lands, and conservation areas. The 134 135 SFWMD is responsible for protecting water supplies and supporting water quality improvement in close 136 collaboration with the Florida Department of Environmental Protection and the Florida Department of 137 Agriculture and Consumer Services. The SFWMD also operates and maintains the Central and Southern Florida Flood Control Project (C&SF Project) system. One of the world's largest water management 138 systems, the C&SF Project is an extensive network of canals, levees, water storage areas, pump stations, 139 and other water control structures. The highly engineered system was built through one of the most diverse 140 141 ecosystems in the world: the interconnected Greater Everglades ecosystem, which the SFWMD is working 142 to restore and protect (SFWMD 2021a).

Located in Martin and Palm Beach counties, the Loxahatchee River is in the northern part of the Everglades 143 144 ecosystem and flows into the Atlantic Ocean through the Jupiter Inlet. Approximately 7.6 miles of the river's Northwest Fork were designated as Florida's first Wild and Scenic River in 1985. Downstream 145 segments of the Northwest Fork floodplain contain dense red mangrove forest, while the upper segment 146 contains one of the last native cypress river swamps in southeastern Florida. Over the past century, 147 148 downstream floodplain wetlands once dominated by swamp hardwoods and bald cypress have changed to 149 mangrove-dominated swamp. This change in vegetation is believed to have occurred because of saltwater intrusion into freshwater areas of the river, caused primarily by human-induced alteration of the watershed 150 and river. The restoration and protection of the Loxahatchee River and its associated ecosystems have been 151 the focus of several District projects, including the Loxahatchee River Watershed Restoration Project 152 (LRWRP; Section 1.5), which is part of the Comprehensive Everglades Restoration Plan (CERP; 153 154 Section 1.4).

1.1 **Overview and Purpose** 155

This technical document supports amending the existing Lower East Coast Regional Water Availability 156 restricted allocation area (RAA) criteria [Subsection 3.2.1.E of the Applicant's Handbook for Water Use 157 Permit Applications within the South Florida Water Management District (Applicant's Handbook); 158 159 SFWMD 2021b] and adopting new rules to protect groundwater components of the LRWRP. The existing RAA boundaries for the North Palm Beach County/Loxahatchee River Watershed Waterbodies include 160 most, but not all, areas needed to complete the LRWRP. This rulemaking would modify the existing RAA 161 162 boundary to encompass all necessary surface water components identified in the Final Integrated Project Implementation Report and Environmental Impact Statement (PIR-EIS) for the LRWRP [United States 163 Army Corps of Engineers (USACE) 2020]. Additionally, the LRWRP design includes four aquifer storage 164 165 and recovery (ASR) wells associated with the C-18W Reservoir. Therefore, new RAA criteria are being 166 developed to protect upper Floridan aquifer system (FAS) water associated with those ASR wells (Section 1.5.1). This rulemaking effort fulfills the SFWMD's state and federal obligations to protect the 167

water made available by the LRWRP (Section 2.1.1). 168

Please change to "Loxahatchee Slough Natural Area" Should be modified to add Hungryland Slough Natural Area, Pine Glades Natural Area and Cypress Creek Natural Area.

169 1.2 Identification of the Existing Restricted Allocation Area

In 2007, an RAA was established for the North Palm Beach County/Loxahatchee River Watershed 170 171 Waterbodies [part of the Lower East Coast Regional Water Availability criteria, Subsection 3.2.1.E of the Applicant's Handbook (SFWMD 2021b)]. The current RAA includes surface water and groundwater 172 bodies, such as the City of West Palm Beach Water Catchment Area, Pal-Mar property, J.W. Corbett 173 174 Wildlife Management Area, Loxahatchee Slough, Loxahatchee River, Riverbend Park, Dupuis Reserve, 175 Jonathan Dickinson State Park, Kitching Creek, Moonshine Creek, Cypress Creek, and Hobe Grove Ditch (Figure 1-1). The RAA also includes the integrated conveyance systems that are hydraulically connected 176 to and receive water from the waterbodies, such as C&SF Project primary canals and the secondary and 177 tertiary canals that receive water from those primary canals. Net increases in volume or changes in timing 178 179 on a monthly basis of direct surface water and indirect groundwater withdrawals from the RAA are prohibited over that resulting from base condition uses permitted as of April 1, 2006. Allocations over the 180 base condition water use are only allowed through sources detailed in Subsection 3.2.1.E.5 of the 181 Applicant's Handbook (SFWMD 2021b), such as certified project water, implementation of offsets, 182 alternative water supply, terminated or reduced base condition water use that existed as of April 1, 2006, 183 or available wet season water. The RAA is part of the MFL recovery strategy for the Northwest Fork of the 184

Chapter 1: Introduction

185 Loxahatchee River.

186

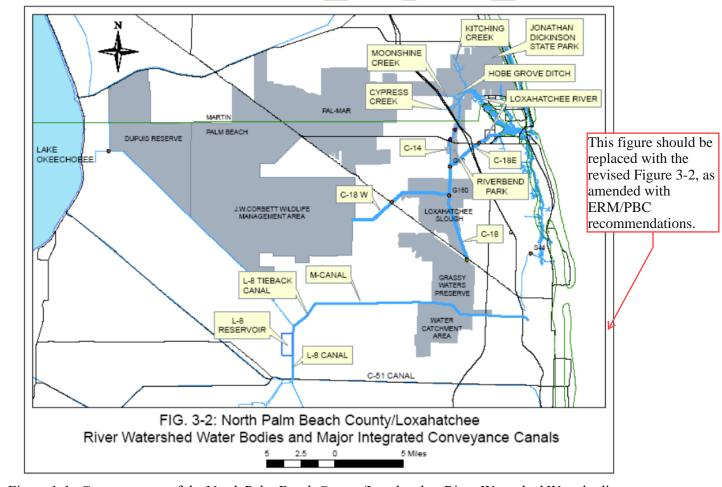


Figure 1-1. Current extent of the North Palm Beach County/Loxahatchee River Watershed Waterbodies
 and major integrated conveyance canals (From: SFWMD 2021b).

189 **1.3 Northwest Fork of the Loxahatchee River MFL**

MFL criteria are flows or levels at which water resources, or the ecology of the area, would experience significant harm from further withdrawals. Significant harm is defined in Subsection 40E-8.021(31), F.A.C., as the temporary loss of water resource functions, which results from a change in surface water or groundwater hydrology, that takes more than 2 years to recover, but is considered less severe than serious harm. As of 2021, the SFWMD has adopted nine MFLs. Additional information about MFLs can be found in the *Support Document for the 2021-2024 Water Supply Plan Updates* (SFWMD 2021c) and at www.sfwmd.gov/mfls.

- The Northwest Fork of the Loxahatchee River was designated as a Wild and Scenic River in 1985. An MFL was adopted for the Northwest Fork of the Loxahatchee River in 2003 to protect the remaining floodplain swamp community and downstream estuarine resources against significant harm [Subsection 40E-8.221(4), F.A.C.]. An MFL exceedance occurs when 1) flows at Lainhart Dam decline below 35 cubic feet per second (cfs) for more than 20 consecutive days; or 2) salinity, expressed as 20-day rolling average, is greater than 2 at river mile 9.2 (**Figure 1-2**). An MFL violation occurs when an exceedance occurs more than once in a
- 203 6-year period.

Pursuant to Section 373.0421, F.S., recovery strategies [Subsection 40E-8.021(25), F.A.C.] must be
 adopted for waterbodies where MFLs currently are violated. The goal of a recovery strategy is to achieve

the established MFL as soon as practicable. The Northwest Fork of the Loxahatchee River was not meeting

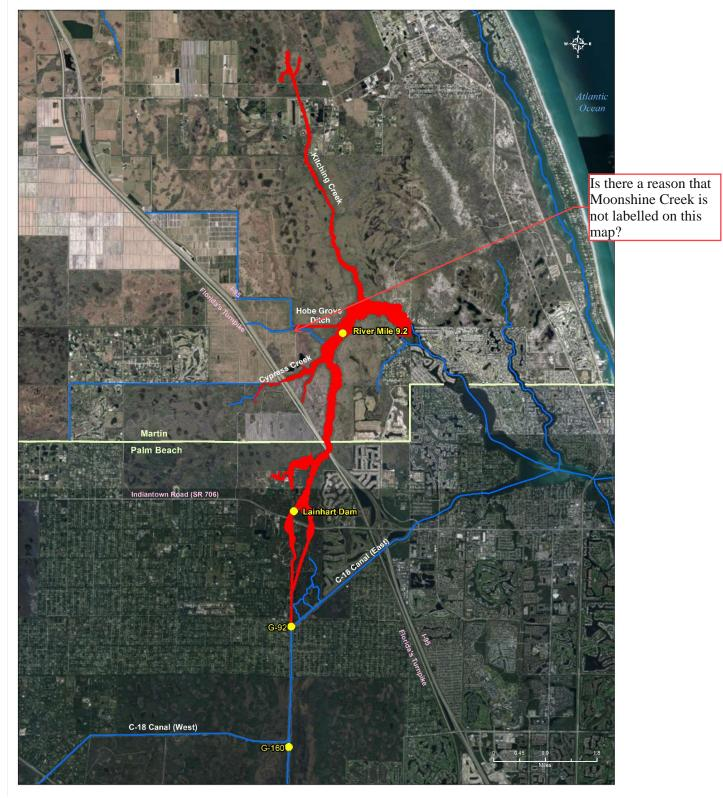
the MFL criteria at the time of adoption. Therefore, an MFL recovery strategy [Subsection 40E-8.421(6),
 F.A.C., and Appendix C of the 2018 Lower East Coast Water Supply Plan Update (SFWMD 2018)] was

F.A.C., and Appendix C of the 2018 Lower East Coast Water Supply Plan Update (SFWMD 2018)] was
 adopted simultaneously with the MFL adoption. As stated earlier, the RAA for the Lower East Coast

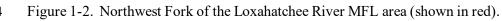
Everglades Waterbodies and North Palm Beach County/Loxahatchee River Watershed Waterbodies is part

of the MFL recovery strategy. The MFL criteria are anticipated to be met when the recovery strategy

212 projects are completed and fully operational.







add "local"?

Comprehensive Everglades Restoration Plan 1.4 215

CERP is one of the largest environmental restoration programs undertaken that builds upon and 216 217 complements other state and federal initiatives to revitalize South Florida's ecosystem. The plan, submitted to Congress in 1999, comprises a series of projects designed to address four major characteristics of water 218 219 flow: quantity, quality, timing, and distribution. Further information about CERP can be found at 220 https://www.evergladesrestoration.gov.

221 Upon congressional authorization in 2000, the Federal Government and the State of Florida entered into a 222 50/50 partnership to restore, protect, and preserve water resources in central and southern Florida, including the Everglades. The USACE is the lead federal agency, and the SFWMD is the non-federal sponsor. A 223 224 status summary of CERP is provided by the secretaries of the Army and the Interior in the jointly submitted 225 Five - Year Report to Congress per the Water Resources Development Act (WRDA) of 2000, Section 601(l), and as required by the Programmatic Regulations for the Comprehensive Everglades Restoration Plan 226

227 [33 C.F.R. § 385.40(d)(1)] (USACE and United States Department of the Interior 2020).

Legal protection of water for the natural system provided by CERP projects is required for the SFWMD 228

229 and USACE to execute project partnership agreements (PPAs). The SFWMD protects water through the

230 adoption of water reservations, consumptive use permitting criteria, or a combination of the two. The SFWMD's water reservation rules are found in Chapter 40E-10, F.A.C. Chapter 40E-2, F.A.C., contains 231

the SFWMD's consumptive use permitting rules, including 1) regulatory components of an adopted MFL 232

prevention or recovery strategy, 2) implementation criteria for water reservations, and 3) RAA criteria. 233

Loxahatchee River Watershed Restoration Project 1.5 234

One of 68 CERP projects and the focus of this document, the LRWRP aims to improve the quantity, quality, 235 timing, and distribution of water flows to the Northwest Fork of the Loxahatchee River and restore 236 hydrologic conditions and connectivity of wetlands and watersheds that form the historical headwaters of 237 238 the river (USACE 2020). Project planning was completed with the signing of the Chief's Report in April 2020, which included the PIR-EIS completed in January 2020 (USACE 2020). The LRWRP was 239 240 authorized by Congress in WRDA 2020. The PIR-EIS identified the authorized plan for meeting the objectives to capture, store, and treat surface water currently lost to tide and use that water to increase flows 241 to the Northwest Fork of the Loxahatchee River to meet restoration goals of the river and the natural 242 243 communities within the watershed. The LRWRP will achieve the intended hydrologic and ecologic restoration goals without impacting existing legal water users or reducing the level of service for flood 244 245 protection. This fulfills WRDA 2000 and Section 373.470, F.S., Savings Clause requirements (further PPA = Project

246 discussed in Section 5.3.1).

Partnership Agreement

The SFWMD is the lead agency responsible for the design and construction of the LRWRP. A PPA between 247 the USACE and SFWMD is planned for execution by September 2022. Completion of the rule development 248 249 process to protect water generated by the LRWRP is a condition precedent to executing the PPA. The 2021 250 CERP Integrated Delivery Schedule (USACE 2021) contains the implementation schedule for the project. Project design is scheduled to begin in 2022, with construction occurring between 2023 to 2029. The 251 252 operational testing and monitoring periods are expected to end in 2031. Most of the real estate acquisition 253 for the project is complete; however, some acquisition of land, canals, and easements in the northern portion 254 of the project area remains.

Loxahatchee Slough Natural Area, Pine Glades Natural Area, Hungryland Slough Natural Area, Cypress Creek Natural Area and Riverbend Park

255 1.5.1 Project Components and Authorized Plan

The project area encompasses approximately 481,920 acres of central and northern Palm Beach County and southern Martin County, including Jonathan Dickinson State Park, Dupuis Wildlife and Environmental Management Areas, J.W. Corbett Wildlife Management Area, the City of West Palm Beach Water Catchment Area, and Loxahatchee Slough (Figure 1-3). The LRWRP project area is bound on the north by the C-44 Canal, on the south by the C-51 Canal, on the west by the L-8 Canal and Lake Okeechobee, and on the east by the Loxahatchee River Estuary and Lake Worth Lagoon. All of the Loxahatchee River watershed and limited portions of the St. Lucie River watershed are included in the project area.

- Multiple restoration plan alternatives were modeled during the plan formulation and evaluation process as described in the PIR-EIS (USACE 2020). Each alternative plan was evaluated according to the USACE's four "Principles and Guidelines" criteria: completeness, acceptability, efficiency, and effectiveness. Project benefits and planning level costs were calculated for each alternative plan, and analyses were completed to identify the alternative plans that maximized environmental benefits compared to costs. The evaluation and comparison of alternative plans lad to the gelaction of Alternative 5B, the Authorized Plan, for the LBW/PR
- comparison of alternative plans led to the selection of Alternative 5R, the Authorized Plan, for the LRWRP.
- 269 The project components of the Authorized Plan are grouped into three flow-ways based on geographic area

270 (Figure 1-4). Structural components of the Authorized Plan include a 9,500-acre-foot (ac-ft) reservoir, four

ASR wells, a flow-through marsh, and new pump stations, canals, culverts, weirs, and ditch plugs.

272 Structural components, along with other management measures and water control modifications, will

increase volume and improve timing of water deliveries to the Northwest Fork of the Loxahatchee River

- while restoring hydrology and ecological connectivity in the surrounding natural areas and over-drained
- wetlands within the watershed. The Authorized Plan will achieve 91% of the dry season target restoration
 flows and 98% of the wet season restoration target flows to the Northwest Fork as measured at Lainhart
- Dam (USACE 2020). In addition, the Authorized Plan will restore a total of approximately 27,000 acres of

278 disturbed wetlands (Section 1.5.2).

Chapter 1: Introduction

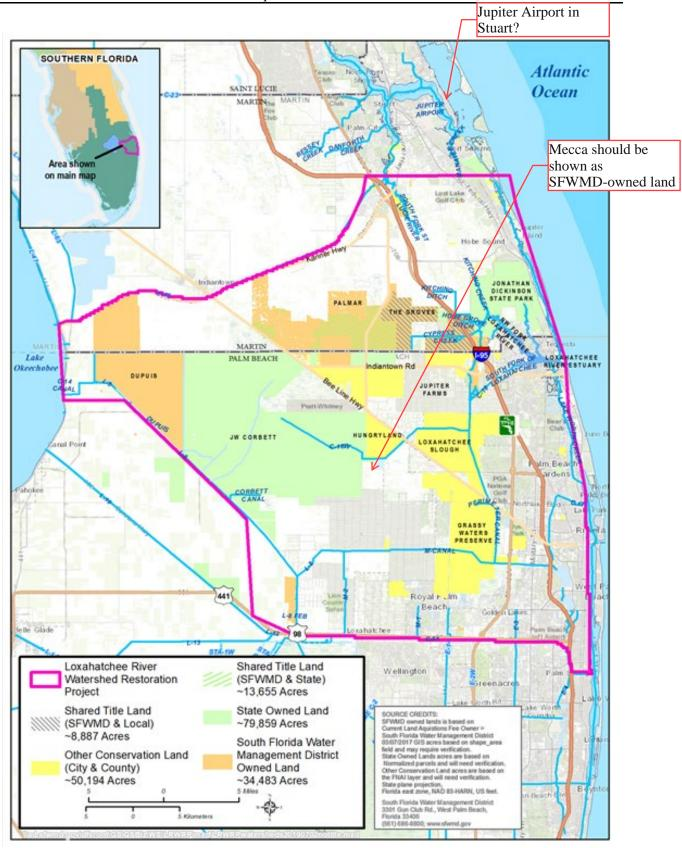


Figure 1-3. Map of the Loxahatchee River Watershed Restoration Project and natural lands included in
 the project (From: USACE 2020).

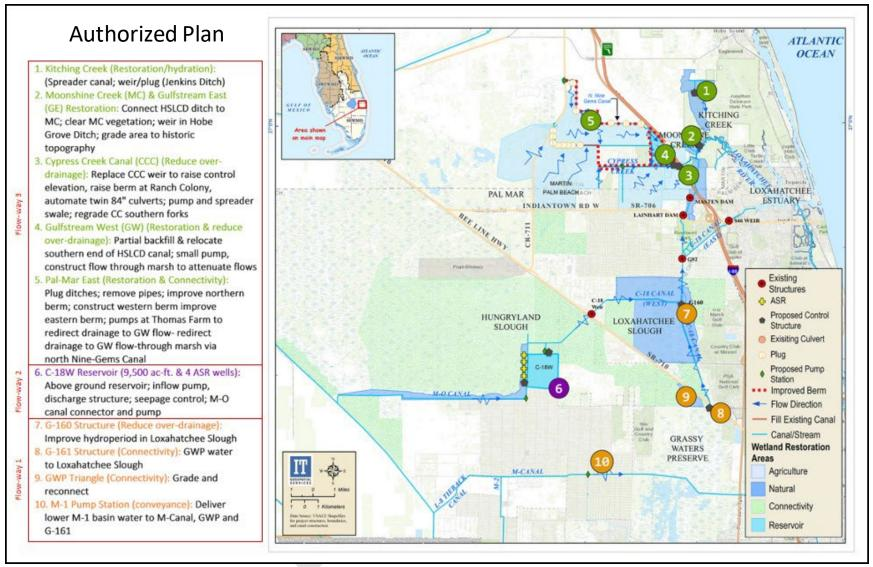


Figure 1-4. Project components and flow-ways of the Authorized Plan for the Loxahatchee River Watershed Restoration Project (From: USACE 2020).

excess water from ITID will go to benefit Grassy Waters. How will this water be protected from use for City's drinking water supply?

285 Surface Water Components (Flow-ways 1, 2, and 3)

Flow-way 1 is in the southernmost portion of the LRWRP (Figure 1-4). Surface water from upstream basins
within flow-way 1 will be routed toward the Northwest Fork via three primary canal conveyances:
M-1 Canal, M-Canal, and C-18 Canal. The following provides an overview of the surface water
components for flow-way 1, which are described in further detail in the PIR-EIS (USACE 2020).

- M-1 Pump Station: A new pump station (S-100) will be constructed along the M-1 Canal to deliver up to 75 cfs of water to the M-Canal when specific dry and wet season canal stages permit. Excess water deliveries from the Indian Trail Improvement District Lower M-1 Basin will supplement the City of West Palm Beach Water Catchment Area before the water is ultimately conveyed north to the Northwest Fork.
- G-161 Structure: The G-161 structure was constructed in 2007 concurrent with the LRWRP planning process to provide early and essential benefits to the Northwest Fork and its historical headwaters. Benefits include increased base flows to the river as well as hydrologic connectivity and improved hydroperiods for the City of West Palm Beach Water Catchment Area and Loxahatchee Slough. G-161 is the primary structure through which water flows from the City of West Palm Beach Water Catchment Area and Loxahatchee Slough. G-161 is the primary structure through which water flows from the City of 60-inch culverts, with a total length of 240 feet (ft), and can discharge up to 150 cfs.
 - **Grassy Waters Preserve (GWP) Triangle:** Although no structural surface water components are planned for the GWP Triangle, hydrologic restoration will be achieved through earthwork and construction of a shallow swale designed to improve hydrologic conditions within the property. Water discharged from the G-161 structure will be distributed across the shallow swale to promote hydrologic connectivity between the eastern and western portions of the property and to improve the hydroperiod of the area. Surface water will flow from the GWP Triangle to the C-18 Canal, then north toward the Northwest Fork through an existing culvert that passes under Beeline Highway.
- G-160 Structure: The G-160 structure, completed in 2004, provides the dual purpose of flood control and environmental restoration. Like the G-161 structure, G-160 was constructed concurrent with the LRWRP planning process to achieve early benefits to the Northwest Fork and its historical headwaters. Benefits include enhanced delivery of restoration flows to the river while maintaining specific water levels for the Loxahatchee Slough. The G-160 structure is a reinforced concrete spillway with two vertical lift gates; each spillway bay is 25 ft in length. The structure can discharge up to 2,000 cfs to maintain flood control capability.

Flow-way 2 is in the western and central portion of the LRWRP (Figure 1-4). The M-O and C-18W canals are the two primary canal conveyances for flow-way 2. The main surface water component for flow-way 2 is the C-18W Reservoir, which is designed to capture, store, and release water to improve seasonal timing of water deliveries to the river. The following is an overview of the C-18W Reservoir and some of its supporting infrastructure; further details about flow-way 2 surface water components can be found in the PIR-EIS (USACE 2020).

C-18W Reservoir: The C-18W Reservoir will be built on the former Mecca citrus grove property, covering approximately 1,600 acres (including the perimeter embankment) and storing 9,500 ac-ft of water. The reservoir embankment will be 20 ft high with a normal pool design depth of 7.5 ft.
 The reservoir will receive excess surface water from the adjacent C-18W Canal, J.W. Corbett Wildlife Management Area, and the upper Indian Trail Improvement District basin. A 150-cfs intake pump will deliver water from the C-18W Canal to the northern portion of the reservoir, while three 72-inch gated culverts and three 78-inch culverts will deliver water from the J.W. Corbett

Please clarify that water drawn from the C-18W Canal and J.W. Corbett WMA shall not adversely impact the hydrology of wetlands within Hungryland Slough Natural Area, J. W. Corbett WMA or Sweetbay Natural Area.

3UZ

303

304

305

306

307

Wildlife Management Area and the new M-O connector canal (C-101W), respectively, to the western portion of the reservoir. The reservoir will be surrounded by a seepage canal and managed by a seepage control system. The new 3,500-ft long M-O connector canal (C-101W) will be constructed to convey water north from the eastern end of the existing M-O Canal toward the west side of the reservoir. A new 175-cfs pump station (S-109) will be constructed at the intersection of the M-O Canal and new M-O connector canal to pump surface water north.

Flow-way 3 is in the northern portion of the LRWRP (Figure 1-4), crossing the Palm Beach-Martin county
boundary. Flow-way 3 includes the Northwest Fork and its historical tributaries (Kitching Creek,
Moonshine Creek, and Cypress Creek). Primary conveyance canals in flow-way 3 include Jenkins Ditch,
Hobe Grove Ditch, Cypress Creek Canal/Ranch Colony Canal, C-18 Canal, Nine Gems canals, and various
canals within the Hobe St. Lucie Conservatory District and South Indian River Water Control District
service areas. The following is an overview of the surface water components for flow-way 3, which are
described in further detail in the PIR-EIS (USACE 2020).

- 343 Pal-Mar East (Nine Gems): Interior drainage canals will be filled, and small drainage pipes and culverts will be removed to reduce drainage and restore hydrology to the property. Berm 344 345 improvements (L-111) along the northern and eastern portion of the property will be required to retain onsite surface water. Additional discharge capacity for the property will be provided by three 346 347 water control structures (S-114A, B, and C) discharging into a canal that runs along the southern 348 property boundary, which ultimately discharges to the Cypress Creek Canal. An existing canal in the western and southwestern portion of Pal-Mar East will be plugged or backfilled to improve 349 350 hydrologic connectivity between the Nine Gems and Culpepper tracts. This canal currently provides drainage to a farm west of the property and Seminole Pratt Whitney Road. This canal is 351 proposed to be taken out of service and its water rerouted to an existing canal that runs along the 352 353 northern boundary of Pal-Mar East. A new pump station, likely to be located on the farm property, 354 and a new culvert installed under Seminole Pratt Whitney Road will be required to reroute surface water to the canal bordering the northern boundary of Pal-Mar East. 355
- 356 Cypress Creek Canal/Ranch Colony Canal: Three existing water control structures (S-115A, B, and C) will be modified with telemetry controls to improve hydrologic conditions within the 357 Culpepper tract of Pal-Mar East while reducing discharges into the Cypress Creek Canal. Berm 358 improvements along the eastern boundary of the Culpepper tract and the Cypress Creek Canal will 359 improve water flow and provide flood protection to adjacent residential developments. At the east 360 end of the Cypress Creek Canal, a new water control structure (S-112) will be constructed to reduce 361 362 over-drainage and improve water level management in the Cypress Creek Canal during the wet and dry seasons. The structure will be a telemetry-operated concrete spillway with two 16-ft wide bays. 363 364 Perpendicular to the Cypress Creek Canal, a new 20-cfs pump station and spreader swale will be constructed parallel to Mack Dairy Road. The Mack Dairy spreader swale will extend roughly 365 4,900 ft south of the Cypress Creek Canal to improve sheetflow across the Cypress Creek Natural 366 367 Area and restore historical flows to the Northwest Fork. The eastern forks of the historical Cypress 368 Creek will be regraded to reduce flow velocities entering the river and restore/promote the growth 369 of native vegetation.
- Gulfstream West: A shallow flow-through marsh will be constructed on the Gulfstream West 370 property to restore wetlands, reduce over-drainage, and attenuate water flow. Existing drainage 371 372 ditches within the property will be removed, and the site will be regraded with a slight southerly gradient to promote sheetflow across the constructed marsh. Water from the Hobe St. Lucie 373 Conservatory District, Pal-Mar East, and the farm west of Pal-Mar East will be pumped into the 374 375 northern end of the flow-through marsh via a new 150-cfs pump station (S-110). Water will be routed through the marsh by a series of collection ditches and spreader berms. A perimeter levee 376 (L-111) will be constructed to contain surface water, which will be controlled at an average depth 377

378of 3 ft. The discharge structure (S-111S) will consist of a notched weir with variable rates of flow379depending on marsh depth. Discharges from the flow-through marsh will be downstream of the380new Cypress Creek Canal structure (S-112).

381 Moonshine Creek and Gulfstream East: Restoration of the Gulfstream East property involves earthwork to regrade the property to historical topography and backfill existing drainage ditches. 382 This project component also includes Moonshine Creek and Hobe Grove Ditch restoration efforts, 383 384 which involve creating a hydrologic connection between the two features by clearing and removing heavy vegetation and sedimentation. A new weir (S-117) will be constructed at the eastern end of 385 Hobe Grove Ditch to increase surface water and groundwater levels within the ditch. Increased 386 387 water elevations will promote additional flow to Moonshine Creek, which is a historical tributary to the Loxahatchee River. 388

Kitching Creek: Kitching Creek restoration will occur within Jonathan Dickinson State Park. A new east-west spreader swale (C-116) will be constructed perpendicular to an interior ditch (Jenkins Ditch) located near the upstream portion of Kitching Creek. The spreader swale will redistribute water to the upstream portions of Kitching Creek. To facilitate dispersion across the spreader swale, a new gated culvert will be constructed in Jenkins Ditch upstream of Kitching Creek.

394 Aquifer Storage and Recovery Component

Four clustered ASR wells are planned to work in conjunction with the C-18W Reservoir to provide 395 396 additional water storage capacity and operational flexibility to the reservoir system. The ASR wells will be installed in the upper FAS and are anticipated to be capable of pumping 5 million gallons per day (mgd) 397 for surface water storage and recovery (USACE 2020). The ASR wells will provide the C-18W Reservoir 398 399 with additional water for deliveries to the Northwest Fork (via the C-18W Canal) to meet downstream restoration flows. Benefit calculations assumed 70% of the stored water in the ASR wells could be 400 recovered (USACE 2020). The four ASR wells, and the associated water treatment facility, will be located 401 402 along the western perimeter of the reservoir adjacent to Seminole Pratt Whitney Road and the J.W. Corbett Wildlife Management Area. This location will provide partial institutional control of the ASR groundwater 403 "bubble" (i.e., water stored) due to its close proximity to public lands and a very low likelihood that any 404 new or additional ASR wells would be installed by public water supply utilities or municipalities near this 405

406 location in the future. Could the drawdown of the FAS adversely affect the hydrology of J. W. Corbett and/or
 407 1.5.2 Benefits of th conservation areas based on information presented during the 1/25/22 rule making workshop?

The LRWRP will provide direct hydrologic and ecologic benefits to the Northwest Fork of the Loxahatchee River. The project will achieve 91% of the dry season target restoration flows and 98% of the wet season target restoration flows, as measured at Lainhart Dam (USACE 2020). Restoration of seasonal flows will improve salinity levels in the river and conserve freshwater habitat. Restored flows will help maintain the

412 last remaining riverine cypress habitat in southeastern Florida, riverine tapegrass habitat, oligohaline

salinity zones that support juvenile sportfish, mesohaline salinity zones that support oysters, and specific

414 riverine and estuarine conditions that support threatened Florida manatee and federally managed fish
 415 species (USACE 2020).
 Please add "Natural Article"

Please add "Natural Area" to both of these.

- The LRWRP will restore approximately 27,000 acres of disturbed wetlands: 17,000 acres of former wetlands that were improved for agriculture and 10,000 acres of existing disturbed wetlands in the
- 418 J.W. Corbett Wildlife Management Area, Loxahatchee Slough, Hungryland Slough, Pal-Mar natural area
- 419 complex, Cypress Creek Natural Area, City of West Palm Beach Water Catchment Area, and Jonathan
- 420 Dickinson State Park (USACE 2020). These 27,000 acres of restored wetlands will connect to 51,000 acres
- 421 of other wetland communities for a total of 78,000 acres of connected habitat (USACE 2020). Wetland 422 restoration efforts will contribute to the recovery of threatened and endangered animal species, such as the

	Please add Pine
11	Glades Natural Area to the list.

Everglade

423 √snail kite and wood stork. The project will also improve native habitat for recreational species, such as
424 white-tailed deer and ducks.

The LRWRP will provide recreational and economic opportunities to the local area, such as hunting, boating, fishing, and tourism. Construction of recreational facilities are included in the Authorized Plan, which will improve public access and connectivity to natural areas and regional trail systems, such as the Ocean to Lake Trail. Public use facilities will be constructed at Moonshine Creek, the Cypress Creek Natural Area, and the C-18W Reservoir. These facilities will include parking areas, boat/kayak launches, trailheads, bridges, a fishing platform, and dry vault toilets.

- 431 Implementation of the LRWRP will boost numerous ecosystem services throughout the Loxahatchee River 432 watershed and downstream Loxahatchee River Estuary. Ecosystem services can be defined as the benefits human beings receive from resources and processes supplied by ecosystems (Murray et al. 2013). Some 433 ecosystem services are material (e.g., food, timber, water), while others are derived from ecological 434 processes (e.g., carbon sequestration). The LRWRP will benefit ecosystem services through ecological 435 restoration efforts. The ecosystem services that are expected to improve as a result of the project include 436 437 wildlife-associated activities in the form of wildlife photography, nature tours, and environmental 438 education, which can facilitate mental health and wellbeing; ecological connectivity of landscapes; 439 biodiversity and species composition; commercial and recreational fishing; outdoor recreational opportunities such as biking, hiking, and kayaking; water quality nutrient and sedimentation assimilation; 440
- and atmospheric carbon sequestration (USACE 2020).

442 The LRWRP will provide the aforementioned benefits to the watershed while meeting the requirements of

- the WRDA 2000 Savings Clause by maintaining current levels of service for flood protection and water
- supply to existing legal users within the project area.

445 2 BASIS FOR THE RESTRICTED ALLOCATION AREA RULES

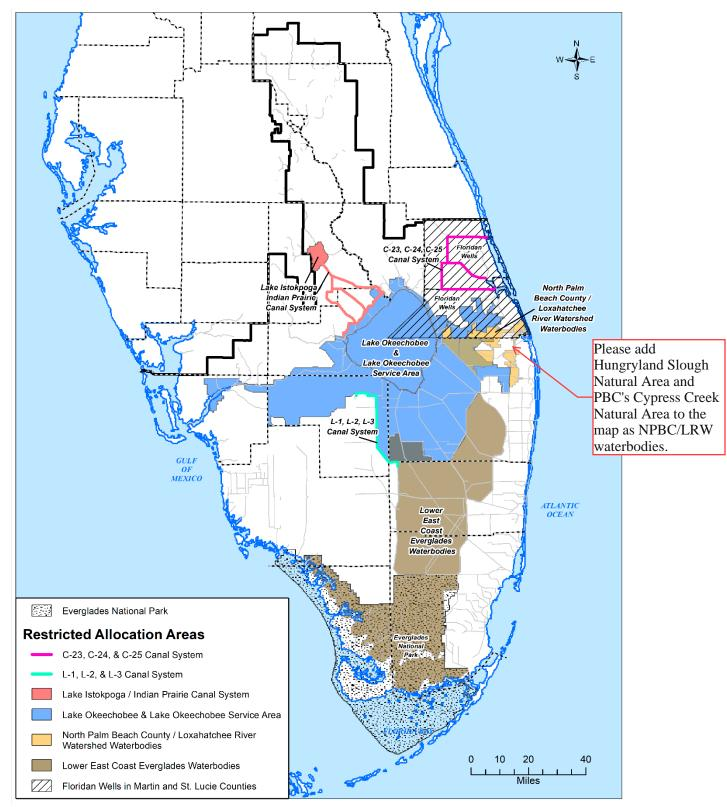
2.1 Definition and Statutory Authority

447 Section 373.044, F.S., authorizes the governing board of a water management district to adopt rules to 448 implement the various provisions of Chapter 373, F.S. Section 373.216, F.S., requires the water 449 management districts to implement a consumptive use permitting program. The consumptive use permitting 450 program is designed to protect water resources of the area from harm. *See* § 373.219(1), F.S. The District's 451 consumptive use permitting rules include RAAs designed to address a specific water resource concern and 452 protect the water resource from harm.

RAAs are defined geographic areas where use of specific water supply sources (e.g., lakes, rivers, wetlands, 453 canals, aquifers) is restricted due to concerns regarding water availability or other water resource concerns. 454 455 RAAs are adopted for a variety of reasons, including 1) where there is insufficient water to meet the projected needs of a region, 2) to protect water for natural systems and future restoration projects 456 (e.g., CERP), or 3) as part of MFL recovery or prevention strategies. RAAs are listed in Section 3.2.1 of 457 458 the Applicant's Handbook (SFWMD 2021b), which is incorporated by reference in Rule 40E-2.091, F.A.C. Requests for water allocations in these regions must comply with the region-specific criteria in addition to 459 all other applicable criteria listed in the Applicant's Handbook. 460

As of 2021, six RAAs have been adopted for the following geographic areas within the District (Figure 2-1):

C-23, C-24, and C-25 Canal System 463 • Floridan Aquifer Wells in Martin and St. Lucie Counties 464 • L-1, L-2, and L-3 Canal System 465 • Lake Istokpoga/Indian Prairie Canal System 466 • 467 Lake Okeechobee Service Area Lower East Coast Everglades Waterbodies and Northern Palm Beach County/Loxahatchee 468 River Watershed Waterbodies 469



470 471

Figure 2-1. Restricted allocation areas within the South Florida Water Management District.

472 2.1.1 Protecting Water for CERP Projects

473 WRDA 2000 and Section 373.470(3)(c), F.S., require the SFWMD to allocate or reserve water for the natural system resulting from a CERP project before executing a cost-share agreement with the USACE to 474 construct the project. The SFWMD fulfills this requirement by adopting water reservations, consumptive 475 476 use permitting rules, or both. The USACE has previously verified that these mechanisms meet the federal requirements for several CERP projects. Together, these measures protect water resources across 477 substantial portions of the District. Any water made available by a CERP project beyond that needed for 478 479 the natural system may be certified by the District's Governing Board as available to be allocated for consumptive uses to meet the CERP goal of water made available for other water-related uses. 480

481 **2.2 Rulemaking Process**

General rulemaking requirements and procedures are described in Chapter 120, F.S., consistent with state
law and SFWMD policy. The general rulemaking process includes many steps (Figure 2-2). On
December 9, 2021, the District's Governing Board authorized publication of a Notice of Rule Development
for Rulemaking to Protect Water Made Available by the Loxahatchee River Watershed Restoration Project.
The Notice of Rule Development was published in the Florida Administrative Register on December 21,
2021. Building on the analyses conducted for the PIR-EIS, this technical document and the proposed rules
and revisions to applicable sections of the Applicant's Handbook (SFWMD 2021b) were drafted.

and revisions to applicable sections of the Applicant s franciscok (SF whild 20210) were drafted.

489 Two rule development workshops will be held on January 25 and February 22, 2022, to gain public input

on the rulemaking. The SFWMD encourages stakeholder review and comment on the draft rules. Public
 comments, questions, and SFWMD responses given during and after the workshops will be provided as

491 comments, questions, and 51 with responses given during and arter the workshops will be provided as 492 appendices to the final technical document. Once the public comment has been appropriately considered

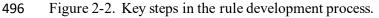
and incorporated, District staff will seek authorization to publish a Notice of Proposed Rule from the

494 District's Governing Board.

Key Steps in the Rule Development Process



495



497 3 EXISTING CONDITION OF THE LOXAHATCHEE RIVER 498 WATERSHED

3.1 Description of Watershed

500 **3.1.1 Hydrology**

501 The Loxahatchee River watershed historically spanned more than 216 square miles and primarily comprised pine flatwoods interspersed with cypress sloughs, hardwood swamps, marshes, and wet prairies (USACE 502 2020). The three forks of the Loxahatchee River—Northwest, North, and Southwest—discharge into the 503 504 Loxahatchee River Estuary where freshwater from the river meets saltwater flowing in from the Atlantic Ocean through the Jupiter Inlet. The Loxahatchee River Estuary's central embayment is located at the 505 506 confluence of the river's three forks. There are eight major subwatersheds within the Loxahatchee River watershed: Kitching Creek basin, Grove basin, Pal-Mar basin, Jupiter Farms basin, Historic Cypress Creek 507 basin, Loxahatchee Estuary, C-18/Corbett basin, and L-8 basin (USACE 2020). 508

Loxahatchee Slough? please add The Hungryland and Loxahatchee sloughs are located upstream and provide significant freshwater input to '...Hungryland the Loxahatchee River, including the Northwest Fork. The C&SF Project, authorized by Congress in 1948 Slough, and...' primarily for flood control, altered the hydrology of the Loxahatchee Slough and River by redirecting freshwater that naturally flowed out of the Northwest Fork to the Southwest Fork and then out to tide 512 513 (McVoy et al. 2011). The primary canal conveyances constructed as part of the C&SF Project include the 514 L-8 Canal, the east and west legs of the C-18 Canal, and the C-51 Canal, all of which impacted the hydrology of the watershed to varying degrees. Dry season flows to the Northwest Fork were limited by 515 516 altered drainage patterns and lowered groundwater levels due to the construction of canals, levees, and supporting water control infrastructure. Other types of development activities that followed the 517 C&SF Project, such as road construction and urbanization, further limited dry season flows to the Northwest 518 519 Fork. The permanent opening and management of the Jupiter Inlet post 1947 allowed more saltwater entry 520 to the Loxahatchee River estuary. The original C&SF Project resulted in changes to the watershed hydrology as the landscape was fragmented while the Loxahatchee River estuary has also experienced more 521 Atlantic Ocean connectivity through Jupiter Inlet management. 522

523 Land development over the last century has altered the natural hydrology of the watershed, resulting in community-wide changes to aquatic vegetation (freshwater and estuarine), including productivity and 524 function. Collectively, the hydrologic changes have promoted the upstream movement of saltwater. As a 525 result, cypress and other freshwater vegetation intolerant of elevated salinity conditions have been replaced 526 by mangroves and other estuarine plant communities. If freshwater dry season flows are not increased to 527 improve riverine system resilience, the salinity cline will continue to extend farther upriver than under 528 529 historical conditions, thereby converting more freshwater habitat to estuarine habitat. These effects are likely to be exacerbated by potential sea level rise effects (USACE 2020). Additionally, the hydrologic 530 impacts have had repercussions throughout the food web (USACE 2020). Under the current hydrologic 531 532 conditions, further reduction in habitat function is possible, resulting in a decrease in the abundance and 533 diversity of fish and wildlife resources throughout the watershed.

534 **3.1.2 Habitats**

The land within the Loxahatchee River watershed can be grouped into three broad land use categories:
natural areas, agricultural lands, and residential/commercial space. Approximately 63% of the watershed is
natural area (USACE 2020). This includes eight major natural areas: Jonathan Dickinson State Park, the
Northwest Fork, Loxahatchee River Estuary, Pal-Mar, J.W. Corbett Wildlife Management Area,

539 Loxahatchee Slough Natural Area, City of West Palm Beach Water Catchment Area, and Dupuis Wildlife

These are not natural areas.

Recommend the addition of Hungryland Slough Natural Area, Pine Glades Natural Area and Cypress Creek Natural Area. and Environmental Area (USACE 2020). The 10 major freshwater and saltwater habitats that make up the
Loxahatchee River watershed are cypress swamp, pine uplands, scrub, freshwater marshes, hardwood
hammock, mangrove swamp, seagrass beds, oyster reef and beds, estuary (lagoons and inlets), and coastal
dunes (USACE 2020). Although the C&SF Project altered hydrology and fragmented the landscape into
variously sized habitat patches, the watershed still supports diverse ecological communities that provide
food, cover, and roosting and nesting habitats used by a wide range of wildlife.

546 3.1.3 Fish and Wildlife Resources

547 The fish and wildlife resources within the Loxahatchee River watershed comprise many taxonomic groups

of aquatic macroinvertebrates, freshwater and saltwater fish, amphibians, reptiles, birds, and mammals.
 Because the Northwest Fork of the Loxahatchee River is a federally designated Wild and Scenic River,

area-specific regulations affect the management of fish and wildlife resources.

551 <u>Shellfish</u>

552 The Loxahatchee River Estuary supports a variety of shellfish, including crabs, clams, shrimp, and oysters.

553 Of commercial importance, the estuary is home to blue crabs and stone crabs. Oyster reefs within the estuary

have been monitored for the past 30 years and shown decreased abundance due to flood control measures

that have altered freshwater flows of the river (USACE 2020). South of the Loxahatchee River Estuary, the

Lake Worth Lagoon was also impacted by the C&SF Project and has experienced changes in the magnitude

and duration of saline conditions, which has prohibited the establishment of oyster communities.

558 <u>Fish</u>

Oscar and tilapia are not native and should not be considered in the plan

Christensen (1965) identified more than 250 species of fish within the Loxahatchee River and Estuary. The 559 abundance, distribution, and diversity of fish are affected by season, salinity, and habitat availability. The 560 upstream area of the river is characterized by freshwater fish species, and the lower portion is characterized 561 by marine and estuarine species. The freshwater marshes, creeks, and river reaches include many species 562 of small and large fish. Small fish provide an important food source for wading birds, reptiles, and 563 564 amphibians. Common small freshwater fish include the golden topminnow (Fundulus chrysotus), least 565 killifish (Heterandria formosa), Florida flagfish (Jordenella floridae), golden shiner (Notemigonus crysoleucas), sailfin molly (Poecilia latipinna), bluefin killifish (Lucania goodei), oscar (Astronotus 566 567 ocellatus), eastern mosquitofish (Gambusia holbrookii), and small sunfishes (Lepomis spp.) (USACE 2020). Larger freshwater fish occur in deeper ditches, canals, and the upper river reaches where tapegrass 568 569 occurs in widespread beds on the river bottom. This includes largemouth bass (*Micropterus salmoides*), 570 bluegill (Lepomis macrochirus), redear sunfish (Lepomis microlophus), black crappie (Pomoxis 571 nigromaculatus), vellow bullhead (Ameiurus natalis), white catfish (Ameiurus catus), bowfin (Amia calva), 572 and tilapia (*Tilapia* spp.) (USACE 2020). Larger fish are prey for birds, alligators, and mammals and serve 573 as a recreational and commercial fishery resource.

574 Seagrass and mangrove habitat within the estuarine and marine portions of the river provide important habitat and nursery grounds for many fish species. Common recreational and commercial fish species found 575 576 within the estuarine and marine reaches of the Loxahatchee River include mutton snapper (Lutjanus analis), 577 yellowtail snapper (Ocyurus chrysurus), lane snapper (Lutjanus synagris), yellowtail parrotfish (Sparisoma rubripinne), gag grouper (Mycteroperca microlepis), pinfish (Lagodon rhomboids), tarpon (Megalops 578 579 atlanticus), common snook (Centropomus undecimalus), crevalle jack (Cranx hippos), spotted sea trout (Cynoscion nebulosus), redfish (Sciaenops ocellatus), sheepshead (Archosargus probatocephalus), mullet 580 581 (Mugil spp.), threadfin shad (Dorosoma petenense), and gizzard shad (Dorosoma cepedianum) 582 (USACE 2020).

583 Amphibians and Reptiles

584 The freshwater wetland complex of the watershed supports a diverse assemblage of amphibians and reptiles. Amphibians are an important food source for wading birds, alligators, and larger predatory fish. Common 585 amphibians include the greater siren (Siren lacertina), Everglades dwarf siren (Pseudobranchus striatus), 586 two-toed amphiuma (Amphiuma means), pig frog (Rana grylio), southern leopard frog (Rana 587 sphenocephala), Florida cricket frog (Acris gryllus), southern chorus frog (Pseudacris nigrita), squirrel tree 588 frog (Hyla squirela), and green tree frog (Hyla cinerea) (USACE 2020). Common reptiles include the 589 590 American alligator (Alligator mississippiensis), snapping turtle (Chelydra serpentina), striped mud turtle (Kinosternon bauri), mud turtle (Kinosternon subrubrum), cooter (Chrysemys floridana), Florida chicken 591 turtle (Deirochelvs reticularia), Florida softshell turtle (Trionys ferox), water snakes (Nerodia spp.), mud 592 593 snake (Francia abacura), eastern ratsnake (Pantherophis obsoletus), and Florida cottonmouth (Agkistrodon piscivorus) (USACE 2020). Protected species such as the eastern indigo snake (Drymarchon corais 594 595 *coupieri*), gopher tortoise (*Gopherus polyphemus*), and gopher frogs (*Lithobates capito*) are also present in the watershed. 596

597 <u>Birds</u>

598 Wading birds and marsh birds are frequently observed in depressional marshes and littoral zones of ditches,

canals, and stormwater detention ponds within the watershed. Common wading birds include white ibis
 (*Eudocimus albus*), glossy ibis (*Plegadus falcenellus*), great egret (*Aredea albus*), snowy egret (*Egretta*)

601 (Eudocimus alous), glossy lois (Flegadus falcenellus), great egret (Aredea alous), showy egret (Egretta 601 thula), great blue heron (Ardea herodias), little blue heron (Egretta caerulea), tricolored heron (Egretta

tricolor), green heron (*Butorides virescens*), cattle egret (*Bubulcus ibis*), black-crowned night heron

603 (*Nycticorax nycticorax*), yellow-crowned night heron (*Nycticorax violacea*), roseate spoonbill (*Platalea*)

604 *ajaja*), and wood stork (*Mycteria americana*) (USACE 2020). Common marsh birds include the common

- 605 gallinule (*Gallinula galeata*), purple gallinule (*Porphyrio martinicus*), least bittern (*Ixobrychus exilis*),
- 606 limpkin (*Aramus guarauna*), king rail (*Rallus elegans*), and black rail (*Laterallus jamaicensis*).

Additional protected bird species found in the watershed include bald eagles (*Haliaeetus leucocephalus*), northern crested caracaras (*Caracara cheriway*), sandhill cranes (*Antigone canadensis*), and red-cockaded

609 woodpeckers (*Picoides borealis*). The red-cockaded woodpecker has a small population in the J.W. Corbett

- 610 Wildlife Management Area, where it tends to nest in mature pine trees.
- 611 <u>Mammals</u>

black bear and panther may rarely occur in the Lox River watershed, which is not part of any "home ranges"

A variety of mammal species are found throughout the Loxahatchee River watershed from the uplands to the estuary. The rice rat (*Oryzomys palustris natator*), round-tailed muskrat (*Neofiber allent*), river otter (*Lontra canadensis*), marsh rabbit (*Sylvilagus palustris*), and raccoon (*Procyon lotor*) are common mammal species that inhabit the upland and wetland plant habitats. White-tailed deer (*Odocoileus virginianus*), black bear (*Ursus floridanus*), bobcat (*Lynx rufus*), and the federally endangered Florida panther (*Puma concolor*)

617 *coryi*) also use portions of the watershed as part of their home ranges.

3.2 Description of Northwest Fork of the Loxahatchee River

The Northwest Fork of the Loxahatchee River naturally originates in the Loxahatchee and Hungryland sloughs, which are south and west of the river. The C&SF Project cut off these hydrologic connections to the Northwest Fork and diverted freshwater flow to the Southwest Fork and out to tide through construction of canals (e.g., C-18) and water control structures (e.g., G-92). Downstream from the Loxahatchee and Hungryland sloughs, the Northwest Fork also receives input from other major tributaries of the Loxahatchee River, such as Cypress Creek/Cypress Creek Canal, Hobe Grove Ditch, Moonshine Creek, Wilson Creek, and Kitching Creek. Three distinct reaches (riverine, lower tidal, and upper tidal) and four major forest 626 community types (swamp, bottomland hardwood, hydric hammock, and upland) are found in the floodplain
627 of the Northwest Fork. The following descriptions of the river reaches and dominant vegetative
628 communities were summarized from the *Restoration Plan for the Northwest Fork of the Loxahatchee River*629 SFWMD (2006).

- The riverine reach of the Northwest Fork primarily consists of freshwater canopy forest that generally is unaffected by salinity. This area ranges from just north of the G-92 structure to river mile (RM) 9.5 (Figure 3-1). Vegetative communities in this reach are dominated by bald cypress (*Taxodium distichum*), pop ash (*Fraxinus caroliniana*), red maple (*Acer rubrum*), pond apple (*Annona glabra*), and water hickory (*Carya aquatica*).
- The upper tidal reach between RM 9.5 and RM 8.13 (Figure 3-1) consists of mixed freshwater/brackish canopy forest that has experienced some saltwater intrusion due to tidal influences and lack of freshwater flow during the dry season. Upper tidal reach communities are dominated by pond apple, red and white mangrove (*Rhizophora mangle* and *Laguncularia racemosa*), and cabbage palm (*Sabel palmetto*), with some communities of bald cypress located in the inner floodplain away from the riverbed.
- The lower tidal reach from approximately RM 8.13 to RM 5.5 (Figure 3-1) includes salt-tolerant species and is highly influenced by tides and salinity in the water and soils. The lower tidal reach is dominated by red and white mangrove.

Among other contributing factors-including widening and dredging of the Jupiter Inlet, groundwater 644 645 drawdown in Jupiter and Tequesta, and sea level rise-decreased freshwater input to the Northwest Fork of the Loxahatchee River has led to an increase in upstream salinity, which has caused a decline in rare 646 647 riverine cypress and an encroachment of mangroves. Restoration target flows developed in the Restoration Plan for the Northwest Fork of the Loxahatchee River (SFWMD 2006) identified dry season and wet season 648 649 flows at Lainhart Dam (located between RM 14 and RM 15; Figure 3-1). The restoration target flows would provide preferred seasonal flows to the Northwest Fork and reduce saltwater intrusion in the tidal plain, 650 while maintaining appropriate environmental conditions in the riverine floodplain for aquatic-dependent 651 species, communities, and wildlife (USACE 2020). The target flows developed in 2006 were re-examined 652 in 2012 using new flow, salinity, and biological monitoring data and were found to be valid. Those target 653 flows were used to develop the LRWRP (USACE 2020). Salinity target zones or "envelopes" were also 654 655 developed in 2006 for the four major salinity zones: freshwater, oligohaline, mesohaline, and polyhaline 656 (SFWMD 2006). Ecological indicators such as tapegrass, fish larvae and juveniles, ovsters, and seagrass are monitored within each respective salinity zone to track the health, abundance, and distribution of native 657 658 riverine and estuarine species.

659 Sea level rise is a concern for all coastal areas of South Florida. The PIR-EIS reported sea levels relative to 660 the Loxahatchee River and Estuary could rise 0.4 to 2.4 ft over the next 50 years (USACE 2020). This rise 661 in sea level could result in saltwater migration upstream in the Loxahatchee River. The additional 662 freshwater flows resulting from the LRWRP may help mitigate this saltwater migration. Modeling was 663 performed as part of the project and details can be found in the PIR-EIS (USACE 2020).

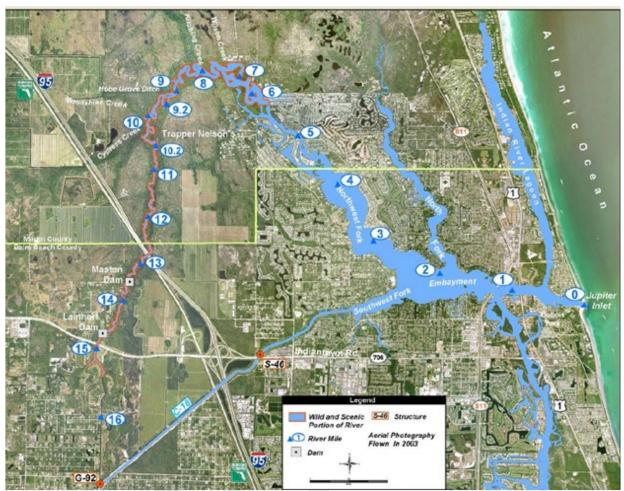


Figure 3-1. River mile designations for the Loxahatchee River (From: SFWMD 2006).

6663.3Geology and Hydrogeology of Aquifer Systems in the Vicinity
of the C-18W Reservoir

668 The geological framework of South Florida has been studied by numerous investigators, including Miller (1990), Meyer (1989), and Reese and Richardson (2008). Most of the following is summarized from Reese 669 670 and Richardson (2008), supplemented with more recent data. Florida is underlain by a thick sequence of carbonate and clastic sedimentary rocks ranging in age from Paleocene to recent. There are three principal 671 672 hydrogeologic units present in the study area: the surficial aquifer system (SAS), intermediate confining unit, and Floridan aquifer system (FAS). In this area, the SAS consists of fine- to medium-grain quartz sand 673 with varying amounts of silt, clay, and shell deposits. It is unconfined and produces small quantities of good 674 to fair quality water. The intermediate confining unit generally consists of the fine-grained sediments of the 675 Hawthorn Group. The Hawthorn Group generally acts as a regionally extensive confining unit overlying 676 677 the FAS in southeastern Florida. In the area of the C18-W Reservoir, the Hawthorn Group is approximately 700 ft thick. 678

679 3.3.1 Floridan Aquifer System

The FAS consists of the Upper Floridan aquifer (UFA), middle confining unit, and Lower Floridan aquifer
 (Miller 1990). Reese and Richardson (2008) refined these units and provided a more consistent
 hydrogeologic framework using multiple methods for identifying hydrostratigraphic units, including
 lithologic and geophysical methods.

Generally located about 1,000 ft below land surface (bls), the UFA occurs at the base of the Hawthorn 684 Group and includes the Suwannee Limestone and upper portions of the Avon Park Formation and Ocala 685 Limestone. In the study area, it generally consists of several thin, highly permeable water-bearing zones 686 interbedded with thicker zones of lower permeability. Because of good confinement above the UFA and 687 artesian pressure within it, the top of the UFA is marked by a large increase in hydraulic head. Drilling 688 689 characteristics, such as a lost-circulation zone, also help identify the top of the UFA. The thickness of the UFA varies between less than 100 ft in central Florida to more than 700 ft in some areas of southern Florida. 690 The bottom of the UFA tends to be gradational in nature and its elevation is difficult to define precisely. 691 692 The UFA is the target horizon for implementation of ASR at the C-18W Reservoir.

693 The middle confining unit is divided into three units: upper middle confining unit, Avon Park permeable zone (APPZ), and lower middle confining unit (Miller 1986). As stated above, the boundary between the 694 UFA and middle confining unit is gradational and difficult to define precisely; therefore, the altitude of the 695 696 top of the upper middle confining unit has a significant degree of variability. The thickness of the upper middle confining unit varies between less than 100 ft to more than 800 ft. The APPZ is a productive unit in 697 698 the study area. The APPZ is present throughout most of South Florida, although it thins and may pinch out 699 along the southeast coast of Florida and may be absent in portions of Collier and Monroe counties. In other portions of South Florida, it can be up to 500 ft thick. Permeability of the APPZ is mainly associated with 700 701 fracturing. Transmissivity of the APPZ ranges from less than 100,000 ft²/day in the southern portions of 702 southern Florida to 1,600,000 ft²/day in west-central Florida.

703 The Lower Floridan aquifer consists of a sequence of permeable zones separated by semi-confining units. 704 The first permeable zone is somewhat contiguous throughout South Florida. It is located near the base of the Avon Park Formation at elevations between -1,400 and -2,600 ft National Geodetic Vertical Datum of 705 706 1929 (NGVD29). Its thickness ranges from near absent to more than 150 ft. Reported transmissivities range between 10,000 and 50,000 ft^2/day , with some localized higher values. Water quality within the first 707 permeable zone is generally saline throughout South Florida. The first permeable zone is generally above 708 the glauconitic limestone marker bed (Figure 3-2). Below the first permeable zone is a series of confining 709 units with localized permeable zones in the upper portion of this deeper unit. The spatial extent of the thin 710 711 permeable zones has not been fully mapped or identified in the deeper wells that penetrate this unit and would be difficult to treat as distinct hydrostratigraphic units. As a result, these lower confining units and 712 the thin permeable zones within them are treated as a single semi-confining unit referred to as the Lower 713 Floridan confining unit. Below the Lower Floridan confining unit is an extremely transmissive zone of 714 cavernous and fractured dolomites and limestones of the Oldsmar Formation locally referred to as the 715 Boulder Zone. The Boulder Zone occurs at elevations of approximately -2,100 to -3,500 ft NGVD29 and 716 can be several hundred feet thick in some areas (Reese and Richardson 2008), with extremely high 717 718 transmissivity values. The Boulder Zone represents the base of the FAS in South Florida as it is underlain

by the massive impermeable anhydrite beds of the Cedar Keys Formation (**Figure 3-2**).

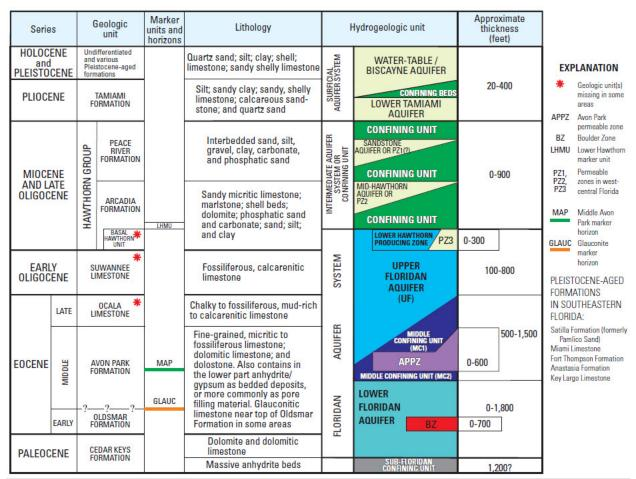


 Figure 3-2. Generalized geologic and hydrogeologic framework of South Florida (From: Reese and Richardson 2008).

723 **3.3.2** Hydrogeology at Nearby FAS and Aquifer Storage and Recovery Wells

There are several wells in Palm Beach County that provide information pertinent to the ASR well component of the C-18W Reservoir (**Figure 3-3**). The deep injection wells provide hydrostratigraphic and some water quality information, but generally do not provide information regarding aquifer characteristics in the UFA and APPZ. The FAS supply wells, ASR test wells, and SFWMD exploratory wells have more robust data sets that typically provide this information.

The hydrostratigraphic units most associated with water supply are the UFA and APPZ. Permeable zones 729 within the upper portions of the Lower Floridan acuifer are too brackish to expect reasonable ASR recovery 730 rates. For the UFA and APPZ, chloride and total dissolved solids (TDS) concentrations of 2,000 and 731 732 4,000 milligrams per liter (mg/L) are typical in Palm Beach County. The base of the underground source of drinking water, defined as the depth where ambient water quality is 10,000 mg/L total dissolved solids, 733 is encountered between depths of 1,700 ft bls (Geraghty & Miller 1986, 1987) and 1,920 ft bls (PBF-15 at 734 735 L-8 flow equalization basin; Anderson 2008). The transition to poorer water quality typically occurs over a short interval (approximately 100 ft) based on water quality samples obtained during reverse-air drilling 736 at these sites. 737

738 **Pratt & Whitney Injection Well:** The closest wells to the C-18W Reservoir site that penetrate the entire FAS are located at the Pratt & Whitney deep injection well facility, approximately 4 miles north. The wells 739 740 at this facility are completed within the Boulder Zone (approximately 3,000 ft bls). The Pratt & Whitney 741 investigation revealed the top of the UFA occurs within the Suwannee Limestone at approximately 800 ft bls (CH2M HILL 1985). Additionally, there are deeper, permeable dolomitic portions of the aquifer 742 743 that may also be available for storage.

Seacoast Injection Well: The stratigraphy at the Seacoast Utility Authority deep injection well system, 744 9 miles east of the C-18W Reservoir site, is similar to that at the Pratt & Whitney deep injection well 745 746 facility. Investigation at this location showed there are several potential storage zones within the upper 747 portions of the FAS, the uppermost of which is at 900 ft bls (CH2M HILL 1989).

- C-18 Test ASR Well: In 1976, the Florida Department of Natural Resources constructed and tested an ASR 748 749 system along the C-18 Canal, approximately 11 miles northeast of the C-18W Reservoir site (Palappert 1977). A 12-inch diameter test ASR well drilled within the UFA underwent four short test cycles at recharge 750 rates of 3 mgd at relatively low pressures. During the fourth cycle, the system exhibited a recovery 751 752 efficiency of 36% after recharging for only one month and a storage period of 120 days. Testing indicated the UFA would be conducive to future implementation of larger-capacity ASR wells at this site at rates of 753
- 754 5 mgd, with high recovery efficiency.

West Palm Beach ASR Well: The City of West Palm Beach is currently operating an ASR system 755 756 approximately 11 miles southeast of the C-18W Reservoir site (CH2M HILL 1998). The ASR system is operating at recharge rates in excess of 7 mgd within the UFA and is currently conducting test cycles using 757 758 filtered surface water. The City has obtained a water quality criteria exemption from the Florida Department 759 of Environmental Protection that allows the ASR system to operate without a disinfection treatment process.

- US Sugar ASR Test Well: In 1992, the United States Sugar Corporation constructed a test well system 760 761 approximately 11 miles west of the C-18W Reservoir site. A 6-inch diameter test well, cased to the top of the FAS at a depth of 925 ft bls, was constructed with an open-hole extending to 1,690 ft bls. The well was 762 763 hydraulically tested, and results indicated the UFA exhibited a transmissivity of 540,000 gallons/day/ft 764 (Missimer & Associates, Inc. 1993). These attributes indicate a larger-diameter ASR well at this location could be pumped at a rate of 5 mgd, while exhibiting reasonable drawdowns and recharge pressures. 765 766 Additionally, the water within the UFA exhibited chloride concentrations between 1,100 and 1,800 mg/L, 767 which are similar to other ASR facilities in southern Florida that have had high recovery efficiencies.
- 768 Royal Palm Beach Injection Well: The stratigraphy at the Royal Palm Beach deep injection well, located 7 miles south of the C-18W Reservoir site, confirms that the UFA is present at a depth of 900 ft bls, and 769 770 artesian limestone and dolomitic intervals are present to depths greater than 2,500 ft bls. A lost circulation zone at 950 ft bls indicates a permeable zone corresponding to the top of the UFA, with a total dissolved 771 772 solids concentration of 4,000 mg/L. These findings indicate that multiple, vertically stacked zones may be 773 available for high-capacity water recharge and storage in the area (CH2M HILL 1988).
- 774 L-8 Flow Equalization Basin Site (PBF-15): The SFWMD constructed a tri-zone monitor well to measure 775 groundwater levels continuously in FAS permeable zones at the northeast corner of the L-8 flow equalization basin. Two permeable zones suitable for storage were identified between 890 and 1,100 ft bls. 776 777 While drilling through this interval, numerous lost circulation zones were encountered, indicating highly 778 fractured or otherwise permeable strata within the UFA that would be capable of accommodating 779 high-capacity recharge and recovery rates (Anderson 2008).

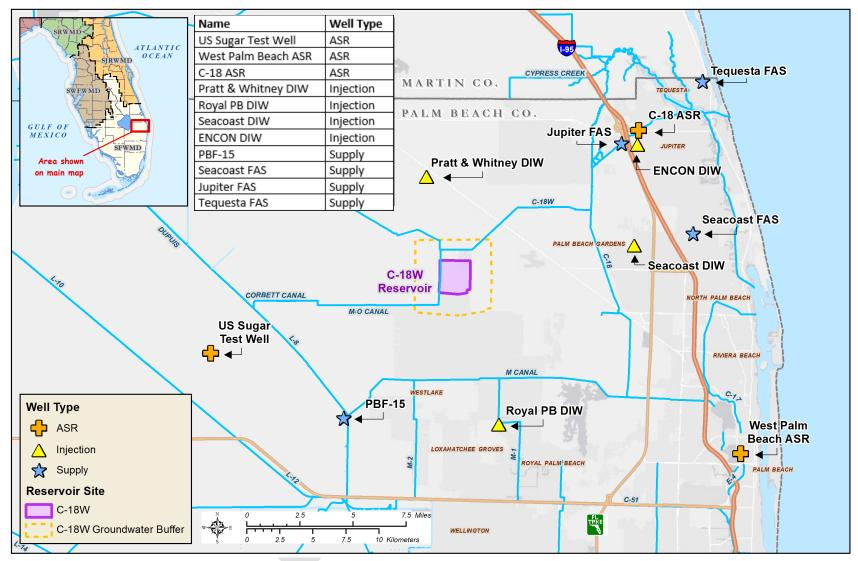


Figure 3-3. The C-18W Reservoir and nearby Floridan aquifer system wells.

782 **3.3.3 Conclusions**

Review of hydrogeologic data in the vicinity of the C-18W Reservoir site was based on consultant reports and United States Geological Survey and SFWMD water resource investigations. Based on this review, it appears that subsurface conditions in the general depth range of the UFA (the target zone) are suitable for ASR implementation. The UFA's hydrogeology, background water quality, aquifer characteristics, regional hydraulic gradient, and anticipated pumping rates are all within reasonable ranges associated with other successful ASR systems. There is no specific information in the area that precludes the C-18W Reservoir site from being considered for ASR.

26

IMPROVEMENTS TO HYDROLOGY, HABITATS, AND FISH AND WILDLIFE RESOURCES

792 4.1 Hydrology

One of the five planning objectives of the LRWRP is to restore wet and dry season flows to the Northwest 793 Fork of the Loxahatchee River and the river's floodplain (USACE 2020). The Authorized Plan will improve 794 the quantity, quality, timing, and distribution of freshwater flow to the Northwest Fork by achieving 91% 795 of the dry season target restoration flows and 98% of the wet season target restoration flows as measured 796 at Lainhart Dam (USACE 2020). To improve seasonal flows, freshwater currently lost to tide (via the 797 798 Southwest Fork) will be captured and redirected to the Northwest Fork to meet restoration flows before 799 being discharged into the Loxahatchee River Estuary. These improvements will be realized through the construction of structural project components, including a 9,500-ac-ft reservoir, four ASR wells, a 800 flow-through marsh, pump stations, canals, and water control structures, in addition to management and 801 802 operational modifications to existing water control infrastructure. Fewer high-discharge events (from the 803 Northwest Fork) and low-flow days will improve salinity along the river, which will conserve the river's unique blend of freshwater and estuarine habitats. The LRWRP will also improve the timing and 804 distribution of flows to the Northwest Fork's tributary creeks (Kitching Creek, Moonshine Creek, and 805 806 Cypress Creek).

Beyond the Northwest Fork of the Loxahatchee River, the LRWRP will provide significant hydrologic
improvements to wetlands through restoration of sheetflow and increased hydroperiods. Specific restoration
actions include removal of berms, filling of ditches, connecting surface water and groundwater flows
between natural areas, and moving water through spreader canals and natural flow-ways. Although
hydrology to the watershed and Northwest Fork will be improved, the LRWRP will not fully restore

812 hydrology to pre-drainage conditions (USACE 2020).

813 4.2 Habitats

Please change to "...Loxhatchee Slough Natural Area, Hungryland Slough Natural Area..."

The spatial extent and quality of wetland resources within the Loxahatchee River watershed have been 814 815 impacted by drainage, conversion to agriculture, and urban development. The LRWRP proposes to restore approximately 27,000 acres of disturbed wetlands within the watershed: 17,000 acres of former wetlands 816 817 that were improved for agriculture and 10,000 acres of existing disturbed wetlands in the J.W. Corbett Wildlife Management Area, Loxahatchee Slough, Hungryland Slough, Pal-Mar natural area complex, 818 Cypress Creek Natural Area, City of West Palm Beach Water Catchment Area, and Jonathan Dickinson 819 State Park (USACE 2020). These 27,000 acres of restored wetlands will connect to 51,000 acres of other 820 821 wetland communities for a total of 78,000 acres of connected habitat (USACE 2020). Restoration and connectivity in these areas will result in habitat improvements for a mix of ridge-and-slough, pine 822 flatwoods, wet prairie, cypress floodplain, cypress strand, dome swamps, depression marsh, and mesic and 823 824 hydric hammock plant communities (USACE 2020). The LRWRP will also improve conditions for aquatic vegetation and seagrass communities through decreases in the number of high-discharge events and 825 826 increases in dry season flows to the Northwest Fork and Loxahatchee River Estuary. While the spatial extent of natural plant communities will not be restored to their historical extents and proportions, the 827 828 quality and quantity of vegetative communities will be greatly improved (USACE 2020).

> Please add Pine Glades Natural Area.

4.3 Fish and Wildlife Resources

Alterations to historical drainage patterns and modifications to water management practices have impacted 830 831 aquatic vegetation communities within the watershed, resulting in disrupted aquatic productivity and function throughout the food web (USACE 2020). The LRWRP will provide habitat improvements 832 benefitting a wide range of fish and wildlife resources through implementation of project components that 833 834 improve the timing, quantity, quality, and distribution of freshwater flow to the Loxahatchee River and 835 Estuary. The project will also provide habitat connectivity between natural areas and patches of fragmented habitat as lands are committed to the project. This increase in the spatial extent of suitable habitats will 836 provide additional foraging and nesting opportunities for fish and wildlife, including threatened and 837 838 endangered species.

- 839 In the estuarine environment, oysters will benefit from the project as a result of fewer high-discharge events 840 to the Loxahatchee River and Estuary. Commercially and recreationally important species of fish, such as 841 snapper and grouper, will benefit from improved seagrass habitat and an increase in forage prev availability
- as the project re-establishes a more natural salinity regime to the river and downstream estuary. Increased
- freshwater flows to the river and estuary will improve habitat for other estuarine wildlife species such as
- manatees, sea turtles, and wading birds. In the freshwater environment, fish and wildlife will benefit from
- expansion of the riparian fringe due to implementation of project components that restore flow to the river
- and its historical tributaries. Restoration efforts for natural areas and hydrologically impacted lands
- throughout the project area will increase stages and hydroperiods of wetlands. Such wetland improvements
- 848 will provide better habitats for crayfish and small fish, thus increasing prey and foraging opportunities for
- 849 amphibians, reptiles, birds, and small mammals.

Currently degraded populations of listed species are expected to improve after the restoration and enhancement of suitable habitat. Nine federally listed species are either known to exist or potentially exist within the project area (USACE 2020). Those that would benefit from the LRWRP include the Florida manatee, Florida bonneted bat, snail kite, and wood stork. Twelve state-listed species are also potentially present in the project area (USACE 2020). Those that will benefit from the LRWRP include beach-nesting bird species (e.g., American oystercatcher, black skimmer, least tern), wading birds (e.g., reddish egret,

- 856 little blue heron, roseate spoonbill, tricolored heron), and sandhill cranes. The LRWRP will contribute to 857 the ongoing monitoring and management of threatened and endangered species, which will help maintain
- 858 or enhance existing populations.

Everglade	

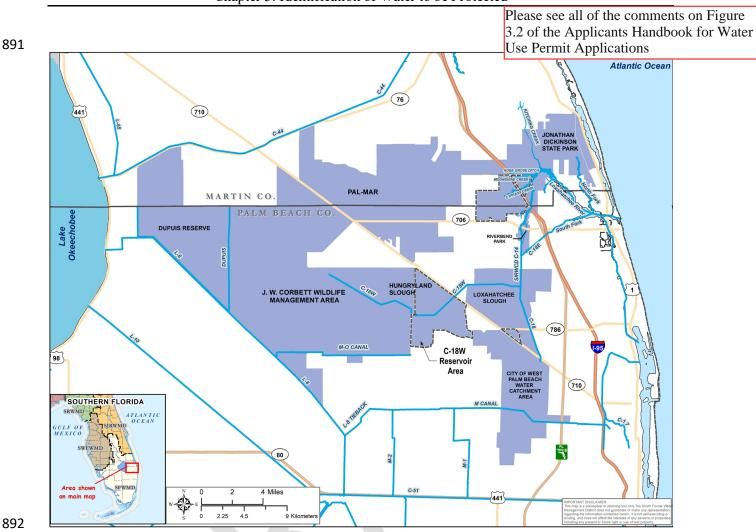
5 IDENTIFICATION OF WATER TO BE PROTECTED

The purpose of amending the Lower East Coast Regional Water Availability RAA rule to expand the boundaries of the North Palm Beach County/Loxahatchee River Watershed Waterbodies is to ensure water associated with the operation of the LRWRP is protected from consumptive use. Expansion of the RAA will protect surface waterbodies that deliver water to the Loxahatchee River or its tributaries. New rules are needed to protect the water stored in the upper FAS via ASR wells included in the LRWRP's Authorized Plan.

866 **5.1 Surface Water**

867 The RAA for the Lower East Coast Everglades Waterbodies and North Palm Beach County/Loxahatchee 868 River Watershed Waterbodies is a component of the MFL recovery strategy for the Northwest Fork of the Loxahatchee River, as set forth in Chapter 40E-8, F.A.C. The RAA helps implement the SFWMD's 869 objective to ensure that water necessary for restoration of the Loxahatchee River watershed is not allocated 870 for consumptive use upon permit renewal or modification under this rule. Any evaluation of water 871 872 withdrawn from the North Palm Beach County/Loxahatchee River Watershed Waterbodies shall address the impacts of the proposed use on surface water and groundwater from: a) integrated conveyance systems 873 874 hydraulically connected to the North Palm Beach County/Loxahatchee River Watershed Waterbodies and 875 are tributary to or receive water from such waterbodies; and b) the North Palm Beach County/Loxahatchee River Watershed Waterbodies. Integrated conveyance systems hydraulically connected to the North Palm 876 Beach County/Loxahatchee River Watershed Waterbodies include primary canals used for water supply, 877 including, but not limited to, C&SF Project canals and secondary and tertiary canals that derive water from 878 primary canals for supply purposes. Canals used strictly for drainage are not considered part of the North 879 Palm Beach County/Loxahatchee River Watershed Waterbodies. 880

881 The LRWRP is a CERP project designed to restore the Loxahatchee River and meet part of the Northwest 882 Fork of the Loxahatchee River MFL recovery strategy. As discussed previously, a condition of CERP projects is the legal protection of project water for the natural system prior to entering a cost-share 883 884 agreement with the federal government. Most, but not all, the areas included in the LRWRP are already 885 within the existing definition of the North Palm Beach County/Loxahatchee River Watershed Waterbodies and, therefore, protected under the existing RAA. However, to fully protect the water needed for the 886 LRWRP, the existing RAA needs to be amended to include the remaining project areas. Figure 5-1 shows 887 888 the proposed, expanded RAA boundaries for the North Palm Beach County/Loxahatchee River Watershed Waterbodies under the Lower East Coast Regional Water Availability rule. Added areas are shown with 889 890 dashed outlines.



896

Figure 5-1. The proposed, expanded restricted allocation area boundaries for the North Palm Beach County/Loxahatchee River Watershed Waterbodies under the Lower East Coast Regional Water Availability rule. Dashed lines indicate new areas added to the existing restricted allocation area.

897 5.2 Groundwater

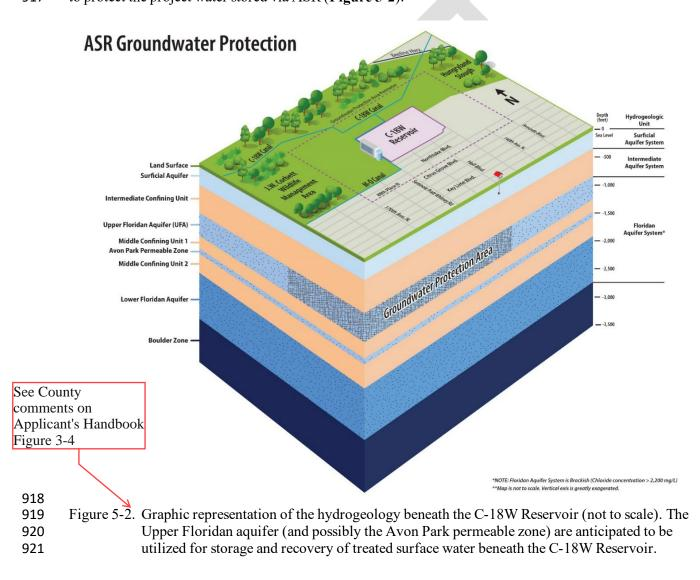
898 5.2.1 Surficial Aquifer System

Please explain and provide background information on why the 2006 base condition assumption is still valid considering the Lox River CERP project has been authorized by Congress and it is now 2022?

Under the Lower East Coast Regional Water Availability RAA rule, groundwater withdrawals from the unconfined surficial aquifer system (SAS), including the Biscayne aquifer, are limited to the extent that they induce seepage from the North Palm Beach County/Loxahatchee River Watershed Waterbodies above an established base condition (maximum annual average use for a 5-year period ending on April 1, 2006). The current rule applies to the areas shown in Figure 5-1. The same base condition will apply to consumptive use permits within the expanded areas in this update to the Lower East Coast Regional Water Availability RAA rule (the areas shown with dashed outlines in Figure 5-1).

906 5.2.2 Floridan Aquifer System

907 The LRWRP ASR component will store excess surface water in the upper FAS via four ASR wells adjacent to the C-18W Reservoir, as described in the Authorized Plan. To protect the water stored in the upper FAS, 908 the SFWMD will implement a new RAA and modify the current criteria pertaining to existing legal users. 909 The proposed rule will prohibit direct withdrawals from the upper FAS within the RAA boundary identified 910 in Figure 5-2 to protect the groundwater storage zone associated with the project's ASR wells. This RAA 911 is narrowly defined to continue to encourage water users to utilize the FAS outside the boundary as an 912 913 alternative water supply source. Consideration of withdrawals that induce seepage across the groundwater RAA boundary will be evaluated as described in Subsection 3.2.1.G of the Applicant's Handbook (SFWMD 914 2021b). Based on information from previous ASR investigations and modeling performed for the LRWRP, 915 a 1-mile buffer from the boundaries of the C-18W Reservoir parcel was determined as the area necessary 916 to protect the project water stored via ASR (Figure 5-2). 917



922 <u>Groundwater Modeling of Aquifer Storage and Recovery at the C-18W Reservoir</u>

During development of the LRWRP PIR-EIS, four ASR wells were simulated as part of the C-18W Reservoir operation. In the model, the minimum and maximum volumes of the ASR storage bubble were 8,700 and 30,000 ac-ft, respectively. Inflow and outflow capacities were limited to a combined flow rate of 30 cfs. The ASR system assumed a 70% recovery efficiency. Results from the Kissimmee River ASR Pilot Project system (nearly 100% recovery efficiency during each cycle over a 4-year testing period; SFWMD and USACE 2013) give some assurance that the 70% recovery efficiency assumed in the LRWRP model is conservative.

- 930 To achieve high recovery efficiencies, the brackish water in the storage zone must be displaced away from 931 the ASR well, so a freshwater target storage volume (i.e., the bubble) can be established. To accomplish
- 932 this, the initial recharge volumes/durations should be large and the recovery volumes purposefully limited.
- 933 The operational model simulation assumed a minimum bubble volume of 8,700 ac-ft would always be
- maintained within the aquifer.
- 935 The ASR wells are anticipated to be constructed along the western perimeter of the C-18W Reservoir
- 936 (Figure 5-3). Assuming a maximum bubble volume of 30,000 ac-ft, the radial extent of the bubble was
- estimated using a calculation developed by Warner and Lehr (1981) (Figure 5-4). The calculation assumed
- the upper FAS storage zone was 200 ft thick, with an effective porosity of 20%, and used a dispersivity
- coefficient of 65 to account for mixing, diffusion, and dispersion within the storage zone. The radial edge
- of the bubble was estimated to extend 4,280 ft from the injection (recharge) point. The ASR well locations
- 941 will be determined during preconstruction engineering and design and may be positioned at alternative
- locations adjacent to the reservoir. To account for this contingency, a conservative distance of 1 mile (5,290 ft) around the perimeter of the reservoir is proposed to protect the project water stored via ASR
- 944 (Figure 5-2).

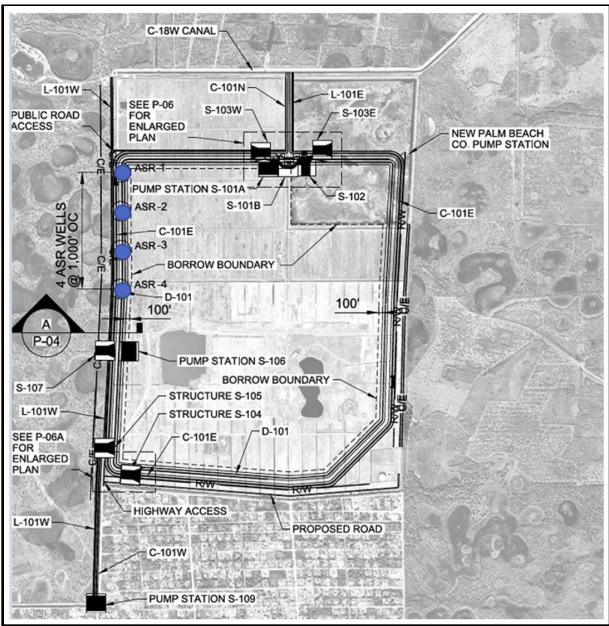
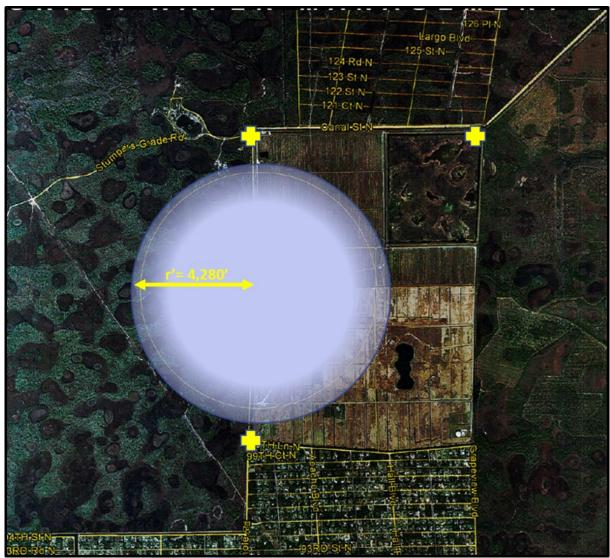


Figure 5-3. Conceptual design of the C-18W Reservoir and aquifer storage and recovery (ASR) wells (From: USACE 2020).

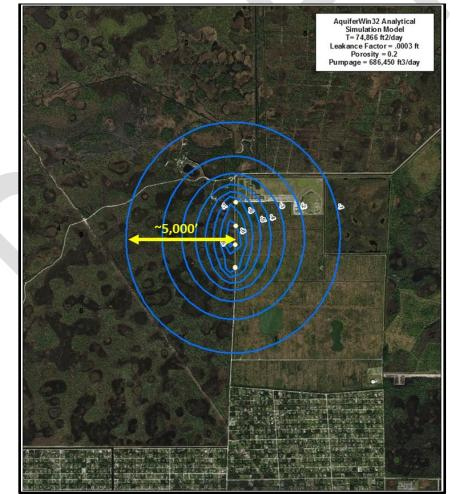


948
 949
 949 Figure 5-4. Estimated lateral extent of a 30,000-acre-foot groundwater bubble (light blue) in the upper
 950
 951
 951
 952
 952
 953
 954
 955
 955
 956
 957
 958
 958
 959
 950
 950
 950
 950
 951
 951
 951
 951
 951
 951
 951
 952
 953
 954
 954
 955
 954
 955
 955
 956
 957
 957
 958
 959
 950
 950
 951
 951
 952
 951
 952
 954
 955
 955
 956
 957
 957
 958
 959
 950
 950
 950
 951
 951
 952
 951
 952
 952
 954
 955
 955
 956
 957
 957
 958
 959
 959
 950
 950
 951
 951
 952
 951
 952
 952
 952
 954
 955
 955
 956
 957
 957
 958
 959
 959
 950
 950
 951
 951
 951
 952
 952
 951
 952
 952
 952
 952
 954
 955
 954
 955
 954
 954
 954
 955
 954
 954

953 The effects of operating the ASR wells at the C-18W Reservoir were estimated using WinFlow groundwater modeling software. WinFlow is an interactive, analytical model that simulates two-dimensional 954 955 steady--state and transient groundwater flow (in confined and unconfined aquifers) with wells, uniform recharge, circular recharge/discharge areas, and line sources or sinks. The model depicts the flow field using 956 957 streamlines, particle traces, and water-level contours. The steady-state module simulates groundwater flow in a horizontal plane using analytical functions developed by Strack (1989). The transient module uses 958 959 equations developed by Theis (1935) and Hantush and Jacob (1955) for confined and leaky aquifers, respectively. 960

961 The results of an exploratory/test well would provide the best data to derive site-specific aquifer hydraulic 962 properties such as transmissivity, storativity, and leakance. These properties play a role in determining the 963 effects of operating the ASR wells. Transmissivity is the rate at which water passes through a unit width of 964 the aquifer under a unit hydraulic gradient. Storativity is a dimensionless measure of the volume of water discharged from an aquifer per unit area of the aquifer and per unit reduction in hydraulic head. For a confined aquifer, storativity results only from the rock and fluid compressibility and is typically very small ($\sim 10^{-4}$ to 10^{-5}). Leakance is the volume of water that flows through a unit area of a semi-confining layer separating two aquifers per unit head difference per unit time. At this time, an exploratory well has not been constructed at the project site. In the absence of measured values for these parameters, the reported values from nearby wells described in the previous section include transmissivities of 46,000 to 221,925 ft²/day, storativity of 0.0004, and leakance 0.007 ft.

972 A WinFlow simulation at the C-18W Reservoir was conducted by using the Hantush-Jacob solution to 973 assess the potential drawdown that could result from the four proposed ASR wells, each pumping at a rate of 5 mgd (3.500 gallons per minute). ASR wells were spaced 1,000 ft apart, as shown in the conceptual 974 design plans (Figure 5-3). Aquifer parameters for the WinFlow model were estimated from review of 975 aquifer performance tests conducted at wells in proximity to the project site. A conservative approach to 976 the analysis was conducted using a low range of transmissivity (74,866 ft²/day) and leakance (0.0003 ft) 977 and a porosity of 20% for the UFA. Pumping withdrawals from the four ASR wells were simulated for 978 979 90 days with no recharge. The resulting model 1-ft drawdown contour lines are shown in Figure 5-5. Model results indicate the 1-ft drawdown contour would extend to a maximum of approximately 1 mile beyond 980 981 the western boundary of the reservoir. Based on this analysis, a 1-mile buffer around the C-18W Reservoir 982 would be reasonable and not overly protective for operation of the ASR system.



The 1-foot drawdown area affects a portion of the area under the Hungryland Slough Natural Area and J. W. Corbett WMA. Please confirm that this will not adversely affect the hydrology of the natural area or Corbett.

983

Figure 5-5. The estimated lateral extent of 1-foot drawdown contour lines from simulated withdrawals from the four aquifer storage and recovery (ASR) wells for 90 days with no recharge.

986 **5.3 Effects of the Amended and New Rules on Existing Legal Users**

An existing legal use of water is defined as a water use authorized under a SFWMD water use permit or
existing and exempt from permit requirements. The LRWRP maintains existing water supply performance
for agricultural and municipal water users in the Lake Okeechobee Service Area (LOSA) and North Palm
Beach Service Area within the LRWRP project area.

991 Table 5-1 lists the active existing permitted users (as of October 31, 2021) in northern Palm Beach County 992 and southern Martin County, from Lake Okeechobee to the west to the Atlantic Ocean to the east. The first 993 and second columns of Table 5-1 list the water use permit numbers and permittee names. The remaining 994 columns show the water sources for each permit.

995 **5.3.1 Surface Water Use Permits**

996 Implementation of the LRWRP will not diminish water supplies for existing users, as required by the Savings Clause. The Savings Clause analysis is listed in WRDA 2000 as a means to protect users of legal 997 sources of water supply (and to protect the levels of service for flood protection) that were in place at the 998 time of enactment. Specifically, Section 601(h)(5) of WRDA 2000, titled "Savings Clause," requires, in 999 part, an analysis of each project's effects on legal sources of water that were in existence on the date of 1000 enactment of WRDA 2000. Existing legal sources provide water to permitted users, as shown in Table 5-1 1001 at the end of this chapter. For a full discussion on the LRWRP's compliance with the Savings Clause and 1002 1003 Section 373.1501, F.S., see the PIR-EIS (USACE 2020).

Existing water use permits were reviewed to determine the surface water withdrawal locations and volumes within the expanded North Palm Beach County/Loxahatchee River Watershed Waterbodies boundary. Permit selection included direct withdrawals of surface water from a regional waterbody. Of the existing permits (**Table 5-1**), 81 were identified as withdrawing from a surface waterbody within 0.5 mile of the expanded North Palm Beach County/Loxahatchee River Watershed Waterbodies area. Surface water withdrawals are used for multiple use classes (**Table 5-1**). Stakeholders can search for water use permits through the SFWMD's online maps (<u>https://apps.sfwmd.gov/WAB/SFWMDMapping/index.html</u>).

1011 The waterbodies proposed to be added to the definition of North Palm Beach County/Loxahatchee River 1012 Watershed Waterbodies are located on publicly owned lands that have minimal potential for future water 1013 use permitting. Water needs for future uses will continue to be met by public water supply utilities, on-site 1014 surface water storage, domestic wells, and reclaimed water systems. In homeowners' associations and 1015 community development districts, a combination of on-site waterbodies, off-site waterbodies, and the SAS 1016 are used for landscape and recreation irrigation and will remain available.

1017 Any domestic self-supply water users can continue to use surface water as their source of water. Over time, 1018 potable water, reclaimed water, and wastewater utility service areas will expand into the unincorporated 1019 areas of Martin and Palm Beach counties. The Palm Beach County Water Utility Department projects 60% 1020 of the domestic self-supply population will eventually convert to public utility use. This population is 1021 included in the *2018 Lower East Coast Water Supply Plan Update* (SFWMD 2018); therefore, it is 1022 considered an existing water use.

1023 Most existing legal users in the region will not be affected by the amended Lower East Coast Regional 1024 Water Availability rule. The existing surface water use permits are already complying with the Lower East 1025 Coast Regional Water Availability rule. Any existing legal user within the RAA seeking an increase in 1026 allocation will need to perform modeling to demonstrate the cone of depression from the increased 1027 withdrawal. If the 0.1-ft cone of depression reaches one of the defined North Palm Beach 1028 County/Loxahatchee River Watershed Waterbodies, the user will need to identify one of the sources in 1029 Subsection 3.2.1.E.5 to meet the difference between the base condition and the proposed increase. The user 1030 may incur additional costs related to the new source. If the user is located in area with plans for reclaimed 1031 water expansion, the user would experience increased water source costs regardless of the proposed RAA 1032 amendments.

1033 5.3.2 Groundwater Use Permits

Surficial Aquifer System 1034

Existing water use permits were reviewed to determine the withdrawal locations and volumes of 1035 1036 groundwater from the SAS within the expanded North Palm Beach County/Loxahatchee River Watershed 1037 Waterbodies boundary. Permit selection included withdrawals of groundwater from the SAS that could cause drawdown in a protected surface waterbody. Of the existing permits (Table 5-1), 189 were identified 1038 as having at least one well completed in the SAS within the vicinity of the expanded North Palm Beach 1039 County/Loxahatchee River Watershed Waterbodies boundary. Groundwater withdrawals from the SAS are 1040 used for multiple use classes (Table 5-1). Existing SAS water use permits are complying with the Lower 1041 1042 East Coast Regional Water Availability rule. Stakeholders can search for water use permits through the

SFWMD's online maps (https://apps.sfwmd.gov/WAB/SFWMDMapping/index.html). 1043

Many residential properties south of the C-18W Reservoir site have domestic SAS wells that are permitted 1044 by rule and are not required to submit consumptive use permit applications. The cone of depression from 1045 1046 these wells is small, generally not extending beyond the property boundaries. The SAS and FAS are

hydrogeologically separated by an intermediate confining unit that prevents cross-aquifer interference. 1047

1048 The C-18W Reservoir site is surrounded by natural areas, including J.W. Corbett Wildlife Management 1049 Area to the west and Hungryland Slough to the north. Further development of SAS wells in these natural Natural Area

1050 areas is unlikely.

1051 Floridan Aquifer System

Existing water use permits were reviewed to determine the withdrawal locations and volumes of 1052 1053 groundwater from the FAS within 1 mile of the C-18W Reservoir site (Figure 5-4). Of the existing permits (Table 5-1), none were identified as having at least one well completed in the FAS within 1 mile of the 1054 C-18W Reservoir site. Groundwater withdrawals from the FAS are primarily used for public water supply 1055 by larger utilities such as the Town of Jupiter, Village of Tequesta, and Seacoast Utility Authority northeast 1056 1057 of the C-18W Reservoir site (Table 5-1). Some utilities also use FAS water for blending with SAS withdrawals. For example, Palm Beach County Water Utility Department has proposed FAS/SAS blending 1058 1059 in its recent permit modification (application 210924-3/permit 50-00135-W). Expanded use of brackish groundwater from the FAS for public water supply requires planning and wellfield management to prevent 1060 undesirable changes in water quality. In addition to public water supply, the FAS is used for some power 1061 generation activities in the vicinity of the project. The FPL West County Energy Center has three FAS wells 1062 1063 that are used as needed for cooling water.

1064 The SFWMD encourages water users to utilize the FAS as an alternative water supply source where 1065 possible. However, to protect the water stored in the upper FAS, the SFWMD will implement a new RAA rule and modify the criteria pertaining to existing legal users. The proposed rule will prohibit direct 1066 1067 withdrawals from the upper FAS within the RAA boundary. Consideration of withdrawals that induce seepage across the groundwater RAA boundary will be evaluated as described in Subsection 3.2.1.G of the 1068 Applicant's Handbook (SFWMD 2021b). There are no existing FAS users within the RAA boundary. Any 1069

1070 FAS users seeking to modify their consumptive use permit allocation will have to model the proposed use 1071 to determine if it will impact the area of protected water in the upper FAS.

1072 Future use of the FAS would require an applicant to provide reasonable assurances that the proposed 1073 withdrawal of water, together with other exempt or permitted uses within the cone of influence of the 1074 proposed withdrawal, will not result in interference with existing legal uses, pursuant to 1075 Section 373.223(1)(b), F.S. The definition of interference with an existing legal use is provided in 1076 Section 3.7.2 of the Applicant's Handbook (SFWMD 2021b). In regard to the C-18W Reservoir ASR waters, future requested allocations should not interfere with the ASR wells or result in 1 ft or more of 1077 1078 drawdown to the portion of the upper FAS that underlies the C-18W Reservoir groundwater buffer zone 1079 delineated in Figure 5-2. The groundwater buffer zone must be maintained to allow stored water to be 1080 recovered when needed for the benefit of the LRWRP. Any action causing the groundwater bubble to move away from the recovery zone or reducing the quality of recovered water would impact project water 1081 reserved for natural systems. It is proposed that, for an ASR system, interference includes the movement of 1082 1083 stored ASR waters away from the delineated project area by changing or accelerating the flow velocity or 1084 flow direction, or a change in the concentration of total dissolved solids.

The proposed Applicant's Handbook rules for the FAS do not increase water use permitting fees or 1085 regulation (e.g., additional licensure, continuing education requirements). Water use permit applications 1086 from the FAS already require staff time and specialized knowledge (e.g., legal, technical). The current rules 1087 1088 require existing and future FAS users to model proposed withdrawals to determine potential impacts to the FAS. See Section 3.1.2 of the Applicant's Handbook (SFWMD 2021b). Under the proposed rules, if the 1089 modeling results show interference or a cone of depression touching the delineated zone in Figure 5-2, 1090 1091 users/applicants will need to modify the proposed water allocation, which could include reducing the 1092 volume sought from the well or relocating the well.

- 1093 Due to high costs of constructing an FAS well and the treatment needed to make the water potable, domestic 1094 wells typically are drilled into the SAS (100 to 120 ft bls maximum compared to approximately 1,000 ft bls 1005 to much the LUEA). Therefore, the neuronegod rule to matter trutter in the unner EAS for the ASP multi-
- 1095 to reach the UFA). Therefore, the new proposed rule to protect water in the upper FAS for the ASR wells 1096 at the C-18W Reservoir site is not likely to affect any domestic self-supply water users in the region.
- 1097 Additionally, domestic SAS wells will not affect the ASR water protected in the upper FAS.

1098Table 5-1.Existing legal users and sources in the vicinity of the Loxahatchee River Watershed1099Restoration Project footprint. Note: primary source -1° ; secondary source -2° ; tertiary1100source -3° .

Permit	Permittee Name	SFWMD Canal	Lake	Other Off-site Surface Water	Surficial Aquifer System	Floridan Aquifer System	Public Water Supply Utility	Reclaimed Water	
Martin County Agricultural									
43-00436-W	Armstrong Property	Agricuit 1°	urai				1		
	Hobe Sound Farms	1	1°		2°				
	Jack Martin Farms/Shiloh Farms		1°		2°				
	Hobe Tree Farm		1		2 1°				
43 00043 W	Diversion & Im	noundm	ent Seco	ndary User	-			<u> </u>	
43-02339-W	Harmony Ranch	1°					1		
43-02339-W	The Burg Farm	1°							
43 02340 W			poundme	nt		<u> </u>			
43-00087-W	Box Ranch of Martin County D & I	1°							
	Hobe St Lucie Conservancy District	-	2°	1°	3°		<u> </u>		
10 00037 11		Golf Cou			J				
43-00138-W	Cypress Links Golf		1°		2°		2		
	Jonathans Landing at Old Trail		1°		2°				
	Jupiter Hills Club		-		1°				
	Riverbend Golf Club		1°		2°				
	Turtle Creek Club								
		Industr	rial		-				
43-00764-W	Girl Scout Camp Welaka				1°				
		Landsca	ape			1			
43-01726-W	Bridge Water Estates				1°		<u> </u>		
43-01072-W	Coastal Waste & Recycling of Martin				1°				
43-02790-W	Corner Pine Ranch				1°				
43-01822-W	County Line Park				1°				
43-02228-W	Daystar Storage				1°				
43-00679-W	Florida Power & Light - Martin County				1°				
43-01696-W	Gille Residence		1°		2°				
43-02485-W	Hair Designer				1°				
43-01760-W	Hemingway Estates				1°				
43-01371-W	Hobe Sound Commerce Lot No 9				1°				
43-02045-W	Island Country Estates HOA Inc				1°				
43-01805-W	Jupiter Equestrian Estates				1°				
43-01995-W	Jupiter Hills		1°		2°				
43-00722-W	Jupiter Hills Homeowners Association		1°		2°				
43-01414-W	Lot 23 Ranch Colony - Landscape Irrigation		1°		2°				
43-02984-W	Martin County Fire Rescue Station 36				1°				
43-00877-W	Nichols Sanitation Inc (Hobe Sound Site)		1°		2°				
43-01633-W	North Passage HOA				1°				
43-01890-W	Old Cypress				1°				

Permit	Permittee Name	SFWMD Canal	On-site Lake	Other Off-site Surface	Surficial Aquifer System	Floridan Aquifer System	Supply	Reclaimed Water
43-02680-W	Old Trail Entrance Feature Landscape Irrigation			Water	1°	0,000	Utility	
43-02042-W	Pennock Preserve				1°			
43-01905-W	Pennock Preserve PUD		1°		2°			
43-01179-W	Public Works Facility Irrigation Well				1°			
43-02410-W	Ranch Colony				1°			
43-01763-W	Ranch Colony Lot 16				1°			
43-01744-W	Ranch Colony Property Owners Association				1°			
43-02199-W	River Ridge – New Well				1°			
43-01372-W	Sharma Residence Ranch Colony Lot 1				1°			
43-02921-W	T Asplundh Project				1°			
43-02686-W	Tennis Court Irrigation				1°			
43-00813-W	Tequesta Park				1°			
43-00603-W	The Little Club Condominium Association Incorporated		1°		2°			
43-01602-W	The Prado				1°			
43-01444-W	Tranquility				1°			
43-02803-W	Turtle Creek Common Areas				1°			
43-02679-W	Turtle Creek East				1°			
43-01994-W	Turtle Creek Village POA				1°			
42.01070.14	Waters Edge Property Owners				1°			
43-01970-W	Association Phase Two				1			
43-01765-W	YZ Ranch		1°		2°			
		Livesto	ock	-	-	-	-	
43-02738-W	Armstrong Property				1°			
43-01599-W	Funny Farm		2°		1°			
43-02645-W	HB10E-004 - Cypress Creek				1°			
43-02378-W	Indiantown Property				1°			
43-01679-W	Kitchen Creek Ranch				1°			
43-02852-W	Mancils Cattle Grazing Lease				1°			
43-02919-W	Powerline Road				1°			
43-03067-W	SS Farms, LLC				1°			
		Nurse	ry					
43-02142-W	Alfred M Levy Nursery				1°			
43-02753-W	Jenkins Landscape		1°		2°			
43-02146-W	Toms Tropical Trees				1°			
	Put	olic Wate	r Supply					
43-01982-W	Bridge Water Estates				1°			
43-01745-W	Equestrian Camp Sites				1°			
43-02971-W	Fernlea Nursery				1°			
43-02732-W	Hummingbird Substation				1°			
43-00782-W	Jonathan Dickinson State Park - Trapper Nelson & Stop Camp				1°			
43-02256-W	Oblivious Land LLC Private Helistop				1°			
43-02017-W	Old Trail at Jonathans Landing				1°			

				Other			Public	
		SFWMD	On-site	Off-site	Surficial	Floridan		Reclaimed
Permit	Permittee Name	Canal	Lake	Surface	Aquifer	Aquifer	Supply	Water
		Carrai	20.00	Water	System	System	Utility	mater
43-00609-W	Payson Park Thoroughbred Training				1°			
	Center							
43-00066-W	South Martin Regional Utility				1°	2°		
43-01284-W	St Lucie Mobile Home Village				1°			
43-02101-W	State Road No 9 1-95 Weigh-in Motion Station				1°			
43-00498-W	Tanah Keeta Scout Reservation				1°			
	Pal	m Beach	County					
		Agricult	ural					
50-04659-W	Moules Nursery		1°					
50-08980-W	Riverbend Park				1°			
	Divers	ion & Im	poundme	ent				
50-00793-W	Lake Worth Drainage District	1°		2°				
50-01584-W	Town of Jupiter Recharge System	1°						
	•	Golf Co	urse				•	
50-00203-W	Breakers West Development		1°		2°			
50-00941-W	Eastpointe Country Club Irrigation		1°		3°		2°	
	System							
50-02831-W	Golf & Racquet Club at Eastpointe		1°		3°		2°	
50-02120-W	Ibis Golf and Country Club		1°		2°			
50-01906-W	Iron Horse Lake Wells				1°			
50-01905-W	Ironhorse Country Club Irrigation		1°					
50-00537-W	Mayacoo Lakes Country Club		1°		2°			
50-01443-W	Old Marsh Golf Club		1°		2°			
50-00617-W	PGA National Golf Club and Sports Center		1°		2°			
50-00223-W	Tequesta Country Club		1°		2°			3°
50-07881-W	The Resort at Jupiter Country Club		1°					2°
		Industr	rial				•	
50-01849-W	Jupiter Ready-Mix Concrete Plant				1°			
	Matheson Tri Gas West Palm Beach				1°			
50-05185-W	Pratt & Whitney, A Div. of Raytheon Tech Fire & Cooling	1°						
50-08888-W	Pratt & Whitney, A Div. of Raytheon Tech Aquifer Remediation				1°			
50-06015-W	Walgreens Distribution Center				1°			
		Landsca	ape				1	
50-07721-W	15835 Corp. Rd. L.L.C.		-		1°			
	Acreage Substations		2°	1°				
	Adult Quality Care		_	-	1°			
50-06316-W	All About Storage			ļ	1°			
	Alloy Cladding			1°	-			
	Alta Terrace-Phase Ii		1°	<u> </u>				
	Amoco Food Mart	ļ	-	ļ	1°			
50-02788-W					1 1°			
	Andros Isle Oakton Lakes		1°					
20 04142-00	A TOTOS ISIC OURLOIT LAKES		1					

Permit	Permittee Name	SFWMD Canal	On-site Lake	Other Off-site Surface Water	Surficial Aquifer System	Floridan Aquifer System	Public Water Supply Utility	Reclaimed Water
50-11742-W	Avenir Ph. 2 Spine Rd No. 2 Streetscape Common Irr.			1°				
50-11769-W	Avenir Pod-5			1°				
50-04494-W	Baywinds		1°		2°			
50-05628-W	Baywinds Rpd Pod F Lots 1-68		1°					
50-08880-W	Beacon Baptist Church		1°		2°			
50-11331-W	Bella Villaggio				1°			
50-05434-W	Bimini Twist Plaza				1°			
50-03597-W	Breakers Pointe Lake		1°					
50-09266-W	Breakers West Association				1°			
50-06192-W	Briggs Equipment				1°			
50-11905-W	Calvary Church of Jupiter				1°			
50-02314-W	Caribbean Villas Apartments				1°			
50-05727-W	Chase Bank				1°			
50-04336-W	Church of God of Prophecy				1°			
50-06713-W	Cobblestone Village			1°				
50-05757-W	Costco Wholesale of West Palm Beach		1°		2°			
50-07883-W	Cvt Properties LLC			1°				
50-03735-W	Devonshire at PGA National		1°					
50-10422-W	Discovery Village at Palm Beach Gardens				1°			
50-05200-W	Donald Ross Land Owners Association				1°			
50-05618-W	Donald Ross Road Beautification				1°			
50-11301-W	Dunbar Woods		1°		2°			
50-08766-W	Dunkin Donuts)	1°			
50-03282-W	Eastpointe Homeowners Association		1°		2°			
50-05598-W	Eckerd Drugs 31				1°			
50-03122-W	Elementary School E		1°					
50-11938-W	FPL Avenir Substation				1°			
	FAS Well Irrigation (Town of Jupiter)				1°			
50-08213-W	Fimco Manufacturing Inc				1°			
50-08830-W	First Park South Florida-Entry Irrigation				1°			
50-03288-W	Flagler Manor				1°			
50-05615-W	Florida Power and Light Ryder Substation			1°	2°			
50-08576-W	Fox Parcel 4c				1°			
50-08776-W	Foxhall Homeowners Association				1°			
50-06792-W	Golden Corral				1°			
50-10667-W	Gramercy Park				1°			
50-12022-W	Ground F X Equipment and Hauling				1°			
50-06060-W	Hamilton Bay Recreation Center				1°			
50-09892-W	Haverhill Affordable Housing L T D				1°			
50-11967-W	Homesafe				1°			
50-07966-W	IbisIsle		1°					
50-07991-W	Ibis Lakes Homeowners Association Inc		1°					
50-09050-W	Ibis Property Owners Association		1°		2°			

Permit	Permittee Name	SFWMD Canal	On-site Lake	Other Off-site Surface Water	Surficial Aquifer System	Floridan Aquifer System	Public Water Supply Utility	Reclaimed Water
50-01664-W	Irrigation (Pratt & Whitney, A Div. of Raytheon Tech Corp)		1°					
50-09403-W	Jupiter 7th Day Adventist Church		1°		2°			
50-07320-W	Jupiter Country Club		1°					2°
50-07348-W	Jupiter Country Club				1°			
50-10557-W	Jupiter/Palm Beach RV Motorcoach Resort		1°		2°			
50-02315-W	Landscape Irrigation for Administration Building				1°			
50-07093-W	Loxahatchee Reserve		1°					
50-07356-W	Mirasol Irrigation System		2°	1°			3°	
50-06863-W	New Frito-Lay DC				1°			
50-03139-W	North Palm Beach County Aviation Airport				1°			
50-05331-W	North River Plantation		1°		2°			
50-03247-W	Northlake Boulevard Landscape Improvements			1°				
50-09128-W	Oceanside Masonary				1°			
50-06494-W	PDD BE Group Irrigation				1°			
50-07503-W	PM Group				1°			
50-06202-W	Palazzo Grande				1°			
50-06069-W	Palisades PUD		1°					
50-08788-W	Palm Beach County Fire Station No. 14				1°			
50-08991-W	Palm Beach Park of Commerce Lot 35G				1°			
50-11899-W	Palm Beach Park of Commerce Parcel 7				1°			
50-12117-W	Palm Coast Sales				1°			
50-11954-W	Park of Commerce - Building 26				1°			
50-11935-W	Park of Commerce - Project Energy				1°			
50-06257-W	Parkwood Estates PUD				1°			
50-07161-W	Portosol		1°					
50-08943-W	Portosol Okeechobee Blvd Median				1°			
50-08873-W	Precision Contracting Services				1°			
50-06373-W	Premier Park of Commerce		1°					
50-11281-W	Project Beach Ball		2°	1°				
50-04161-W	Publix Shoppes At Ibis 651				1°			
50-02238-W	R and M Management Co LLC				1°			
50-06405-W	Riverside Oaks				1°			
50-03425-W	Riverwalk		1°		2°			
50-03454-W	Royal Palm Beach High School				1°			
	S & K Sales Office				1°			
50-06254-W	Shirley Investment Properties				1°			
50-10724-W	Shoppes At Andros Isle Publix No 0653				1°			
50-10187-W	Sierra Square Irrigation Well				1°			
50-10916-W	Sikorsky D F C		1°					
50-09162-W	Sikorsky Sloped Landing Area		1°					
50-09162-W	Sikorsky Sloped Landing Area		1°					

Permit	Permittee Name	SFWMD Canal	On-site Lake	Other Off-site Surface Water	Surficial Aquifer System	Floridan Aquifer System	Public Water Supply Utility	Reclaimed Water
50-11672-W	Sisson				1°			
50-10703-W	Sonoma Isles		1°					
50-05642-W	South Florida Donuts				1°			
	SR 704 Okeechobee Blvd Beautification				1°			
50-10261-W	State Road 7 - Irrigation Conversion				1°			
50-06518-W	Suntrust Bank at Baywinds Commercial				1°			
50-06300-W	Super Target at Royal Palm Beach		1°					
50-06223-W	T.M. Russell Inc				1°			
50-06947-W	Tangelo Substation				1°			
50-07757-W	TDSI West Palm		1°					
50-09902-W	The Big Green Egg Building				1°			
50-04642-W	The Reserve at Ibis			1°				
50-10578-W	Thousand Pines				1°			
50-05847-W	Tribute Boats	Í			1°			
50-05442-W	Village Shoppes LLC				1°			
50-07504-W	Walgreens Distribution Center				1°			
50-06496-W	West Palm Commerce Park		1°					
50-05706-W	West Palm Commerce Park and Haverhill Commerce Park		1°		2°			
50-06889-W	Western Repump				1°			
		Livesto	ock					
50-09293-W	Riverbend Park- Equestrian				1°			
50-09781-W	Rocky Pines Rd				1°			
		Nurse	ry					
50-08594-W	Hammock Tropical Garden			1°				
50-11658-W	Ibis Nursery				1°			
50-04449-W	Lidonni Nursery and Landscape		1°		1°			
50-09747-W	Terracon Nursery Tree Farm				1°			
50-08340-W	The Bushel Stop				1°			
	·	olic Wate	r Supply				I	
50-09534-W	Bushel Stop				1°			
50-02825-W	Church 12265 Indiantown Rd Jupiter Farms		1°		2°			
50-00615-W	City of West Palm Beach Public Utilities	3°		1°		2°		
50-02654-W	Everglades Youth Camp	-			1°			
50-09243-W	Firestation 14				1°			
50-10610-W	Jupiter/Palm Beach RV Motorcoach Resort				1°			
50-06546-W	Palm Beach County Research Park Temp Construction				1°			
50-11198-W	Palm Beach County Shooting Sports Park				1°			
50-00135-W	Palm Beach County Water Utilities Department				1°			
50-00460-W	Riviera Beach Public Water Supply				1°			
50-07662-W	Sandhill Crane Access Park				1°			
50-00365-W	Seacoast Utility Authority				1°	2°		

Permit	Permittee Name	SFWMD Canal	On-site Lake	Other Off-site Surface Water	Surficial Aquifer System	Floridan Aquifer System	Public Water Supply Utility	Reclaimed Water
50-05234-W	Storage Facility at J W Corbett Preserve				1°			
50-00010-W	Town of Jupiter Water Utilities				2°	1°		
50-00046-W	Village of Tequesta - Public Water Supply				2°	1°		
50-00046-W	Village of Tequesta - Public Water Supply				2°	1°		

1102 **LITERATURE CITED**

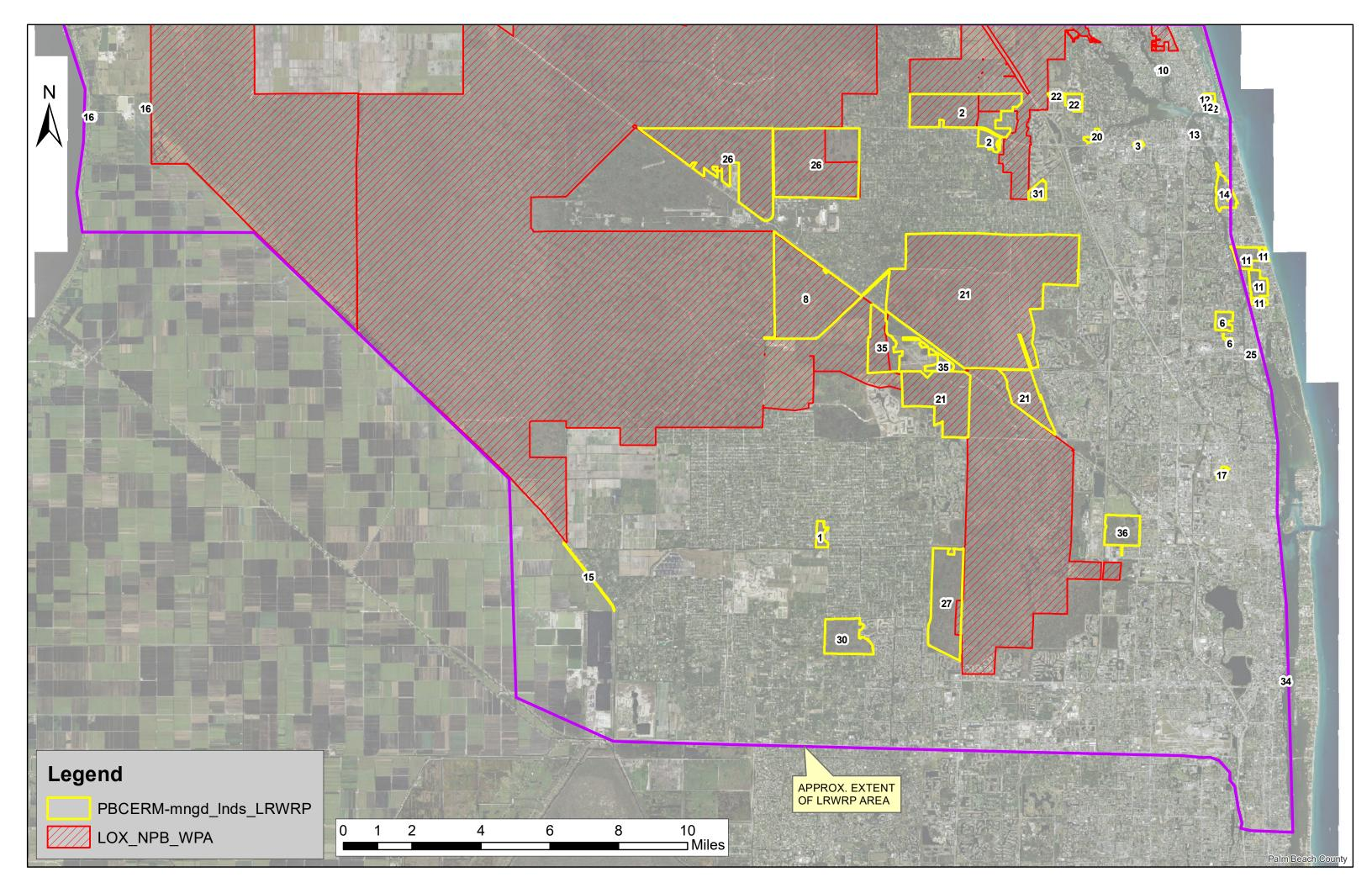
- Anderson, S. 2008. *Hydrogeologic Investigation of the Floridan Aquifer System L-8 (PBF-15) Palm Beach County, Florida*. Technical Publication WS-25. South Florida Water Management District, West
 Palm Beach, FL.
- 1106 CH2M HILL. 1985. Engineering Report Drilling and Testing of the Deep Injection Well and Monitoring
 1107 Well. Pratt & Whitney Wastewater Treatment Plant.
- 1108 CH2M HILL. 1988. Engineering Report Drilling and Testing of the Deep Injection Well and Monitoring
 1109 Well at the Village of Royal Palm Beach. Prepared for Craig A. Smith & Associates.
- 1110 CH2M HILL. 1989. Engineering Report Drilling and Testing of the Deep Injection Well and Monitoring
 1111 Well. Seacoast Utility Authority.
- 1112 CH2M HILL. 1998. Construction and testing of the aquifer storage and recovery facility at the West Palm
 1113 Beach Water Treatment Plant. Engineering report prepared for the City of West Palm Beach,
 1114 Florida, pp. 1-1 to 7-1. 15 apps.
- Christensen, R.F. 1965. An ichthyological survey of Jupiter Inlet and Loxahatchee River, Florida. Ph.D.
 dissertation, Florida State University, Tallahassee, FL.
- 1117 Geraghty & Miller. 1986. Engineering Report Construction and Testing of an Injection Well. Acme
 1118 Improvement District, Palm Beach County, Florida.
- Geraghty & Miller. 1987. Engineering Report Construction and Testing of Injection Well No. 6. City of
 West Palm Beach, FL.
- Hantush, M.S. and C.E. Jacob. 1955. *Non-steady radial flow in an infinite leaky aquifer*. Transactions of
 the American Geophysical Union 36(1):95-100.
- Missimer & Associates, Inc. 1993. United States Sugar Corporation ASR Test Well Construction Report.
 ViroGroup, Inc./Missimer Division, Cape Coral, FL. Project Number 01-00437.00. Submitted to
 South Florida Water Management District, West Palm Beach, FL.
- McVoy, C., W.P. Said, J. Obeysekera, J.A. VanArman, and T.W. Dreschel. 2011. Landscapes and hydrology of the predrainage Everglades. University of Florida, Gainesville, FL. 342 pp.
- Meyer, F. 1989. *Hydrogeology, Ground-Water movement, and Subsurface Storage in the Floridan Aquifer System in Southern Florida.* United States Geological Survey Professional Paper 1403-B.
- Miller, J. 1986. Hydrogeologic framework of the Floridan aquifer system in Florida and in parts of Georgia, Alabama, and South Carolina. United States Geological Survey Professional Paper 1403-B.
- Miller, J.A. 1990. Ground water atlas of the United States: Alabama, Florida, Georgia, and South
 Carolina. HA 730-G. United States Geological Survey, Reston, VA.

- Murray, E., J. Cushing, L. Wainger, and D.J. Tazik. 2013. Incorporating ecosystem goods and services in environmental planning – definitions, classification and operational approaches. ERDC TN-EMRRP-ER-18. United States Army Engineer Research and Development Center, Vicksburg, MS. 24 pp. July 2013.
- Palappert, J.J. 1977. *Report of freshwater injection-recovery study, Palm Beach County*. Florida
 Department of Natural Resources, Tallahassee, FL.
- Reese, R. and E. Richardson. 2008. Synthesis of the Hydrogeologic Framework of the Floridan Aquifer
 System and Delineation of a Major Avon Park Permeable Zone in Central and Southern Florida.
 United States Geological Survey Scientific Investigation Report 2007-5207.
- SFWMD. 2006. *Restoration Plan for the Northwest Fork of the Loxahatchee River*. South Florida Water
 Management District, West Palm Beach, FL.
- SFWMD. 2018. 2018 Lower East Coast Water Supply Plan Update. South Florida Water Management
 District, West Palm Beach, FL.
- SFWMD. 2019. Central and Southern Florida Project. Comprehensive Everglades Restoration Plan.
 Loxahatchee River Watershed Restoration Project. State Compliance Report. May 2019. South
 Florida Water Management District, West Palm Beach, FL.
- SFWMD. 2021a. South Florida Water Management District 2021-2026 Strategic Plan. South Florida
 Water Management District, West Palm Beach, FL.
- SFWMD. 2021b. Applicant's Handbook for Water Use Permit Applications within the South Florida Water
 Management District. South Florida Water Management District, West Palm Beach, FL.
 https://www.sfwmd.gov/sites/default/files/default_images/Applicants%20Handbook%202021.pdf
- SFWMD. 2021c. Support Document for the 2021-2024 Water Supply Plan Updates. South Florida Water
 Management District, West Palm Beach, FL.
- 1158 https://www.sfwmd.gov/sites/default/files/2021 SupportDocument final.pdf.
- SFWMD and USACE. 2013. Central and Southern Florida Project Comprehensive Everglades Restoration
 Plan Aquifer Storage and Recovery Pilot Project Final Technical Data Report. South Florida
 Water Management District, West Palm Beach, FL, and United States Army Corps of Engineers,
 Jacksonville, FL. December 2013.
- 1163 https://www.sfwmd.gov/sites/default/files/documents/Main%20Report Final 2013.pdf.
- 1164 Strack, O.D. 1989. *Groundwater Mechanics*. Prentice Hall, Englewood Cliffs, NJ.
- Theis, C.V. 1935. The relation between the lowering of the piezometric surface and the rate and duration
 of discharge of a well using ground-water storage. Transactions of the American Geophysical
 Union 16(2):519-524.
- USACE. 2020. Loxahatchee River Watershed Restoration Project Final Integrated Project Implementation Report and Environmental Impact Statement. United States Army Corps of Engineers, Jacksonville
 District. 292 pp.

- 1171 USACE. 2021. South Florida Ecosystem Restoration Central and Southern Florida Comprehensive Everglades Restoration Plan Integrated Delivery Schedule 2021 Update. Working Draft. Accessed November 2021 from <u>https://www.saj.usace.army.mil/Missions/Environmental/Ecosystem-</u> 1174 <u>Restoration/Integrated-Delivery-Schedule/</u>.
- USACE and United States Department of the Interior. 2020. 2015-2020 Momentum: Report to Congress.
 Comprehensive Everglades Restoration Plan. Central and Southern Florida Project. 144 pp.
- 1176Comprehensive Everglades Re1177Accessed October 2021 from
- 1178 https://usace.contentdm.oclc.org/utils/getfile/collection/p16021coll11/id/4924.
- 1179 Warner, D.L. and J.H. Lehr. 1981. Subsurface Wastewater Injection. Premier Press. Berkeley, CA.

Attachment 3

Map of the SFWMD-proposed North Palm Beach County/Loxahatchee River Watershed Water Body boundaries along with boundaries of Palm Beach County Natural Areas



PALM BEACH COUNTY NATURAL AREAS PROGRAM STATUS Updated November 23, 2021

Lands Owned/Managed by ERM (31,659 acres)

- 1 Acreage Pines 124 acres
- 2 Cypress Creek 2,044 acres¹
- 3 Delaware Scrub 19 acres (includes 3 acres of mangroves leased from state)
- 4 Delray Oaks 25 acres
- 5 East Conservation Area 216 acres
- Frenchman's Forest 174 acres (includes Prosperity Oaks and 2.2 acres along N and E sides managed by ERM, and 1.6 acres along north edge of Cabana Colony canal)
- 7 High Ridge Scrub 39 acres
- 8 Hungryland Slough 3,047 acres²
- 9 Hypoluxo Scrub 99 acres (includes retention area and abandoned right of way managed by ERM)
- 10 Jackson Riverfront Pines 3 acres
- 11 Juno Dunes 569 acres
- 12 Jupiter Inlet 78 acres
- 13 Jupiter Mangroves 1 acre
- 14 Jupiter Ridge 269 acres
- 15 J.W. Corbett/Lox. Refuge Connector 3 acres
- 16 Lake Okeechobee Connector 8 acres
- 17 Lake Park Scrub 55 acres
- 18 Lantana Scrub 33 acres
- 19 Leon M. Weekes Envl. Preserve 12 acres
- 20 Limestone Creek 52 acres (includes 29.3 acres along C-18 Canal managed by ERM)

SITES OWNED OR MANAGED BY PBC ERM

- 21 Loxahatchee Slough 13,010 acres
 (includes 257 acres leased from SFWMD + 3 acres leased from TIITF)
- 22 North Jupiter Flatwoods 163 acres (includes 3.0-acre P&V right of way, 5.9acre connector in Martin County and 9.3acre Jupiter Cypress Preserve managed by ERM)
- 23 North Ocean Ridge Mangroves 20 acres
- 24 Ocean Ridge 27 acres (includes 12.3 acres owned by Town)
- 25 Pawpaw 3 acres
- 26 Pine Glades 6,689 acres (includes 273 acres in Palm Beach Heights)
- 27 Pond Cypress 1,824 acres
- 28 Pondhawk 79 acres
- 29 Rosemary Scrub 14 acres
- 30 Royal Palm Beach Pines 772 acres
- 31 Sandhill Crane Wetlands (formerly C-18 Triangle) – 138 acres
- 32 Seacrest Scrub -54 acres
- 33 Snook Islands 118 acres
- 34 South Cove 5 acres
- 35 Sweetbay 1,094 acres
- Winding Waters 562 acres (includes 14 acres within the Turnpike right of way that are managed by ERM)
- 37 Yamato Scrub 217 acres
- Acreage shown includes all lands managed by ERM. This number does not include the 42 acres located south of the C-2 Canal and existing lake that the Parks Department manages.
- ² Includes 48.37 acres in Unit 11 and 23.0 acres in RPB Colony reserved for proposed road right-of-way along western boundary of natural area.

Natural Areas with Public Use Facilities (26)

Acreage Pines, Cypress Creek, Delaware Scrub, Delray Oaks, Frenchman's Forest, High Ridge Scrub, Hungryland Slough, Hypoluxo Scrub, Jackson Riverfront Pines, Juno Dunes, Jupiter Inlet Lighthouse Outstanding, Jupiter Ridge, Lake Okeechobee Scenic Trail trailhead, Leon M. Weekes, Limestone Creek, Loxahatchee Slough, North Jupiter Flatwoods, Ocean Ridge, Pine Glades, Pondhawk, Rosemary Scrub, Royal Palm Beach Pines, Seacrest Scrub, Snook Islands, South Cove, Sweetbay, Winding Waters and Yamato Scrub