Board of County Commissioners

Jeff Koons, Chairman
Burt Aaronson, Vice Chairman
Karen Marcus
Shelley Vana
Steven Abrams
Jess Santamaria
Priscilla A. Taylor

1 2 3

4

5 6

7

8

9 10

11

12

13

14

15

16

17

18

19

20

21

22

23

24

25

26

27 28

29 30

31

32 33

34

35

36 37

38 39 40

41

42 43

44

45

46 47

48

49

50

51

52

53 54

55 56 57

58

59

60

61

62

63 64



County Administrator Robert Weisman

Department of Planning, Zoning & Building 2300 North Jog Road West Palm Beach, FL 33411

Phone: 561-233-5200 Fax: 561-233-5165

REQUEST FOR PERMISSION TO ADVERTISE – UNIFIED LAND DEVELOPMENT CODE (ULDC) AMENDMENT ROUND 2009-01

Summary: The proposed ordinances will account for minor revisions, scrivener's errors, and omitted text from the Unified Land Development Code (ULDC), as well as several specific amendments, including:

- Ordinance TitleExhibit A
- □ Exhibit A Article 1 General Provisions
- □ Exhibit B Article 2 Development Review Process
- □ Exhibit C Article 3 Overlays & Zoning Districts
- □ Exhibit D Article 4 Use Regulations
- □ Exhibit E Article 5 Supplementary Standards
- □ Exhibit F Article 7 Landscaping
- □ Exhibit G Article 8 Signage
- □ Exhibit H Article 14 Environmental Standards
- □ Exhibit I Article 17 Decision Making Bodies
- □ Exhibit J Adult Entertainment
- □ Exhibit K Architectural Guidelines
- □ Exhibit L Homeless Resource Centers
- □ Exhibit M Manatee Protection Plan
- Exhibit N Renewable EnergyExhibit O Traffic Performance Standards
- □ Exhibit P Affordable Housing Program

BACKGROUND: The proposed code amendments were submitted for review to the Land Development Regulation Advisory Board (LDRAB) on March 25, 2009, May 27, 2009, June 24. 2009, and July 22, 2009; and, the Land Development Regulation Commission (LDRC) on July 22, 2009. All proposed ULDC amendments were found to be consistent with the Plan.

MOTION: Staff recommends a motion to approve on preliminary reading and advertise for First Reading on September 24, 2009 at 9:30 A.M.: AN ORDINANCE OF THE BOARD OF COUNTY COMMISSIONERS OF PALM BEACH COUNTY, FLORIDA, AMENDING THE UNIFIED LAND DEVELOPMENT CODE, ORDINANCE 03-067, AS AMENDED, AS FOLLOWS: ARTICLE 1 - GENERAL PROVISIONS; CHAPTER C, RULES OF CONSTRUCTION AND MEASUREMENT; CHAPTER G, EMINENT DOMAIN; CHAPTER I, DEFINITIONS AND ACRONYMS; ARTICLE 2 - DEVELOPMENT REVIEW PROCESS; CHAPTER A, GENERAL; CHAPTER B, PUBLIC HEARING PROCEDURES; CHAPTER C, FUTURE LAND USE PLAN AMENDMENTS; CHAPTER D, ADMINISTRATIVE PROCESS; CHAPTER E, MONITORING; ARTICLE 3 - OVERLAYS AND ZONING DISTRICTS; CHAPTER B, OVERLAYS; CHAPTER D, PROPERTY DEVELOPMENT REGULATIONS; CHAPTER E, PLANNED DEVELOPMENT DISTRICTS (PDDS); CHAPTER F, TRADITIONAL DEVELOPMENT DISTRICTS; ARTICLE 4 **REGULATIONS**; CHAPTER A, USE CLASSIFICATION; CHAPTER SUPPLEMENTARY USE STANDARDS; CHAPTER C, COMMERCIAL COMMUNICATION TOWER; ARTICLE 5, SUPPLEMENTARY STANDARDS; CHAPTER B, ACCESSORY AND TEMPORARY USES; CHAPTER C, DESIGN STANDARDS; CHAPTER E, PERFORMANCE STANDARDS; CHAPTER F, LEGAL DOCUMENTS; CHAPTER G, DENSITY BONUS ARTICLE 6 - PARKING; CHAPTER A, PARKING; PROGRAMS: ARTICLE 7 -LANDSCAPING; CHAPTER A, GENERAL; CHAPTER B, TYPES OF PLANS; CHAPTER C, MGTS TIER COMPLIANCE; CHAPTER E, INSTALLATION, MAINTENANCE, PRUNING AND IRRIGATION; CHAPTER F, PERIMETER BUFFER LANDSCAPE REQUIREMENTS; CHAPTER H, ENFORCEMENT; ARTICLE 8 - SIGNAGE; CHAPTER E, PROCEDURES FOR SIGNAGE; CHAPTER F, GENERAL PROVISIONS FOR SIGNAGE TYPES; CHAPTER G, STANDARDS FOR SPECIFIC SIGN TYPES; ARTICLE 12 - TRAFFIC PERFORMANCE STANDARDS; CHAPTER B, STANDARD; CHAPTER C, TRAFFIC IMPACT STUDIES; TRANSPORTATION CONCURRENCY CHAPTER K, CHAPTER D, PROCEDURE; EXCEPTION AREAS; CHAPTER L, TRANSPORTATION CONCURRENCY EXEMPTION FOR PROJECTS THAT PROMOTE PUBLIC TRANSPORTATION; CHAPTER M, FIVE YEAR ROAD PROGRAM; ARTICLE 14 - ENVIRONMENTAL STANDARDS; CHAPTER A, SEA TURTLE PROTECTION AND SAND PRESERVATION; CHAPTER C, VEGETATION PRESERVATION AND PROTECTION; CHAPTER D, PROHIBITED INVASIVE NON-NATIVE VEGETATION REMOVAL ORDINANCE; ARTICLE 17 - DECISION MAKING BODIES; CHAPTER A, BOARD

OF COUNTY COMMISSIONERS; CHAPTER B, GENERAL PROVISIONS; CHAPTER C, APPOINTED BODIES; PROVIDING FOR: INTERPRETATION OF CAPTIONS; REPEAL OF LAWS IN CONFLICT; SEVERABILITY; A SAVINGS CLAUSE; INCLUSION IN THE UNIFIED LAND DEVELOPMENT CODE; AND AN EFFECTIVE DATE.

U:\Zoning\CODEREV\2009\BCC Hearings\2009-01 Round\1 RPA 8-27\2 Agenda Cover Sheet.docx

6

7

8

9

10

11

12

13

14 15

16

17

18

19 20

212223

24

25

26 27

28

29

30

31 32

33 34

35

36

37

AN ORDINANCE OF THE BOARD OF COUNTY COMMISSIONERS OF PALM BEACH COUNTY, FLORIDA, AMENDING THE UNIFIED LAND DEVELOPMENT CODE, ORDINANCE 03-067, AS AMENDED, AS FOLLOWS: ARTICLE 1 - GENERAL PROVISIONS; CHAPTER C, CONSTRUCTION AND MEASUREMENT; CHAPTER G, RULES OF DOMAIN; CHAPTER I, DEFINITIONS AND ACRONYMS; ARTICLE 2 - DEVELOPMENT PROCESS; CHAPTER A, GENERAL; CHAPTER B, **PUBLIC** PROCEDURES; CHAPTER C, FUTURE LAND USE PLAN AMENDMENTS; CHAPTER D, ADMINISTRATIVE PROCESS; CHAPTER E, MONITORING; ARTICLE 3 - OVERLAYS AND ZONING DISTRICTS; CHAPTER B, OVERLAYS; CHAPTER D, PROPERTY DEVELOPMENT REGULATIONS; CHAPTER E, PLANNED DEVELOPMENT DISTRICTS (PDDS); CHAPTER F, TRADITIONAL DEVELOPMENT DISTRICTS; ARTICLE 4 - USE REGULATIONS; CHAPTER A, USE CLASSIFICATION; CHAPTER B, SUPPLEMENTARY USE STANDARDS; CHAPTER COMMERCIAL COMMUNICATION TOWER; ARTICLE 5, SUPPLEMENTARY STANDARDS; CHAPTER B, ACCESSORY AND TEMPORARY USES; CHAPTER C, DESIGN STANDARDS; CHAPTER E, PERFORMANCE STANDARDS; CHAPTER F, DOCUMENTS; CHAPTER G, DENSITY BONUS PROGRAMS; ARTICLE 6 - PARKING; CHAPTER A, PARKING; ARTICLE 7 - LANDSCAPING; CHAPTER A, GENERAL; CHAPTER B, TYPES OF PLANS; CHAPTER C, MGTS TIER COMPLIANCE; CHAPTER E, INSTALLATION, MAINTENANCE, PRUNING AND IRRIGATION; CHAPTER F, PERIMETER BUFFER LANDSCAPE REQUIREMENTS; CHAPTER H, ENFORCEMENT; ARTICLE 8 -SIGNAGE; CHAPTER E, PROCEDURES FOR SIGNAGE; CHAPTER F, GENERAL PROVISIONS FOR SIGNAGE TYPES; CHAPTER G, STANDARDS FOR SPECIFIC SIGN TYPES; ARTICLE 12 - TRAFFIC PERFORMANCE STANDARDS; CHAPTER B, STANDARD; CHAPTER C, TRAFFIC IMPACT STUDIES; CHAPTER D, PROCEDURE; CHAPTER K, TRANSPORTATION CONCURRENCY **EXCEPTION** AREAS; **CHAPTER** TRANSPORTATION CONCURRENCY EXEMPTION FOR PROJECTS THAT PROMOTE PUBLIC TRANSPORTATION; CHAPTER M, FIVE YEAR ROAD PROGRAM ARTICLE 14 -ENVIRONMENTAL STANDARDS; CHAPTER A, SEA TURTLE PROTECTION AND SAND PRESERVATION; CHAPTER C, VEGETATION PRESERVATION AND PROTECTION; CHAPTER D, PROHIBITED INVASIVE NON-NATIVE VEGETATION REMOVAL ORDINANCE; ARTICLE 17 - DECISION MAKING BODIES; CHAPTER A, BOARD OF COUNTY COMMISSIONERS; CHAPTER B, GENERAL PROVISIONS; CHAPTER C, APPOINTED BODIES; PROVIDING FOR: INTERPRETATION OF CAPTIONS; REPEAL OF LAWS IN CONFLICT; SEVERABILITY; A SAVINGS CLAUSE; INCLUSION IN THE UNIFIED LAND DEVELOPMENT CODE; AND AN EFFECTIVE DATE.

38 39 40

41

42

46

47

48

49

50

51

52

53

54

WHEREAS, Section 163.3202, Florida Statutes, mandates the County compile Land Development Regulations consistent with its Comprehensive Plan into a single Land Development Code; and

WHEREAS, pursuant to this statute the Palm Beach County Board of County
Commissioners (BCC) adopted the Unified Land Development Code (ULDC), Ordinance 2003067, as amended from time to time; and

WHEREAS, the Unified Land Development Code includes supplementary land use standards regulating adult entertainment establishments based on evidence and testimony documenting the secondary effects of such establishments; and

WHEREAS, since the BCC originally adopted the supplementary land use standards regulating adult entertainment establishments, additional testimony and evidence has been made available to the BCC; and

WHEREAS, based in part on this additional testimony and evidence, the BCC desires to readopt and amend the supplementary land use standards regulating adult entertainment establishments; and

| 1 | WHEREAS, the evidence and testimony documenting secondary effects of adult |
|--|--|
| 2 | entertainment establishments provides justification for the continued prohibition of adult |
| 3 | entertainment establishments within the Palm Beach International Airport Overlay and the |
| 4 | Westgate Community Redevelopment Agency Overlay; and |
| 5 | WHEREAS, the BCC desires to further amend the ULDC, based upon public |
| 6 | participation and advice from the Palm Beach County Land Development Regulation Advisory |
| 7 | Board; and |
| 8 | WHEREAS, the BCC has determined that the proposed amendments further a |
| 9 | legitimate public purpose; and |
| 10 | WHEREAS, the Land Development Regulation Commission has found these |
| 11 | amendments to the ULDC to be consistent with the Palm Beach County Comprehensive Plan; |
| 12 | and |
| 13 | WHEREAS, the BCC hereby elects to conduct its public hearings on this Ordinance at |
| 14 | 9:30 a.m.; and |
| 15 | WHEREAS, the BCC has conducted public hearings to consider these amendments to |
| 16 | the ULDC in a manner consistent with the requirements set forth in Section 125.66, Florida |
| 17 | Statutes. |
| 18 | |
| | NOW THEREFORE DE IT ORDANIES BY THE BOARD OF COUNTY COMMISSIONEDS OF |
| 19 | NOW, THEREFORE, BE IT ORDAINED BY THE BOARD OF COUNTY COMMISSIONERS OF |
| 19 20 | PALM BEACH COUNTY, FLORIDA, as follows: |
| | |
| 20 | |
| 20 21 | PALM BEACH COUNTY, FLORIDA, as follows: |
| 20 21 22 | PALM BEACH COUNTY, FLORIDA, as follows: Section 1. Adoption |
| 20212223 | PALM BEACH COUNTY, FLORIDA, as follows: Section 1. Adoption The amendments set forth in Exhibits A, B, C, D, E, F, G, H, I, J, K, L, M, N, O and P, |
| 2021222324 | PALM BEACH COUNTY, FLORIDA, as follows: Section 1. Adoption The amendments set forth in Exhibits A, B, C, D, E, F, G, H, I, J, K, L, M, N, O and P, attached hereto and made a part hereof, are hereby adopted. |
| 202122232425 | PALM BEACH COUNTY, FLORIDA, as follows: Section 1. Adoption The amendments set forth in Exhibits A, B, C, D, E, F, G, H, I, J, K, L, M, N, O and P, attached hereto and made a part hereof, are hereby adopted. Section 2. Interpretation of Captions |
| 20212223242526 | PALM BEACH COUNTY, FLORIDA, as follows: Section 1. Adoption The amendments set forth in Exhibits A, B, C, D, E, F, G, H, I, J, K, L, M, N, O and P, attached hereto and made a part hereof, are hereby adopted. Section 2. Interpretation of Captions All headings of articles, sections, paragraphs, and sub-paragraphs used in this |
| 20 21 22 23 24 25 26 27 | PALM BEACH COUNTY, FLORIDA, as follows: Section 1. Adoption The amendments set forth in Exhibits A, B, C, D, E, F, G, H, I, J, K, L, M, N, O and P, attached hereto and made a part hereof, are hereby adopted. Section 2. Interpretation of Captions All headings of articles, sections, paragraphs, and sub-paragraphs used in this Ordinance are intended for the convenience of usage only and have no effect on interpretation. |
| 20 21 22 23 24 25 26 27 28 | PALM BEACH COUNTY, FLORIDA, as follows: Section 1. Adoption The amendments set forth in Exhibits A, B, C, D, E, F, G, H, I, J, K, L, M, N, O and P, attached hereto and made a part hereof, are hereby adopted. Section 2. Interpretation of Captions All headings of articles, sections, paragraphs, and sub-paragraphs used in this Ordinance are intended for the convenience of usage only and have no effect on interpretation. Section 3. Providing for Repeal of Laws in Conflict |
| 20 21 22 23 24 25 26 27 28 29 | Section 1. Adoption The amendments set forth in Exhibits A, B, C, D, E, F, G, H, I, J, K, L, M, N, O and P, attached hereto and made a part hereof, are hereby adopted. Section 2. Interpretation of Captions All headings of articles, sections, paragraphs, and sub-paragraphs used in this Ordinance are intended for the convenience of usage only and have no effect on interpretation. Section 3. Providing for Repeal of Laws in Conflict All local laws and ordinances in conflict with any provisions of this Ordinance are hereby |
| 20 21 22 23 24 25 26 27 28 29 30 | Section 1. Adoption The amendments set forth in Exhibits A, B, C, D, E, F, G, H, I, J, K, L, M, N, O and P, attached hereto and made a part hereof, are hereby adopted. Section 2. Interpretation of Captions All headings of articles, sections, paragraphs, and sub-paragraphs used in this Ordinance are intended for the convenience of usage only and have no effect on interpretation. Section 3. Providing for Repeal of Laws in Conflict All local laws and ordinances in conflict with any provisions of this Ordinance are hereby repealed to the extent of such conflict. |
| 20 21 22 23 24 25 26 27 28 29 30 31 | Section 1. Adoption The amendments set forth in Exhibits A, B, C, D, E, F, G, H, I, J, K, L, M, N, O and P, attached hereto and made a part hereof, are hereby adopted. Section 2. Interpretation of Captions All headings of articles, sections, paragraphs, and sub-paragraphs used in this Ordinance are intended for the convenience of usage only and have no effect on interpretation. Section 3. Providing for Repeal of Laws in Conflict All local laws and ordinances in conflict with any provisions of this Ordinance are hereby repealed to the extent of such conflict. Section 4. Severability |
| 20 21 22 23 24 25 26 27 28 29 30 31 32 | Section 1. Adoption The amendments set forth in Exhibits A, B, C, D, E, F, G, H, I, J, K, L, M, N, O and P, attached hereto and made a part hereof, are hereby adopted. Section 2. Interpretation of Captions All headings of articles, sections, paragraphs, and sub-paragraphs used in this Ordinance are intended for the convenience of usage only and have no effect on interpretation. Section 3. Providing for Repeal of Laws in Conflict All local laws and ordinances in conflict with any provisions of this Ordinance are hereby repealed to the extent of such conflict. Section 4. Severability If any section, paragraph, sentence, clause, phrase, word, map, diagram, or any other |
| 20 21 22 23 24 25 26 27 28 29 30 31 32 33 | Section 1. Adoption The amendments set forth in Exhibits A, B, C, D, E, F, G, H, I, J, K, L, M, N, O and P, attached hereto and made a part hereof, are hereby adopted. Section 2. Interpretation of Captions All headings of articles, sections, paragraphs, and sub-paragraphs used in this Ordinance are intended for the convenience of usage only and have no effect on interpretation. Section 3. Providing for Repeal of Laws in Conflict All local laws and ordinances in conflict with any provisions of this Ordinance are hereby repealed to the extent of such conflict. Section 4. Severability If any section, paragraph, sentence, clause, phrase, word, map, diagram, or any other item contained in this Ordinance is for any reason held by the Court to be unconstitutional, |

| 1 | All development orders, permits, enforcement orders, ongoing enforcement actions, and |
|----------------|--|
| 2 | all other actions of the Board of County Commissioners, the Zoning Commission, the |
| 3 | Development Review Officer, Enforcement Boards, all other County decision-making and |
| 4 | advisory boards, Special Masters, Hearing Officers, and all other County officials, issued |
| 5 | pursuant to the regulations and procedures established prior to the effective date of this |
| 6 | Ordinance shall remain in full force and effect. |
| 7 | Section 6. Inclusion in the Unified Land Development Code |
| 8 | The provisions of this Ordinance shall be codified in the Unified Land Development Code |
| 9 | and may be reorganized, renumbered or re-lettered to effectuate the codification of this |
| 10 | Ordinance. |
| 11 | Section 7. Providing for an Effective Date |
| 12 | The provisions of this Ordinance shall become effective upon filing with the Department |
| 13 | of State. |
| 14 | |
| 15 | APPROVED and ADOPTED by the Board of County Commissioners of Palm Beach |
| 16 | County, Florida, on this the day of, 20 |
| | SHARON R. BOCK, CLERK & PALM BEACH COUNTY, FLORIDA, BY COMPTROLLER ITS BOARD OF COUNTY COMMISSIONERS |
| | By: By: Jeff Koons, Chair |
| | |
| | APPROVED AS TO FORM AND LEGAL SUFFICIENCY |
| | |
| | By: County Attorney |
| 17 18 | County Attenticy |
| 19 20 | EFFECTIVE DATE: Filed with the Department of State on the day of |
| 21 | , 20 |
| 22 | |
| 23 24 | |
| 25 26 | |
| 27 28 | |
| 29 30 | |
| 31 32 | |
| 33 34 | |
| 35 36 37 | |
| 3/ | U:\Zoning\CODEREV\2009\BCC Hearings\2009-01 Round\1 RPA 8-27\3 Ordinance Title 09.docx |



ARTICLE 1 – GENERAL PROVISIONS SUMMARY OF AMENDMENTS

(Updated 07/31/09)

| 1 2 3 4 5 6 7 8 9 |
|--|
| 10 11 12 13 14 15 16 17 18 19 20 21 22 23 |
| 24 |
| 25 26 27 28 29 30 31 32 33 34 35 36 37 38 39 40 |
| 41 |
| 42 43 44 45 46 47 48 49 50 51 52 |
| 53 54 |

Part 1. ULDC, Art. 1.C.5, Density and Intensity, (page 14 of 109), is hereby amended as follows:

Reason for amendment: [Zoning] Amend language to ensure consistency with the Comp Plan, and to relocate provisions for density and intensity calculations from the section related to eminent domain to a new section under Rules of Construction and Measurement.

CHAPTER C RULES OF CONSTRUCTION AND MEASUREMENT

10 Section 5

Density, Intensity and Building Coverage

That portion of a property dedicated for public right-of-way without compensation may be subsequently included with the subject property for the purpose of density, intensity or building coverage calculations. [Relocated from Art. 1.G.1.B.8, Density and Intensity]

Part 2. ULDC, Art. 1.G.1.B.8, Density and Intensity [Related to Eminent Domain] (page 25 of 109), is hereby amended as follows:

Reason for amendment: [Zoning] Amend to relocate provisions for density and intensity calculations from the section related to eminent domain to a new section under Rules of Construction and Measurement.

CHAPTER G EMINENT DOMAIN

24 Section 1

Properties Affected by Eminent Domain Proceedings

B. Development Standards

Properties and site improvements impacted by eminent domain action may continue to exist and may expand as outlined below

8. Density and Intensity

•

Property conveyed without compensation may be utilized in calculating allowed density or intensity, consistent with the applicable density/intensity provisions in the Plan. [Ord. 2005-041] [Relocated to Art. 1.C, Rules of Construction and Measurement.]

Part 3. ULDC, Art. 1.I.2.A.40, Agriculture, Bona Fide (page 40 of 109), is hereby amended as follows:

Reason for amendment: [Zoning] Amend to correct definition for agriculture, bonafide for consistency with supplementary use standards.

CHAPTER I DEFINITIONS & ACRONYMS

Section 2 Definitions

40. Agriculture, Bona Fide – Any plot of land where the principal use consists of the growing, cultivating and harvesting raising of crops; the raising of animals, inclusive of aviculture, aquaculture, horses and livestock; the production of animal products such as eggs, honey or dairy products; or the raising of plant material, inclusive of a retail or wholesale nursery. The determination as to whether or not the use of land is considered bona fide agriculture shall be made pursuant to FS 823.14, Florida Right to Farm Act.

Part 4. ULDC, Art. 1.I.2.A.102, Auction (page 36 of 109), is hereby amended as follows:

A. Terms defined herein or referenced in this Article shall have the following meanings:

55 56 57

58

59 60 **Reason for amendment:** [Zoning] Amend to clarify definition for types of auctions.

- 102. **Auction -** for the purposes of Art. 4, an establishment engaged in the public sale of goods merchandise to the highest bidder in an enclosed building or outdoor.
 - <u>a.</u> <u>Auction, Enclosed an auction with all of the activity, display and sale of merchandise occurring within an enclosed building.</u>

Notes:

<u>Underlined language</u> indicates proposed new language.

Language crossed out indicates language proposed to be deleted.

.... (ellipses) indicates language not amended which has been omitted to save space.

ARTICLE 1 – GENERAL PROVISIONS SUMMARY OF AMENDMENTS

(Updated 07/31/09)

| | h Auction Outdoor – an auction with all or a portion of the activity display and sale of |
|--|---|
| | merchandise occurring outdoors. |
| | |
| Part 5. | ULDC, Art. 1.I.2.C, Definitions, [Related to Commercial Communication Towers] (page 65 of 109), is hereby amended as follows: |
| Reason fo | r amendment: [Zoning] Amend to add definition for Communication Tower Users List as |
| Part 5. ULDC, Art. 1.1.2.C, Definitions, [Related to Commercial Communic 65 of 109), is hereby amended as follows: Reason for amendment: [Zoning] Amend to add definition for Communication related to Shared Use/Collocation in Article 4.C. CHAPTER I DEFINITIONS & ACRONYMS Section 2 Definitions C. Terms defined herein or referenced Article shall have the following meaning service providers, maintained by the Development Review Officer. It locate existing sites to encourage collocation, pursuant to Juse/Collocation. [Renumber accordingly] Part 6. ULDC, Art. 1.1.2.H.22, Definitions (page 59 of 109), is hereby amended as a procession of the public of t | hared Use/Collocation in Article 4.C. |
| CHAPTER | I DEFINITIONS & ACRONYMS |
| Section 2 | Definitions |
| C. Ter | rms defined herein or referenced Article shall have the following meanings: |
| <u>43.</u> | Communication Tower Users List - an official list of commercial communication tower |
| | |
| | Use/Collocation. |
| [Re | enumber accordingly] |
| | |
| Part 6. | ULDC, Art. 1.I.2.H.22, Definitions (page 59 of 109), is hereby amended as follows: |
| Reason fo | r amendment: [Zoning] Amend to delete the phrase "such as gun dealers" under Home |
| Occupation | (pursuant to State Statutes). |
| CHAPTER | I DEFINITIONS & ACRONYMS |
| Part 5. ULDC, Art. 1.1.2.C, Definitions, [Related to Commercial Communication Towers] (in 65 of 109), is hereby amended as follows: Reason for amendment: [Zoning] Amend to add definition for Communication Tower Users List related to Shared Use/Collocation in Article 4.C. CHAPTER I DEFINITIONS & ACRONYMS Section 2 Definitions C. Terms defined herein or referenced Article shall have the following meanings: """ 43. Communication Tower Users List — an official list of commercial communication to service providers, maintained by the Development Review Officer, to assist new use locate existing sites to encourage collocation, pursuant to Art. 4.C.6.D. St User-Collocation. [Renumber accordingly] Part 6. ULDC, Art. 1.1.2.H.22, Definitions (page 59 of 109), is hereby amended as follows: Reason for amendment: [Zoning] Amend to delete the phrase "such as gun dealers" under Focupation (pursuant to State Statutes). CHAPTER I DEFINITIONS ACRONYMS Section 2 DEFINITIONS H. Terms defined herein or referenced Article shall have the following meanings: 22. Home Occupation - a business, profession, occupation, trade, artisan, or hand conducted in a dwelling unit for commercial gain by a resident of the unit. A home occup shall not include those businesses which are required by State of Florida agencies to be to the public, such as gun dealers. Part 7. ULDC, Art. 1.1.2.1.21, Definitions (page 60 of 109), is hereby amended as follows: Reason for amendment: [Zoning] Amend to clarity Integration. CHAPTER I DEFINITIONS ACRONYMS Section 2 DEFINITIONS I. Terms defined herein or referenced Article shall have the following meanings: 21. Integration - For the purposes of Art. 3.B., Overlays 45.E.4. Mixed Use and determ consistency with FLUE Policy 2.4-b and the vertical integration provision of FLUE Policy 2.4-b and the vertical integration provision of FLUE Policy 2.4-b and the vertical integration provision of FLUE Policy 2.4-b and the vertical integration and imment the provision provision of residential and non-resi | |
| H. Ter | ms defined herein or referenced Article shall have the following meanings: |
| 22. | Home Occupation - a business, profession, occupation, trade, artisan, or handcraft |
| | |
| | |
| | |
| Part 7. | ULDC, Art. 1.I.2.I.21, Definitions (page 60 of 109), is hereby amended as follows: |
| Reason for | r amendment: [Zoning] Amend to clarify Integration. |
| CHAPTER | I DEFINITIONS & ACRONYMS |
| Section 2 | DEFINITIONS |
| I. Ter | ms defined herein or referenced Article shall have the following meanings: |
| 21. | Integration – For the purposes of Art. 3.B., Overlays 15.E.1, Mixed Use and determining |
| | |
| | combination of residential and non-residential uses that forms a single project providing for |
| | |
| | |
| Part 8 | ULDC, Art. 1.I.2. Definitions (page 68 and 97 of 109), is hereby amended as follows: |
| | r amendment: [Zoning] Amend to add definitions related to Plans and define Technica |
| CHAPTER | I DEFINITIONS & ACRONYMS |
| Section 2 | DEFINITIONS |
| · | |
| Notes | |
| いいししせる。 | |

<u>Underlined language</u> indicates proposed new language. Language crossed out indicates language proposed to be deleted.

.... (ellipses) indicates language not amended which has been omitted to save space. Relocated language is shown as *italicized* with reference in parenthesis.

ARTICLE 1 – GENERAL PROVISIONS SUMMARY OF AMENDMENTS

(Updated 07/31/09)

M. Terms defined herein or referenced Article shall have the following meanings:

....

1 2 3

4

5

6

7

8

9

10

11 12

13

14 15

16 17

18

19

20 21

22

23

24

25 26

27

28 29

30

31

21. Master Plan or Site Plan - For the purposes of Art. 2 and 3, a Master Plan or a Site Plan means a graphic and informational representation of a specific design solution for a development phase or entirety, meeting the requirements and conditions of this Code. The Master Plan or a Site Plan shows an overall development concept including present property uses as well as proposed land development uses, and layout of design and infrastructure components. Various stages of refinement and government approval qualify the Master Plan or the Site Plan to be certified as the proposed Master Plan or Site Plan. For the purposes of Art. 12, a Master Plan or Site Plan shows how parcels and uses in a mixed-use development will integrate with one another. The Master or Site Plan plan dictates access, and mitigation strategies, and dictates the build-out timeframe and any associated conditions and shall be the controlling document for a mixed-use development. All development, according to the controlling document for a mixed-use development. and intensity in the project shall be consistent with the plan. All site plans, subdivisions and plats shall be consistent with the plan. In cases of conflict between plans, the most recent proved Master Plan or Site Plan shall control to the extent of the conflict. Approval of a Master Plan or Site Plan shall be binding upon the landowners subject to the Development Order, their successors and assigns, and shall constitute development regulations for the land. Development of the land shall be limited to the uses, intensities, access, configuration, mitigation strategies, and all other elements and conditions set forth in the Master Plan or Site Plan. Requirements for the submittal of a preliminary master or site plan and a final master or site plan to the Zoning Division are indicated in Art. 2 pursuant to the type of zoning application being submitted. [Ord. 2006-036]

[Renumber accordingly.]

T. Terms defined herein or referenced Article shall have the following meanings:

••••

<u>17. Technical Manual – a manual maintained by the Zoning Division that outlines the minimum technical requirements for preparing applications for zoning review. The Manual shall be posted on the Zoning web page.</u>

[Renumber accordingly.]

32 33 34

35

Part 9. ULDC, Art. 1.I.2.V, Definitions (page 102 of 109), is hereby amended as follows:

Reason for amendment: [Zoning] Amend to add new definition for vehicle rental facility.

36 37 38

39

40

41 42

43

44 45

CHAPTER I DEFINITIONS & ACRONYMS

Section 2 DEFINITIONS

V. Terms defined herein or referenced Article shall have the following meanings:

.

11. <u>Vehicle Rental Facility, Neighborhood - a rental facility that is limited to a maximum of six vehicles stored on site.</u>

ľΡο

[Renumber accordingly.]

46 47 48

49

Part 10. ULDC, Art. 1.I.3, Acronyms (page 106, 107, and 108 of 109), is hereby amended as follows:

50 51

Reason for amendment: [Zoning] Amend to add various acronyms pertaining to plans of development and types of sign plans.

52 53 54

CHAPTER I DEFINITIONS & ACRONYMS

55 Section 3 Abbreviations and Acronyms

56 57

Final Master Plan

58 59 **FM**

FMSPFinal Master Sign PlanFRPFinal Regulating PlanFSBPFinal Subdivision Plan

61 62 63

60

FSP Final Site Plan

Notes:

<u>Underlined language</u> indicates proposed new language.

Language crossed out indicates language proposed to be deleted.

.... (ellipses) indicates language not amended which has been omitted to save space.

ARTICLE 1 – GENERAL PROVISIONS SUMMARY OF AMENDMENTS

(Updated 07/31/09)

| 1 | <u>LDM</u> | Land Development Design Standards Manual |
|----|-----------------|--|
| 2 | | |
| 3 | MSP | Master Sign Program Plan |
| 4 | | master eight regram <u>rian</u> |
| - | | |
| 5 | <u>PDP</u> | Preliminary Development Plan |
| 6 | | |
| 7 | PMP | Preliminary Master Plan |
| 8 | PMSP | Preliminary Master Sign Plan |
| 9 | <u>- 111-01</u> | |
| - | | D. P. C. D. Lee Di |
| 10 | <u>PRP</u> | Preliminary Regulating Plan |
| 11 | PSBP | Preliminary Subdivision Plan |
| 12 | PSP | Preliminary Site Plan |
| 13 | | |
| | •••• | |
| 14 | | |

U:\Zoning\CODEREV\2009\BCC Hearings\2009-01 Round\1 RPA 8-27\Exhibit A - Article 1 - General Provisions.docx

Notes:

<u>Underlined language</u> indicates proposed new language. Language crossed out indicates language proposed to be deleted.

.... (ellipses) indicates language not amended which has been omitted to save space.

ARTICLE 2 – DEVELOPMENT REVIEW PROCESS SUMMARY OF AMENDMENTS

(Updated 07/31/09)

2

4

5

6 7

8 9

10

11 12

17

> 42

54

62

63

Part 1. ULDC, Art. 2.A.1.G, Applications Requirements (page 8 of 53), is hereby amended as follows:

Reason for amendment: [Zoning] Amend to clarify for an applicant what type of plan(s) requirements are needed when submitting an application, and reference the Zoning Technical Manual for submittal and graphic standards. Further clarify that the type of plan is based upon the type of request.

CHAPTER A GENERAL

Section 1 **Applicability**

G. Application Procedures

2. Application Requirements

The application form and requirements for a development order, approved through the ve or the administrative process, shall be submitted on forms as specified by the PBC official responsible for reviewing the application. [Ord. 2005-041] Additional application requirements specific to a zoning district, use, or process are referenced in the applicable sections of the ULDC. The general requirements for all applications are outlined in the Technical Manual, which is published and periodically updated by the Zoning Division.

Plan Requirements

All applications or applicants submitting for a legislative or an administrative approval process shall submit a plan to the DRO. The type of plan shall be based upon the type of application request(s), and shall be prepared to include graphics and tabular data consistent with the Technical Manual requirements and standards. The plan shall provide sufficient information for County Agencies to review in order to render DRO comments on the project for compliance with applicable standards of the Code pursuant to Art.2.B.1.B, Standards, Art. 2.B.2.B, Standards, or Art. 2.D.1.D, Standards. In addition, the plan shall be prepared in compliance with the following:

- The Land Development Design Standards Manual (LDM) published and maintained by the Land Development Division;
- All applicable objectives, standards and requirements in this Code; and,
- Plan labeling standards as follows;
 - Plans requiring DRO certification for Public Hearing shall be labeled "Preliminary";
 - Plans requiring DRO approval shall be labeled "Final".

Master Plan

The master plan shall be the controlling document for a PDD listed below. development site elements including, but not limited to: ingress/egress, density, and intensity in the PDD shall be consistent with the master plan. All subdivisions and plats shall be consistent with the master plan. In cases of conflict between plans, the most recently approved BCC plan or DRO final plan, where applicable, shall prevail.

Preliminary Master Plan (PMP) for Legislative Approval

The BCC shall approve a PMP for the following PDDs: PUD, RVPD, MHPD, PIPD, and PDDs with a MLU or EDC future land use designation.

Preliminary Site Plan (PSP) or Subdivision Plan (PSBP) Options

For a PUD application with no proposed subdivision, the applicant may submit a PSP prior to certification for public hearing process, which includes but not limited to: layout of lots and buildings, ingress/egress, recreation areas, exemplary design standards, if applicable, etc. for the purpose of a BCC review at the hearing. For a PUD application proposing to subdivide, the applicant may submit a PSBP pursuant to Preliminary Subdivision Plan.

2) Final Master Plan (FMP) for Legislative Approval

For applications with a PMP, the applicant shall submit a FMP for final review and approval by the DRO. The FMP shall be prepared consistent with the BCC approved PMP, and all modifications shall be approved by the BCC unless the proposed changes are required to meet conditions of approval or are in accordance with the ULDC, whichever is more restrictive.

b. Site Plan

The site plan shall be the controlling plan for conditional uses, requested uses or PDDs listed below. All development site elements including, but not limited to: ingress/egress, density, and intensity in the proposed project shall be consistent with the site plan. All plats shall be consistent with the site plan. In cases of conflict between plans, the most recently approved BCC plan or DRO final site plan, as applicable, shall prevail.

1) Preliminary Site Plan (PSP)

Notes:

Underlined language indicates proposed new language.

Language crossed out indicates language proposed to be deleted.

.... (ellipses) indicates language not amended which has been omitted to save space.

14

15

23

24 25

26

27

36

37 38

39 40

41

49

The BCC shall approve a PSP for the following applications: CA Conditional Use, Requested Use, MXPD, MUPD and equivalent previously approved planned developments. The ZC shall approve a PSP for a CB Conditional Use request.

2) Final Site Plan (FSP) with Legislative Approval (Off-The-Board)

After a PSP is approved by the BCC or ZC, the applicant shall submit a FSP to the DRO for final review and approval. The DRO shall review the FSP for consistency with the PSP, applicable code requirements, BCC or ZC conditions of approval. All modifications to the PSP that are shown on the FSP must be approved by the BCC or ZC unless the proposed changes are required to meet conditions of approval or are in accordance with the ULDC, whichever is more restrictive.

3) Final Site Plan (FSP) for Administrative Approval

The DRO shall approve a Final Site Plan for:

- a) Any requests for uses that have a "D" in Table 4.A.3.A-1, Use Matrix; or,
- Any requests subject to Table 4.A.3.A Thresholds for Project Requiring DRO Approval.

Subdivision Plan

The subdivision plan shall be the controlling plan for conditional uses, requested uses or PDDs that are subject to the subdivision process. All development site elements including, but not limited to: ingress/egress, density, and intensity in the proposed project shall be consistent with the subdivision plan. All plats shall be consistent with the subdivision plan. In cases of conflict between plans, the most recently approved BCC plan or DRO final subdivision plan, as applicable, shall prevail.

1) Preliminary Subdivision Plan (PSBP) for Legislative Approval

The DRO shall review and certify a PSBP for any applications that are subject to the submittal requirement of a PMP pursuant to Art.2.A.1.G.3.a, Master Plan, and which involves in the subdivision of land to be platted. The applicant may submit a PSBP prior to certification for public hearing process, which includes but not limited to: layout of lots, exemplary design standards, ingress/egress, density, etc. for the purpose of a BCC review.

2) Final Subdivision Plan (FSBP) for Legislative Approval
After a PSBP is approved by the BCC or ZC, the applicant shall submit a FSBP for parcels of land that are subject to subdivision to the DRO for final review and approval. The FSBP shall be reviewed and approved prior to submission of an application for a plat or other approval required by Article 11, SUBDIVISION, PLATTING, AND REQUIRED IMPROVEMENTS.

3) Final Site Plan (FSP) for Administrative Approval

The DRO shall approve a Final Site Plan for:

- Any requests for uses that have a "D" in Table 4.A.3.A-1, Use Matrix; or,
- Any requests subject to Table 4.A.3.A Thresholds for Project Requiring DRO Approval; or
- Any subdivision of individual single-family lots in a PUD or a combination of lots that has been determined by the Zoning Director that does not require the Legislative Approval Process.

A minor subdivision may be exempt from this Section subject to the approval of a Plat Waiver pursuant to Article 11, SUBDIVISION, PLATTING, AND REQUIRED IMPROVEMENTS.

Regulating Plans

The regulating plan shall reflect the necessary tabular and graphic information required in the Technical Manual, which provides a comprehensive graphic and written description of the project and shall include but not be limited to: lot layout for housing type, street cross sections, design details of site elements, etc. Each element of the regulating plan shall be drawn to scale or labeled with notes, specifications and dimensions.

Preliminary Regulating Plan (PRP) for Legislative Approval

The DRO shall review and certify a PRP for all requests that are subject to the legislative approval process. The BCC shall approve a PRP for: Conditional Uses, Requested Uses, rezoning to a PDD, the affected area of modifications to previously approved PDDs, and shall include, at a minimum, the following elements:

- Focal points;
- **Exemplary features**;
- Public amenities; and,
- Preliminary Master Sign Plan or Program.

2) Final Regulating Plan (FRP) for Legislative Approval or Administrative

After a PRP is approved by the BCC or ZC, the applicant shall submit a FRP to the DRO for final review and approval. The FRP shall be consistent with the BCC or ZC approved PRP. All modifications to the plan must be approved by the

Notes:

Underlined language indicates proposed new language.

Language crossed out indicates language proposed to be deleted.

.... (ellipses) indicates language not amended which has been omitted to save space.

ARTICLE 2 – DEVELOPMENT REVIEW PROCESS SUMMARY OF AMENDMENTS

(Updated 07/31/09)

| BCC or ZC unless | the proposed | changes are | required to | meet conditions of |
|----------------------|-------------------|--------------|-------------|--------------------|
| approval, are not in | conflict with the | he BCC or ZC | approval or | are in accordance |
| with the ULDC. | | | | |

- b) The DRO shall review and approve a FRP for any requests for uses that have a "D" in Table 4.A.3.A-1, Use Matrix; or any requests subject to Table 4.A.3.A Thresholds for Project Requiring DRO Approval.
- c) In addition to the requirements indicated in Art. 2.A.1.G.3.d,1, Preliminary Regulating Plan (PRP) for Legislative Approval, the following items shall be shown on the FRP, as applicable:
 - (1) Street cross sections, including sidewalks, bike lanes, street trees, on street parking and lighting:
 - (2) Typical lot layouts for each housing type, including building envelope, screen enclosure/pool setbacks, and driveway access;
 - (3) Landscape buffer details (plan view and cross section);
 - (4) Median landscape detail;
 - (5) Master Sign Plan;
 - (6) Elevations, if submitted pursuant to Art. 5.C, Design Standards;
 - (7) <u>Pedestrian circulation plan in accordance with Art. 3.E, Planned Development Districts (PDDS);</u>
 - (8) Phasing plan in accordance with Art. 2.D.1, Development Review Officer;
 - (9) Screening details;
 - (10) Neighborhood parks; and,
 - (11) Alternative Landscape Plan (ALP) or Alternative Sign Plan (ASP).

3) Design Standards (DS) Alternative

An applicant may submit Design Standards in lieu of a Regulating Plan, provided that approval is granted by the Zoning Director at DRO. The DS shall contain text, graphics and pictures to illustrate prevailing design theme and concept applicable to the project. Requirements for Design Standards review and approval process shall be in compliance with Art.2.A.1.G.3.d,1) and d.2), Preliminary and Final Regulating Plans. [Ord. 2004-040]

e. Other Types of Plans

1) Landscape Plans

Article 7 identifies three types of landscape plans: Planting, Landscape, and Alternative Landscape. Application requirements, labeling of Plans, and approval procedures for Landscape Plans or Alternative Landscape Plans shall be consistent with Art.2.A.1.G.3, Plan Requirements and Art.2.A.1.G.3.d,1) and d.2), Regulating Plan, and Art.7.

2) Sign Plans

Article 8 identifies three types of sign plans: Master Sign Program, Master Sign Plan, and Alternative Sign Plans. Application requirements, labeling of Plans, certification and approval procedures of Master Sign Programs, Master Sign Plans or Alternative Master Sign Plan shall be consistent with Art.2.A.1.G.3, Plan Requirements, Art.2.A.1.G.3.d,1) and d.2), Regulating Plan and Art.8.

[Renumber accordingly.]

Part 2. ULDC, Art. 2.A.1.H.1, Small Scale, TMD and MLU Amendments (page 9 of 53), is hereby amended as follows:

Reason for amendment: [Planning] Amend to delete TMD & MLU under the consolidated Planning Land Use Amendment and Zoning applications. Not all TMD projects should be required to move forward with the rezoning concurrently.

CHAPTER A GENERAL

Section 1 Applicability

H. Consolidated Application

1. Small Scale, TMD and MLU Amendments

If a land use amendment requires a rezoning, conditional use, requested use, development order amendment or abandonment application, the applications shall be reviewed and considered by the BCC concurrently. An application for a Type II variance may be submitted concurrently or separately. Applications that are contingent upon the approval of variances must be submitted separately. The applicant shall submit a master plan and/or site plan as part of the zoning application. The zoning application shall be submitted at a scheduled zoning application intake within 45 90 days of receipt of the land use amendment application.

Notes:

<u>Underlined language</u> indicates proposed new language.

Language crossed out indicates language proposed to be deleted.

.... (ellipses) indicates language not amended which has been omitted to save space.

ARTICLE 2 – DEVELOPMENT REVIEW PROCESS SUMMARY OF AMENDMENTS

(Updated 07/31/09)

| If a | a complete | zoning | application | is | not | submitted, | the | land | use | amendment | shall | be |
|------|----------------|---------|--------------------|-----|-------|------------|-----|------|-----|-----------|-------|----|
| adı | ministratively | withdra | wn. [Ord. 2 | 006 | 6-036 | 5] | | | | | | |

Part 3. ULDC, Art. 2.A.1.Q.3, Implemented Development Order (page 14 of 53), is hereby amended as follows:

Reason for amendment: [Zoning] Amend to add Zoning Commission (ZC) to Legislative Abandonment development orders for Class B Conditional Use.

CHAPTER A GENERAL

Section 1 Applicability

..

Q. Development Order Abandonment

3. Implemented Development Orders

Certain implemented development orders qualify for administrative abandonment. Other implemented development orders require legislative abandonment by the BCC Board that approved the development order (BCC or ZC).

b. Legislative Abandonment

A development order, which was used, implemented or benefited from, may be abandoned simultaneously with the issuance of a subsequent development order issued by the BCC or ZC, as applicable. or the property owner also has the option may elect to petition the BCC or the ZC to abandon the development order through expedited application review process, pursuant to Article 2.B.2. E.2, Expedited Application Consideration (EAC).

...

Part 4. ULDC, Art. 2.A.1.T, Outstanding Liens or Fines (page 15 of 53), is hereby amended as follows:

Reason for amendment: [Zoning/County Attorney] Amend to remove the reference to voluntary commitment for payment of outstanding liens and fines since all liens and fines must be paid to the County prior to the approval board taking final action on the application.

CHAPTER A GENERAL

Section 1 Applicability

T. Outstanding Liens or Fines

1. General

Development order applications for properties that have outstanding liens or fines owed to PBC shall be restricted as follows:

a. Rezoning, Conditional Use, Development Order Amendment and Variances

The approving body shall impose a condition of approval or voluntary commitment requiring the payment of any outstanding liens or fines by a date certain or prior to a specific event;

Part 5. ULDC, Art. 2.B.1.B.9, Mobile Home Parks (page 16 of 56), is hereby amended as follows:

Reason for amendment: [Zoning] Amend to relocate Art. 2.B.2.B.9, Mobile Home Parks to Art.3.E.6.MHPD since this requirement was erroneously placed in the Standards of Rezoning, and should be relocated under the Mobile Homes Section of the code since this requirements specific to a Mobile Home only.

CHAPTER B PUBLIC HEARING PROCEDURES LEGISLATIVE PROCESS

Section 1 Official Zoning Map Amendment (Rezoning)

B. Standards

When considering a development order application for rezoning to a standard zoning district, the BCC and ZC shall consider standards 1-8 indicated below. In addition the standards indicated in section 2.B of this chapter shall also be considered for rezoning to a standard zoning district

Notes:

<u>Underlined language</u> indicates proposed new language.

Language crossed out indicates language proposed to be deleted.

.... (ellipses) indicates language not amended which has been omitted to save space.

ARTICLE 2 – DEVELOPMENT REVIEW PROCESS SUMMARY OF AMENDMENTS

(Updated 07/31/09)

with a conditional use, and rezoning to a PDD or TDD with or without a requested use or waiver. An amendment which fails to meet any of these standards shall be deemed adverse to the public interest and shall not be approved. [Ord. 2007-001]

9. Mobile Home Parks

Any rezoning of property having an existing mobile home park shall comply with the requirements of F.S. Chapter 723.083, Governmental Action Affecting Removal of Mobile Home Owners. [Ord. 2007-013] [Relocated to Art. 3.E.6, MHPD]

Part 6. ULDC, Art. 2.B.1.D, Development Order Amendment to a PDD, TDD or COZ (page 16 of 53), is hereby amended as follows:

Reason for amendment: [Zoning] Amend to clarify that a COZ can be placed on rezoning to a standard district. This will codify COZ an overlay and not a zoning district.

CHAPTER B PUBLIC HEARING PROCEDURES LEGISLATIVE PROCESS

Section 1 Official Zoning Map Amendment (Rezoning)

D. Development Order Amendment to a PDD, TDD or a Standard Zoning District with a COZ A development order for a PDD, TDD or a standard zoning district with a COZ may be amended, extended, varied or altered either pursuant to the conditions established with its original approval, or as otherwise set forth in this Code. Prior to any PDD, TDD or COZ being amended, extended, varied or altered, the applicant shall demonstrate and the ZC/BCC must find that a change of circumstances or conditions has occurred which make it necessary or reasonable to amend, extend, vary or alter the PDD, TDD or COZ. [Ord. 2005-041]

Part 7. ULDC, Art. 2.C.1, General [Related to FLU Plan Amendments] (page 20 of 53), is hereby amended as follows:

 Reason for amendment: [Planning] Amend to reflect procedural changes to the Future Land Use Atlas amendment process that were adopted during the last two years and to make additional changes to remove or update references and procedures that are unnecessary or outdated.

CHAPTER C FLU PLAN AMENDMENTS

Section 1 General

A. Purpose

The purpose of this section is to provide a means for changing the boundaries or designations of the FLU by means of site specific amendments to the Palm Beach County Comprehensive Plan. It is not intended to relieve particular hardships, nor to confer special privileges or rights on any person, but only to make necessary adjustments in light of changed conditions. In determining whether to grant a requested amendment, the BCC shall consider, in addition to the factors set forth in this section, the consistency of the proposed amendment with the intent of the Plan, Treasure Coast Regional Policy Plan, State of Florida Comprehensive Growth Management Plan, F.S. Chapter 163, and Rules 9J-5 and 9J-11, F.A.C.

B. Authority

The BCC may amend the boundaries or designations of the FLU of the Plan upon compliance with the provisions of this Section.

C. Initiation

<u>Site Specific</u> <u>Aa</u>mendments may be proposed by the BCC, the Local Planning Agency (LPA), or the owner of the land to be affected by a proposed amendment.

D. Procedure

1. Pre-Application Conference

A potential applicant for a site specific amendment may request in writing an optional pre-application conference with the Planning Director. Prior to the optional pre-application conference, the applicant shall provide to the Planning Director a description of the character, location and magnitude of the proposed amendment and any other information the potential applicant deems relevant. The purpose of the pre-application conference is to acquaint the potential applicant with the requirements for a site specific amendment. The substance of the optional pre-application conference shall be recorded in a summary prepared by the Planning Director. The letter shall be mailed to the applicant by the Planning Director within seven working days after the optional pre-application conference. The letter shall set forth the subjects discussed at the pre-application conference and PBC's position in regard to the

Notes:

<u>Underlined language</u> indicates proposed new language.

Language crossed out indicates language proposed to be deleted.

.... (ellipses) indicates language not amended which has been omitted to save space.

ARTICLE 2 – DEVELOPMENT REVIEW PROCESS SUMMARY OF AMENDMENTS

(Updated 07/31/09)

subject matters discussed as well as the review procedures and timelines that generally apply to the proposed development.

21. Timing

An application by a property owner for a site specific amendment shall be accepted for review and processing if determined sufficient, up to two times per year twice each year. That date shall be announced four months in advance by the Planning Director BCC. There shall be two Eexceptions to this timing requirement are provided for in F.S.§163.3187. An amendment shall be considered at any time if it is directly related to a DRI, including a substantial deviation for a DRI. Small scale amendments may be processed up to four times per year as scheduled by the Planning Director will be processed on a quarterly basis with the closing deadlines in February, May, August, and October. Nothing in this Section shall be deemed to require favorable consideration of the amendment solely because it is related to a DRI or because it is a small scale development amendment.

32. Submission of Application

An application for a Site Specific amendment shall be submitted to the Planning Director along with a nonrefundable application fee that is established by the BCC.

a. Small Scale Amendments

If a small scale land use amendment requires a rezoning, conditional use, development order amendment or abandonment application(s), the two applications shall be reviewed and considered by the BCC concurrently. The applicant shall submit a site plan or conceptual site plan as part of the zoning application(s). The complete zoning application must be submitted at a scheduled zoning application intake within 45 90 calendar days of receipt of the small scale land use amendment application. If a complete zoning application is not submitted, the small scale land use amendment shall be administratively withdrawn immediately.

43. Contents of Application

a. General

The application shall be submitted in a form established by the Planning Director. The application must contain justification for the proposed amendment citing at least one of the standards contained in Article 2.C.1.D.10, Standards, and a demonstration of need. The application must contain applicable data and analysis to substantiate any claims made within the application. Failure of an applicant to disclose relevant information shall serve as grounds for postponement by the board holding the public hearing.

b. Amendments to the Application

Any information provided by an applicant following the distribution of the staff report to the <u>LUAB LPA</u> shall serve as grounds for postponement, as appropriate, of the public hearings by the board holding the public hearing.

54. Determination of Sufficiency

The Planning Director shall determine whether the application is sufficient and includes data necessary to evaluate the application. The determination of sufficiency shall apply to the submission and shall be based upon whether or not the application responds to all the requested information and meets minimum application criteria, as provided by the Planning Director in the application instructions checklist.

- a. If it is determined that the application is not sufficient, written notice shall be delivered to the applicant specifying the deficiencies within ten working days of the receipt of the application. The Planning Director shall take no further action on the application until the deficiencies are remedied. If the deficiencies are not remedied within ten working days of the notice of insufficiency, the application shall be considered withdrawn.
- b. If or when the application is determined sufficient, the Planning Director will proceed to review the application pursuant to the procedures and standards of this Section.

65. Review, Report and Recommendation by Planning Director

When the application is determined sufficient, the Planning Director shall review the application, consult with other agencies, prepare a staff report (which incorporates the comments of the other agencies), and make a recommendation of approval, approval with conditions, or disapproval denial based on applicable data and analysis and consistency with the Palm Beach County Comprehensive Plan, F.S. Chapter 163, and Rules 9J-5 and 9J-11, F.A.C. the standards in Article 2.C.1.D.10, Standards. The Planning Director shall send a copy of the staff report to the applicant by mail on the day the staff report is completed which shall be at least five working days prior to the LUAB LPA public hearing, along with written notification of the time and place the application will be considered by the LUAB LPA.

76. Notice

Notice of a proposed amendment for any public hearing shall be provided by publication of advertisement, mailed <u>or electronically transmitted</u> notice and posting as pursuant to the terms of this <u>Section</u>. The Planning Director shall notify the Intergovernmental Plan Amendment Review Clearinghouse (IPARC) of proposed land use amendments pursuant to the Plan Amendment Coordinated Review Interlocal Agreement.

a. Advertisement

Notes:

Underlined language indicates proposed new language.

Language crossed out indicates language proposed to be deleted.

.... (ellipses) indicates language not amended which has been omitted to save space.

ARTICLE 2 – DEVELOPMENT REVIEW PROCESS SUMMARY OF AMENDMENTS

(Updated 07/31/09)

The required advertisements shall meet the requirements of F.S. $\S163.3184(15)(e)$ and F.S. $\S.125.66(4)(b)2$, as amended from time to time.

b. Courtesy Notice Mailing

2

3

4 5

6

7

8

9 10

11

12

13

14

15

16

17

18

19

20

21 22

23 24

25

26

27

28 29

30

31

32

33 34

35 36

37

38

39 40

41

42

43 44

45

46 47

48

49 50

51 52

53 54

55

56

57 58

59

60

61 62

63 64

65

66

A courtesy "notice" of a proposed plan amendment shall be mailed sent to all owners of real property located within 500 feet of the periphery of the land to be affected by the requested change, whose names and addresses are known by reference to the latest published ad valorem tax records of PBC Property Appraiser, except that when real property consists of a condominium, the courtesy notice shall be given to the condominium association and all real property owners living within 500 feet. If the area within 500 feet is owned by the applicant or partner in interest, the 500 foot notification boundary shall be extended from these parcels. Such property notice shall be given approximately 15 to 30 calendar days prior to the date set for the first public hearing by depositing such notice in the mail by certified or first class mail, properly addressed and postage prepaid, to each owner as the ownership appears on the last approved tax roll. A copy of such notice shall be kept available for public inspection during regular business hours at the office of PZB. If the property is undergoing a simultaneous land use change and rezoning, the notice for the rezoning may be included in the notice required for the land use change. All POA's and cooperatives within the area as well as all counties and municipalities within one mile of the area shall be notified. Areas that a municipality has identified as a future annexation area shall also give notice to the municipality. Such notice shall also be sent approximately 15 to 30 calendar days prior to the date set for the first public hearing. The All notices shall state the substance of the proposal and shall set a date, time and place for the public hearing. The notice shall contain a location map clearly indicating the area covered by the proposal including major streets, and a statement that interested parties may appear at the public hearing and be heard regarding transmittal or adoption of the amendment. Such notice shall be given approximately 15 to 30 calendar days prior to the date set for the first public hearing by depositing such notice in the mail by certified or first class mail, properly addressed and postage prepaid, to each owner as the ownership appears on the last approved tax roll. A copy of such notice shall be kept available for public inspection during regular business hours at the office of PZB. If the property is undergoing a simultaneous land use change and rezoning, the notice for the rezoning may be included in the notice required for the land use change.

d. Other Courtesy Notice

A courtesy notice of all public hearings may be mailed sent upon request to all organizations, associations, and other interested persons or groups known to the Planning Director. An annual fee may be assessed to defray the cost of such mailings.

e. Exceptions to Mailing and Posting

The mailing and posting notice requirements shall not apply to actions by the BCC initiating any of the following:

1) A site specific land use change subsequent to a land use action resulting from Art. 5.G.1, Workforce Housing Program (WHP) or Art. 5.G.2, Transfer of Development Rights- Special Density Program; [Ord. 2005 – 002]

[Renumber accordingly.]

87. Action by the LUAB Planning Commission s Sitting as the Local Planning Agency (LPA)

The LPA public hearing shall be advertised in a newspaper of general circulation in accordance with requirements set forth in F.S.§-163.3164(18), as amended from time to time. The LPA shall conduct a public hearing on the application pursuant to the procedures in Article 2.C.1.D.11, Conduct of Hearing, and make recommendations regarding the proposed amendments to the BCC. At the public hearing, the LPA shall review the application, the staff report, the relevant support materials, and public testimony given at the hearings. At the close of the public hearing, the LPA shall vote on its recommendations (approval, approval with conditions or denial) and findings based on the standards Article 2.C.1.D.10, Standards.

98. Action by BCC

a. Transmittal Public Hearing

The transmittal public hearing shall be held on a weekday at least seven calendar days after notice is published pursuant to F.S.§163.3184(15)(b) 1, as amended from time to time. Prior to transmittal to DCA, the BCC shall conduct one transmittal public hearing on the application pursuant to the procedures in Article 2.C.1.D.11, Conduct of Hearing. At the public hearing, the BCC shall consider the application, the staff report, the relevant support materials, the recommendations of the LPA, and the public testimony given at the public hearing, and based on the standards in Article 2.C.1.D.10, Standards, and by an affirmative vote of a majority of the members of the BCC present at the hearing, vote to approve, approve with conditions, or deny for the transmittal of the application. Failure of

Notes:

Underlined language indicates proposed new language.

Language crossed out indicates language proposed to be deleted.

.... (ellipses) indicates language not amended which has been omitted to save space.

4 5 6 7 8 9 10 11 12 13 14 15 16 17 18 19 20 21 22 23 24 25 26 27 28 29 30 31 32 33 34 35 36 37 38 39 40 41 42 43 44 45 46 47

48 49 50 51

52 53 54

55

56

57 58

59

60

61 62

63

64

65

66 67

ARTICLE 2 – DEVELOPMENT REVIEW PROCESS

SUMMARY OF AMENDMENTS (Updated 07/31/09)

the BCC to approve the transmittal of an application for a site-specific amendment shall be deemed a denial of the proposed site-specific amendment.

Adoption Public Hearing

The adoption public hearing shall be on a weekday at least five calendar days after the day the notice for the public hearing is published pursuant to F.S.§163.3184(15)(b)(2), as amended. Pursuant to the time frames in F.S.§163.3184(15)(b)(2) the BCC shall conduct at least one adoption public hearing on the application pursuant to the procedures in Article 2.C.1.D.11, Conduct of Hearing. At the public hearing, the BCC shall consider the application, the staff report, the relevant support materials, the DCA comments, and the public testimony given at the public hearing, and based on the standards in Article 2.C.1.D.10, Standards, vote to adopt, adopt with conditions, or not to adopt an ordinance making a site specific amendment. A decision to adopt an ordinance making a site specific amendment shall require a majority vote of the members of the BCC present at the hearing.

10. Standards

The adoption of an Qordinance to make a site specific amendment shall be based on one or more of the following factors, and a demonstrated need to amend the FLUA, as long as the Plan maintains its internal consistency. A demonstration of need may be based upon market conditions indicating that there is a demand for the proposed land use designation or a demonstration that the current land use designation is no longer appropriate. Appropriate data and analysis to demonstrate a need for the amendment must be provided within the application. Additionally, all amendments shall be reviewed at the maximum intensity or density permitted under the requested future land use designation. Data and analysis must be provided within the application to substantiate at least one of the following:

- Changed projections (e.g., regarding public service needs) in the Plan, including but not limited to amendments that would ensure provision of public facilities;
- Changed assumptions (e.g., regarding demographic trends or land availability) in the Plan, including but not limited to the fact that growth in the area, in terms of the development of vacant land, new development, and the availability of public services has altered the character such that the proposed amendment is now reasonable and consistent with the land use characteristics;
- Data errors, including errors in mapping, vegetative types and natural features in the Plan:
- New issues that have risen since adoption of the Plan;
- Recognition of a need for additional detail or comprehensiveness in the Plan; or
- Data updat

419. Conduct of Hearing

Due Order of Proceedings

The order of the proceedings shall be as follows:

- The Planning Director shall present a narrative and graphic description of the application, a written and oral recommendation, and the staff report. The recommendation shall address each factor required to be considered by this Code prior to approval of the application for a site-specific Plan amendment. The recommendation of the Planning Director shall be made available to the applicant at least five working days prior to the public hearing, unless extended by mutual agreement:
- 5) The applicant may respond to any testimony or evidence presented by PBC staff or the public The LPA may ask questions to PBC staff, the applicant, or members of the

Continuance or Postponement of Public Hearing for Small Scale Amendments

1) Entitlement Continuances

An applicant shall have the right to request and be granted one entitlement continuance, of no more than 60 days, of the LPA public hearing without an additional fee; provided that the request is made in writing at least 20 working days prior to the hearing. Additionally, an applicant shall have the right to request and be granted one entitlement continuance, of no more than 60 days, of the BCC Adoption public hearing; provided that the request is made in writing at least 20 working days prior to the hearing and is submitted along with an additional set of the required 500 velopes Art. 2.C.1.D.7.b, Courtesy Mailing. The Planning Division will honor entitlement continuances administratively.

Non-Entitlement Continuances

The body conducting the public hearing may by en its own motion, or at the request of any applicant or the Planning Director, continue the public hearing or meeting to a fixed date, time and place. All non-entitlement continuances shall be granted at the discretion of the body conducting the hearing only upon good cause shown. The

Notes:

Underlined language indicates proposed new language.

Language crossed out indicates language proposed to be deleted.

.... (ellipses) indicates language not amended which has been omitted to save space.

ARTICLE 2 – DEVELOPMENT REVIEW PROCESS SUMMARY OF AMENDMENTS

(Updated 07/31/09)

applicant shall be subject to a fee as established by the BCC upon the second non-entitlement continuance. The applicant shall be required to provide an additional set of the required 500-foot public notice envelopes.

3) Concurrent Rezoning Petitions

Delays in zoning applications being certified by the DRO shall result in an administrative postponement of the BCC public hearing until such time that the item is certified.

d. Continuance or Postponement of Large Scale Amendments

1) Entitlement Continuances

An applicant shall have the right to request and be granted one entitlement continuance, to subsequent amendment round and will be subject to a fee as established by the BCC; provided that the request is made in writing at least 20 working days prior to the LPA public hearing. In order to provide most current data, the applicant of an amendment postponed to the next round shall be required to submit an updated revised application including a with new traffic and market analysis upon the next window closing date.

2) Non-entitlement Continuances

Only one non-entitlement continuance into the next amendment round shall be permitted and will be subject to a fee as established by the BCC. The body conducting the public hearing may on its own motion, or at the request of any applicant or the Planning Director, postpone the amendment to the next round. All non-entitlement continuances shall be granted at the discretion of the body conducting the hearing only upon good cause shown. In order to provide the most current data, the applicant of an amendment postponed to the next round shall be required to submit a revised application with new traffic and market analysis upon the window closing date.

3) Administrative Withdrawal

Any application not heard by the BCC in the following amendment round will be administratively withdrawn by the Planning Director, unless otherwise determined by the BCC.

e. Withdrawal of Applications

An applicant shall have the right to withdraw an application for a site specific amendment at any time prior to the <u>advertised</u> adoption public hearing by the BCC. Applicants shall not be entitled to the return of application fees. Additionally, applicants shall not be entitled to the return of application materials.

Part 8. ULDC, Art. 2.D.1. Development Review Officer, (page 25 of 53), is hereby amended as follows:

Reason for amendment: [Zoning] Amend to 1) establish consistency to clarify current processes; 2) establish correct terminology, citing and labeling requirements for plans of development; 3) clarify DRO process and relocate Art.2.D.1.A.1.D, Application Requirements under Art.2.A.1.G, which is a general section for all types of Zoning applications; 4) be consistent with changes in Comp Plan text amendments adopted during the last two years per BCC direction. Neighborhood Plans are adopted by resolution and not ordinance; therefore, the word "shall" is deleted; 5) increase Administrative Review thresholds; 6) to allow additions or relocations to be placed closer to compatible adjacent parcels; 7) clarify the term "substantial" when related to increases in impact.

CHAPTER D ADMINISTRATIVE PROCESS

Section 1 Development Review Officer

A. Purpose

The purpose of this Section is to establish a review process for all developments requiring certification or approval by the DRO. Certification, approval, approval with conditions or denial of an application shall be based upon comments and recommendations from appropriate PBC departments. PBC divisions, and other local government agencies to the DRO. This Section also to establish standards for review, standards for certification, approval or denial for both legislative or administrative processes; to set limits on the administrative authority of the DRO to modify BCC or ZC approvals; and an the appeal process. The DRO shall perform the following functions:

1. Legislative Process

Review and determine certification of applications for BCC or ZC public hearing process. After the BCC or ZC hearing and approval of the application, the DRO shall review the approved development order for consistency with the BCC or ZC approved plan and conditions of approval, as applicable, under the Final DRO approval process; and,

Notes:

<u>Underlined language</u> indicates proposed new language.

Language crossed out indicates language proposed to be deleted.

.... (ellipses) indicates language not amended which has been omitted to save space.

Relocated language is shown as $\emph{italicized}$ with reference in parenthesis.

BCC Zoning Hearing

ARTICLE 2 – DEVELOPMENT REVIEW PROCESS SUMMARY OF AMENDMENTS

(Updated 07/31/09)

2. Administrative Process

Review and approval of applications for uses that have a "D" in Table 4.A.3.A-1, Use Matrix or Table 4.A.3.A, Thresholds for projects requiring DRO Approvals.

B. Application Types

1

2

3

4

5

6

7 8

9 10 11

12

13

14 15

16 17

18

19

20

21 22

23 24

25

26 27

28 29

30

31

32 33

34

35

36 37

38

39 40

41

42

43 44

45

46

47 48

49 50

51

52

53

54 55

56 57

58

59

60

61 62 63

64

65

66

67

 The following types of development shall require approval of a master plan, site plan, or subdivision, regulating plan and other types of plans listed in Art. 2.A.1.G.3, Plan Requirements by the DRO prior to the issuance of a building permit, commencement of any related land development activity, utilization of any use or approval granted by the BCC or ZC, or utilization of any use requiring approval by the DRO;

e. All new construction that creates, meets or exceeds the thresholds in Table 4.A.3.A-2, Threshold for Project Requiring DRO Approval;

C. Review Procedures

1. Staff Review

At least five days prior to the DRO review date, each applicant shall be provided a list of issues, if any, which must be addressed prior to approval of the application._[Ord. 2007-001] [Ord. 2008-003]

D.2. Application Requirements

Refer applications requirements to Art. 2.A.1.G.3, Plan Requirements. All applications to the DRO shall contain a plan of development, which graphically and in tabular form provides sufficient information for a decision to be rendered in accordance with the standards in Section.

1. Plan Requirements

At a minimum, all site plans and subdivision plans submitted to the DRO shall:

- a. Comply with the Technical Manual Requirements published by the Zoning Division;
- b. Comply with the Land Design Manual published by the Land Development Division; and
- c. Comply with all applicable requirements in this Code.

2. Subdivision Plan

All subdivision of land shall receive approval of a subdivision plan by the DRO prior to submission of a plat or other approval required by Article 11, SUBDIVISION, PLATTING, AND REQUIRED IMPROVEMENTS.

a. Exception

A minor subdivision may be exempt from this Section subject to the approval of a Plat Waiver pursuant to Article 11, SUBDIVISION, PLATTING, AND REQUIRED IMPROVEMENTS.

23. Action by the DRO

On the review date established by the DRO, the DRO shall inform each applicant of the revisions necessary for the application to receive <u>certification</u>, approval, <u>approval with conditions or denial</u>. Each applicant shall be provided a maximum of three working days to revise minor outstanding issues. Within seven working days after the review date, the DRO shall <u>certify</u>, approve, approve with conditions, not approve, deny, withdraw or postpone each application on the agenda after reviewing the recommendations and comments provided by the agency officers. The DRO shall not <u>certify or</u> approve a plan of development until the plan meets all applicable Code requirements, standards, policies, and <u>if applicable</u>, conditions of approval. [Ord. 2008-003]

[Renumber accordingly.]

3D. Effect of an Administrative Development Order Approved Approval by the DRO

A development order approved by the DRO shall have the following effect and authority:

- a. Any permitted uses may occur in conjunction with or in place of the approval use;
- b. A development order for a site plan or a subdivision plan shall apply to only the land legally described in the application submitted to, and found sufficient by, the DRO and shall run with the land for the life of the development order;
- c. A development order for a site plan or subdivision plan shall authorize only the particular site configuration, layout, design, level of impacts, and intensity/density which were approved by the DRO pursuant to the standards of this Code; and
- d. A development order for a site plan or subdivision may only be amended pursuant to the procedures and standards in this Section.

E. Standards for Administrative Approval

Prior to approval by the DRO, a site plan or subdivision plan shall comply with the following standards:

2. Consistency with Neighborhood Plans

The plan of development shall may be consistent with applicable neighborhood plans.

F. Conditions

1. DRO Authority

Notes:

<u>Underlined language</u> indicates proposed new language.

Language crossed out indicates language proposed to be deleted.

.... (ellipses) indicates language not amended which has been omitted to save space.

Relocated language is shown as *italicized* with reference in parenthesis.

BCC Zoning Hearing

11

12

13

14 15

21

28 29

38 39

48

66

67

ARTICLE 2 - DEVELOPMENT REVIEW PROCESS SUMMARY OF AMENDMENTS

The DRO shall have the authority to recommend conditions of approval for legislative development orders requiring BCC or ZC approval and impose conditions of approval for on a administrative development orders. which: Conditions of approval may be recommended or imposed to:

Code Compliance

Ensure compliance with Code requirements:

Ensure compatibility of the proposed development or use with surrounding land uses, address the location of uses on the site to minimize potential adverse off-site impacts, and ensure on-site safety;

Legal Documents

Require the execution of a unity of title, unity of control, shared parking and other legal documentation necessary to satisfy requirements of this Code;

Traffic Performance Standards

Require road construction necessary for the project to meet TPS including drainage, turn lanes, sidewalks, and signalization;

Agricultural Uses in the Urban Services Area (USA)

Reduce negative impacts from agricultural uses in the urban services area on surrounding properties including but not limited to: controlling objectionable odors, fencing, sound limitations, inspections, reporting or monitoring preservation areas, mitigation, and / or limits of operation; and

Allows specific requirements of the Code to be waived, provided the proposed development meets the specific requirements criteria for granting the waiver.

G. Administrative Review

The DRO may approve minor amendments to site plans, alternative landscape plans and subdivision plans, and approve new site plans, in accordance with the following procedures. [Ord. 2007-001] [Ord. 2008-003]

Amendments to BCC/ZC Approvals

The DRO shall have the authority to approve minor modifications to a development order approved by the BCC or ZC. An application for an amendment shall be submitted in accordance with Article 2.A.1, Applicability, and reviewed in accordance with the standards in Article 2.D.1.C, Review Procedures. Applications must be submitted on deadlines established on an Annual Zoning Calendar. The authority of the DRO to modify a BCC or ZC approved plan shall be limited to the following: [Ord. 2008-003]

- The relocation of no more than 25 percent of the total approved square footage or other area indicated as being covered by buildings or structures to portions of the site not previously covered.
 - Relocated square footage shall not be used to create additional freestanding buildings or structures; and
- b. An increase of no more than five percent in the total floor area of any building or structure, or outdoor area considered as square footage, provided that the increase does not exceed 4,000 5,000 square feet whichever is less; [Ord. 2008-003]
- 2)c.Additions to or relocations of B buildings and structures shall not be relocated constructed closer to perimeter property lines than shown on the plan approved by the BCC or ZC, unless the FLU designation, zoning district, or existing use of the adjacent parcel is compatible, pursuant to Art 1.I.2.C.55.
- ed. An overall increase of not more than ten percent of the height of any structure;
- de. Relocation of access points; and addition or deletion of internal access points; [Ord.
- ef. Relocation of open space or recreation areas, provided that the request does not result in a substantial change in the amount, configuration, or character of open space or recreation approved by the BCC or ZC; [Ord. 2008-003]
- The redesignation of phasing provided the request meets the intent of the development order; [Ord. 2008-003]
- The modification shall not substantially change or increase the impacts reviewed in the original development order; The applicant shall demonstrate compliance with Article 2.F, Concurrency (Adequate Public Facilities) for any increase in density or intensity beyond the original development order; [Ord. 2008-003]
- The modification shall not result in any substantial increase in traffic or determined by PBC The applicant shall demonstrate compliance with Article 12, Traffic Performance Standards without additional conditions of approval to ensure compliance. as determined by the County Engineer for any increase in traffic impact beyond what was reviewed and approved in the original development order; and [Ord. 2008-003]
- Requested uses shall remain in the location approved by the BCC, unless a condition of approval allows relocation. [Ord. 2008-003]

Notes:

<u>Underlined language</u> indicates proposed new language.

Language crossed out indicates language proposed to be deleted.

.... (ellipses) indicates language not amended which has been omitted to save space.

ARTICLE 2 – DEVELOPMENT REVIEW PROCESS SUMMARY OF AMENDMENTS

(Updated 07/31/09)

consistent with other Sections of this Article. Delete redundancy and establish consistency in format of

Code as the application form is already referenced in Art.2.A.1.G, Application Procedures, which specifies

Part 9. ULDC, Art. 2.D.2.C, Procedure (page 30 of 53), is hereby amended as follows:

1 2 3

4 5

6

7

8

9

10 11 12

17 18 19

20 21 22

23 24 25

31

Section 2 **Special Permit**

CHAPTER D

Reason for amendment:

C. Procedure Application Requirements

the forms and requirements for all zoning applications.

ADMINISTRATIVE PROCESS

Contents of Application

The application shall be submitted in a form established by the Zoning Director and made to the public. The applicant shall provide proof of a A business tax receipt must be obtained and all permits must be posted on the site prior to commencement of operation. If a survey is required, the applicant shall comply with any requirements pursuant to the survey shall indicate: the Technical Manual for application requirements. [Ord. 2007-013]

[Zoning] Amend title from Procedure to Application Requirements to be

- a. Location of existing and proposed signage;
- b. Square footage of the designated area;
- c. Location, setback, and footprint of tent, if applicable;
- d. Required setbacks for products (trees, etc); and
- Location where permit will be posted.

Part 10. ULDC, Table. 2.E.3.B, Time Limitation of Development Order for Each Phase (page 42 of 53), is hereby amended as follows:

Reason for amendment: [Zoning/ Industry] Industry requested amendment to allow two phases for an AGR- TMD. Proposed language would allow the commercial portion of an AGR TMD to be constructed and allow the residential portion to have received all COs within five years of the issuance of first CO for phase one.

(This space intentionally left blank.)

Notes:

Underlined language indicates proposed new language.

Language crossed out indicates language proposed to be deleted.

.... (ellipses) indicates language not amended which has been omitted to save space.

ARTICLE 2 – DEVELOPMENT REVIEW PROCESS SUMMARY OF AMENDMENTS

(Updated 07/31/09)

Table 2.E.3.B - Time Limitation of Development Order for Each Phase

| 1 | | | | | | |
|--|---|-----------------------------------|--|---|---|---|
| TYPE OF DEVELOPMENT ORDER | | MAXIMUM NUMBER OF PHASES | NEXT REQUIRED ACTION OR DEVELOPMENT ORDER | MAXIMUM TIME TO RECEIVE DEVELOPMENT PERMIT OR COMMENCE DEVELOPMENT | MAXIMUM LENGTH OF ADMINISTRA TIVE TIME EXTENSION ⁴ | ACTION UPON FAILURE TO COMPLY WITH TIME REQUIREMENT WITHOUT AN APPROVED TIME EXTENSION |
| | | | | | | |
| REZONING NONRESIDENT STANDARD DISTRICT Non-PDD or TE any variance(s)) | ZONING | 2 | Commence development ¹ | Three years ^{2,7} | Twenty-four months | BCC review pursuant to subsections Article 2.E.2.A, Suspension of Development Orders and Article 2.E.2.D, Failure to Comply with Conditions herein |
| CONDITIONAL USES CLASS A AND CLASS B, REQUESTED USES INCLUDING THOSE IN PDDs, and TDDs (Including any associated variance(s) | | 2 ⁵ | Commence development or utilize Conditional Use or Requested Use if no construction is required ¹ | Three years ^{2,7} | Twenty-four months | Pursuant to subsections Article 2.E.2.A, Suspension of Development Orders and Article 2.E.2.D, Failure to Comply with Conditions herein: Class A - BCC review; Class B - Zoning |
| NONRESIDENT NON PLANNE (PUD) | | 4 | Commence development ¹ | Three years ^{2,7} | Twenty-four months | Commission review BCC review pursuant to subsections Article 2.E.2.A, Suspension of Development Orders and Art.2.E.2.D herein |
| PDD: PUD; TDD: NEIGHBORHOO (Including any variance(s) | | no maximum | Record plat ^{6,8} | Three years ^{2,7} | Twelve Months ⁹ | BCC review pursuant to subsections Article 2.E.2.A, Suspension of Development Orders and Article 2.E.2.D, Failure to Comply with Conditions herein |
| | TMD IN THE | 4 <u>2 10</u> | Commence development ¹ | | | |
| TDD (Including any associated | TMD IN THE U/S TIER 4 Commence developmen | | | approval | Twenty-four months | BCC review pursuant to subsections Article 2.E.2.A, Suspension of Development Orders and Article 2.E.2.D, Failure |
| variance(s) | TMD IN ALL OTHER TIERS AND TDD | No maximum | Commence development ¹ | Three years ^{2,7} Or, for a TTD, as may be recommended by DRI or local government conditions of approval | | to Comply with Conditions herein |

(This space intentionally left blank.)

10

Notes:

<u>Underlined language</u> indicates proposed new language. Language crossed out indicates language proposed to be deleted.

.... (ellipses) indicates language not amended which has been omitted to save space.

ARTICLE 2 – DEVELOPMENT REVIEW PROCESS SUMMARY OF AMENDMENTS

(Updated 07/31/09)

1

Table 2.E.3.B - Time Limitation of Development Order for Each Phase Con't

| TYPE OF DEVELO | PMENT ORDER | MAXIMUM NUMBER OF PHASES | NEXT REQUIRED ACTION OR DEVELOPMENT ORDER | MAXIMUM TIME TO RECEIVE DEVELOPMENT PERMIT OR COMMENCE DEVELOPMENT | MAXIMUM LENGTH OF ADMINISTRATIVE TIME EXTENSION ⁴ | ACTION UPON FAILURE TO COMPLY WITH TIME REQUIREMENT WITHOUT AN APPROVED TIME EXTENSION | |
|---|--|-----------------------------------|--|---|--|--|--|
| DEVELOPMENT ORDERS, WHICH AT THE TIME OF CERTIFICATION | SITE PLAN | 2 | Commence development 1 | Four years ^{3,7} | Plan null and void undeveloped phas No extensions a site plan, permitted unplatted phases | | |
| DRO REVIEW AND APPROVAL, ARE NOT ASSO- CIATED WITH ANY OTHER DEVELOPMENT | FINAL SUB- DIVISION PLAN: NON- RESIDENTIAL | 2 | Commence development ¹ | Four years ^{3,7} | politikou | unplatted phases of a subdivision plan. | |
| ORDER THAT WHICH IS SUBJECT TO THE REQUIRE- MENTS OF Art. 2.E (THOSE LISTED ABOVE): | FINAL SUB- DIVISION PLAN: RESIDENTIAL | no maximum | Record plat | three years 3,7 | Twelve months ⁹ | | |
| | NON CON- CURRENT VARIANCES | N/A | Commence Development | One Year | 24 months | Variance becomes null & void if applicable | |

Ord. 2005 – 002] [Ord. 2006-004] [Ord. 2007-01] [Ord. 2008-003] [Ord. 2008-037]

Notes:

.... 10.

All Certificates of Occupancy for the second phase shall be issued no later than <u>five</u> years from the date of issuance of the first CO for the first phase.

U:\Zoning\CODEREV\2009\BCC Hearings\2009-01 Round\1 RPA 8-27\Exhibit B - Article 2 - Development and Review Process.docx

Notes:

40 41 42

<u>Underlined language</u> indicates proposed new language.

Language crossed out indicates language proposed to be deleted.

.... (ellipses) indicates language not amended which has been omitted to save space.

ARTICLE 3 – OVERLAYS & ZONING DISTRICTS SUMMARY OF AMENDMENTS

(Updated 07/08/09)

1 2 3

4 5 6

7

8

13 14

20 21 22 Part 1. ULDC, Table 3.B.2.A-1, Airport Use Regulations (page 16 of 155), is hereby amended as follows:

Reason for amendment: [County Attorney] Amend to allow a Place of Worship as a permitted use in all districts where they were previously allowed and to provide more definitive standards for review.

Table 3.B.2.A-4 Airport Use Regulations (Continued)

| Table dibizint 17th port doe regulatione (continued) | | | | | | | | | |
|--|----------------------------|-----------------------------|--|----------|------------------------------------|--|--|--|--|
| Use Type | Airport Related Uses | Non-Airport Related Uses | Corresponding Zoning District PDRs ⁽¹⁾ | Note (2) | Use Applicable to Specific Airport | | | | |
| | | Public and Civic Uses | | | | | | | |
| | | | | | | | | | |
| Place of Worship | | D - <u>P</u> | CG | 29 | All | | | | |
| | | | | | | | | | |
| [Ord. 2006-036] [Ord. 2008-003] | | | | | | | | | |

(This space intentionally left blank.)

Notes:

<u>Underlined language</u> indicates proposed new language. Language crossed out indicates language proposed to be deleted.

.... (ellipses) indicates language not amended which has been omitted to save space.

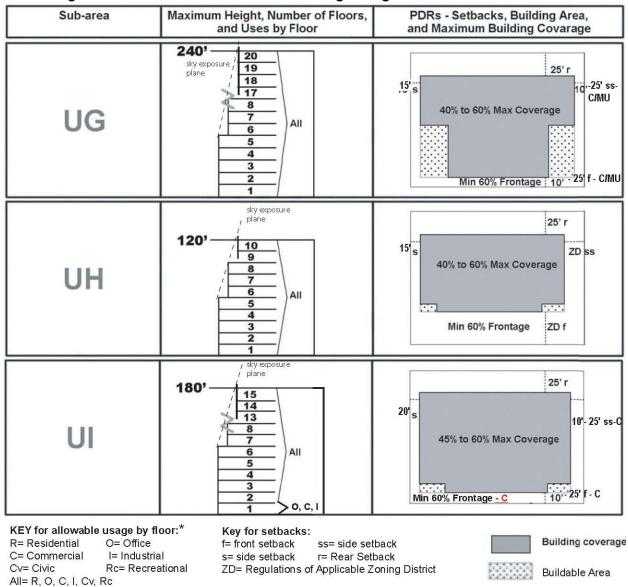
ARTICLE 3 – OVERLAYS & ZONING DISTRICTS SUMMARY OF AMENDMENTS

(Updated 07/08/09)

Part 2. ULDC, Figure. 3.B.15.F.4, WCRAO Sub-area Building Configurations and Lot Placement (page 44 of 155), is hereby amended as follows:

Reason for amendment: [WCRA] Amend to delete requirement for 60% Building Frontage for parcels with industrial uses, pending submittal of Phase II of WCRAO ULDC Amendment. See also table 3.B.15.F, WCRAO Sub-area PDRs, where 60% building frontage requirement only applies to commercial uses only.

Figure 3.B.15.F.4 - WCRAO Sub-area Building Configurations and Lot Placements



^{*} Use allowed by floor only where permitted by existing zoning district, and the mixed use provisions of Table 3.B.15.E-5, WCRAO Mixed Use.

[Ord. 2006-004]

(This space intentionally left blank.)

Notes:

<u>Underlined language</u> indicates proposed new language.

Language crossed out indicates language proposed to be deleted.

.... (ellipses) indicates language not amended which has been omitted to save space.

155), is hereby amended as follows:

1

Reason for amendment: [WCRAO] Amendments submitted by WCRA staff, to chain link and storage shed prohibitions for residential properties. The original intent of the WCRA was to address the slum and blighted conditions of the area and requires new commercial, mixed-use, and multi-family developments within the WCRAO to have an upgraded appearance. The prohibition of the chain link fence was also an attempt to eliminate the institutional appearance. There are limited alternative materials available for fencing and storage sheds in the Florida market. The preferred choices of aluminum picket or stucco clad sheds and asphalt roofing are too cost prohibitive for the residents even with the grant programs available The proposed modifications will allow unsightly yard equipment and tools to be through the CRA. properly enclosed and provide more flexibility without compromising the original design objective of improving the community's streetscape.

> Table 3 R 15 G - WCDAO Sunnlamentary Standards by Sub-Area

| | Table | 3.B.15.G – V | VCRAO Sup | oplementary | y Standards k | y Sub-Area | a | | | |
|--|-------------------------------|--------------------|------------------------------|----------------|--------------------|-----------------|-----------------|------|--|--|
| Su | ıb-areas | NR | NRM | NG | NC | UG | UH | UI | | |
| | | | | | | | | | | |
| Single Family | Dwelling Unit | 1,000 s.f. | 1,000 s.f. | - | - | - | - | - | | |
| Accessory Dv | velling | 300 s.f | 300 s.f | 300 s.f | - | ı | - | - | | |
| | | | | | | | | | | |
| Prohibited Ma | aterials <mark>-</mark> | Cha | | | | eave, or corrug | gated metal pai | nels | | |
| | Minimum Enclosed Living Area | | | | | | | | | |
| | | | | | | | | | | |
| Arcades and | Galleries ' | - | - | - | • | - | - | - | | |
| | | | | | | | | | | |
| Minimum Bui | Iding Depth | - | 20' | 20' | | 30' | - | 30' | | |
| | | | - | - | | - | - | - | | |
| Minimum Nur | nber of Floors | | | | | - | - | - | | |
| | | | Windo | ws and Doors | | | 1 | 1 | | |
| Minimum Gla | zing of Frontage ³ | - | | 3 | - | - | - | - | | |
| | | | Porches, Bal | conies and En | tryways | | 1 | 1 | | |
| | | 8' | 6' | 6' | _ | _ | _ | _ | | |
| | | - | | | | | | | | |
| | | | | | | | - | - | | |
| | | | 8750% of b | uilding façade | - | - | - | | | |
| | | | 5.0 | | | | | | | |
| Min/Max Balc | ony Length | | | | de | | | | | |
| | | 1 | | | | | 1 | ı | | |
| Location of S | urface Parking | - | | | | - | - | - | | |
| Driveways | | - | | | | - | - | - | | |
| Prohibited Materials Chain link, wire mesh, barbed wire, wood basket weave, or corrugated metal panels | | | | | | | | | | |
| Detached | Location | | | y structures. | - | - | - | - | | |
| Dotaciica | Setbacks | 5 | i' side or rear ⁶ | | - | - | - | - | | |
| Attached | Location | Setback a m | in. of 20' from f | ront façade | - | - | - | - | | |
| | | | | | | | | | | |
| See Article 7, I | Landscaping for pro | visions allowing f | or reduction in | Perimeter and | foundation plantin | g requirement | S. | | | |
| Min. Pervious | Surface Area | - | 20% | 20% | 20% | - | - | | | |
| | | | | Key | | | | | | |
| Subject | to the supplementar | y standards of th | ne lot's zoning o | district | | • | • | • | | |
| | | | | | | | | | | |

[Ord. 2006-004]

Notes:

- See Art. 3.B.15.G.3.d, Arcades and Galleries, Figure 3.B.15.G-4, WCRAO Arcade and Gallery Standards. Required second floor shall meet minimum frontage and depth requirements.
- See Art. 3.B.15.G.3.c, Fenestration Details Windows and Doors.
- Excludes stoops.
- 5. Access from the front or side may be permitted for lots with no rear street frontage.
- Minimum 20 foot setback shall be required for garages fronting on a street or alley. Chain link fences may be installed for the following: 6.
- - Single-family residential use provided a continuous native hedge is planted along the exterior side of the fence and adequate room for maintenance is provided along the property lines adjacent to public R-O-W. The hedge shall be maintained at the same height as the chain link fence. Black or green vinyl coated chain link fence may be installed along remaining perimeter property lines not adjacent to a public R-O-W
 - Nonresidential uses within the UI sub-area if the chain link fence is black or green vinyl coated

17 18 19

15 16

(This space intentionally left blank.)

Notes:

Underlined language indicates proposed new language.

Language crossed out indicates language proposed to be deleted.

.... (ellipses) indicates language not amended which has been omitted to save space.

ARTICLE 3 – OVERLAYS & ZONING DISTRICTS SUMMARY OF AMENDMENTS

(Updated 07/08/09)

Part 4. ULDC, Art. 3.B.15.G.1.a, Accessory Structures (page 45 of 155), is hereby amended as follows:

2 3 4

5

6

1

Reason for amendment: [WCRAO] Amend to allow single-family home owners to be exempt from architectural requirements for storage sheds, due to excessive cost of compliance and inability to use common storage sheds such as "Teds Sheds" or other affordable storage structure typically permitted elsewhere, subject to Building Code compliance.

7 8 9

10

11

12

13

14

15 16

CHAPTER B OVERLAYS

Section 15 WCRAO, Westgate Community Redevelopment Area Overlay

G. Supplementary Standards

- 1. Accessory and Prohibited Uses
 - a. Accessory Structures

Accessory structures shall be architecturally compatible with the principal building, with exception to accessory structures such as small sheds associated with single-family residences (excluding garages), when less than 150 square feet in size and ten feet in height, and completely screened from all public right-of-ways.

Part 5. ULDC, Art. 3.D.2.C, ZLL Design Standards, (page 66 of 155), is hereby amended as follows:

21 22 23

Reason for amendment: [Zoning] Amend to clarify standards on height limitation of structures for lots with ZLL sides that abuts or is separated from a rear property line of an adjacent lot and to add Ilustration.

242526

27

28

29 30

31

32

33

34

35

36

CHAPTER D PROPERTY DEVELOPMENT REGULATIONS (PDRs)

Section 2 PDRs for Specific Housing Types

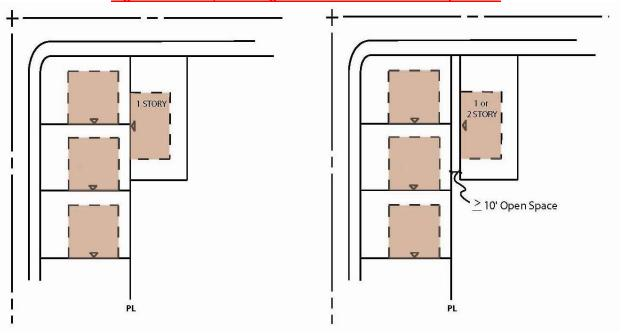
C. ZLL Design Standards

....

3. Height Limitation
Buildings or structures shall not exceed 35 feet in height. Lots with a ZLL side that abuts or is separated from the rear property line of an adjacent lot by less than 10 feet shall be limited to

one story in height.
[Renumber accordingly.]

Figure 3.D.2.C-8, ZLL Height Limitations Based on Separation



41

42

Part 6. ULDC, Art. 3.D.3.A.2.a, Hours of Operation, (page 69 of 155), is hereby amended as follows:

Notes:

<u>Underlined language</u> indicates proposed new language.

Language crossed out indicates language proposed to be deleted.

.... (ellipses) indicates language not amended which has been omitted to save space.

ARTICLE 3 – OVERLAYS & ZONING DISTRICTS SUMMARY OF AMENDMENTS

(Updated 07/08/09)

Reason for amendment: [Zoning] Amend clarify language for Hours of Operation as it applies to application and enforcement.

2 3 4

5

1

CHAPTER D PROPERTY DEVELOPMENT REGULATIONS (PDRS)

Section 3

District Specific Regulations

6 7

A. District Specific Regulations

8

Additional PDRs shall apply in certain districts as follows:

9 10

11 12 13

14 15 16

25 26 27

34 35

36

37 38 39

40

48 49 50

61

62

63

- All Standard Commercial, Public and Civic Uses Districts, PDDs and TDDs
 - a. Hours of Operation

Commercial, Public and Civic uses located within 250 feet of adjacent to a residential district shall not commence business activities, including deliveries and stocking, prior to 6:00 AM nor continue business activities later than 11:00 PM daily. Measurement shall be taken by drawing a straight line from the closest point on the perimeter of the residential district to the closest point on the perimeter of the exterior wall, structure, or bay, housing the non-residential use.

1) Existing Uses

Uses existing prior to this amendment may comply with the requirements existing at the time the use was established, unless modified by a subsequent development order.

Exemptions

Uses owned or operated by a governmental entity that provide essential services for the public, as determined by the Zoning Director, shall be exempt from these standards.

ULDC, Art. 3.E.1.A, General [Related to PDD's] (pages 70-72 of 155), is hereby Part 7. amended as follows:

Reason for amendment: [Zoning] Minor revisions and glitch corrections 1) Clarify applicability to previous approvals that are now subject to PDD standards; 2) Amend prior approvals rezoning requirement to delete unusable automatic rezoning language, and add language outlining when a rezoning is required; and, 3) delete redundant provisions outlined otherwise in Art. 1, 2 or other PDD standards.

CHAPTER E PLANNED DEVELOPMENT DISTRICTS (PDDS)

Section 1 General

A. General

Purpose and Intent

The purpose of (PDDs) is to provide opportunities for development patterns which exceed the expectations of the standard zoning districts, and allow for the creative use of land, sult in quality development. The types of development addressed in this Chapter include those encouraged by the Managed Growth Tier System (MGTS) in the Plan. The intent of this Chapter is to encourage ingenuity, and imagination on the part of, architects, landscape architects, engineers, planners, developers, and builders to create development that promotes sustainable living, addresses traffic impacts, encourages alternative modes of transportation, creates logical street and transportation networks, preserves the natural environment, enhances the built environment, provides housing choices, provides services to the community, encourages economic growth, encourages infill development and redevelopment, and minimizes impacts on surrounding areas through the use of flexible and innovative land development techniques.

Applicability

In addition to the other Articles in this Code, the requirements of this Chapter shall apply to all PDDs, modifications to previously approved PDDs, and modifications to previously approved special exceptions for planned developments, unless otherwise stated.

Previous Approvals

Previously approved planned developments with a valid development order that does not conform to provisions in this Code shall be considered conforming in accordance with Art. 1.E, Prior Approvals. Nonconforming uses shall comply with 1.F, Nonconformities, and any other applicable requirements, unless stated otherwise herein. [Relocated from below, previously Nonconforming Standards.]

Development Order Amendment

Any DOA to a prior approval, including but not limited to additional requested uses, changes exceeding the thresholds for DRO amendments.

Notes:

Underlined language indicates proposed new language.

Language crossed out indicates language proposed to be deleted.

.... (ellipses) indicates language not amended which has been omitted to save space.

ARTICLE 3 – OVERLAYS & ZONING DISTRICTS SUMMARY OF AMENDMENTS

(Updated 07/08/09)

Zoning process requiring BCC approval, shall be required to rezone to a PDD. An exception shall be permitted where the affected area of the request does not include all property owners and consent cannot be obtained.

2. Additional Requested Uses

Previously approved "Additional Requested Uses" shall remain conforming uses, and may be modified or expanded, subject to a DOA Approval. [Ord. 2005 – 002] [Relocated from below, previously Nonconforming Standards]

b. Government Facilities

A parcel of land in any FLU category that supports government facilities shall be exempt from the PDD threshold provisions. [Ord. 2007-013] [Relocated from below, previously Thresholds/Government Facilities.]

3. Conflicts

If a conflict exists between this Chapter and other Articles in this Code, the provisions of this Chapter shall apply to the extent of the conflict.

4. Nonconforming Standards

Previously approved planned developments with a valid development order that does not conform to provisions in this Code shall be considered conforming. Nonconforming uses shall comply with Article 1.E, PRIOR APPROVALS, and any other applicable requirements. [Relocated above to Previous Approvals.]

a. Additional Requested Uses

Previously approved "Additional Requested Uses" shall remain conforming uses, and may be modified or expanded, subject to a DOA Approval. [Ord. 2005 - 002] [Relocated above to Previous Approvals]

5. Thresholds

PDDs approved after the effective date of this Code shall meet or exceed the minimum threshold requirements of the applicable PDD. The minimum thresholds shall not apply to previously approved planned developments.

a. Government Facilities

A parcel of land in any FLU category that supports government facilities shall be exempt from the PDD threshold provisions. [Ord. 2007-013] [Relocated above to Applicability.]

6. Development Order

Issuance of a development order for a PDD shall be deemed to authorize an amendment to the Official Zoning Map.

a. Zoning Map Amendment

Before any land is designated as a PDD on the Official Zoning Map, it shall receive approval pursuant to the standards and procedures in Article 2.B.1, Official Zoning Map Amendment (Rezoning).

1) Exception

Previously approved special exceptions for planned developments are hereby zoned to the corresponding PDD. The Official Zoning Map shall be administratively amended to reflect the corresponding PDD designation on land with previously approved special exceptions for planned developments. In cases of uncertainty, the Zoning Director shall decide which PDD designation to apply.

b. Conditions

The BCC may impose conditions of approval in a development order for a PDD to protect the public health, welfare, and safety; to ensure compliance with the Plan and the requirements of this Code; to ensure off-site road improvements are provided to address the traffic impacts associated with the project; to ensure compatibility between land uses; to prevent or minimize any potential for adverse impacts on the public, adjacent properties, and surrounding communities; and to ensure quality development. The property owner shall be responsible for compliance with conditions of approval imposed by the BCC.

c. Successive Owners

Conditions imposed by the BCC shall run with the land and shall be binding on all successors with interest in the DRO approval property.

d. Development Permits

A development permit shall not be issued for any land development in a PDD, nor shall any land development activity commence within a PDD, prior to approval of a site plan or subdivision by the DRO for the affected area.

e. Property Development Regulations (PDRs)

Land development shall be governed by the PDRs in this Code, the development order, and the regulations indicated on the most recent approved master plan, site plan, or subdivision plan.

Notes:

<u>Underlined language</u> indicates proposed new language.

Language crossed out indicates language proposed to be deleted.

.... (ellipses) indicates language not amended which has been omitted to save space.

ULDC, Art. 3.E.1.B, Future Land Uses and Density (page 72 of 155), is hereby amended

21 22

23

24 25

26

27

28

29 30

31

32

33

34

35 36

37 38 39

40

41

42

43

44 45

46

47

48

49

50 51 52

Part 8.

as follows:

Reason for amendment: [Zoning/Planning] 1) Change title of section to better reflect contents; 2) amend title of FLU/Zoning table to be consistent with that used for Standard Districts; 3) Amend Table 3.E.1.B, PDD Corresponding Land Use to delete CL and CLO MXPD, as such is not permitted by the Plan; 4) Re-order contents of section to cluster all FLU related items together, and to allow uses to be located immediately prior to Use Matrices; 5) Amend split land use provisions to recognize projects with multiple FLU designations (i.e. amend to further incentivize consolidation of parcels and use of PDDs, recognizing need to limit any transfer of intensity so as to respect FAR limits, while retaining density transfer provisions in accordance with density transfer language located within the Implementation section of the FLU Element); 6) Delete incorrect density reference "...unless otherwise indicated..."; and, 7) Reference Section of Plan which allows for HR 25% minimum density requirement waiver.

B. Future Land Uses and FLU Consistency, FAR, Density, and Use Standards

Future Land Use (FLU) Designation

The FLU designation which correspond to each PDD are indicated in Table 3.E.1.B-21, FLU Designation and PDD Corresponding Planned Development Districts Land Use.

Table 3.E.1.B – FLU Designation and PDD Corresponding Land Use Planned Development **Districts**

| | AGR ² | RR | LR1 | LR2 | LR3 | MR5 | HR8 | HR12 | HR18 | MLU | EDC |
|------|------------------|----|-----|-----|-----|-----|-----|------|------|-----|-----|
| PUD | х | Х | х | х | х | х | х | Х | х | х | |
| MHPD | | х | х | х | х | х | х | Х | х | | |

| | AGR ¹ | RR | CL | СН | CLO | СНО | IND | INST | CRE | MLU | EDC |
|------|------------------|----|----|----|-----|-----|-----|------|-----|-----|-----|
| MUPD | | | х | х | х | х | х | х | х | х | х |
| MXPD | | | × | х | X | х | | | | х | х |
| PIPD | | | | | | | х | | | Х | х |
| RVPD | | х | | | | | | | Х | | |

Notes:[Ord. 2008-037]

- Check (x) indicates the PDD corresponds to the FLU designations. Any application for a rezoning to a PDD shall be to a PDD that corresponds to a FLU designation. [Ord. 2008-037]
 - PDDs in the AGR Tier are limited to the 80/20 PUD OR 60/40 PUD. [Ord. 2006-004]

2. PDDs Split by FLU Designations

Residential

Uses allowed, PDRs, and density and intensity shall be determined by the land use designation on the affected area. In the U/S Tier, density Density may be transferred from one portion of the project to another based on the gross acreage of the project.

Nonresidential

Uses allowed, PDRs, and intensity for the entire PDD shall be governed by the less intense land use designation.

3. Density

Computation

Density shall be based on the gross acreage of the planned development. Fractions shall be rounded down to the nearest whole number. [Relocated from below.]

Minimum Density

The minimum density which may be imposed by the BCC in a PUD is indicated in Table 3.E.1.B-23, PUD Density. An applicant may voluntarily agree to a lesser density. The Planning Director may waive the minimum density requirement in the HR FLU designations by up to 25 percent, per the FLUE minimum density exemption Section of the Plan. [Relocated from below.]

Maximum Density

The maximum density shall only be awarded to a PUD meeting the goals, policies and objectives in the Plan. The maximum density allowed in a PUD is indicated in Table 3.E.1.B-23, PUD Density. The actual density granted by the BCC to a planned development may be less than the maximum density allowed. [Relocated from below.]

1) Density Bonus Programs

A PDD may qualify for additional units over the maximum density pursuant to Art. 5.G.1, Workforce Housing Program (WHP), Art. 5.G.2, Transfer of Development Rights, or other density bonus program allowed by the Plan. [Ord. 2005 - 002] [Relocated from below.]

Notes:

Underlined language indicates proposed new language.

Language crossed out indicates language proposed to be deleted.

.... (ellipses) indicates language not amended which has been omitted to save space.

47

ARTICLE 3 – OVERLAYS & ZONING DISTRICTS SUMMARY OF AMENDMENTS

(Updated 07/08/09)

Table 3.E.1.B-23 - PUD Density

| | , | | | | | | | | | | | | | | |
|---------|-----------------|-----|-------------|---------|-------------|---------|----------|------------|----------|--|--|--|--|--|--|
| | AGR | RR | LR1 | LR2 | LR3 | MR5 | HR8 | HR12 | HR18 | | | | | | |
| MIN | 0.5 du/ac | (1) | 0.5 du/ac | 1 du/ac | 2 du/ac | 3 du/ac | 5 du/ac | 5 du/ac | 5 du/ac | | | | | | |
| MAX | 1 du/ac | (2) | 1 du/ac | 2 du/ac | 3 du/ac | 5 du/ac | 8 du/ac | 12 du/ac | 18 du/ac | | | | | | |
| [Ord. 2 | [Ord. 2006-004] | | | | | | | | | | | | | | |
| Notes: | • | | | | | | | | | | | | | | |
| 1. 7 | The minimum | | sity in the | | lesignation | | D are as | follows: R | | | | | | | |

unit/20 acres; RR10 0.5 unit/10 acres; RR5 – 0.5 unit/5 acres; RR2.5 – 0.5 unit/2.5acres. The maximum density in the RR FLU designations for a PUD are as follows: RR20 – unit/20 acres; RR10 – 1 unit/10 acres; RR5 – 1 unit/5 acres; RR2.5 - 1 unit/2.5acres.

[Relocated from below.]

d. MXPD/PIPD

Density in a MXPD or PIPD shall be determined by the underlying residential FLU designation and correspond to Table 3.E.1.B-23, PUD Density. Land with a commercial or industrial land use designation without an underlying residential land use designation shall be assigned a compatible residential density by the Planning Director in accordance with the Plan. [Relocated from below.]

MLU

Density in a MLU land use designation shall be determined by the underlying residential FLU designation(s) and correspond to Table 3.E.1.B-23, PUD Density. Land without an underlying residential land use designation(s) shall be assigned a compatible residential density by the Planning Director in accordance with FLUE Policy 4.4.2-b of the Plan.

[Relocated from below.]

43. Uses Allowed

54. Use Regulations

Density

Computation

Density shall be based on the gross acreage of the planned development, unless indicated. Fractions shall be rounded down to the nearest whole number. [Relocated above]

Minimum Density

The minimum density which may be imposed by the BCC in a PUD is indicated in Table 3.E.1.B-23, PUD Density. An applicant may voluntarily agree to a lesser density. The Planning Director may waive the minimum density requirement in the HR FLU designations by up to 25 percent. [Relocated above]

Table 3.E.1.B-23 - PUD Density

| | AGR | RR | LR1 | LR2 | LR3 | MR5 | HR8 | HR12 | HR18 |
|---------|-------------|----------------|-------------|----------------|----------------|----------|--------------------|------------|-----------|
| MIN | 0.5 du/ac | (1) | 0.5 du/ac | 1 du/ac | 2 du/ac | 3 du/ac | 5 du/ac | 5 du/ac | 5 du/ac |
| MAX | 1 du/ac | (2) | 1 du/ac | 2 du/ac | 3 du/ac | 5 du/ac | 8 du/ac | 12 du/ac | 18 du/ac |
| [Ord. 2 | 2006-004] | | | | | | | | |
| Notes: | ļ. | | | | | | | | |
| 4. 1 | The minimum | dens | sity in the | RR FLU d | lesignation | for a PU | D are as | follows: R | R20 - 0.5 |

unit/20 acres; RR10 0.5 unit/10 acres; RR5 - 0.5 unit/5 acres; RR2.5 - 0.5 unit/2.5acres. The maximum density in the RR FLU designations for a PUD are as follows: RR20 unit/20 acres; RR10 - 1 unit/10 acres; RR5 - 1 unit/5 acres; RR2.5 - 1 unit/2.5acres

[Relocated above]

Maximum Density

The maximum density shall only be awarded to a PUD meeting the goals, policies and objectives in the Plan. The maximum density allowed in a PUD is indicated in Table 3.E.1.B-23, PUD Density. The actual density granted by the BCC to a planned development may be less than the maximum density allowed. [Relocated above]

Density Bonus Programs

A PDD may qualify for additional units over the maximum density pursuant to Art. 5.G.1, Workforce Housing Program (WHP), Art. 5.G.2, Transfer of Development ther density bonus program allowed by the Plan. [Ord. 2005 - 002] [Relocated above]

MXPD/PIPD

Density in a MXPD or PIPD shall be determined by the underlying FLU designation and correspond to Table 3.E.1.B-23, PUD Density. Land with a commercial or industrial land use designation without an underlying residential land use designation shall be assigned a compatible residential density by the Planning Director in accordance with the Plan. [Relocated above]

Notes:

Underlined language indicates proposed new language.

Language crossed out indicates language proposed to be deleted.

.... (ellipses) indicates language not amended which has been omitted to save space.

17 18 19

> 20 21

MLU

Density in a MLU land use designation shall be determined by the underlying FLU designations and correspond to Table 3.E.1.B-23, PUD Density. Land without an underlying residential land use designations shall be assigned a compatible residential density by the Planning Director in accordance with the Plan. [Relocated above]

Part 9. ULDC, Table 3.E.1.B, PDD Use Matrix (pages 73 - 79 of 155), is hereby amended as follows:

Reason for amendment: [Zoning/Planning] 1) Correction to Table 3.E.1.B, PDD Use Matrix to delete CL and CLO MXPD and all related uses, as such is not permitted by FLUE Policy 4.4.6-a, of the Plan; 2) allow an enclosed auction as a requested use approval in a MUPD. The use is currently allowed in Use Matrix in standard IL Zoning District and this amendment will ensure consistency in use charts; 3) [Industry] request of Land Design South to allow a Type I Restaurant designation located in the Urban/Suburban (U/S), Exurban and Rural Tiers; 4) to allow a Place of Worship as a permitted use in all districts where they were previously allowed and to provide more definitive standards for review; and, 5) to clarify standards for hobby breeders located in the AR/USA district.

Table 3.E.1.B - PDD Use Matrix

| | | | PUD |) | | | | N | IUPI | D | | | | MX | PD | | | PIPD |) | | | |
|---------------------------------------|-----|-----|------|------|-----|-----|------|------|------|-------|-------|----|----------|-----|------------|---|----|------|----|---|---|-----|
| | | ı | Pods | S | | Li | and | Use | Des | signa | atior | าร | | and | | - | Us | e Zo | ne | | | |
| Use Type | R | С | R | С | Α | С | С | С | С | С | ı | 1 | C | С | C | С | I | С | 1 | М | R | N |
| 000 Type | Е | 0 | Е | ı | G | L | Н | L | Н | R | N | N | Ł | Н | Ł | Н | N | 0 | N | н | ٧ | 0 |
| | S | М | С | ٧ | R | | | 0 | 0 | | D | S | | | 0 | 0 | D | М | D | Р | Р | Т |
| | | | ļ | ļ | 1 | | ļ | | | ļ | | Т | | | | | 1 | | 1 | D | D | E |
| | | | | | Р | | | | | | | | | | | | L | | G | | | |
| Residential Uses Single Family P 12: | | | | | | | | | | | | | | | | | | | | | | |
| Single Family | Р | | | | | | | | | | | | | | | | | | | | | 122 |
| Zero Lot Line Home | Р | | | | | | | | | | | | ₽ | Р | ₽ | Р | | | | | | 142 |
| Townhouse | Р | | | | | | | | | | | | ₽ | Р | ₽ | Р | | | | | | 132 |
| Multi-Family | Р | | | | | | | | | | | | ₽ | Р | ₽ | Р | | | | | | 87 |
| Mobile Home Dwelling | | | | | S | | | | | | | | | | | | | | | Р | | 85 |
| Accessory Dwelling | S | | | | S | | | | | | | | | | | | | | | | | 1 |
| Congregate Living Facility, Type 1 | Р | | | | | | | | | | | | | | | | | | | | | 34 |
| Congregate Living Facility, Type 2 | R | | | s | | | | | | | | | S | s | | | | s | | | | 34 |
| Congregate Living Facility, Type 3 | R | R | | R | | R | R | R | R | | | R | R | R | R | R | | | | | | 34 |
| Estate Kitchen | Р | | | | | | | | | | | | | | | | | | | | | 48 |
| Farm Residence | | | | | | | | | | | | | | | | | | | | | | 50 |
| Farm Worker Quarters | | | | | Р | | | | | | | | | | | | | | | | | 51 |
| Garage Sale | Р | | | | Р | | | | | | | Р | P | Ρ | Q . | Ρ | | | | Р | | 60 |
| Guest Cottage | Р | | | | | | | | | | | | | | | | | | | | | 66 |
| Home Occupation | Р | | | | Р | | | | | | | | ₽ | Р | ₽ | Р | | | | Р | | 70 |
| Kennel Type I (Private) | Р | | | | | | | | | | | | | | | | | | | | | 73 |
| Nursing Or Convalescent Facility | | R | | R | | R | R | | | | | D | R | R | | | | | | | | 90 |
| Security Or Caretaker Quarters | | s | | s | S | s | s | s | s | s | s | S | Ş | s | S | s | s | s | S | s | S | 119 |
| [Ord. 2005-002] [Ord. 2006- | 036 | [Or | d. 2 | 007- | 001 | [Oi | d. 2 | 008- | 037 | | | | | | | | | | | | | |

Notes:

- Permitted by right
- D Permitted subject to approval by the DRO
- Permitted in the district only if approved by Special Permit
 Permitted in the district only if approved by the Board of County Commissioners (BCC) as a requested use. S R

(This space intentionally left blank.)

Notes:

22 23 24

25 26

Underlined language indicates proposed new language.

Language crossed out indicates language proposed to be deleted.

.... (ellipses) indicates language not amended which has been omitted to save space.

ARTICLE 3 – OVERLAYS & ZONING DISTRICTS SUMMARY OF AMENDMENTS

(Updated 07/08/09)

1 2 3

(This space intentionally left blank.)

Table 3.E.1.B - PDD Use Matrix cont'd

| | | | DUIT | | | | | | | | × 00 | | | | DD | | | | | | | |
|---|----------|-----|------|---|---|-----|------|-------|--------------|------|----------|---|---|---------------|----|---|----|------|----|---|---|------|
| | | | PUD | | | | | N | IUP I | ע | | | | MX | | | | PIPE | , | | | |
| | | ı ı | Pods | | | ı | Land | Use | Des | igna | tions | s | | Land esign | | | Us | e Zo | ne | | | |
| | R | С | R | С | Α | С | С | С | С | С | ı | ı | c | С | c | С | ı | С | ı | М | R | N |
| Use Type | Е | О | Е | 1 | G | L | н | L | н | R | N | N | Ł | н | Ł | н | N | 0 | N | н | ٧ | 0 |
| | s | М | С | ٧ | R | | | 0 | 0 | | D | s | | | 0 | 0 | D | М | D | Р | Р | Т |
| | | | | | 1 | | | | | | | Т | | | | | 1 | | 1 | D | D | Е |
| | | | | | Р | | | | | | | | | | | | L | | G | | | |
| | <u> </u> | | | | | Com | merc | ial L | Jses | | | | | | | | | | | | | |
| Adult Entertainment | | | | | | | | | | | | | | | | | s | s | | | | 2 |
| Auction, Enclosed | | R | | | | | Р | | | Р | <u>R</u> | | | | | | | Р | | | | 16 |
| Auction, Outdoor | | | | | | | R | | | R | R | | | | | | Р | Р | Р | | | 16 |
| Auto Paint Or Body Shop | | R | | | | | R | | | | R | | | | | | Р | Р | Р | | | 17 |
| Auto Service Station | | R | | | | R | R | | | | R | | R | R | | | Р | Р | Р | | | 18 |
| Bed And Breakfast | D | D | | | | s | s | s | s | s | | | S | s | S | s | | s | | | | 20 |
| Broadcast Studio | | R | | | | R | Р | R | Р | Р | Р | | R | R | R | R | Р | Р | | | | 21 |
| Building Supplies | | R | | | | | R | | | | | | | R | | | | Р | | | | 22 |
| Butcher Shop, Wholesale | | | | | | | R | | | | Р | | | R | | | Р | Р | Р | | | 23 |
| Car Wash | | R | | | | | R | | | | Р | | | R | | | Р | Р | Р | | | 25 |
| Catering Service | | | | | | | | | | | | | | | | | | | | | | 26 |
| Contractor Storage Yard | | | | | | | | | | | Р | | | | | | Р | | Р | | | 35 |
| Convenience Store | | Р | | | | Р | Р | | | | | | P | Р | ₽ | Р | | Р | | Р | Р | 36 |
| Convenience Store With Gas Sales | | | | | | | R | | | | R | | | R | | | R | Р | | | | 37 |
| Day Labor Employment Service | | R | | | | | R | | | | R | | | | | | | Р | | | | 41 |
| Dispatching Office | | | | | | | R | | | | | | | R | | | Р | Р | Р | | | 42 |
| Dog Day Care | | | | | | | R | | | | | | | R | | | Р | R | | | | 43 |
| Financial Institution | | R | | | | R | Р | R | Р | | | | R | Р | R | Р | | Р | | | | 55 |
| Flea Market, Enclosed | | Р | | | | | R | | | | | | | R | | | | Р | | | | 57 |
| Flea Market, Open | | | | | | | R | | | | | | | | | | | R | | | | 58 |
| Funeral Home or Crematory | | Р | | | | R | R | | | | | R | | R | | | | Р | | | | 59 |
| Green Market | | | | | | | | | | | | | | | | | | | | | | 64 |
| Hotel, Motel, SRO, Rooming And Boarding | | | | | | | R | | R | R | | | | R | | R | | Ρ | | | | 72 |
| Kennel, Type II (Commercial) | | R | | | | | R | | | | | | | R | | | | | | | | 74-1 |
| Kennel, Type III (Commercial - Enclosed) | | R | | | | R | R | | | | | | R | R | | | | | | | | 74-2 |
| Kiosk | | | | | | Р | Р | Р | Р | Р | | | ₽ | Р | ₽ | Р | Р | Р | Р | | | 75 |
| Landscape Service | | R | | | | | R | | | | Р | | | R | | | Р | Р | Р | | | 77 |
| Laundry Services | <u> </u> | R | | | | Р | Р | Р | Р | | | | ₽ | Р | ₽ | Р | Р | Р | | Р | Р | 78 |

[Ord. 2005-002] [Ord. 2004-051] [Ord. 2006-036] [Ord. 2007-001] [Ord. 2008-037]

Notes:

- P Permitted by right
- D Permitted subject to approval by the DRO
- S Permitted in the district only if approved by Special Permit
 - Permitted in the district only if approved by the Board of County Commissioners (BCC) as a requested use.

14

(This space intentionally left blank.)

Notes:

<u>Underlined language</u> indicates proposed new language.

Language crossed out indicates language proposed to be deleted.

.... (ellipses) indicates language not amended which has been omitted to save space.

ARTICLE 3 – OVERLAYS & ZONING DISTRICTS SUMMARY OF AMENDMENTS

(Updated 07/08/09)

Table 3.E.1.B - PDD Use Matrix cont'd

| | PUD | | | | | | | | IUPI |) | | | | МХ | PD | | ı | PIPD | | | | |
|--------------------------------------|------|-------|------|------|------|----------|------|------|------|------|------|---|---|----|------------|---|----|------|--------|---|---|-----|
| | | ı | Pods | 5 | | L | and. | Use | Des | igna | tion | s | _ | | l Use | - | Us | e Zo | ne | | | |
| | R | С | R | С | Α | С | С | С | С | С | ı | 1 | C | С | C | С | ı | С | ı | М | R | N |
| Use Type | Е | 0 | Е | ı | G | L | н | L | н | R | N | N | L | н | L | н | N | 0 | N | н | v | o |
| | s | м | С | v | R | | | 0 | 0 | | D | s | | | 0 | 0 | D | м | D | Р | Р | т |
| | | | | | , | | | | | | | т | | | | | , | | , | D | D | Е |
| | | | | | P | | | | | | | | | | | | Ĺ | | , G | | | _ |
| | | | | | • | | Con | nmei | cial | Use | s | | | | | | | | | | | |
| Lounge, Cocktail | | R | | | | R | Р | | Р | Р | | | R | Р | | R | | Р | | | | 79 |
| Medical Or Dental Office | | Р | | | | Р | Р | Р | Р | | | | P | Р | ₽ | Р | | Р | | | | 83 |
| Monument Sales, Retail | | | | | | Р | Р | | | | | | ₽ | Р | | | | Р | | | | 86 |
| Office, Business Or Professional | | Р | | | | Р | Р | Р | Р | | | | ₽ | Р | ₽ | Р | | Р | | | | 91 |
| Parking Garage, Commercial | | Р | | | | | R | | R | R | | | | | | | | Р | | | | 95 |
| Parking Lot, Commercial | | R | | | | | R | | R | Ρ | | | | | | | | | | | | 96 |
| Pawnshop | | | | | | | R | | | | | | | | | | | | | | | 97 |
| Personal Services | | Р | | | | Р | Р | Ρ | Р | | | | P | Р | ф. | Ρ | | Р | | Р | | 98 |
| Printing And Copying Services | | Р | | | | Р | Р | Ρ | Р | | | | 면 | Ρ | Q L | Ρ | | Р | | | | 100 |
| Repair And Maintenance, General | | R | | | | | R | | | | Р | | | | | | Р | Р | Р | | | 107 |
| Repair Services, Limited | | Р | | | | Р | Р | Ρ | Р | | Р | | ₽ | Р | ₽ | Р | | Р | | | | 108 |
| Restaurant, Type I | | R | | | | <u>R</u> | R | | R | | | | | R | | R | | R | | | | 109 |
| Restaurant, Type II | | R | | | | R | D | R | R | R | | | R | D | R | R | | R | | | | 111 |
| Retail Sales, Auto | | Р | | | | Р | Р | | | | | | 면 | Ρ | Q L | Ρ | | Р | | | | 113 |
| Retail Sales, General | | Р | | | | Р | Р | | | | | | 면 | Ρ | Q L | Ρ | | Р | | | | 114 |
| Retail Sales, Mobile Or Temporary | | s | | | | | | | | | | | S | s | | | | S | | | | 115 |
| Self-Service Storage | | | | | | R | R | | | | Р | | | | | | Р | R | Р | | | 120 |
| Theater, Drive-In | | | | | | | R | | | R | | | | | | | | R | | | | 128 |
| Theater, Indoor | | R | | | | | R | | | Р | | | | R | | | | | | | | 129 |
| Towing Service And Storage | | | | | | | | | | | Р | | | | | | Р | | | | | 130 |
| Vehicle Sales And Rental | | R | | | | R | R | | | | | | R | R | | | | R | | | | 135 |
| Veterinary Clinic | | R | | | | R | Р | R | Р | | | | R | R | R | R | | Р | | | | 136 |
| Vocational School | | R | | | | R | Р | | Р | | Р | D | R | R | | R | | Р | | | | 137 |
| Work/Live Space | | Р | | | | Р | Р | Р | Р | | | | ₽ | Р | ₽ | Р | | Р | | | | 141 |
| [Ord. 2005-002] [Ord. 2006-004 |] [0 | rd. 2 | 007- | 001] | [Ord | d. 20 | 07-0 | 13] | | | | | | | | | | | | | | |

Notes:

- Permitted by right
- D S R Permitted subject to approval by the DRO
- Permitted in the district only if approved by Special Permit

 Permitted in the district only if approved by the Board of County Commissioners (BCC) as a requested use.

(This space intentionally left blank.)

Notes:

<u>Underlined language</u> indicates proposed new language. Language crossed out indicates language proposed to be deleted.

.... (ellipses) indicates language not amended which has been omitted to save space.

ARTICLE 3 – OVERLAYS & ZONING DISTRICTS SUMMARY OF AMENDMENTS

(Updated 07/08/09)

Table 3.E.1.B - PDD Use Matrix cont'd

| | | | PUD | | | | | N | IUPC |) | | | | | PD | | | PIPD |) | | | |
|--------------------------------------|------|-----------|------|------------|-----|-------|------------|-----------|-----------|-----------|----------------|------------|---|------------|----|-----------|----|------------|----|------------|---|------|
| | | ı | Pods | . | | ı | _and | Use | Desi | gnat | ions | 3 | | Land | | | Us | e Zo | ne | | | |
| | R | С | R | С | Α | С | С | С | С | С | ī | ı | C | C | C | С | 1 | С | ı | М | R | N |
| Use Type | E | 0 | E | ı | G | L | Н | L | Н | R | N | N | L | Н | Ŀ | Н | N | 0 | N | н | v | 0 |
| 71 | S | М | С | v | R | _ | " | 0 | 0 | '` | D | S | - | •• | 0 | 0 | D | М | D | P | P | Т |
| | 3 | IVI | C | ٧ | , | | | U | 0 | | U | | | | • | U | | IVI | | | | i i |
| | | | | | / | | | | | | | Т | | | | į | / | | 1 | D | D | E |
| | | | | | Р | | | | | | | | | | | | L | | G | | | |
| Airport Holinad 9 Landing | Pι | ıblic | and | Civic | Use | s | | | ı | | - 1 | | ı | <u> </u> | | | | | | | | |
| Airport, Helipad & Landing Strip | | | | | | | | | | R | R | | | | | | R | | R | | | 10 |
| Assembly, Nonprofit Institutional | | R | | R | | R | R | | | R | | R | R | R | R | R | | R | | | | 14 |
| Assembly, Nonprofit Membership | | | | R | | R | R | R | R | R | | R | R | R | R | R | | R | | | | 15 |
| Cemetery | | | | R | | | | | | | | | | | | | | | | | | 27 |
| Place Of Worship | | <u>RP</u> | | R <u>P</u> | | ₽P | R <u>P</u> | <u>RP</u> | <u>RP</u> | <u>RP</u> | | R <u>P</u> | R | R <u>P</u> | R | <u>RP</u> | | R <u>P</u> | | R <u>P</u> | | 29 |
| College Or University | | | | R | | R | R | R | R | R | R | R | R | R | | | | R | | | | 30 |
| Day Camp | | | Р | Р | | | R | | | Р | | Р | | R | | | | | | | | 39 |
| Day Care, General | | R | | R | | R | R | R | R | R | | R | R | R | R | R | R | R | R | R | R | 40 |
| Day Care, Limited | | Р | | Р | | Р | Р | Р | Р | Р | Р | Р | ₽ | Р | ₽ | Р | Р | Р | Р | Р | Р | 40 |
| Government Services | | Р | | Р | | Р | Р | Р | Р | Р | Р | Р | ₽ | Р | ₽ | Р | Р | Р | Р | Р | Р | 63 |
| Hospital Or Medical Center | | R | | | | R | R | | R | | | R | R | R | | R | | R | | | | 71 |
| Kennel, Type IV (Animal Shelter) | | | | | | R | R | | | | | R | R | R | | | | | | | | 74-3 |
| School, Elementary Or Secondary | | | | R | | R | R | R | R | | | D | R | R | | R | | R | | | | 118 |
| | | | | | | | Rec | reatio | on U | ses | | | | | | | | | | | | |
| Arena, Auditorium Or Stadium | | R | | | | | R | | | R | | | | R | | | | | | | | 12 |
| Campground | | | | | | | | | | Р | | | | | | | | | | | Р | 24 |
| Entertainment, Indoor | | R | | | | R | R | | | Р | | | R | R | | | | Р | | | | 45 |
| Entertainment, Outdoor | | R | | | | R | R | | | Р | D | | R | R | | | | Р | | | | 46 |
| Fitness Center | | R | Р | R | | R | R | | R | Р | | | R | Р | | Р | | Р | | | | 56 |
| Golf Course | | | R | | | R | R | R | R | R | R | | R | R | R | R | Р | | P | Р | R | 62 |
| Gun Club, Enclosed | | | | | | | R | | | R | R | | | | | | Р | R | Ρ | | | 67 |
| Gun Club, Open | | | | | | | | | | R | | | | | | | | | | | | 67 |
| Gun Range, Private | | | | | | | | | | | | | | | | | Р | R | Р | | | 68 |
| Marine Facility | | R | R | | | | R | | R | R | | | | R | | R | | Р | | | | 82 |
| Park, Passive | Р | Р | Р | Р | R | Р | Р | Р | Р | Р | | Р | P | Р | ₽ | Р | Р | Р | Р | Р | Р | 93 |
| Park, Public | | | Р | Р | | R | Р | | | Р | Р | Р | R | Р | R | Р | | Р | | R | R | 94 |
| Special Event | | S | S | S | | S | S | | | S | S | S | S | S | | | | S | S | | | 124 |
| Zoo | | | | | | | R | | | R | | | | | | | | | | | | 143 |
| [Ord. 2005-002] [Ord. 2006-004] | [Ord | d. 20 | 06-0 | 13] [| Ord | . 200 | 8-03 | 7] | | | | | | | | | | | | | | |
| Notes: | | | | | | | | | | | | | | | | | | | | | | |

2

- P Permitted by right
- **D** Permitted subject to approval by the DRO
- **S** Permitted in the district only if approved by Special Permit
- $\textbf{R} \ \ \text{Permitted in the district only if approved by the Board of County C} \underline{\text{Ommissioners (BCC)}} \ \text{as a requested use}.$

(This space intentionally left blank.)

Notes:

<u>Underlined language</u> indicates proposed new language. Language crossed out indicates language proposed to be deleted.

.... (ellipses) indicates language not amended which has been omitted to save space.

ARTICLE 3 – OVERLAYS & ZONING DISTRICTS SUMMARY OF AMENDMENTS

(Updated 07/08/09)

Table 3.E.1.B - PDD Use Matrix cont'd

| | | | PUD |) | | | | N | IUPI |) | | | | MX | PD | | | PIPD |) | | | |
|---|----------|----------|----------|---|----------|---|-------|------|-------|------|-------|----------|---|----------|----|---|----|----------|----------|---|---|-----|
| | | | Pods | | | ı | and. | Hec | Dec | iana | tion | e | | Land | | | He | e Zo | ne | | | |
| | | | | | ı | | | | | | illon | 3 | | sign | | | US | | ille | | | |
| | R | С | R | С | Α | С | С | С | С | С | ı | I | C | С | C | С | I | С | ı | М | R | N |
| Use Type | Е | 0 | Е | ı | G | L | Н | L | Н | R | N | N | Ł | Н | Ł | Н | N | 0 | N | Н | ٧ | 0 |
| | s | М | С | ٧ | R | | | 0 | 0 | | D | s | | | 0 | 0 | D | М | D | Р | Р | Т |
| | | | | | 1 | | | | | | | Т | | | | | 1 | | 1 | D | D | E |
| | | | | | Р | | | | | | | | | | | | L | | G | | | |
| | <u> </u> | <u> </u> | <u> </u> | | <u> </u> | - | Agric | ultu | ral U | Ises | | <u> </u> | | <u> </u> | | | | <u> </u> | <u> </u> | | | |
| Agriculture, Bona Fide | | | | | Р | | | | | | | | | | | | | | | | | 3 |
| Agriculture, Light Manufacturing | | | | | | | | | | | | | | | | | | | | | | 4 |
| Agriculture, Packing Plant | | | | | | | | | | | | | | | | | | | | | | 5 |
| Agriculture, Research/Development | | | | | | Р | Р | Р | Р | Р | Р | Р | | | | | Р | | Р | | | 3.1 |
| Agriculture, Sales And Service | | | | | | | Р | | | | | | | | | | | Р | | | | 6 |
| Agriculture, Storage | | | | | | | | | | | | | | | | | | | | | | 7 |
| Agriculture, Transshipment | | | | | | | | | | | Р | | | | | | Р | | Р | | | 8 |
| Aviculture, Hobby Breeder | | | | | P | | | | | | | | | | | | | | | | | 19 |
| Community Vegetable Garden | | | | | | | | | | | | | | | | | | | | | | 32 |
| Equestrian Arena, Commercial | | | | R | | | | | | Р | | | | | | | | | | | | 47 |
| Farmers Market | | | | | | | Р | | | Р | | | | Р | | | Р | Р | Р | | | 52 |
| Farrier | | | | | | | | | | | | | | | | | | | | | | 53 |
| Groom's Quarters | Р | | | | Р | | | | | | | | | | | | | | | | | 65 |
| Nursery, Retail | | Р | | | Р | | Р | | | | | | | Р | | | | Р | | | | 88 |
| Nursery, Wholesale | | | | | Р | | | | | | | | | | | | Р | | Р | | | 89 |
| Potting Soil Manufacturing | | | | | | | | | | | | | | | | | | | | | | 99 |
| Produce Stand | | | | | | | | | | | | | | | | | | | | | | 101 |
| Shadehouse | | | | | Р | | | | | | | | | | | | | | | | | 121 |
| Stable, Commercial | | | | | Р | | | | | Р | | | | | | | | | | | | 125 |
| Stable, Private | Р | | | | Р | | | | | | | | | | | | | | | | | 126 |
| Sugar Mill Or Refinery | | | | | | | | | | | | | | | | | | | Р | | | 127 |
| [Ord. 2005-002] [Ord. 2006-036] [Ord. 2008-037] | | | | | | | | | | | | | | | | | | | | | | |

[Ord. 2005-002] [Ord. 2006-036] [Ord. 2008-037] Notes:

8 9 10

- P Permitted by right
- D Permitted subject to approval by the DRO
- Permitted in the district only if approved by Special Permit
- R Permitted in the district only if approved by the Board of County Commissioners (BCC) as a requested use.

(This space intentionally left blank.)

Notes:

<u>Underlined language</u> indicates proposed new language. Language crossed out indicates language proposed to be deleted.

.... (ellipses) indicates language not amended which has been omitted to save space.

ARTICLE 3 – OVERLAYS & ZONING DISTRICTS SUMMARY OF AMENDMENTS

(Updated 07/08/09)

Table 3.E.1.B - PDD Use Matrix cont'd

| | | F | PUE |) | | | | M | UPD |) | | | | MXI | | | | PIPD | l | | | |
|----------------------------------|---|---|-----|---|--------|-------|-----|-----|------|-------|-------|---|---|-------------|---|---|--------|------|----|--------|--------|--------|
| | | F | od | s | | L | and | Use | Desi | ana | tions | | | and sign | | | Us | e Zo | ne | | | |
| Use Type | R | С | R | С | Α | C | С | C | C | C | I | ı | C | C | C | С | I | C | I | М | R | N |
| озс турс | E | 0 | E | 1 | G | L | Н | L | Н | R | N | N | Ł | Н | Ł | Н | N | 0 | N | Н | ٧ | 0 |
| | S | M | С | ٧ | R / | · | | 0 | 0 | | D | S | | | 0 | 0 | D / | М | D | P D | P D | T E |
| | | | | | P | | | | | | | • | | | | | Ĺ | | G | U | D | _ |
| | ' | | | | Util | ities | and | Exc | avat | ion l | Uses | 3 | | | | | | | | | | |
| Air Curtain Incinerator | | | | | | | | | | | | | | | | | | | | | | 9 |
| Air Stripper, Remedial | | | | | | | | | | | | | | | | | | | | | | 11 |
| Chipping And Mulching | | | | | | | | | | | Р | | | | | | Р | | Р | | | 28 |
| Communication Cell Sites On | | | | | | | | | | | | | | | | | | | | | | 31 |
| Wheels (COW) Tower, Mobile | | | | | | | | | | | | | | | | | | | | | | |
| Communication Panels, Or | В | D | D | D | | D | D | D | D | D | Р | D | Đ | D | Ð | D | Р | Р | Р | | | 31 |
| Antennas, Commercial | | | | | | | | | | | | | | | _ | | • | | • | | | |
| Communication Tower, | | | | | | | D | | | | R | R | | R | | | Р | Р | Р | | | 31 |
| Commercial | | | | | | | | | | | | | | | | | | | • | | | |
| Composting Facility | | | | | | | | | | | Р | | | | | | Р | | Р | | | 33 |
| Electric Power Facility | | R | | | | | R | | R | R | R | | | | | | R | R | R | | | 44-1 |
| Electric Transmission Facility | | R | | | | | R | | R | R | R | | | | | | R | R | R | | | 44-2 |
| Excavation, Agricultural | | | | | Р | | | | | | | | | | | | | | | | | 49 |
| Excavation, Type I | | | | | | | | | | | | | | | | | | | | | | 49 |
| Excavation, Type II | Р | Р | Р | Р | Р | Р | Р | Р | Р | Р | Р | Р | ₽ | Р | ₽ | Р | Р | Р | Р | Р | Р | 49 |
| Excavation, Type III A | | | | | | | | | | | | | | | | | | | R | | | 49 |
| Excavation, Type III B | | | | | | | | | | | | | | | | | | | R | | | 49 |
| Recycling Center | | | | | | | Р | | | | Р | | ₽ | | | | Р | Р | Р | | | 103 |
| Recycling Collection Station | | S | | S | | S | S | S | S | S | S | S | S | S | S | S | S | S | S | | | 106 |
| Recycling Drop-Off Bin | | S | S | S | | S | S | S | S | S | S | S | S | S | S | S | S | S | S | S | | 104 |
| Recycling Plant | | | | | | | | | | | Р | | | | | | Р | Р | Р | | | 105 |
| Sanitary Landfill Or Incinerator | | | | | | | | | | | | | | | | | | | | | | 117 |
| Solid Waste Transfer Station | | | | | | | R | | R | R | R | R | | | | | Р | R | Р | | | 123 |
| Utility, Minor | Р | Р | | Р | | Р | Р | Р | Р | Р | Р | Р | ₽ | Р | P | Р | Р | Р | Р | Р | Р | 134 |
| Water Or Treatment Plant | | | | R | | | R | | R | R | R | | | R | | R | Р | | Р | R | R | 139 |

[Ord. 2005-002] [Ord. 2006-004] [Ord. 2007-001]

Notes:

2

4 5 6

- P D S R Permitted by right

- Permitted subject to approval by the DRO
 Permitted in the district only if approved by Special Permit
 Permitted in the district only if approved by the Board of County Commissioners (BCC) as a requested use.

(This space intentionally left blank.)

Notes:

<u>Underlined language</u> indicates proposed new language. Language crossed out indicates language proposed to be deleted.

.... (ellipses) indicates language not amended which has been omitted to save space.

ARTICLE 3 – OVERLAYS & ZONING DISTRICTS SUMMARY OF AMENDMENTS

(Updated 07/08/09)

Table 3.E.1.B - PDD Use Matrix cont'd

| | | ıa | - | | | | | | | | | | | | | | | | | | | |
|--------------------------------|----|-----|------|---|---|----|-------|------|------|------|-------|----|----|------|------|----|----|------|----|---|---|-----|
| | | - 1 | PUD |) | | | | M | IUPI | D | | | | ΜX | PD | | F | PIPD |) | | | |
| | | | | | | | | | | | | | L | and | Use | 9 | | | | | | |
| | | F | Pods | 3 | | La | and l | Jse | Des | igna | atior | าร | De | sign | atio | ns | Us | e Zo | ne | | | |
| | R | С | R | С | Α | С | С | С | С | С | 1 | 1 | C | С | C | С | 1 | С | 1 | М | R | N |
| Use Type | Е | 0 | Е | | G | L | н | L | н | R | N | N | Ł | н | E | н | N | 0 | N | н | v | 0 |
| | | | | | | _ | •• | | | 1 | | | _ | •• | | | | | | | | |
| | S | M | С | ٧ | R | | | 0 | 0 | | D | S | | | 0 | 0 | D | М | D | Р | Р | T |
| | | | | | 1 | | | | | | | Т | | | | | 1 | | 1 | D | D | E |
| | | | | | Р | | | | | | | | | | | | L | | G | | | |
| | | | | | | lı | ndus | tria | l Us | es | | | | | | | | | | | | |
| Asphalt Or Concrete Plant | | | | | | | | | | | R | | | | | | | | Р | | | 13 |
| Data Information Processing | | | | | | Р | Р | | Р | | Р | | ₽ | Р | | Р | Р | Р | Р | | | 38 |
| Film Production Studio | | | | | | | Р | | Р | R | Р | | | | | | Р | Р | Р | | | 54 |
| Gas And Fuel, Wholesale | | | | | | | | | | | R | | | | | | | | Р | | | 61 |
| Heavy Industry | | | | | | | | | | | R | | | | | | R | | Р | | | 69 |
| Laboratory, Research | | | | | | R | R | R | R | R | Р | R | R | R | | | Р | R | Р | | | 76 |
| Machine Or Welding Shop | | | | | | | | | | | Р | | | | | | Р | | Р | | | 80 |
| Manufacturing And Processing | | | | | | R | R | R | R | R | Р | | | | | | Р | | Р | | | 81 |
| Medical Or Dental Laboratory | | Р | | | | Р | Р | Р | Р | | | | | | | | Р | | | | | 84 |
| Salvage Or Junk Yard | | | | | | | | | | | R | | | | | | | | R | | | 116 |
| Transportation Facility | | | | | | | | | | | | | | | | | Р | | Р | | | 133 |
| Truck Stop | | | | | | | | | | | R | | | | | | R | | R | | | 131 |
| Warehouse | | | | | | | R | | | | Р | | | | | | Р | | Р | | | 138 |
| Wholesaling, General | | | | | | | | | | | Р | | | | | | Р | | Р | | | 140 |
| [Ord. 2005-002] [Ord. 2004-040 |)] | | | | | | | | | | | | | | | | | | | | | - |

Notes:

1

2 3 4

5

6

7 8

9 10

11

12

13 14

15

16 17

18 19

20

21

22 23

24

25

26

27

28

29

30 31

32 33

34

35

- Permitted by rights
 Permitted subject to approval by the DRO
- Permitted in the district only if approved by Special Permit
- Permitted in the district only if approved by the Board of County Commissioners (BCC) as a requested use.

Part 10. ULDC, Art. 3.E.1.C.2.h, Parking (page 82 of 155), is hereby amended as follows:

Reason for amendment: [Zoning] Amend to modify parking ratios of PDDs to be consistent with standard districts and to address hotels and similar uses. Permitted uses in a PIPD require the application of a more restrictive parking standard based on a min/max parking range. This amendment would give the applicant the option to calculate parking spaces based on (a) Min/Max. parking standards in Art. 3 or (b) Art. 6, Minimum Off-Street Parking and Loading Requirements.

CHAPTER E PLANNED DEVELOPMENT DISTRICTS (PDDs)

Section 1 General

C. Objectives and Standards

2. Performance Standards

Planned developments shall comply with the following standards:

Parking

Parking for residential uses located within a PDD shall comply with Article 6, PARKING. The DRO may require a covenant to be recorded limiting the affected area to a specific use or uses.

Nonresidential Uses

Nonresidential uses located within a PDD may apply the parking standards indicated in Table 6.A.1.B, Minimum Off-Street Parking and Loading Requirements or the minimum/maximum parking standards below. The site plan shall clearly indicate which parking standards are being utilized for the entire site. Parking for nresidential uses shall comply with the following requirements:

a) Minimum/Maximum Parking Standards

- (1) Minimum: one space per 250 square feet of GFA (4/1000)
- (2) Maximum: one space per 166.66 square feet of GFA (6/1000)

b) Exceptions

(1) Requested Uses

Parking for requested uses may comply with Table 6.A.1.B-1, Minimum Off-Street Parking and Loading Requirements. The DRO may require a covenant to be recorded limiting the affected parking area to a specific use or uses.

(2)-MLU/EDC

Notes:

Underlined language indicates proposed new language.

Language crossed out indicates language proposed to be deleted.

.... (ellipses) indicates language not amended which has been omitted to save space.

ARTICLE 3 – OVERLAYS & ZONING DISTRICTS SUMMARY OF AMENDMENTS

(Updated 07/08/09) Parking for large scale and regional facilities in excess of 500,000 gross 2 square feet may be reduced to one space per 333.33 square feet of GFA 3 (3/1000)**Shared Parking** 4 5 The minimum number of parking spaces required may be reduced in 6 accordance with Article 6.A.1.D.10, Shared Parking. 7 8 9 10 Part 11. ULDC, Art. 3.E.1.D, Application Requirements [Related to PDDs] (page 83 of 155), is 11 hereby amended as follows: 12 13 Reason for amendment: [Zoning] Clarify what applicants need to provide to ZC/BCC/DRO for plan submittals. At Public hearing stage, applicant shall only show critical details while at Final DRO, all other 14 required details will be shown. Also, the Technical Manual should be referenced for application 15 16 requirements. Explain the difference between Preliminary and Final Plans. Relocate this Section to Art.3.E.1.A.7. This section specifies general requirements for all PDDs and TDDs. 17 18 PLANNED DEVELOPMENT DISTRICTS (PDDS) CHAPTER E 19 20 Section 1 General D. Application Requirements 21 22 23 24 25 by the DRO. 26 1. Master Plan Site Plan, or Subdivision Plan 27 28 29 30 31 and the requirements for each PDD. 32 **General** 33 34 35 36 37

a rezoning to a PDD, the applicant shall comply with In addition to the requirements in Article 2.B.1, Official Zoning Map Amendment (Rezoning), Art.2.A.1.G.1, Application Procedure, General and Art.2.A.1.G.2, Plan Requirements-the following information for certification and final approval

Art.2.A.1.G.2, Plan Requirements for preparation of plan(s) and plan labeling requirements. The BCC shall approve a master plan for the following PDDs: PUD, RVPD, MHPD, PIPD, and any planned development or combination of PDDs, in a MLU or EDC. The master plan shall be designed in accordance with the objectives and standards in this Section

The master plan shall be the controlling document for the PDD. All development, access density, and intensity in the PDD shall be consistent with the master plan. All site plans, subdivisions and plats shall be consistent with the master plan. In cases of conflict between plans, the most recent approved master plan by the DRO shall control to the extent of the conflict. Preliminary development plans approved in accordance with Ord. 92-7 shall be considered master plans.

ba. Effect of BCC Approval on Plans

Approval of a preliminary master plan, site plan or subdivision plan, as applicable, by the BCC shall be binding upon the landowners subject to the development order, their successors and assignees, and shall constitute the development regulations for the land. Development of the land shall be limited to the uses, density, intensity, access, configuration, and all other elements and conditions set forth on the master plan(s) and in the Development Order. Administrative modifications to a master or site plan may only be allowed in accordance with Article 2.D.1, Development Review Officer and Art.2.A.1.G.2, Plan Requirements. In granting an approval, the BCC relies on the oral and written representations of the petitioner both on the record and as part of the application process. Deviations from or violation of these representations shall cause the approval to be reviewed by the BCC as a DOA.

All land within the boundaries of a M master ₽ plan shall be designated one of the use types indicated in Table 3.E.1.B-22, PDD Use Matrix.

Exceptions

Perimeter landscape buffers, water management tracts not located in pods, canals, primary streets, open space, and similar areas allowed by the DRO.

dc. Tabular Data

Each pod shall clearly indicate the acreage and proposed density/intensity. Tabular data for the entire project shall be provided in a form acceptable to the DRO.

Site Plan/Subdivision Approval Required

All land shown on a master plan shall receive approval of a site plan and/or subdivision plan by the DRO, in accordance with. Article 2.D.1, Development Review Officer.

The applicant may, submit a conceptual site plan with the application for a PUD. The conceptual site plan may be preliminary in nature and reflect the general layout and design of the PUD. A conceptual site plan is not required to meet the technical

Notes:

38

39

40

41

42 43

44

45

46

47 48

49

50

51 52

53

54 55

56

57

58

59 60

61 62 63

64 65

Underlined language indicates proposed new language.

Language crossed out indicates language proposed to be deleted.

.... (ellipses) indicates language not amended which has been omitted to save space.

13

14

21 22

23 24

31

39

requirements of the DRO and is intended as a graphic representation of the project only for presentation purposes.

fd. Density

The number of units shown on a site plan or subdivision plan shall correspond to the master plan.

ge. Intensity

The intensity (e.g. square feet, beds, seats, no. of children/occupants/rooms, etc.) shown on a site plan or subdivision plan shall correspond to the master plan.

The BCC shall approve a site plan for the following PDDs: MXPD, MUPD, equivalent previously approved planned developments, Optional Residential pods in a PUD, and requested uses. The site plan shall be designed in accordance with the objectives and standards in this Chapter, the requirements for each planned development, the standards adopted by the DRO, and this Code.

a. General

The site plan shall be the controlling document for the PDD. All development, access, density, and intensity in the PDD shall be consistent with the site plan. All subdivisions and plats shall be consistent with the site plan.

Regulating Plan

The BCC shall approve a regulating plan for all new PDD's and the affected area of modifications to previously approved PDD's, Regulating plans shall be consistent with the PBC Zoning Division Technical Manual, consisting of a comprehensive graphic and written description of the project. At a minimum, the regulating plan shall consist of the following information, drawn to scale or labeled with dimensions: [Ord. 2005 - 002] [Ord. 2004-040]

Contents

At a minimum, the regulating plan shall consist of the following information, drawn to scale or labeled with dimensions: [Ord. 2004-040]

- 1) street cross sections, including sidewalks, bike lanes, street trees, on street parking and lighting;
- typical lot layouts for each housing type, including building envelope, screen enclosure/pool setbacks, and driveway access;
- focal point details;
- landscape buffer details (plan view and cross section); 4)
- median landscape detail, if applicable; 5)
- 6) bus shelter detail, if applicable;
- 7) master sign program/plan;
- 8) elevations, if submitted pursuant to Art. 5.C, Design Standards;
- 9) pedestrian circulation plan in accordance with Art. 3.E, Planned Development Districts (PDDS);
- 10) phasing plan in accordance with Art. 2.D.1, Development Review Officer;
- 11) screening details;
- 12) exemplary features;
- 13) public amenities;
- 14) details of entry features; and
- 15) neighborhood parks.

Design Standards Alternative

Items a.1), a.4), a.5), and a.7) above shall be required to be shown on a Regulating Plan at time of submittal of the application for DRO review (Public Hearing). Items a.2), a.3), a.6), and a.8) through a.15), as may be applicable, shall be indicated in the Design Standards subject to approval by the BCC. [Ord. 2004-040]

Modifications to a planned development with a valid development order shall comply with 2.A.1.G.2, Plan Requirements and Article 2.D.1, Development Review Officer.

Modifications by the DRO to a Master Plan, Site Plan, Subdivision Plan or Regulating

In addition to Article 2.D.1, Development Review Officer, the DRO shall have the authority to approve modifications to a master plan, subdivision plan, site plan or regulating plan approved by the BCC or ZC, subject to the following limitations. In the case of a conflict with Art.2.A.1.G.2, Plan Requirements and Art. 2, Development Review Procedures, the following standards shall apply. Modifications, which do not comply with these procedures and <u>requirements</u> Art. 2, Review Procedures, or this Section shall require approval by the BCC.

Consistency

Modifications shall be consistent with the representations regarding the original approval, the conditions of approval, and the development order. Modifications which change the original goals or intent of the project, such as reduce internal trip capture, reduce nonvehicular circulation or cross access, reduce the amount of affordable housing without a

Notes:

Underlined language indicates proposed new language.

Language crossed out indicates language proposed to be deleted.

.... (ellipses) indicates language not amended which has been omitted to save space.

ARTICLE 3 – OVERLAYS & ZONING DISTRICTS SUMMARY OF AMENDMENTS

(Updated 07/08/09)

| | corresponding decrease in density, or reduce the amount of land allocated to the |
|----|--|
| | preservation of agriculture, farmland, or wetlands, shall require approval by the BCC. |
| b. | Pods |
| | The re-designation of a pod from one type to another shall require approval by the BCC |
| | The reconfiguration of pods may be approved by the DRO only if determined to be an |
| | improvement to the project and no adverse impact on adjacent properties. |
| | 1 , , , , , , , , , , , , , , , , , , , |
| | |

Part 12. ULDC, Art. 3.E.2.A.2. Applicability [Related to PUD] (page 89 of 155), is hereby amended as follows:

Reason for amendment: [Zoning] Add reference to Art. 3.E.1.A.2,a., Previous Approvals (Related to General), to ensure consistent application of rezoning standards and DOA to "previously approved uses."

CHAPTER E PLANNED DEVELOPMENT DISTRICTS (PDDs)

17 Section 2 Planned Unit Development (PUD)

A. General

2. Applicability

The requirements of this Section shall apply to all PUDs, modifications to previously approved PUDs, and modifications to previously approved special exceptions for PUDs, unless otherwise stated. Refer to Art. 3.E.1.A.2.a, Previous Approvals for additional requirements.

Part 13. ULDC, Art. 3.E.3.A.2. Applicability [Related to MUPD] (page 103 of 155), is hereby amended as follows:

Reason for amendment: [Zoning] Consolidate two redundant sections into one. Add reference to Art. 3.E.1.A.2,a., Previous Approvals (Related to General), to ensure consistent application of rezoning standards and DOA to "previously approved uses."

CHAPTER E PLANNED DEVELOPMENT DISTRICTS (PDDs)

Section 3 Multiple Use Planned Development (MUPD)

A. General

2. Applicability

The requirements of this Section shall apply to all MUPDs, modifications to previously approved MUPDs, and modifications to previously approved special exceptions for large-scale community or regional shopping centers (30,000 square feet or 50,000 square feet of total floor area or more), Planned Commercial Developments (PCDs), Planned Neighborhood Commercial Developments (PNCDs), Planned General Commercial Developments (PGCDs), Planned Office Business Parks (POBPs) and Planned Industrial Developments (PIDs), unless otherwise stated. Refer to Art. 3.E.1.A.2.a, Previous Approvals for additional requirements.

a. Previous Approvals

Modifications to previously approved special exceptions for a PNCD, PCD, PGCD, large-scale community or regional shopping center (30,000 square feet or 50,000 square feet of total floor area or more), POBP, or PID shall comply with this Section.

Part 14. ULDC, Art. 3.E.5.A.2. Applicability [Related to PIPD] (page 109 of 155), is hereby amended as follows:

Reason for amendment: [Zoning] Add reference to Art. 3.E.1.A.2,a., Previous Approvals (Related to General), to ensure consistent application of rezoning standards and DOA to "previously approved uses."

CHAPTER E PLANNED DEVELOPMENT DISTRICTS (PDDs)

58 Section 5 Planned Industrial Park Development (PIPD)

A. General

2. Applicability

Notes:

Underlined language indicates proposed new language.

Language crossed out indicates language proposed to be deleted.

.... (ellipses) indicates language not amended which has been omitted to save space.

ARTICLE 3 – OVERLAYS & ZONING DISTRICTS SUMMARY OF AMENDMENTS

(Updated 07/08/09)

The requirements of this Section shall apply to all PIPDs, modifications to previously approved PIPDs, and modifications to previously approved special exceptions for PIPDs, unless otherwise stated. Refer to Art. 3.E.1.A.2.a, Previous Approvals for additional requirements.

5 6 7

2

3

4

Part 15. ULDC, Art. 3.E.6.A.2. Applicability [Related to MHPD] (page 112 of 155), is hereby amended as follows:

8 9 10

Reason for amendment: [Zoning] Add reference to Art. 3.E.1.A.2,a., Previous Approvals (Related to General), to ensure consistent application of rezoning standards and DOA to "previously approved uses.

11 12 13

14

15

16 17

18 19

PLANNED DEVELOPMENT DISTRICTS (PDDs)

Section 6 Mobile Home Planned Development District (MHPD)

A. General

2. Applicability

The requirements of this Section shall apply to all MHPDs, modifications to previously approved MHPDs, and modifications to previously approved special exceptions for MHPDs, unless otherwise stated. Refer to Art. 3.E.1.A.2.a, Previous Approvals for additional

Part 16. ULDC, Table 3.F.1.F - Traditional Development Permitted Use Schedule (page 118 of 155), is hereby amended as follows:

24 25 26

Reason for amendment: [County Attorney] Amend to allow a Place of Worship as a permitted use in all districts where they were previously allowed and to provide more definitive standards for review

27 28

Table 3.F.1.F - Traditional Development Permitted Use Schedule

| District | | | | | N | | | | | | |
|------------------|-----|-----------------------------|-----------------------|---------|------------------------------|-----|----|-------|-----------|----------|--------|
| Tier | U | rban/Suburban (| U/S) | Rural | U/S | Ex/ | Α | GR | 0 | | |
| Pods | Res | Neighborhood Center (NC) | Open Space/ Rec | Res | Res NC Open Space/ Rec | | | Rural | Dev. | Preserve | E S |
| | | P | ublic and | Civic L | lses | | | | | | |
| | | | | | | | | | | | |
| Place of Worship | | <u>RP</u> | | | <u>RP</u> | | RP | RP | <u>RP</u> | | 29 |
| | | | | | | | | | | | |

[Ord. 2005 – 002] [Ord. 2005-041] [Ord. 2006-004] [Ord. 2006-013] [Ord. 2008-037]

- Permitted by right.
- Permitted subject to approval by the DRO.
- Permitted in the district only if approved by Special Permit.
- Requested Use.
- R Requested [Ord. 2005-002]

29 30 31

32 33

Part 17. ULDC, Art. 3.F.2.A.6, Signage [Related to TDDs] (page 133 of 155), is hereby amended

34 35 36 Reason for amendment: [Zoning / County Administration] Amend to: a) clarify the requirement for compatibility with architecture and site elements; b) clarify wall sign placement; c) allow free-standing signs in an AGR-TMD; and d) clarify the use of A-frame signs.

37 38

39

40

CHAPTER F TRADITIONAL DEVELOPMENT DISTRICTS

Section 2 **General Standards**

A. Applicability

The following standards shall apply to all TDD's:

41 42

Signage

47

All signs shall be located on site in a manner that ensures consistency within the development; with site, architectural, and landscape plans; site layout; ultimate maturity of vegetation; and, final architectural elevation. When preparing a sign plan the applicant shall and give attention to the placement of the sign to provide clear visibility for the

Notes:

<u>Underlined language</u> indicates proposed new language.

Language crossed out indicates language proposed to be deleted.

.... (ellipses) indicates language not amended which has been omitted to save space.

ARTICLE 3 – OVERLAYS & ZONING DISTRICTS SUMMARY OF AMENDMENTS

(Updated 07/08/09)

tenants. In addition to the regulations in Art. 8, Signage, the following sign regulations shall apply:

a. Building-Mounted Signs

Building-mounted signs, including wall signs, awning and canopy signs, and projecting signs are allowed shall be permitted, subject to the standards of Art. 8, Signage, and the following additional requirements:

1) Maximum Size

0.75 square foot of signage, for every linear foot of tenant frontage is shall be permitted, up to a maximum of 64 square feet.

2) Maximum Height Sign Placement

15 feet high. Signs fronting on an arterial or collector street are not subject to this height limit.

- a) Signs shall be located between the first and second story of the building. If the second story is non-residential, the signage shall comply with the minimum vertical separation requirements in Table 8.G.1.A-4- Wall Sign Standards.
- b) All significant decorative elements on the building shall be considered when locating wall signs to ensure they are in harmony with each other. In addition, the architecture features, elements, or building lines shall not be modified to accommodate the location of the signs.

3) Maximum Projection

Sign projection shall not exceed a maximum of 30 inches from any building face.

b. Freestanding Signs

Unless otherwise provided herein, all freestanding signs shall be prohibited.

1) AGR-TMD Exceptions

<u>Freestanding signs shall be permitted in an AGR-TMD pursuant to the following requirements:</u>

a) Maximum Size and Height

Signs shall not exceed 150 square feet of sign face area, and shall be limited to 15 feet in height.

b) Maximum Number Allowed

One freestanding sign shall be permitted per right-of-way frontage.

2) A-frame Signs

Temporary freestanding A <u>-</u> frame <u>-type</u> signs <u>are shall be allowed in arcades and covered walkways in front of arcades and covered walkways for commercial or mixed-use buildings, provided they do not conflict with pedestrian walkways.</u>

 $\label{lem:coder} \mbox{U:\Zoning\CODEREV\2009\BCC Hearings\2009-01 Round\1 RPA 8-27\Exhibit C - Article 3 - Overlays \& Zoning Districts.docx} \\ \mbox{docx} \mb$

Notes:

<u>Underlined language</u> indicates proposed new language.

Language crossed out indicates language proposed to be deleted.

.... (ellipses) indicates language not amended which has been omitted to save space.

ARTICLE 4 – USE REGULATIONS SUMMARY OF AMENDMENTS

(Updated 07/31/09)

Part 1. ULDC, Table 4.A.3.A-1 – Use Matrix (page 15 of 155), is hereby amended as follows:

1

Reason for amendment: [County Attorney] Amend to allow a Place of Worship as a permitted use in all districts where they were previously allowed and to provide more definitive standards for review.

Table 4.A.3.A-1 - Use Matrix Continued

| | | | | | | | | | <u> </u> | | | | | | | | | | | |
|------------------|-----------|-------------------------|----------------|-----------|-----------|-----------|-----------|-----------|-----------|------------|----------|------------|------------|-----------|-----------|-----|--------|--------|-----------|----|
| | | Zoning District/Overlay | | | | | | | | | | | | | | | | | | |
| | Ag Cor | ricul 1serv | ture/ ation | | F | Resid | entia | I | | | C | Comm | nercia | al | | Ind | lustry | // Pub | olic | N |
| Use Type | Р | Α | Α | Α | R | R | R | R | R | С | С | С | С | С | С | ı | ı | Р | ı | 0 |
| 222 1,700 | С | G | Р | R | U | Е | Т | s | М | N | L | С | Н | G | R | L | G | 0 | Р | Т |
| | | R | | s | s | | | | | | 0 | | 0 | | Ε | | | | F | Е |
| | | | | Α | Α | | | | | | | | | | | | | | | |
| , | | | | | _ | Р | ublic | and (| Civic | Uses | | _ | | _ | | | | | | |
| •••• | | | | | | | | | | | | | | | | | | | | |
| Place of Worship | | <u>AP</u> | | <u>AP</u> | <u>AP</u> | <u>AP</u> | <u>AP</u> | <u>AP</u> | <u>AP</u> | A <u>P</u> | <u> </u> | A <u>P</u> | A <u>P</u> | <u>AP</u> | <u>AP</u> | | | | <u>AP</u> | 29 |
| | | | | | | | | | | | | | | | | | | | | • |

[Ord. 2005 – 002] [Ord. 2006-013][Ord. 2008-037]

Key:

6 7 8

9 10

11

12

20

- Permitted by right
- **D** Permitted subject to approval by the DRO
- Permitted in the district only if approved by Special Permit
- B Permitted in the district only if approved by the Zoning Commission (ZC)
- Permitted in the district only if approved by the Board of County Commissioners (BCC)

Part 2. ULDC, Table 4.A.3.A-1 – Use Matrix (page 16 of 155), is hereby amended as follows:

Reason for amendment: [Zoning] Amend to clarify standards for hobby breeders located in the AR/USA district.

Table 4.A.3.A-1 - Use Matrix Continued

| | | | | | | | | Zoni | ng Di | strict | /Ove | rlay | | | | | | | | |
|--|-----|-------|-------|---|------------|-------|--------|------|-------|--------|------|------|--------|----|---|-----|--------|-------|------|----|
| | | ricul | | | F | Resid | lentia | ıl | | | C | comm | nercia | al | | Ind | lustry | / Puk | olic | |
| | Coi | nserv | ation | | | | | | | | | | | | | | | | | N |
| Use Type | Р | Α | Α | Α | R | R | R | R | R | С | С | С | С | С | С | I | I | Р | ı | 0 |
| | С | G | Р | R | U | Е | Т | s | М | N | L | С | Н | G | R | L | G | 0 | Р | Т |
| | | R | | s | s | | | | | | 0 | | 0 | | Е | | | | F | E |
| | | | | Α | Α | | | | | | | | | | | | | | | |
| Agricultural Uses | | | | | | | | | | | | | | | | | | | | |
| | | | | | | | | | | | | | | | | | | | | |
| Aviculture, <u>Hobby</u> <u>Breeder</u> | | Р | Р | Р | <u>P</u> A | | | | | | | | | | | | | | | 19 |
| | | | | | | | | | | | | | | | | | | | | |
| [Ord. 2006-036] [Ord, 2008-037] | | | | | | | | | | | | | | | | | | | | |
| Key: | | | | | | | | | | | | | | | | | | | | |
| P Permitted by right | | | | | | | | | | | | | | | | | | | | |

- D Permitted subject to approval by the DRO S Permitted in the district only if approved by Special Permit
- В Permitted in the district only if approved by the Zoning Commission (ZC)
- Permitted in the district only if approved by the Board of County Commissioners (BCC)

(This space intentionally left blank.)

Notes:

Underlined language indicates proposed new language.

Language crossed out indicates language proposed to be deleted.

.... (ellipses) indicates language not amended which has been omitted to save space.

ARTICLE 4 – USE REGULATIONS SUMMARY OF AMENDMENTS

(Updated 07/31/09)

Part 3. ULDC, Table 4.B.1.A.3, Agriculture, Bona Fide (pages 25–28 of 155), is hereby amended as follows:

2 3 4

5

6

7

8

9

10

1

Reason for amendment: [Zoning] 1) A subcommittee was assembled to address concerns related to bona fide agricultural uses. These proposed amendments are a result of the meetings with the intent to: delete language that is in conflict with FS 823.14, Florida Right to Farm Act; clarify that the retail or sale of products is not considered a bona fide agricultural use; eliminate minimum lot size for groves and row crops; clarify setback requirements for accessory uses; and clarify provisions related to livestock raising in the USA; 2) amend to allow existing language related to bona-fide agriculture to remain; 3) amend to change "urban service area" to "urban tier"; 4) the word "suburban" was omitted from "urban tier" and was read into the record.

11 12 13

14

15

16 17

18

19

20

21 22

23 24

25

26 27

28

29

30

31

32

33

34

35

36

37

38

39

40 41

42 43

44

45

46

47 48

49

50

51 52

53

54 55

56

57

58

59 60

61 62

CHAPTER B SUPPLEMENTARY USE STANDARDS

Section 1 Uses

A. Definitions and Supplementary Standards for Specific Uses

3. Agriculture, Bona Fide

Any plot of land where the principal use consists of the growing, cultivating and harvesting raising of crops; the raising of animals, inclusive of aviculture, aquaculture, horses and livestock; the production of animal products such as eggs, honey or dairy products; or the raising of plant material, inclusive of a retail or wholesale nursery. The determination as to whether or not the use of land is considered bona fide agriculture shall be made pursuant to FS 823.14, Florida Right to Farm Act.

. . . .

c. Groves and Row Crop

The cultivation of fruits and vegetables as groves and row crops shall be subject to the following additional standards in all districts:

1) Lot Size

A minimum of five acres.

2)_Setback

Structures and accessory activities shall be setback a minimum of 50 feet.

1)3)Hours of Operation

Operation of commercial vehicles over one ton rated capacity or gross vehicle weight of 10,000 pounds, including load, from 7:00 p.m. to 6:00 a.m. is prohibited.

2)4)Loading

All loading and unloading of trucks shall be restricted to the site and shall not be permitted in any setbacks.

3)5)Spraying

No The aerial application of any pesticides, fungicides, fertilizers, or any other chemical shall be prohibited allowed.

e. Pens and Cages

In the AR and AGR districts, pens, cages or structures shall meet the district setbacks for minimum required front yard and side corner setback for the applicable zoning district pursuant to Table 3.D.1.A. They shall be exempt from the minimum rear and side setback requirements indicated in the Table principal use, or and shall be setback a minimum of 50 feet from any the rear or side interior property lines. Whichever is greater.

g. Livestock Raising <u>in the Urban/Suburban Tier Service A rea (USA)</u>

The breeding, raising and caring for domestic animals including horses.

1)_Urban Service Area (USA)

In the Urban/Suburban Tier Service Area, livestock raising shall comply with the following standards:

1)a)Lot Size

A minimum of five acres.

[Renumber Accordingly]

9)i) Compatibility

The use shall assure that there is no incompatibility with surrounding land uses. In the event that an incompatibility exists, the petitioner shall satisfactorily mitigate the incompatibility prior to receiving Class A conditional use or DRO approval.

Notes:

<u>Underlined language</u> indicates proposed new language.

Language crossed out indicates language proposed to be deleted.

.... (ellipses) indicates language not amended which has been omitted to save space.

ARTICLE 4 - USE REGULATIONS SUMMARY OF AMENDMENTS

(Updated 07/31/09)

3 4

Reason for amendment: [Zoning] Amend to clarify supplementary standards for enclosed auction to be consistent with definition and PDD Use Matrix.

5 6

8

9 10

11 12

13

14 15

16 17

18

19

20

21

22

23

24

25

1 2

CHAPTER B SUPPLEMENTARY USE STANDARDS

7 Section 1

A. Definitions and Supplementary Standards for Specific Uses

16. Auction

An establishment engaged in the public sale of goods merchandise to the highest bidder in an enclosed building or outdoor.

Temporary

A temporary auction shall comply with the Special Event supplementary use standards, Article 2.D.2, Special Permit.

Enclosed

All activities, display and sale of merchandise shall occur within an enclosed building. **MUPD**

An enclosed auction in a MUPD with IND FLU designation shall be subject to a Requested Use approval process.

bc. Outdoors

An auction with all or a portion of the activity, and display and sale of merchandise occurring outside of an enclosed building outdoor on site shall require approval of a Class A conditional use provided the site meets the non-residential use loc Plan. [Ord. 2007-001]

ed. TMD District

Auctions are permitted only within enclosed buildings in the U/S tier. [Ord. 2005 – 002]

30 31

32 33

Part 5. ULDC, Art. 4.B.1.A.19, Aviculture (page 34 of 155), is hereby amended as follows:

Reason for amendment: [Zoning] A subcommittee was assembled to address concerns related to aviculture as it relates to bona fide agriculture. Pursuant to State Statute aviculture is considered bona fide agriculture and would be subject to those requirements. These amendments clarify standards for hobby breeders located in the AR/USA district, pursuant to a prior Zoning Director PPM that was codified in 2003.

35 36 37

34

SUPPLEMENTARY USE STANDARDS CHAPTER B

38 Section 1 Uses

A. Definitions and Supplementary Standards for Specific Uses

40 41 42

39

19. Aviculture, Hobby Breeder

The raising and care of birds in captivity.

43 **AR/USA** General 1) 44

The raising of birds as a hobby in the AR / USA shall be permitted allowed as a use by right in the AR district subject to the following:

47 48 49

50

45

46

Part 6. ULDC, Art. 4.B.1.A.29, Places of Worship (page 38 of 155), is hereby amended as follows:

51 52 Reason for amendment: [County Attorney] Amend to allow a place of worship as a permitted use in all districts where they were previously allowed and to provide more definitive standards for review.

53 54

56

57

58

59 60

CHAPTER B SUPPLEMENTARY USE STANDARDS

55 Section 1 Uses

A. Definitions and Supplementary Standards for Specific Uses

29. Place of Worship A sanctuary which may include a retreat, convent, seminary or other similar use, owned or operated by a tax-exempt religious group that is used periodically, primarily or exclusively for religious worship, activities and related services. A place of worship may include collocated

Notes:

Underlined language indicates proposed new language.

Language crossed out indicates language proposed to be deleted.

.... (ellipses) indicates language not amended which has been omitted to save space.

ARTICLE 4 – USE REGULATIONS SUMMARY OF AMENDMENTS

(Updated 07/31/09)

facilities that require additional approval, such as a day care, school, cemetery, or CLF that may require approval through an additional process. [Ord. 2005-041] [Ord. 2006-013]

a. Requirements

2

4

5

6

7

8

9 10

11 12

13 14

15

16 17

18

19

20

21 22

23 24

25

26 27

28

29

30

31

32 33

34

35 36

37

38

39 40

41

42

43

44

45

46

47

48

49

50

51

52 53

54

55

56 57

58

59

65

A place of worship shall be permitted pursuant to the requirements of Table 4.A.3.A-1, Use Matrix and Table 3.E.1.B-21, PDD Use Matrix of the ULDC. In addition to the applicable provisions of the ULDC, the facility shall comply with the following additional articles:

- 1) Art. 5, Supplementary Standards;
- 2) Art. 6, Parking;
- 3) Art. 7, Landscaping;
- 4) Art. 8, Signage, including Table 8.G.2.A-7, Freestanding Signs; and,
- 5) All other applicable articles of the ULDC.

The use shall be subject to review by the Building Division and other applicable agencies.

ab. Frontage and Access

bc. Use Limitations

1) DRO Approval

A place of worship not exceeding 3,000 square feet of GFA or 150 seats, including collocated or accessory uses, shall be permitted in the CN, CC, CG, MUPD, MXPD, TMD districts, and a commercial pod in a PDD or TDD subject to DRO approval. [Ord. 2005 – 002] [Ord. 2006-013]

21) Accessory/Collocated Use

A place of worship not exceeding 3,000 square feet of GFA or 150 seats shall be permitted as an accessory use to an assembly, civic, educational or recreational use in any non-residential district, except IL, IG or a PDD with an IND FLU designation, subject to approval by the DRO. Religious services may be conducted as an accessory use to an existing single-family dwelling that is also utilized for residential purposes. A place of worship may include collocated uses such as but not limited to a retreat, convent, seminary or other similar use. [Ord. 2006-013] [Relocated from

A.29 above]

32) Temporary Sales

43) Limited Day Care

A limited day care shall be permitted as a collocated use to a place of worship with a minimum of 3,000 square feet of GFA or 150 seats subject to DRO the approval criteria of Table 4.A.3.A-1, Use Matrix and Table and Table 3.E.1.B-21, PDD Use Matrix. [Ord. 2005 – 002] [Ord. 2006-013]

54) INST

....

65) AGR District

The use shall be limited to that which serves the needs of farm workers or residents of the AGR Tier and shall not be located west of SR 7/US 441. **[Ord. 2006-013]**

d. Prior Approvals

<u>Previously approved places of worship that are not abandoned shall be subject to the requirements of Art. 1.E, Prior Approvals.</u>

e. Abandonments

Existing places of worship that were previously subject to Class A Conditional Use, Requested Use, or DRO approval may be abandoned pursuant to Art. 2.A.1.Q. Development Order Abandonment.

1. Administrative

The Zoning development order for a place of worship may be abandoned administratively pursuant to the following:

- a) Existing collocated uses must be permitted by right in the zoning district in which they are located; and,
- b) The facility will continue to be utilized as a place of worship.

2. Legislative

The Zoning development order for a place of worship may be abandoned legislatively pursuant to the following:

- a) Existing collocated uses are not permitted by right in the Zoning district in which they are located; or,
- b) The facility will no longer be utilized as a place of worship.

(This space intentionally left blank.)

Notes:

Underlined language indicates proposed new language.

Language crossed out indicates language proposed to be deleted.

.... (ellipses) indicates language not amended which has been omitted to save space.

ARTICLE 4 – USE REGULATIONS SUMMARY OF AMENDMENTS

(Updated 07/31/09)

Part 7. ULDC, Art. 4.B.1.A.34.d, Lot Size [Related to Congregate Living Facility] (page 40 of 155), is hereby amended as follows:

Reason for amendment: [Zoning] Amend to codify existing PPM ZO-O-039 to clarify that minimum lot dimension requirements must be met for Type II and Type III CLF. Type I CLFs may be located on a legal non-conforming lot.

CHAPTER B SUPPLEMENTARY USE STANDARDS

Section 1 Uses

- A. Definitions and Supplementary Standards for Specific Uses
 - 34. Congregate Living Facility
 - d. Minimum Lot Size Dimensions

The minimum lot dimensions requirements of the district in which a Type II or Type III CLF is located shall apply. , except that in no case shall the lot size be less than The minimum lot size for a Type II CLF shall be 8,000 square feet for a Type 2 CLF, or one acre for a Type 3 CLF.

Part 8. ULDC, Art. 4.B.1.A.46.a.4), CRE District [Related to outdoor entertainment] (page 47of 155), is hereby amended as follows:

Reason for amendment: [Traffic Performance Standards] Amend to make all references to the Florida Intrastate Highway System (FIHS) also include references to Florida Strategic Intermodal System (SIS) because the FIHS designation is being phased out by the Florida Department of Transportation (FDOT).

CHAPTER B SUPPLEMENTARY USE STANDARDS

Section 1 Uses

A. Definitions and Supplementary Standards for Specific Uses 46. Entertainment, Outdoor

a. CRE District

4) Frontage shall be required on a roadway designed on designated as a Florida Intrastate Highway System (FIHS) or Strategic Intermodal System (SIS) facility. [Ord. 2005 – 002]

•••

Part 9. ULDC Art. 4.B.1.A.55, Financial Institution (page 49 of 155), is hereby amended, as follows:

Reason for amendment: [Zoning] Industry request to amend current CL and CLO PDD prohibitions on financial institutions. Change allows an applicant to apply to the Board of County Commissioners as a Requested Use approval to allow a financial institution with a CL or CLO FLU designation greater than 5,000 square feet or with more than 3 drive through lanes.

55. Financial Institution

a. Development Thresholds and Approval Process

A financial institution shall comply with the Development Thresholds and required approval processes of Table 4.B.1.A-5, <u>Financial Institution</u> Development Thresholds and Approval Processes. [Ord. 2007-013]

(This space intentionally left blank.)

Notes:

<u>Underlined language</u> indicates proposed new language.

Language crossed out indicates language proposed to be deleted.

.... (ellipses) indicates language not amended which has been omitted to save space.

ARTICLE 4 – USE REGULATIONS SUMMARY OF AMENDMENTS

(Updated 07/31/09)

1

Table 4.B.1.A-5 – Financial Institution Development Threshold and Approval Process

| Zoning Dictrict | Dev | elopme | nt Thresholds | Ammoural Process | | | | | | | |
|--|----------------|--------|----------------------|--------------------|--|--|--|--|--|--|--|
| Zoning District | GFA | | Drive-thru (1) | Approval Process | | | | | | | |
| CN and CLO | 5,000 s.f. max | and | Not permitted | DRO | | | | | | | |
| CC, and CHO, and CG; CL, CH, and CLO and CHO PDDs; COM Pod of PUD; PIPD COM Use Zone; and TDDs | 5,000 s.f. max | and | No drive thru lanes | Permitted by Right | | | | | | | |
| CC; and, CL and CLO PDDs, and COM Pod of PUD | 5,000 s.f. max | and | ≤ 3 drive thru lanes | DRO | | | | | | | |
| CG; CH and CHO PDDs; <u>PIPD</u> COM <u>Use Zone</u> Pod of PIPD ; and, TDDs | 5,000 s.f. max | and | ≤ 3 drive thru lanes | Permitted by Right | | | | | | | |
| CC, CHO and CG; CL, CH, CLO and CHO PDDs; COM Pod of PUD; PIPD > 5,000 s.f. or > 3 drive thru lanes Class A or Requested Use COM Use Zone; and, TDDs | | | | | | | | | | | |
| Ord. 2007-013 | | | | | | | | | | | |
| Notes: | | | | | | | | | | | |
| An ATM lane shall not be considered a drive through lane for purposes of development thresholds. | | | | | | | | | | | |

Part 10. ULDC Art. 4.B.1.A.70, Home Occupation (page 53 of 155), is hereby amended, as follows:

Reason for amendment: [Zoning] Amend to delete specific references such as gun dealers, since allowed by state law.

CHAPTER B SUPPLEMENTARY USE STANDARDS

Section 1 Uses

A. Definitions and Supplementary Standards for Specific Uses 70. Home Occupation

A business, profession, occupation, trade, artisan, or handcraft conducted in a dwelling unit for commercial gain by a resident of the unit. A home occupation shall not include those businesses which are required by State of Florida agencies to be open to the public, such as gun dealers.

••••

Part 11. ULDC, Art. 4.B.1.A.72, Hotel, Motel, SRO, and Rooming and Boarding House (page 55 of 155), is hereby amended as follows:

Reason for amendment: [FDO] Amend to recognize an existing hotel use in the PO District as a conforming use and not subject to the non-conforming provision of Article 1.

CHAPTER B SUPPLEMENTARY USE STANDARDS

Section 1 Uses

A. Definitions and Supplementary Standards for Specific Uses

72. Hotel, Motel, SRO, and Rooming and Boarding House

An establishment requiring a license by the State of Florida used, maintained or advertised as a place where furnished sleeping accommodations are supplied for short term rent to guests or tenants. Typical uses include hotels, motels, single room occupancy (SROs) and rooming and boarding houses. [Ord. 2006-004]

d. PO District

An existing hotel located in the PO district shall be considered a conforming use.

[Renumber accordingly.]

Notes:

<u>Underlined language</u> indicates proposed new language.

Language crossed out indicates language proposed to be deleted.

.... (ellipses) indicates language not amended which has been omitted to save space.

Relocated language is shown as *italicized* with reference in parenthesis.

9 10 11

7 8

12 13

14

15

16 17 18

20212223

19

25262728

29

30

24

31 32

42

BCC Zoning Hearing

ARTICLE 4 - USE REGULATIONS SUMMARY OF AMENDMENTS

(Updated 07/31/09)

Part 12. ULDC, Art. 4.B.1.A.74-1.b, Accessory Residential Use [Related to Type II Commercial Kennel] (page 56 of 155), is hereby amended as follows:

2 3 4

1

Reason for amendment: [Zoning] In summary - Type II commercial kennels are not intended to be permitted in any residential districts, other than AGR. Where allowed in a commercial district, existing security caretakers quarters provisions are already permitted.

6 7 8

9

10

11

12 13

14

5

SUPPLEMENTARY USE STANDARDS CHAPTER B

Section 1 **Uses**

A. Definitions and Supplementary Standards for Specific Uses

74.-1. Kennel, Type II (Commercial)

b. Accessory Residential Use

A Type II commercial kennel may be operated in the AGR district in conjunction with a residence on properties with a residential or underlying residential FLU designation. [Ord. 2006-036]

15 16 17

18

Part 13. ULDC, Art. 4.B.1.A.74-3.b [Related to Type IV Kennel/Animal Shelter] (page 57-58 of 155), is hereby amended as follows:

Reason for amendment: [Zoning] 1) Amend to incorporate changes made to Plan FLUE Policy 2.2.8-b (effective date 10/17/2008) that allows for an Animal Shelter to include a co-located veterinary clinic open to the public without any accessory use limitations; and, 2) Clarify limitations of accessory residential uses.

24 25 26

27

23

SUPPLEMENTARY USE STANDARDS CHAPTER B

Section 1 Uses

32

33 34

35

36

A. Definitions and Supplementary Standards for Specific Uses 74-3. Type IV Kennel (Animal Shelter) **Collocated Uses**

Any commercial or other use providing services to the general public, inclusive of veterinary, training or boarding services, among others, shall only be permitted in accordance with the PDD, TDD or Standard District Use Matrices, stated approval process, and supplemental standards, unless stated otherwise herein. Veterinary clinics operated by a licensed veterinarian for the care of the animals kept in the shelter facility may also offer veterinary services to the public. [Ord. 2008-037]

37 38 39

ULDC, Art. 4.B.1.A.88, Nursery, Retail (page 62-63 of 155), is hereby amended as Part 14. follows:

40 41 42

43

44

Reason for amendment: [Zoning] 1) Amend to clarify that items for sale do not have to be cultivated on site; to allow the sale of accessory hardscape materials; and to allow container plants to be located closer than 15 feet from the property line. Products may be cultivated on site as an accessory use; 2) amend to clarify that mulch is not hardscape.

45 46 47

SUPPLEMENTARY USE STANDARDS CHAPTER B

Section 1 Uses

49 50 51

52

56 57

58

59

60

48

A. Definitions and Supplementary Standards for Specific Uses 88. Nursery, Retail

The cultivation and retail sale of horticultural specialties such as flowers, shrubs, sod, and trees, mulch and accessory hardscape materials such as decorative stones intended for ornamental or landscaping purposes.

53 54 55

Setbacks

All structures and outdoor storage areas shall be setback a *minimum of 50 feet from the* property line. Shade houses shall be subject to the requirements pursuant to Art. 4.B-121, Shade Houses. [relocated from below]

a) All Structures (except shade houses) and Outdoor Storage Areas A minimum of 50 feet.

Notes:

Underlined language indicates proposed new language.

Language crossed out indicates language proposed to be deleted.

.... (ellipses) indicates language not amended which has been omitted to save space.

ARTICLE 4 – USE REGULATIONS SUMMARY OF AMENDMENTS

(Updated 07/31/09)

| 1 | 2) Container Plants |
|----------|---|
| 2 | A minimum of 15 feet. |
| 3 | ···· |
| 4 5 | Part 15. ULDC, Art. 4.B.1.A.89, Nursery, Wholesale (page 63-64 of 155), is hereby amended a |
| 6 | follows: |
| 7 | |
| 8 | Reason for amendment: [Zoning] 1) Amend to clarify that items for sale do not have to be cultivated o |
| 9 | site; to allow the sale of accessory hardscape materials; and to allow container plants to be located close |
| 10 | than 15 feet from the property line in the U/S tier; 2) amend to clarify that mulch is not hardscape. |
| 11 | |
| 12 | CHAPTER B SUPPLEMENTARY USE STANDARDS |
| 13 | Section 1 Uses |
| . • | |
| 14 | A. Definitions and Supplementary Standards for Specific Uses |
| 15 | 89. Nursery, Wholesale |
| 16 | The cultivation and wholesale of horticultural specialties such as flowers, shrubs, sod, and |
| 17 18 | trees, mulch and accessory hardscape materials such as decorative stones intended for |
| 19 | ornamental or landscaping purposes. |
| 20 | h. U/S Tier |
| 21 | 2) Setbacks |
| 22 | All structures and outdoor storage areas shall be setback a |
| 23 | minimum of 50 feet from the property line. Shade houses shall be subject to th |
| 24 | requirements pursuant to Art. 4.B-121, Shade Houses. [Relocated from below] |
| 25 | a) All Structures (except shade houses) and Outdoor Storage Areas |
| 26 | -A minimum of 50 feet. |
| 27 | b) Container Plants |
| 28 | A minimum of 15 feet. |
| 29 | |
| 30 | Port 40 III DO Art. 4 D 4 A 400 Time I Destaurant (name 74.75 of 455) is bouchy amonded a |
| 31 | Part 16. ULDC, Art. 4.B.1.A.109, Type I Restaurant (page 74-75 of 155), is hereby amended a follows: |
| 32 33 | TOIIOWS: |
| 33 | Reason for amendment: [Zoning/Industry] Request of Land Design South to allow a Type I Restaurar |
| | with a drive through as a requested use in PDD's with a Commercial Low (CL) Future Land Use (FLU |
| | designation located in the Urban/Suburban (U/S), Exurban and Rural Tiers. |
| | |
| | Includes minor clarifications to acknowledge expansion from CL TMD's and CC District, to also includ |
| | CL PDD, by expanding current reference to Major Intersection Criteria to include any applicable tiers (e.g. |
| | U/S, Exurban and Rural); and, specific performance standards for the Exurban and Rural Tiers to ensur |
| | compliance with the Plan. |
| 34 35 | CHAPTER B SUPPLEMENTARY USE STANDARDS |
| 33 | CHAFTER B SOFFEEMENTART OSE STANDARDS |
| 36 | Section 1 Uses |
| | |
| 37 | A. Definitions and Supplementary Standards for Specific Uses |
| 38 | 109. Restaurant, Type I |
| 39 | ···· |
| 40 | a. Location Criteria |
| 41 | 2) Compression Cristoria |
| 42 43 | 2) Separation Criteria A Type I restaurant shall be separated from any other Type I restaurant subject t |
| 43 44 | these standards, in accordance with Art. 5.E.2.C.2. [Ord. 2006-004] |
| 45 | these standards, in accordance with Art. S.E.Z.O.Z. [Crd. 2000-004] |
| 46 | eb. Approval Process Exceptions [Ord. 2006-004] |
| 47 | ···· |
| 48 | bc . Major Intersection Criteria <u>for CL FLU</u> U/S Tier |
| 49 | A Type I restaurant with a CL FLU designation shall comply with Article 5.E.1, Majo |
| 50 | Intersection Criteria, unless the restaurant meets the requirements of one or more of th |
| 51 | following: Art. 4.B.1.A.109.c.1), DRO Approval, Art. 4.B.1.A.109.c.2), Permitted by Righ |
| 52 | is located within a TMD, or complies with the design requirements outlined under Ar |
| 53 | 4.B.1.A.109.a.3), Exception. [Ord. 2006-004] |
| 54 | d. TMD District |
| 55 | A Type I Restaurant shall not: [Ord. 2005 – 002] [Ord. 2006-004] |

Notes:

<u>Underlined language</u> indicates proposed new language. Language crossed out indicates language proposed to be deleted.

.... (ellipses) indicates language not amended which has been omitted to save space. Relocated language is shown as *italicized* with reference in parenthesis.

ARTICLE 4 – USE REGULATIONS SUMMARY OF AMENDMENTS

(Updated 07/31/09)

1) Exceed 3,000 square feet of GFA. An additional 1,500 square feet shall be permitted for outdoor dining areas, for a maximum of 4,500 square feet of GFA. An exception shall be permitted where food is served cafeteria or buffet style, to allow up to 5,000 square feet of indoor dining area, for a maximum of 6,500 square feet of GFA; [Ord. 2005-002] [Ord. 2006-004] [Ord. 2007-001]

....

f. Exurban and Rural Tiers

A Type I Restaurant shall comply with the following:

- 1) Shall not be the sole use on the property;
- 2) Shall be located in a MUPD or TDD;
- 3) Shall not have direct ingress/egress to an adjacent arterial or collector R-O-W. Ingress/egress shall be from the interior of the overall vehicular circulation system for the development or interior streets, whichever is applicable; and,
- 4) Shall comply with the design requirements outlined under Art. 4.B.1.A.109.a.3), Exception.

Part 17. ULDC, Art. 4.B.1.A.135, Vehicle Sales and Rental (page 93 of 155), is hereby amended as follows:

Reason for amendment: [Zoning/Industry] Amend to address limited vehicle rentals in neighborhoods for residents.

CHAPTER B SUPPLEMENTARY USE STANDARDS

Section 1 Uses

A. Definitions and Supplementary Standards for Specific Uses 135.Vehicle Sales and Rental

An establishment engaged in the sale, rental, or lease of new or used motorized vehicles, equipment, or mobile homes as defined by the Department of Motor Vehicles. Typical uses include auto and truck rental, lease and sales; boat rental and sales; mobile home and recreational vehicle sales; construction equipment rental yards; moving trailer rental, and large implement sales or rental.

••••

e. Neighborhood Vehicle Rental Facility

A rental facility that is limited to a maximum of six vehicles stored on site. For the purpose of this section vehicles shall be limited to cars, sports utility vehicles, standard pick up trucks, and minivans.

1) Development Standards

a) Minimum Lot Size

The lot size shall comply with the minimum required for the applicable zoning district. Legal non-conforming lots of record shall be able to develop a neighborhood vehicle rental facility provided all other minimum site development regulations can be met.

b) Zoning Districts

<u>Facilities shall be permitted in the CN, CC, and CG zoning districts; PDDs with a CH or CL FLU designation; and the Neighborhood Center (NC) of a TDD.</u>

c) Approval Process

This use shall be subject to DRO approval.

d) Parking

The rental vehicles shall be parked in specifically designated spaces or located in bull pen storage. Vehicles shall not be parked in required or handicap spaces, driveways, queuing areas, fire lanes, or other vehicular circulation areas.

e) Outdoor Activities

Maintenance, repair, detailing, washing, cleaning or related activities shall not be conducted on site.

(This space intentionally left blank.)

Notes:

<u>Underlined language</u> indicates proposed new language.

Language crossed out indicates language proposed to be deleted.

.... (ellipses) indicates language not amended which has been omitted to save space.

ARTICLE 4 - USE REGULATIONS SUMMARY OF AMENDMENTS

(Updated 07/31/09)

2

3 4

5

6

7 8

9

10

11

12

24

25

59 60 61

63 64

Part 18. ULDC, Art. 4.C.6.D, Review Procedures, [Related to list of communication tower users] (page 125 of 155), is hereby amended as follows:

Reason for amendment: [Zoning] Amend to clarify review procedures pertaining to the Communication Tower Users List and to clarify responsible entity for its maintenance.

COMMUNICATION TOWER, COMMERCIAL CHAPTER C

Section 6 **Shared Use/Collocation**

D. Review Procedures

Prior to submittal of an application for approval of a proposed tower for Conditional use, development order amendment, original DRO, or building permit review, all applicants for communication towers shall comply with the procedures indicated below. An application for the appropriate review process must be submitted within one year of the notice mailing date.

1. List of Tower Users

The Zoning Division DRO shall secure maintain a current Communication Tower Users | List, which shall be made available upon request, and shall also be published on the Zoning Web site. of known communication tower users annually by advertisement in a newspaper of general circulation. The Zoning Division may add known communication tower users to this list. This list shall remain valid for one calendar year.

2 Notification

All communication tower applicants shall provide notice by certified mail to all users on the <u>Communication Tower Users</u> ⊢ <u>List.</u> The following information shall be included in the notice: description of the proposed tower; general location; longitude and latitude; general rate structure for leasing space, which shall be based on reasonable local charges; proposed height; a phone number to locate the applicant or agent for the communication tower; and a shared use application form. A copy of the notice shall be mailed to the Communications Division and the Zoning Division. The notices shall invite potential communication tower users to apply for space on the proposed tower.

62

U:\Zoning\CODERE\/\2009\BCC Hearings\2009-01 Round\1 RPA 8-27\Exhibit D - Article 4 - Use Regulations.docx

Notes:

Underlined language indicates proposed new language.

Language crossed out indicates language proposed to be deleted.

.... (ellipses) indicates language not amended which has been omitted to save space.

EXHIBIT E

ARTICLE 5 – SUPPLEMENTARY STANDARDS SUMMARY OF AMENDMENTS

(Updated 07/31/09)

2 3 4

ULDC, Art. 5.B.1.A.2.c, Dangerous Materials, (page 9 of 75), is hereby amended as follows: Reason for amendment: [Zoning] Amend to clarify intent that barbed wire is considered a dangerous

material and is not allowed in any zoning districts except where permitted by Code.

5 6

7 8 9

10

Part 1.

11 12 13

14 15 16

17 18 19

20 21 22 23

37 38 39

40 41 42

43

44 45

46

47

52

58

ACCESSORY AND TEMPORARY USES CHAPTER B

Section 1 **Supplementary Regulations**

- A. Accessory Uses and Structures
 - 2. Fences, Walls and Hedges
 - **Dangerous Materials**
 - 1) Fences or walls in, or adjacent to, a residential district, shall not be electrified or contain any substance such as broken glass, spikes, nails, barbed wire, or razors designed to inflict discomfort, pain or injury to a person or animal, except as allowed below.
 - 2) Barbed Wire Exceptions

The use of barbed wire shall may be permitted limited as follows: [Ord. 2005 - 002]

- a) In the AP or AGR districts with any bona fide agricultural use; [Ord. 2005 002]
- In the AR district with any bona fide agricultural use, other than nurseries, provided it is setback a minimum of 25 feet from any property line; [Ord. 2005 -0021
- In nonresidential districts, barbed wire shall not be permitted within the required setback, and shall not be visible from any residential district or road R-O-W, except as follows: [Ord. 2005 - 002]
- (1)c) Properties with a Conservation FLU designation, for the purposes of protecting publicly owned natural areas, if limited to the top portion of a fence; and, [Ord. 2005 - 002]
- (2)d)In conjunction with a wastewater or water treatment plant, if limited to the top portion of a fence, and located behind any required perimeter buffer hedges and shrubs. [Ord. 2005 - 002]
- Properties where the owner can document a valid building permit was issued pursuant to Zoning and other applicable agency review and approval; and
- In conjunction with jails, prisons and related correctional facilities.

Part 2. ULDC, Art. 5.E.4.E.4.d, Illumination Levels [Related to Outdoor Lighting] (page 48 and 48b of 75), is hereby amended as follows:

Reasons for amendment: [Zoning] Amend table to reinstate illumination levels for outdoor lighting in parking lots that was inadvertently changed in Ordinance 2008-037.

CHAPTER E PERFORMANCE STANDARDS

Section 4 **Nuisances**

- E. Outdoor Lighting
 - 4. Standards
 - d. Illumination Levels

Table 5.E.4.D – 15, Illumination Levels, indicates the minimum and maximum illumination levels for specific site elements, as well as the maximum to minimum, and average to minimum ratios. [Ord. 2005-041]

(This space intentionally left blank.)

Notes:

Underlined language indicates proposed new language.

Language crossed out indicates language proposed to be deleted.

.... (ellipses) indicates language not amended which has been omitted to save space.

ARTICLE 5 - SUPPLEMENTARY STANDARDS SUMMARY OF AMENDMENTS

(Updated 07/31/09)

Table 5.E.4.D-15 - Illumination Levels

| | la au Limbiin u | Maximum | Minimum | May to Min Datio | Average to |
|----------|---|----------------------------|---------------------------|-----------------------------|------------|
| | loor Lighting | Illumination (1) | Illumination (1) | Max to Min Ratio | Min Ratio |
| | dings and Accessory Stru | | | | |
| | Pathway Lighting (2) | 5.0 (5) | - | - | - |
| | Canopies, Drive-thru and Overhangs | 30.0 | 3.0 | 10:1 | 2.5:1 |
| Park | ing Lots | | | | |
| a. | Multi-family Residential | 3.0 | 0.3 | 10:1 | - |
| ο. | All Others | 3.0 <u>12.0</u> | 0.3 <u>1.0</u> | 10.1 <u>12:1</u> | 3:1 |
| Park | ing Structures | | | · | |
| а. | Parking Area | 10.0 | 1.0 | 10:1 | 4:1 |
| ο. | Ramps – Day | 20.0 | 2.0 | 10:1 | - |
| . | Ramps – Night | 10.0 | 1.0 | 10:1 | - |
| J. | Entrance Area – Day | 50.0 | 5.0 | 10:1 | = |
| €. | Entrance Area – Night | 10.0 | 1.0 | 10:1 | = |
| | Stairways | - | 10.0 | - | - |
| Prop | erty Boundary | | Refer to | Light Trespass | |
| Spec | cialty Lighting (4) | | | | |
| a. | Golf Courses | | | | |
| Э. | Outdoor Entertainment | | Per IESNA L | ighting Handbook | |
|). | Parks | | | | |
| Othe | r Lighting Types | | | | |
| Э. | Outdoor Display and Storage for vehicle sales and rental. | 15 (3) | 1.0 | 15:1 | 4:1 |
| Э. | Other Outdoor Display and Storage Areas. | 20 | 1.0 | 15:1 | 4:1 |
|). | Outdoor Work Areas | 20 | 1.0 | 15:1 | 4:1 |
| Ord | . 2005-041][Ord. 2008-037 | 1 | | · | |

Notes:

- 1 Measured in foot-candles
- 2. Building or accessory mounted luminaries used to light parking lots shall comply with Parking Lot illumination levels.
- 3. 4. May be increased to 20 foot-candles for the first row of display parking located adjacent, but not more than 100' from a ROW. Applicable to outdoor recreation areas only, excluding areas such as parking lots, drive isles, pathways, building and landscape
 - - Fully shielded bollards not greater than 42 inches in height may be permitted up to 20 foot-candles.

3 4 5

6 7

8

Part 3. ULDC, Art. 5.F.2, Easements (page 53-54 of 75), is hereby amended as follows:

Reason for amendment: [Zoning/Land Development] 1) Amend to clarify easement encroachment; and, 2) amend to change all references from Department of Engineering and Public Works (DEPW) to Land Development Division (LDD) for clarification.

9 10 11

12

13

14 15

LEGAL DOCUMENTS CHAPTER F

Section 2

A. Easement Encroachment

Easements

16 17 18 19

20

21

22 23

24

25

26 27

28

29 30

31

Prohibition Major Encroachments

No portion of any b Buildings or structures designed for human occupancy, screen enclosures, pools, or spas shall not be permitted within any easement unless otherwise provided for in this Section.

Additional Requirements for Drainage Easements

- a. All construction in a drainage easement shall be subject to approval by the Department of Engineering and Public Works (DEPW).
- If a building permit is required, the applicant shall obtain approval from the DEPW prior to submitting the building permit application to PZB.
- The applicant shall submit a request to encroach a drainage easement in or on a form established by the DEPW and include a copy of the recorded deed to the parcel on which the easement is located; the document creating the easement; a certified sketch of survey of the easement; a sketch or plans showing the proposed construction in relation to the location of existing drainage improvements in the documentation as the DEPW reasonably deems appropriate.
- The DEPW may deny, approve, or approve with conditions the construction.

Notes:

<u>Underlined language</u> indicates proposed new language.

Language crossed out indicates language proposed to be deleted.

.... (ellipses) indicates language not amended which has been omitted to save space.

- e. No approval shall be given before the DEPW has received specific written consent from all easement holders, easement beneficiaries, and governmental entities or agencies having jurisdiction of the drainage easement. The DEPW is hereby authorized to effect consent on behalf of PBC when PBC is the easement holder or beneficiary of a drainage easement. The DEPW may require that consent be in or on a form established by the DEPW.
- f. The DEPW shall also have executed in proper form, and shall cause to be recorded against the applicant's land involved, a removal and indemnification declaration (with the necessary consents) on a form approved by County Attorney's Office. Said declaration shall provide that all direct and indirect costs related to removal shall be borne by the property owner, its heirs, successors, assignees, and grantees; that the aforestated person(s) shall indemnify and hold PBC, its officers, employees, contractors, and agents harmless against any and all claims and liabilities of whatever nature (including personal injury and wrongful death) arising from any approval granted hereunder or the construction or installation approved hereunder. The removal declaration shall inure to the benefit of the easement holders and beneficiaries. It shall contain such other terms and covenants as the DEPW or the County Attorney deems appropriate. Proof of the recording of the document shall be furnished to PZB with the application for a building permit. [Relocated below.]
- 65. All Other Approvals Required
- 76. Accountability
- 87. Modifications
- or. Modifications

B. Drainage Easement Encroachments

- 1. All construction in a drainage easement shall be subject to approval by the Land Development Division (LDD). [Relocated from Art. 5.F.2.A.5.a) above.]
- If a building permit is required, the applicant shall obtain approval from the <u>LDD</u> prior to submitting the building permit application to PZB. [Relocated from Art. 5.F.2.A.5.b) above.]
- 3. The applicant shall submit a request to encroach a drainage easement in or on a form established by the <u>LDD</u> and include a copy of the recorded deed to the parcel on which the easement is located; the document creating the easement; a certified sketch of survey of the easement; a sketch or plans showing the proposed construction in relation to the location of existing drainage improvements in the easement; and such other documentation as the <u>LDD</u> reasonably deems appropriate. [Relocated from Art. 5.F.2.A.5.c) above/]
- 4. The <u>LDD</u> may deny, approve, or approve with conditions the construction. [Relocated from Art. 5.F.2.A.5.d) above.]
- 5. No approval shall be given before the <u>LDD</u> has received specific written consent from all easement holders, easement beneficiaries, and governmental entities or agencies having jurisdiction of the drainage easement. The <u>LDD</u> is hereby authorized to effect consent on behalf of PBC when PBC is the easement holder or beneficiary of a drainage easement. The <u>LDD</u> may require that consent be in or on a form established by the <u>LDD</u>. [Relocated from Art. 5.F.2.A.5.e) above.]
- 6. The LDD shall also have executed in proper form, and shall cause to be recorded against the applicant's land involved, a removal and indemnification declaration (with the necessary consents) on a form approved by County Attorney's Office. Said declaration shall provide that all direct and indirect costs related to removal shall be borne by the property owner, its heirs, successors, assignees, and grantees; that the aforestated person(s) shall indemnify and hold PBC, its officers, employees, contractors, and agents harmless against any and all claims and liabilities of whatever nature (including personal injury and wrongful death) arising from any approval granted hereunder or the construction or installation approved hereunder. The removal declaration shall inure to the benefit of the easement holders and beneficiaries. It shall contain such other terms and covenants as the LDD or the County Attorney deems appropriate. Proof of the recording of the document shall be furnished to PZB with the application for a building permit. [Relocated from Art. 5.F.2.A.5.f) above.]
- 7. Construction in or overlapping a drainage easement approved by the LDD shall comply with the provisions of Sections: 2.A.5, 2.A.6, and 2.A.7 of this Chapter.

(This space intentionally left blank.)

Notes:

<u>Underlined language</u> indicates proposed new language.

Language crossed out indicates language proposed to be deleted.

.... (ellipses) indicates language not amended which has been omitted to save space.

EXHIBIT E

ARTICLE 5 – SUPPLEMENTARY STANDARDS SUMMARY OF AMENDMENTS

(Updated 07/31/09)

2 3

4

5

6 7

8 9

11

10

12 13 14

> 41 42

> > 43

44

45

46

40

51 52

53 54 55

Part 4. ULDC, Art. 5.G.2.E, Administration [Related to Transfers of Development Rights (TDRs)] (page 62 of 75), is hereby amended as follows:

Reason for amendment: [Zoning/County Attorney] Amend to clarify that the Executive Director of PZB has the authority to execute contracts for the sale of development rights from the County's TDR bank, and that the BCC is required to execute contracts for the purchase of development rights.

DENSITY BONUS PROGRAMS CHAPTER G

Section 2 Transfer of Development Rights Program (TDR) - Special Density Program

E. Administration

1. General

Except as otherwise specified, the TDR Program shall be administered by the Executive Director of PZB or designee

2. Responsibilities

The Executive Director of PZB shall be responsible for:

- a. Establishing, administering and promoting PBCs TDR Program;
- b. Establishing and administering the TDR Bank;
- Ensuring the orderly and expeditious processing of TDR applications under this Chapter;
- Executing contracts for sale and purchase of TDR units being purchased from the County's TDR Bank, including related escrow or similar bonding agreements, and TDR deeds as part of the DRO approval process;
- de. Ensuring the contracts for sale and purchase of development rights are executed and all deeds and conservation easements are filed in the public records of PBC:
- ef. Ensuring that the Property Appraisers Office is notified of all TDRs;
- Ensuring that the densities approved through the TDR Program are placed on the FLUA as notations following approval of the TDR receiving area; and, [Ord. 2008-003]
- gh. Ensuring that the FLUA is amended by a staff initiated Site Specific Plan amendment to reflect an appropriate land use designation for land acquired by PBC whose units are placed in the TDR bank. [Ord. 2008-003]
- Part 5. ULDC, Art. 5.G.2.K.1, General [Related to TDR: Receiving Area Procedure] (page 67 and 68 of 75), is hereby amended as follows:

Reason for amendment: [Zoning] Delete SCO PIPD language adopted by Ord. 2005-002 that was inadvertently left out of Ord.2008-003, Exhibit N, which was intended to delete all prior SCO PIPD language as was originally adopted by Ord. 2004-040.

CHAPTER G **DENSITY BONUS PROGRAMS**

Section 2 Transfer of Development Rights Program (TDR) - Special Density Program

K. TDR: Receiving Area Procedure

1. General

Receiving areas shall be approved concurrent with issuance of a Development Order for a PDD, TDD or a residential subdivision, e the DRO. The following procedures shall be followed in order to become a receiving area to obtain the density bonus. [Ord. 2005 - 002]

(This space intentionally left blank.)

Notes:

Underlined language indicates proposed new language.

Language crossed out indicates language proposed to be deleted.

.... (ellipses) indicates language not amended which has been omitted to save space.

EXHIBIT E

ARTICLE 5 – SUPPLEMENTARY STANDARDS SUMMARY OF AMENDMENTS

(Updated 07/31/09)

Part 6. ULDC, Art. 5.G.2.K.3.c. [Related to Review Process and TDR: Receiving Area Procedure] (page 68 of 75), is hereby amended as follows:

2 3 4

5

1

Reason for amendment: [Zoning] Delete SCO PIPD language adopted by Ord. 2005-002 that was inadvertently left out of Ord.2008-003, Exhibit N, which was intended to delete all prior SCO PIPD language as was originally adopted by Ord. 2004-040.

6 7 8

9

CHAPTER G DENSITY BONUS PROGRAMS

Section 2 Transfer of Development Rights Program (TDR) – Special Density Program

10

K. TDR: Receiving Area Procedure

11 12 13 Review Process
 c. The transfer of any density to a planned development is reviewed as a requested use and shall be subject to the provisions of Art. 3.E, Planned Development Districts (PDDs)₇ except for SCO PIPD, which shall be approved by the DRO. A general application by a property owner for receiving area status and a density bonus shall be accepted for review

and processing pursuant to Art. 2, Development Review Process. [Ord. 2005 - 002]

14 15

Part 7. ULDC, Art. 5.G.2.K.6, Contract for Sale and Purchase of Development Rights. [Related to TDR: Receiving Area Procedure] (page 68, 68.a and 69 of 75), is hereby amended as follows:

212223

20

Reason for amendment: [Zoning/Co. Atty.] Updated to reflect current Plan policy and procedural requirements for posting surety by use of escrow agreement, or performance or security bonds.

24 25 26

27

28

29 30

31

32

33 34

35 36

37

38

39

40

41

42

43

44

45

46

47

CHAPTER G DENSITY BONUS PROGRAMS

Section 2 Transfer of Development Rights Program (TDR) – Special Density Program

K. TDR: Receiving Area Procedure

6. Contract for Sale and Purchase of Development Rights

A contract for sale and purchase of development rights, an escrow agreement, and a deed of TDR shall be required as part of the approval of a TDR transfer. The contract shall be recorded prior to certification of the site plan for a TDR receiving area. Prior to issuance of the first building permit, the funds from the escrow agreement shall be released to PBC or evidence of payment to a private party shall be provided, the deed shall be recorded and a copy of the recorded deed shall be provided to PZB. Building permits for sales models or temporary real estate sales and management offices permitted pursuant to this Code shall be exempted from this requirement regarding the release of escrow funds. A contract for sale and purchase of development rights, and an escrow agreement or performance or security bond in a manner consistent with Art. 11.B.4.A.6.c, Performance or Security Bond are A deed of TDR shall also be required as part of the approval of a TDR transfer. The contract shall be executed prior to DRO approval of a TDR receiving area. The funds from the escrow, or performance or security bond if used, must be received by PBC, or evidence of payment to a private party, before PBC releases the deed. The deed must be recorded before issuance of the first building permit for a project or a pod designated as a receiving area. This paragraph shall not apply to building permits for sales models or temporary real estate sales and management offices permitted pursuant to this code.

 $\label{lem:coder} \mbox{U:\Zoning\CODEREV\2009\BCC Hearings\2009-01 Round\1 RPA 8-27\Exhibit E-Article 5-Supplementary Standards.docx} \\$

Notes:

<u>Underlined language</u> indicates proposed new language.

Language crossed out indicates language proposed to be deleted.

.... (ellipses) indicates language not amended which has been omitted to save space.



EXHIBIT F

ARTICLE 7 - LANDSCAPING SUMMARY OF AMENDMENTS

(Updated 07/31/09)

2

3 4 5

6 7 8

9

10

CHAPTER A

11

12 13

14

24 25 26

32

44

45

46

38

53

54 55 Part 1. ULDC, Art. 7.A.1.B, Landscape Design Principles [Related to Landscape Permit] (page 6 of 47), is hereby amended as follows:

Reason for amendment: [Zoning/Industry] Amend this Section to clarify types of plan as required pursuant to Art.2, Plan Requirements. Landscape Permit is a new process proposed by the Zoning Division in this amendment to clarify responsibility of owner/contractor/landscape architect to full landscape requirements.

Section 1 Landscape and Buffering

GENERAL

B. Landscape Design Principles

The This Section establishes standards established in this Article are to be considered the minimum requirements for landscape design. It is the intent of this Article to encourage creativity in landscape design while providing general direction and criteria for the evaluation of a specific type of plan: planting, landscape or ALP in order to issue a landscape permit landscape plans, planting plans and alternative landscape plans. The following design principles are general standards to be used by County staff and DRO in evaluating whether landscape plans conform to the requirements of this Article:

Part 2. ULDC, Art. 7.B, Types of Plans [Related to Landscape Permits] (page 11 of 47), is hereby amended as follows:

Reason for amendment: [Zoning] Amend to reference a landscape permit is a requirement of the review process, and amend code to clarify procedures.

CHAPTER B TYPES OF PLANS

All A development that requires the issuance review and approval of a building permit or paving permit may also require the review and approval of a Zoning Division Landscape Permit. When landscape review and approval is required, the applicant shall submit submit and approval of one of the, as applicable the appropriate application to the Zoning Division. Plans and applications must shall be submitted in a manner and form established by the Zoning Division, and shall be reviewed for compliance with all applicable provisions of this Code. If approved, a Landscape Permit shall be issued.

Part 3. ULDC, Table 7.C.3.1 - Minimum Tier Requirements [Related to Layers of Shrubs Requirements] (page 14 of 47), is hereby amended as follows:

Reason for amendment: [Zoning/Industry] 1) Amend Note 2 to refer to Table 7.F.9.A for landscaping requirements for Incompatibility Buffer; 2) Amend Note 4 of Table 7.C.3, Minimum Tier Requirements to clarify layers of shrub planting requirements is for R.O.W. buffer only, also inform applicants to refer to Table 7.F.7.B for requirements for installation size, quantity, spacing and maturity height for shrubs; 3) Amend Note 5 to clarify interior shrub planting requirements; and, 4) Renumber Notes accordingly. These amendments are providing improved crossed references within Article 7, there are no additional requirements involved.

(This space intentionally left blank.)

Notes:

Underlined language indicates proposed new language.

Language crossed out indicates language proposed to be deleted.

.... (ellipses) indicates language not amended which has been omitted to save space.

1

Table 7.C.3-1 - Minimum Tier Requirements

| Code Requirements | U/S Tier | AGR and Glades Tiers | Exurban and Rural Tiers | | | | | | | | | | | |
|---|---|--------------------------------|-----------------------------|--|--|--|--|--|--|--|--|--|--|--|
| | Landscape Buffers ^{€-<u>/</u>} | | | | | | | | | | | | | |
| | | | | | | | | | | | | | | |
| Fences/Walls | Optional ² | Optional ² | Optional 2,3 | | | | | | | | | | | |
| Layers of Shrubs and Ground Cover ⁴ | 3 | 4 | 3 | | | | | | | | | | | |
| | Interior Land | dscaping ⁶ <u>′</u> | | | | | | | | | | | | |
| | | | | | | | | | | | | | | |
| Minimum Medium Shrub Quantities – Residential Lot ⁵ | 3 per 1,250 sq. ft. (max. 45) | 3 per 1,000 sq. ft. (max. 90) | 3 per 800 sq. ft. (max. 90) | | | | | | | | | | | |
| Minimum Medium Shrub Quantities – Non-Residential Lot ⁵ | 3 per 2,000 sq. ft. | 3 per 1,500 sq. ft. | 3 per 1,200 sq. ft. | | | | | | | | | | | |
| | | | | | | | | | | | | | | |
| | Plant Star | ndards ^{6-<u>7</u>} | | | | | | | | | | | | |
| •••• | | | | | | | | | | | | | | |
| Foundation Planting ^{56 7} | | | | | | | | | | | | | | |
| | | | | | | | | | | | | | | |

[Ord. 2005-002] [Ord. 2006-004]

Notes

- May be allowed with an approved ALP.
- Unless required by Art.7.F.9, Incompatibility Buffer. Landscape requirements (including walls and fences) for Incompatibility buffers, refer to Table 7.F.9.A- Incompatibility Buffer Standards.
- 3. Walls and fences shall be built from natural materials , such as, including but not limited to: wood, stone, etc.
- Refer to Shrub Hierarchy requirements in Table 7.F.B-6, R-O-W Buffer Shrub Type. This requirement is only for Perimeter R.O.W
 Buffers. Applicants shall also reference Table 7.F.7.B-6, R-O-W Buffer Shrub Planting Type Requirements for installation size
 quantity, spacing and maturity height for perimeter and interior shrub planting.
- quantity, spacing and maturity height for perimeter and interior shrub planting.
 Minimum I Interior quantities for shrub planting required in addition to perimeter buffer landscape requirements. Shall shall be calculated based on gross lot area, excluding preservation areas and lake tracts.
- 56. TDDs are exempt from foundation planting requirements for primary and secondary building frontages, buildings along an alleyway or accessway to a parking area, or where buildings front on a plaza or square. [Ord. 2005-002] [Ord. 2006-004]
- 67. Deviations shall be permitted for PBC owned and operated public parks in accordance with Art. 5.D.2.H, County Park Landscape Standards. [Ord. 2006-004]

19

20

(This space intentionally left blank.)

Notes:

<u>Underlined language</u> indicates proposed new language.

Language crossed out indicates language proposed to be deleted.

.... (ellipses) indicates language not amended which has been omitted to save space.

16 17

8

22

23

24 25

35 36 37

38 39

40

60

PERVIOUS SURFACE AREA AMENDMENTS - WHITE PAPER

PURPOSE AND INTENT: The primary purpose is to delete the minimum pervious surface area requirements that are overseen by the Zoning Division, where redundant to related Land Development Division minimum drainage requirements, where such provisions are not mandated by or required to fulfill the intent of any Palm Beach County (PBC) Comprehensive Plan objectives or policies. The overall intent is to retain general pervious/impervious requirements as may be needed to meet Planning and Zoning goals, while simplifying redundant processes.

All changes proposed herein are associated with zoning site development requirements. No engineering changes to pervious or other drainage related provisions are proposed herein.

BACKGROUND AND JUSTIFICATION: As part of the 2003 Managed Growth Tier System (MGTS) Code rewrite, minimum pervious surface area requirements for all new development were established in the Unified Land Development Code (ULDC) under Art. 7, Landscaping, Table 3.C.1, Minimum Tier Requirements, as noted in the excerpt below:

Table 7.C.3 - Minimum Tier Requirements

| Code Requirements | U/S Tier | AGR and Glades Tiers | Exurban and Rural Tiers | | |
|-------------------------------------|------------|----------------------|-------------------------|--|--|
| Interior Landscaping | | | | | |
| Pervious Surface Area (Overall Lot) | 30 percent | 40 percent | 50 percent | | |

The ULDC also includes numerous other references, requirements or limitations regarding pervious surface area that are of a more general nature, but also include specific provisions such as allowable reductions for urban building forms such as contained within the Westgate Community Development Area - Overlay (WCRAO) and the Traditional Development Districts. It should also be noted that the MGTS rewrite also included revisions to minimum open space requirements, which oftentimes also includes additional requirements for pervious surface area.

In the years following the adoption of the MGTS rewrite, both industry and Zoning staff noted evidence of conflicts or redundancy in the application and review of pervious and open space requirements. During this timeframe, there were several applications for variance relief requesting reductions from minimum open space and pervious requirements, with the latter including proposals to utilize pervious concrete to offset desired reductions in minimum pervious surface area.

Subsequently, towards the end of 2008 the Zoning division convened a Pervious Task Force (PTF) as a subcommittee of the Land Development Regulation Advisory Board (LDRAB), to assess Plan requirements for pervious and open space, as well as clarification of how zoning and engineering pervious requirements may be redundant. Meetings were held on September 24, October 22, and November 19, 2008. Those in attendance included industry representatives for pervious concrete technology and related systems, who were able to provide updates in green paving trends and specific locations where it was being applied. A summary review of Plan objectives and policies indicated that very little reference was made regarding pervious requirements, most of which were more specific to drainage and engineering; however, references and requirements for open space were far more specific. Additional focus on other pervious provisions of the zoning code indicated that sufficient direction or more specific pervious limitations were sufficient for the purposes of enabling good site design (emphasis on minimum landscape areas presumed to be pervious by nature), and that engineering standards to address drainage were best regulated without additional zoning oversight.

RECOMMENDATIONS: At this time, Zoning is only recommending minor changes to the MGTS minimum pervious requirements of the ULDC, primarily being the deletion of the pervious minimums referenced above. It is anticipated that as the energy conserving green building movement continues its upward trend, that additional technology and resources will enable staff to further refine pervious standards in the near future.

Due to the expansive incorporation of open space standards, references and limitations within the Plan, staff is unable to support any open space amendments at this time. However, it should be noted that the concurrent development of the commercially oriented "Infill Redevelopment Overlay" (IRO) may partially address this issue by focusing more on "usable" open space versus the current bulk regulations. If adopted, these standards may serve as the road map to future open space amendments.

Notes:

Underlined language indicates proposed new language.

Language crossed out indicates language proposed to be deleted.

.... (ellipses) indicates language not amended which has been omitted to save space.

ARTICLE 7 - LANDSCAPING SUMMARY OF AMENDMENTS

(Updated 07/31/09)

Part 4. ULDC, Table 7.C.3, Minimum Tier Requirements (page 14 of 47), is hereby amended as follows:

1 2 3

Reason for amendment: (Zoning/Industry) See White Paper above. Amend to incorporate additional direction outlined in the FLUE of the Plan:

Policy 4.3-j: The County shall amend the Unified Land Development Code to create rural design standards and development regulations for non-residential development in the Exurban and Rural Tiers. The rural design standards shall address intensity, scale, and character of these tiers, and shall:

2. provide for increased setbacks (except for roads designated as Rural Parkways); lesser lot coverage and floor area ratios; <u>increased landscape buffers</u>, <u>incorporation of open space and pervious area</u>; and, additional screening of parking areas.

4 5

6

7

8

9

CHAPTER C MGTS TIER COMPLIANCE

Section 3 Exurban and Rural Tiers

The Exurban and Rural Tiers primarily consist of larger residential lots and require the use of more informal design patterns that incorporate reduced impervious areas; preservation of native vegetation, lakes and other similar open space areas; and, more naturalistic landscaped areas. Non-residential uses shall also provide for the increased use of landscape materials in perimeter buffers, parking areas and building foundation plantings; dispersed parking with additional screening from adjacent roadways and residential uses; and, compliance with rural architectural design guidelines where applicable.

12 13 14

15

16

11

The Exurban and Rural Tiers consist of larger residential lots, development incorporating rustic architecture and building materials, and should emphasize preservation of native vegetation, dispersed parking and more naturalistic landscaped areas and informal design patterns. [Portions relocated above.]

17 18 19

Part 5. ULDC, Table 7.C.3, Minimum Tier Requirements (page 14 of 47), is hereby amended as follows:

20 21 22

Reason for amendment: (Zoning/Industry) See White Paper above. Note also, that the requirements of FLUE Policy 4.3-j.2, are addressed by previously established provisions requiring increased landscape planting areas and unimproved pathway surfaces, among others.

Note: Single underlined items were amended previously. See Part 3.

23

Table 7.C.3-1 - Minimum Tier Requirements

| rabio riolo i minimani rioi requiremente | | | | | | |
|--|------------|----------------------|-------------------------|--|--|--|
| Code Requirements | U/S Tier | AGR and Glades Tiers | Exurban and Rural Tiers | | | |
| | | | | | | |
| | | | | | | |
| Interior Landscaping ⁶⁷ | | | | | | |
| | | | | | | |
| Pervious Surface Area (Overall Lot) | 30 percent | 40 percent | 50 percent | | | |
| | | | | | | |
| | | | | | | |
| | | | | | | |
| [Ord. 2005-002] [Ord. 2006-004] | | | | | | |
| Notes | | | | | | |
| | | | | | | |

24 25 26

Part 6. ULDC Art. 4.B.1.A.121.b, Commercial Greenhouse (page 85-86 of 155), is hereby amended as follows:

Reason for amendment: (Zoning) Deviation of up to 80 percent pervious no longer required due to deletion of minimum pervious surface area requirement from Table 3.C.1, Minimum Tier Requirements.

31 32

34

CHAPTER B SUPPLEMENTARY USE STANDARDS

33 Section 1 Uses

A. Definitions and Supplementary Standards for Specific Uses

Notes:

Underlined language indicates proposed new language.

Language crossed out indicates language proposed to be deleted.

.... (ellipses) indicates language not amended which has been omitted to save space.

EXHIBIT F

ARTICLE 7 - LANDSCAPING SUMMARY OF AMENDMENTS

(Updated 07/31/09)

121. Shade House

b. Commercial Greenhouse

Commercial greenhouses having roofs and walls made of rolled plastic or other similar materials, used for the indoor cultivation of plants, including hydroponic farming using water containing dissolved inorganic nutrients, may be permitted in the AGR districts, subject to the following: [Ord. 2006-004]

• • • •

9) Pervious Surface Area

An exception to the requirements of Table 7.C.2-1, Minimum Tier Requirements may be made for Commercial Greenhouses to allow for an increase in impervious surface area up to 80 percent, provided all applicable agencies responsible for reviewing for adequate drainage, review and approve the application for compliance prior to DRO certification or issuance of a building permit. [Ord. 2006-004]

Part 7. ULDC, Art. 7.E, Installation, Maintenance, Pruning and Irrigation [Related to Landscape Permit Requirements] (page 26 of 47), is hereby amended as follows:

Reason for amendment: [Zoning/Industry] Amend to require issuance of a landscape permit that will assist staff, contractor and owner on requirements and obligations related to permit, inspection and maintenance of the landscape materials. Currently, permitting and inspections are done through the Building Permit process, a typical building permit application is routed to Zoning Division for determination whether a landscape review and permit is required prior to the approval of the Building Permit application. The intent of amendments to Chapter E is to tie all the Zoning-landscaping and Building permit processes together.

CHAPTER E REVIEW, INSTALLATION, AND MAINTENANCE, PRUNING AND IRRIGATION

The following standards are the minimum for required installation, maintenance, irrigation, and replacement of trees and landscape material This Chapter establishes standards for the landscape review, installation and maintenance of trees and landscape material.

Section 2 Landscape Permit

To ensure compliance with the various requirements associated with a new development permit for installation and maintenance of landscape on site, the applicant shall:

- A. Submit an application for a Landscape Review on forms prepared by the Zoning Division;
- B. Comply with Code requirements and any conditions of approval;
- C. Schedule and receive approval of all required landscape inspections; and,
- D. Adhere to long-term landscape maintenance obligations and all material associated with the application.

[Renumber accordingly]

Part 8. ULDC, Art. 7.F, Perimeter Buffer Landscape Requirements (page 32 of 47), is hereby amended as follows:

Reason for amendment: [Zoning/Industry] Amend to: 1) Amend Table Title. See Part 9 for reasons for amending title of table.

54 L

CHAPTER F PERIMETER BUFFER LANDSCAPE REQUIREMENTS

Landscape buffers shall be installed and maintained in accordance with the following standards.

5 ...

Section 2 Trees, Shrubs, and Hedges

Trees, shrubs, and hedges shall be provided in all perimeter buffers in accordance with the following standards:

B. Shrubs

Shrubs shall be installed according to Table 7.F.7.B-6, Shrub Planting Requirements R-O-W Buffer Types.

Notes:

<u>Underlined language</u> indicates proposed new language.

Language crossed out indicates language proposed to be deleted.

.... (ellipses) indicates language not amended which has been omitted to save space.

16 17 18

19

20

21

22 23

24

25

26

Reason for amendment: [Zoning/Industry] 1) Amend Table Title to indicate that these are shrub planting requirements: installation height, spacing, quantity and maturity height for perimeter and interior planting.

2) Switch existing 2nd, 3rd and 4th columns so that the order of planting shrubs are as follows: size, quantity, spacing. 3) Utilize an easier method of establishing quantity, i.e. using linear feet versus percentage. 4) Delete Note 1 since when this code requirement was established, there was limited availability of medium to large native shrubs, now native shrubs are available in different sizes. 5) Clarify that the hierarchical of small/medium/large shrub materials must be maintained at maturity to achieve the layering effect, and provides visual interest. This is a requirement for all R.O.W. buffers since the primary objective is to create visual interest. For incompatibility buffer, which has a 6-foot high landscape barrier to provide screening effect, the hierarchical visual effect of shrub materials is secondary.

Table 7.F.7.B - -6- R-O-W Buffer Shrub Types-Planting Requirements

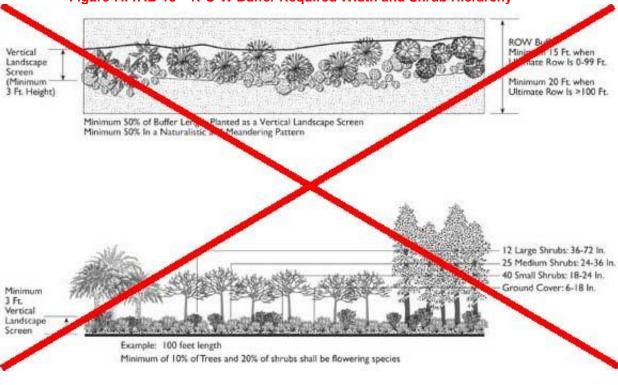
| Shrub Type | Minimum Height at Installation (Size) | Minimum Percentage Number of Shrubs Per Linear Foot ³ of Buffer Length | Minimum Maximum Spacing at Installation | Minimum Maximum¹ Maintained Height at Maturity |
|---------------|---|---|---|--|
| Ground Cover | 6 inches | 100 percent 2 per 1 linear foot | 6 inches | n/a |
| Small Shrubs | 18 inches | 50 percent 1 per 2 linear feet | 24 inches | 24- <u>36</u> inches |
| Medium Shrubs | 24 inches | 25 percent 1 per 4 linear feet | 30 <u>48</u> inches | 36 <u>48</u> inches |
| Large Shrubs | 36 inches | 25 percent <u>1 per 4</u> <u>linear feet</u> | 48 inches | 48 inches <u>n/a</u> |

- ay be reduced by six inches for use of native plant material.
- Refers to area planted, not including spread of the shrubs. Maximum maintained height is established to maintain the hierarchical visual effect for Perimeter R.O.W. buffer.

ULDC, Figure 7.F.7.B-13 - R-O-W Buffer Required Width and Shrub Hierarchy (page 35 Part 10. of 47), is hereby amended as follows:

Reason for amendment: [Zoning/Industry] 1) Amend to delete Figure below and replace it with a new Figure 7.F.7.B to reflect revised method of calculation shown in Part 6. This Figure is a typical example only and does not reflect all scenarios of buffer requirements. 2) Amend Title to show this is an example to show the hierarchical effect of shrub layers.

R-O-W Buffer Required Width and Shrub Hierarchy



27 28

Notes:

Underlined language indicates proposed new language.

Language crossed out indicates language proposed to be deleted.

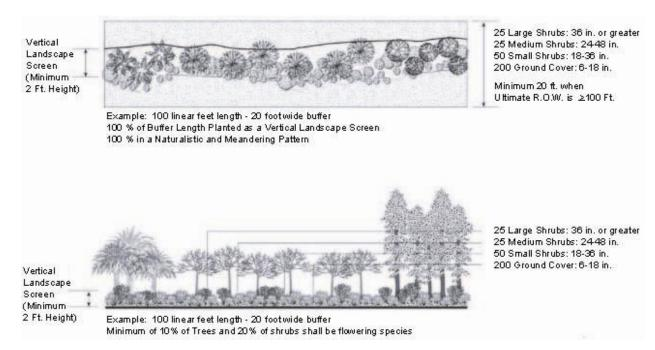
.... (ellipses) indicates language not amended which has been omitted to save space.

ARTICLE 7 - LANDSCAPING SUMMARY OF AMENDMENTS

(Updated 07/31/09)

Figure 7

<u>Figure 7.F.7.B - Buffer Width, Trees and Shrub Layers</u> <u>An Example of Planting Requirements for a Perimeter R-O-W Buffer</u>



Part 11. ULDC, Art. 7.F.7.C Planting Pattern (page 35 of 47), is hereby amended as follows:

Reason for amendment: [Zoning/Industry] Amend to clarify planting pattern for a perimeter R-O-W buffer.

CHAPTER F PERIMETER BUFFER LANDSCAPE REQUIREMENTS

Section 7 R-O-W Buffer

3 4

5 6

7

8 9

10 11

12 13

14

15

16 17

18 19 20

21 22 23

24

25

26 27 28

29

30

31

32

33 34 35

36 37

38

39

C. Planting Pattern for a Perimeter R-O-W Buffer

A minimum of 50 One hundred percent of the buffer width length shall be composed of a continuous opaque vertical landscape screen at least three two feet in height, planted in a meandering pattern as illustrated in Figure 7.F.7.B-13, R-O-W Buffer Required Width, Trees and Shrub Hierarchy Layers, and composed of the shrub types listed in Table 7.F.7.B-6, R-O-W Buffer Shrub Planting Types Requirements. The area of the R-O-W buffer not planted with trees and shrubs shall be landscaped with ground cover treatment.

Part 12. ULDC, Art. 7.F.9, Incompatibility Buffer (page 36 of 47), is hereby amended as follows:

Reason for amendment: [Zoning] Amend Art.7.F.9 1) to clarify landscape requirements for an Incompatibility Buffer and shrub mix. 2) Replace the word "screen" with "landscape barrier", which has a definition in Art.1.I and has been referred in other parts of Art.7. 3) Amend Table 7.F.9.A, Incompatibility Buffer Standards to add a column for shrub quantity. This column is to clarify the number of rows of shrubs for each type of Incompatibility Buffer. The amendments are clarification of current practice/implementation and not an increase in plant quantities. 4) Switch existing 3rd and 4th columns to start with landscape barrier height first, and specify whether a wall is needed to satisfy the landscape barrier requirement.

CHAPTER F PERIMETER BUFFER LANDSCAPE REQUIREMENTS

Landscape buffers shall be installed and maintained in accordance with the following standards.

Section 9 Incompatibility Buffer

An incompatibility buffer shall be required between all incompatible use types or incompatible pods in a Planned Development, in accordance with the requirements of Table 7.F.9.A-7, Incompatibility Buffer Standards, shall provide a minimum six foot high continuous solid opaque visual screen composed of hedges or shrubs, either alone or in combination with a wall, fence, or berm.

Notes:

<u>Underlined language</u> indicates proposed new language.

Language crossed out indicates language proposed to be deleted.

.... (ellipses) indicates language not amended which has been omitted to save space.

Relocated language is shown as *italicized* with reference in parenthesis.

BCC Zoning Hearing

August 27, 2009

A. Type

Incompatibility buffers shall be one of the types listed in, Table 7.F.9.B-8 Required Incompatibility Buffer Types.

Landscape Requirements

An Incompatibility buffer shall consist of a continuous, opaque landscape barrier. landscape barrier shall either be a hedge, fence or a wall. Shrubs and trees shall be required in addition to the barrier pursuant to the Table below.

Required Shrub Mix

- a. Groundcover is not allowed to substitute for shrubs.
- Type 1 shall have a mix of small and medium shrubs to complete the required rows of shrubs.
- Types 2 and 3 shall have a mix of small, medium and large shrubs to complete the required rows of shrubs.
- Refer to Table 7.F.7.B, Shrub Planting Requirements.

Table 7.F.9.A - Incompatibility Buffer Standards

| Buffer Type | Width (in feet) | Minimum Screen Landscape Barrier Height (in feet) | Walls Required | Minimum row of Shrubs | Maximum Tree Spacing (in feet, on center) |
|----------------|--------------------|---|----------------|--------------------------|---|
| Type 1 | 10 | 6 | No | 2 | 20 |
| Type 2 | 15 | 6 | No | <u>2</u> | 20 |
| Type 3 | 20 | 6 | Yes | <u>3</u> | 20 |

[Ord. 2008-003]

Note:

The wall requirement shall be waived where a Type 3 Incompatibility Buffer is required in an AGR PUD in 1. accordance with Art.3.E.2.F.4.d, Landscape Buffer. [Ord. 2008-003]

17 18

16

19 20

21 22

23

24 25

26

27

28

29

30

31

32

33

34 35

36

37 38

39

40

41

42

43

44

45

46

47

48

49

50

Part 13. ULDC, Art. 7.H.2, Administration (page 44 of 47), is hereby amended as follows:

Reason for amendment: [Zoning/Industry] Amend to establish provisions for a Landscape Permit and to clarify the various types of inspections currently performed by staff related to landscaping installation, inspections and maintenance.

CHAPTER H ENFORCEMENT

Section 2 Administration

A. Landscape Permit

Landscape Plan applications for review shall be submitted in compliance with the provisions of this Chapter. When all requirements are satisfied, the appropriate staff shall issue a Landscape Permit that shall reference the approved Landscape Plan associated with the permit in addition to any necessary inspections, conditions and maintenance obligations. The Permit shall be maintained on site until the final landscape inspection is signed off by the PBC Inspector. A copy of the landscape permit shall be maintained in the associated official Building Permit record, as well as the Zoning Division file.

AB. Field Inspections

Unless otherwise provided in this Article, all development subject to this Article may be inspected by PZB prior to and after installation of required landscaping. Required landscaping shall be approved by PZB prior to the issuance of a paving permit, CO, or Certificate of Completion, whichever occurs first.

Types of Landscape Inspection

- 1. Preliminary Inspection required to verify existing grades, vegetation and necessary site preparation has been completed prior to any plant material being installed on the site to comply with the Landscape Permit;
- Final Inspection required as part of the typical building permit process to ensure landscape material, irrigation and conditions of approval on a development order are in compliance prior to final sign off that the landscape is completed and installed in accordance to the Landscape Permit.
- Annual Inspection scheduled on the one year anniversary date from the date of the Final Inspection noted on the Landscape Permit. Inspection shall be performed to ensure all landscape and irrigation continually complies with the Landscape Permit. If material or

Notes:

Underlined language indicates proposed new language.

Language crossed out indicates language proposed to be deleted.

.... (ellipses) indicates language not amended which has been omitted to save space.

EXHIBIT F

ARTICLE 7 - LANDSCAPING SUMMARY OF AMENDMENTS

(Updated 07/31/09)

irrigation is missing, dead or damaged the property owner shall be provided with a Notice to Correct, pursuant to Article 10, Code Enforcement.

4. Monitoring Inspection - performed to respond to complaint of missing or damaged plant material or changes to the landscape not approved in accordance with the Landscape Permit.

BC. Certification of Compliance

In addition to initial field Final I Inspection and certification by PZB, the land owner shall submit a Certificate of Compliance, in a form approved by the Zoning Director, to the County Landscape Section as a condition of issuance of a CO or Certificate of Completion. This certificate shall be prepared and signed by a landscape architect licensed by the State of Florida and demonstrate that all of the provisions of this Article have been met. The certification statement, included in Art. 7, as Appendix 3.C, Certification of Compliance, shall appear on the be made part of the documentation in the official building permit file certification report.

• • • •

U:\Zoning\CODERE\\2009\BCC Hearings\2009-01 Round\1 RPA 8-27\Exhibit F- Article 7- Landscaping.docx

Notes:

<u>Underlined language</u> indicates proposed new language.

Language crossed out indicates language proposed to be deleted.

.... (ellipses) indicates language not amended which has been omitted to save space.



EXHIBIT G

ARTICLE 8 - SIGNAGE SUMMARY OF AMENDMENTS

(Updated 06/26/09)

5

6

7

8

9 10 11

12

13

53 54

48

59 60 61

62

63

Language crossed out indicates language proposed to be deleted.

.... (ellipses) indicates language not amended which has been omitted to save space.

Relocated language is shown as *italicized* with reference in parenthesis.

Part 1. ULDC, Art. 8.E.3. Master Sign Program Plan [Related to Standards for Master Sign Plans], (page 17 and 18 of 40), is hereby amended as follows:

Reason for amendment: [Zoning] Amendment to clarify when a master sign plan is required.

CHAPTER E PROCEDURES FOR SIGNAGE

Section 3 Master Sign Program Plan

B. Submittals 1. Preliminary Master Sign Plan (PMSP)

A PMSP shall be submitted to the Zoning Division at the time of initial application, and shall be subject to the same review and approval process as the development itself. The initial PMSP shall include the total number of all proposed signs or sign types, the location of sign types on a site plan and general building elevations, drawings, sketches of generic sign types, a computation of the total allowable sign area for each sign and sign type (the sign budget), the height of each sign, and the proposed location of each sign on a site plan or general building elevations. A PMSP shall also describe proposed public artwork that would be exempt from sign area calculations. Subsequent development orders for Zoning approval or building permits, submitted following the initial approval of a development without a Final Master Sign Plan, shall only be required to submit signage information related to the affected ar<u>ea</u>.

2. Final Master Sign Plan (FMSP)

A FMSP shall be reviewed and approved, approved with conditions, or denied at Final DRO. Concurrent with architectural review submittal and approval, in accordance with Article 5.C, DESIGN STANDARDS, a master sign plan The specific requirements for the FMSP shall be prepared pursuant to the requirements in the Technical Manual consist of the following, shall be submitted:

- Drawings or sketches indicating the exterior surface details such as font, type, size, dimensions, and base planting details for all signs and types;
- A written program of standards for all sign types to be distributed to future tenants, including color, size, illumination, construction details, placement and the necessity for PBC review: and
- A visual representation of unified color, unified graphics, materials and illumination standards for all sign types.

In addition, the DRO shall make the following determinations:

- The proposed signs are compatible in style and character with any building to which the sign is to be attached, any surrounding structures, and any adjoining signage on the site;
- Future tenants will be provided adequate opportunities to construct, erect or maintain a sign for identification; and
- Directional signage and building addressing is adequate for pedestrian and vehicular circulation and emergency vehicle access. [Relocated from 8.E.3.C below.]

C. Approval Process

A MSP shall be subject to, and part of, the same review and approval process as the development itself. In approving a MSP, the DRO, ZC, or BCC, shall find that:

- The proposed signs are compatible in style and character with any building to which the is to be attached, any surrounding structures, and any adjoining signage on the site;
- Future tenants will be provided adequate opportunities to construct, erect or maintain a sign for identification; and
- Directional signage and building addressing is adequate for pedestrian and vehicular circulation and emergency vehicle access.

Part 2. ULDC, Art. 8.F.3. Building Frontage [Related to Standards for Specific Sign Types], (page 22 of 40), is hereby amended as follows:

Reason for amendment: [Zoning] Amendment to address consistency in how to calculate wall signage for large scale commercial developments and to allow greater recesses and projections for large scale commercial structures. Currently large scale tenants have greater restrictions because of the requirement to incorporate recesses and projections.

Notes:

Section 3

CHAPTER F

Underlined language indicates proposed new language.

Building Frontage

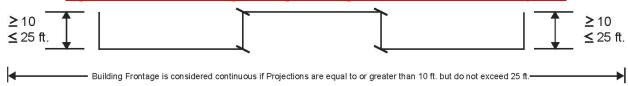
GENERAL PROVISIONS FOR SIGN TYPES

For the purpose of this Section, a building's frontage is considered continuous if projections or recesses

in a building wall do not exceed ten feet in any direction. For the purpose of Article 5.C.1.I., Large Scale Commercial Development, a building's frontage is considered continuous if projections or recesses in a

1

building or wall are a minimum of ten feet in any direction but do not exceed 25 feet,



11

Part 3. ULDC, Art. 8.G.1.A, Wall signs [Related to Standards for Specific Sign Types], (page 24 of 40), is hereby amended as follows:

Reason for amendment: [Zoning] Amend to allow signs on uses that do not face a public R-O-W. Code language was originally intended to only provide signage for tenants that could be seen by customers from streets. However, in MUPDs and commercial pods of PUDs uses do not always face streets and need signage to provide visibility from parking lots. Current language is too restrictive and has resulted in requests for Type II Variances that have typically been supported by the Zoning Commission.

16 17 18

19

20

21

CHAPTER G STANDARDS FOR SPECIFIC SIGN TYPES

Section 1 **Building Mounted Signs**

A. Wall Signs

Wall signs, including signs mounted on a mansard roof or parapet, are subject to the standards in Table 8.G.1.A-4, Wall Sign Standards. No wall sign may cover wholly or partially any required wall opening.

22 23 24

Table 8.G.1.A-4-Wall Sign Standards

| | U/S Tier | AG-R Tier | Exurban, Rural, and Glades Tiers | |
|--|---|--|---|--|
| Maximum Sign Area (per linear ft. of the wall to which the sign is attached) | 1.0 sq. ft. along building frontage, a minimum of 24 square | 0.75 sq. ft. along building frontage, a minimum of 24 square | 0.5 sq. ft. along building frontage, a minimum of 24 square | |
| | feet ¹ | feet ¹ | feet ¹ | |
| | 0.5 sq. ft. along the side and rear walls | | | |
| | 0.25 sq. ft. for walls facing a residential zoning district. | | | |
| Allowable Facades | Front, Side, and Rear if facing a street | Front and Side | Front facing a R-O-W only | |
| Minimum Horizontal and Vertical Separation Between Signs | 3 ft. | 3 ft. | 3 ft. | |
| Maximum Projection from Surface of Building ² | 24 in. | 24 in. | 24 in. | |
| Minimum Vertical Separation Between Sign and Roof Line | 6 in. | 6 in. | 6 in. | |
| Minimum Horizontal Separation Between Sign and Wall Edge | 6 in. | 6 in. | 6 in. | |
| | | | | |

37 38 39

25

U:\Zoning\CODERE\/2009\BCC Hearings\2009-01 Round\1 RPA 8-27\Exhibit G - Article 8 - Signage.docx

Notes:

Underlined language indicates proposed new language.

Language crossed out indicates language proposed to be deleted.

.... (ellipses) indicates language not amended which has been omitted to save space.

ARTICLE 14 - ENVIRONMENTAL STANDARDS SUMMARY OF AMENDMENTS

(Updated 07/31/09)

2 3

Part 1. ULDC, Art. 14.A, Sea Turtle Protection and Sand Preservation, (page 6 of 50), is hereby amended as follows:

Reason for amendment: [ERM] 1) Amend to clarify language and jurisdictional limits and to improve

in the existing beaches and dunes of PBC require the preservation of these materials within the

SEA TURTLE PROTECTION AND SAND PRESERVATION

4 5 6

7

8

9

10

12

13 14

consistency with other agency guidelines; and, 2) amend to clarify requirements related to illumination within the STPZ; 3) amend to clarify requirements related to visibility of illumination.

Section 1

11

CHAPTER A

The purpose of this Chapter is to reduce impacts of coastal lighting and beach obstructions on sea turtles. and prohibit the removal of sand from This Chapter is also intended to maintain the volume and quality of sand presently existing within the beach/dune system. The unique characteristics of sediments contained

Purpose and Intent

15 beach/dune system.

16

Section 6 Jurisdiction

18 19

17

24 25 26

41

42

43 44 45

46

47

48

49 50 51

61

- D. Within the limits of jurisdiction of the STPZ as defined in this Chapter, no person, firm, corporation, municipality, special district or public agency shall perform new building construction or install any new artificial lighting on any property that, in whole or in part, is seaward of a line 600 feet landward of the mean high water line without first having obtained an approved Sea Turtle Protection Lighting Plan (STLP) from ERM as provided for in this Chapter. Existing beachfront lighting located within or causing direct or indirect illumination within the STPZ as defined herein shall comply with Article 14.A.11, Standards for Existing Beachfront Lighting.
- F. Beach obstructions are exempt from the requirements of this Section Article. However, this exemption shall not be in effect during sea turtle nesting season (March 1 - October 31) unless the structures are removed daily from the beach from sunset until two hours following sunrise or after completion of a dedicated independent sea turtle nesting survey by a Marine Turtle Permit Holderprior to 9:30 p.m., and are not moved onto, or placed on the beach before completion of monitoring conducted by personnel with prior experience and training in nest survey procedures and possessing a valid Fish and Wildlife Conservation Commission Marine Turtle Permit (daily sea turtle monitoring), or unless the beach furniture is being actively used or attended during the period of time from 9:30 p.m. until the next days monitoring. Beach obstructions shall be removed from the beach or placed in a single row as close to the toe of the dune as possible in an area that does not impact native vegetation or significantly affect sea turtles. Exemptions under this provision are not intended to authorize any violation of F.S. § 370.12 379.2431 or any of the provisions of the Endangered Species Act of 1973, as may be amended. (Ord. No. 05-27, § 3.QQ) [Ord. 2006-036]

Section 7 **De Minimis**

Those projects for which ERM provides a written determination that there will be no significant adverse environmental impacts. Approvals may include but are not limited to: removal of a light source whether approved or not approved; reduction in light intensity of a light source; installation of a light source within the STPZ which is not directly or indirectly visible from the beach.

Section 8 Sea Turtle Protection Lighting Plan

- A. A STLP approval is required for all new building construction and new artificial lighting proposed within the limits described in Section 6.D STPZ. A STLP shall be approved by ERM prior to the issuance of a building permit by the PZB or the local building department.
- F. STLP approval shall not be issued or processed until the application fee and any and all information necessary to fully understand the extent, nature, and potential impacts of a proposed lighting plan are received by ERM. Such information may include, but is not limited to:
 - 5. Electrical, building and landscape plans shall be submitted illustrating all exterior lights and <mark>w₩</mark>indows within jurisdictional boundaries line of sight of the beach. Light and window tinting information shall include:

Notes:

Underlined language indicates proposed new language.

Language crossed out indicates language proposed to be deleted.

.... (ellipses) indicates language not amended which has been omitted to save space.

ARTICLE 14 – ENVIRONMENTAL STANDARDS SUMMARY OF AMENDMENTS

(Updated 07/31/09)

Protective/mitigative measures to minimize lighting impacts on sea turtles, including
measures to prevent direct and indirect illumination that is visible from the beach of areas
seaward of the crest of the dune.

Section 9 Criteria for STLP Approval

A. A STLP approval may be issued pursuant to this Chapter provided that the applicant provides to ERM reasonable assurance that there shall be no adverse impacts to sea turtles, sea turtle nesting, and sea turtle habitat, and that the following criteria will be met:

- Any and all light fixtures shall be designed to be the minimum level necessary for safety and will be positioned such that they do not cause <u>direct or indirect</u> illumination <u>that is visible from</u> <u>the beach.</u> (<u>direct or indirect</u>) of areas seaward of the existing seawall or crest of dune and the source of light is not directly visible from the beach;
 - a. All outdoor lighting and exterior lighting shall be directed downwards. No lights shall be directed upwards.
 - b. Filters shall be prohibited.
 - c. All exterior fixtures on the seaward and the shore perpendicular sides of the building (and the landward side of the building if they are visible from the beach) shall be well shielded and full cut-off.
 - d. Long wave length lights that produce light that measures greater than 570 nanometers, shall be used for all coastal construction visible from and adjacent to the beach. Bright white light, such as metal halide, halogen, fluorescent, mercury vapor and incandescent lamps will not be approved. Shorter wavelength lights will only be approved in areas where direct or indirect illumination is not visible from the beach.
- 2. Use of Window Treatments at Multifamily Residential Properties: In common areas of a multi-family residential property, window treatments that are sufficient to prevent direct or indirect illumination visible from the beach shall be required on all windows visible from the beach within jurisdictional boundaries.
- 23. ERM determines that coastal lighting alternatives and modifications to lessen impacts are infeasible; and
- 34. ERM determines that the cumulative impacts of the subject lighting project and other similar lighting projects will also meet the criteria of this Chapter Article.
- B. Measures that may be implemented to protect sea turtles include: elimination, modification or alteration of all proposed and/or existing exterior lights that cause direct or indirect illumination which is directly or indirectly of areas seaward of the existing crest of dune or which are visible from the beach.
- C. All lighting installed after September 2, 1987 in unincorporated PBC and in municipalities that do not have a STPO in effect shall comply with the following standards:
 - no <u>Aa</u>rtificial public or private light source shall <u>not cause illumination which is</u> directly or indirectly illuminate areas seaward of the crest of the dune or be visible from the beach where it may deter adult female sea turtles from nesting or disorient hatchlings;
 - tThe installation of coastal lighting shall reflect the standards and mitigative measures
 published in the current state-of-the-art manual pertaining to coastal lighting and sea turtle
 conservation available at ERM (Witherington, Blair E. & Eric R. Martin, Understanding,
 Assessing and Resolving Light-pollution Problems on Sea Turtle Nesting Beaches, Florida
 Marine Research Institute Technical Report, Florida Department of Environmental Protection,
 19962000).
 - 3. <u>aAny</u> and all light fixtures shall be designed and/or positioned such that they do not cause direct or indirect illumination which is directly or indirectly of areas seaward of the crest of the dune and the source of light is not directly visible from the beach,
 - 4. <u>aA</u>II lights on balconies shall be eliminated or shielded from the beach. Proposed balcony lights which do not meet standard Art. 14.A.9.C.1, above shall not be authorized, and [Ord. 2005 002]
 - 5. <u>aA</u>rtificial lighting for decorative or accent purposes <u>and uplights</u>shall not be authorized within the zone of jurisdiction unless it <u>is will</u> not <u>be</u> directly or indirectly visible from the beach.
 - 6. Lighting used in parking lots within the STPZ shall be:
 - a. Set on a base which raises the source of light no higher than 48 inches off the ground unless the lighting is not does not cause illumination or is not directly or indirectly visible from the beach.
 - b. Positioned and/or shielded such that the source of light is not visible from the beach and does not cause illumination directly or indirectly visible from the beach.

B. Permanent firepits shall be positioned and/or shielded to ensure that the source of illumination is not directly or indirectly visible from the beach. Maximum flame height shall be determined at final inspection.

Notes:

<u>Underlined language</u> indicates proposed new language.

Language crossed out indicates language proposed to be deleted.

.... (ellipses) indicates language not amended which has been omitted to save space.

ARTICLE 14 – ENVIRONMENTAL STANDARDS SUMMARY OF AMENDMENTS

(Updated 07/31/09)

| 1 | |
|---|--|
| 2 | |
| 3 | |
| 4 | |
| 5 | |

89. Open fires on the beach shall be prohibited during Sea Turtle Nesting season. [Ord. 2005 – 002]

₱10. Tinted glass or any window film applied to window glass which meets the defined criteria for tinted glass, shall be installed on all windows and doors within line of sight of the beach.

11. Pool deck lights and underwater pool lights shall be turned off while the pool is closed at sunset during sea turtle nesting season, March 1st – October 31st. The use of an automatic timer shall be acceptable only for pool lighting.

Section 10 Inspection Required

 A. Prior to the issuance of a Certificate of Occupancy (CO) by the PZB or local building department, each facility shall be inspected for compliance as follows:
1. Upon completion of the construction activities, a State of Florida registered architect,

inspection which includes a night survey with all the beachfront lighting turned on to the highest illumination levels.

3. The inspector shall sign and seal the inspection report which includes a certification that:

c. the beachfront lighting does not <u>cause</u> directly or indirectly <u>illumination that is visible from</u> the beach <u>illuminate areas seaward of the crest of the dune</u> at the time of the night inspection; and

landscape architect, environmental professional or professional engineer shall conduct a site

Section 11 Standards for Existing Beachfront Lighting

A. Adjustment to Essential Lighting

In some cases Changing coastal conditions (including but not limited to erosion, renourishment, vegetation impacts, etc.,), it-may be desirable-necessitate-to retrofitting light fixtures. Installation of a new fixture shall require an approved Sea Turtle Lighting Plan (STLP) that must comply with Article 14.A. 9, Criteria for STLP Approval. Retrofits to existing fixtures shall be designed and/or positioned to ensure that they do not cause illumination that is directly or indirectly visible from the beach. and install and shield low pressure sodium vapor lights producing wavelengths between 589 and 590 nanometers. [Ord. 2006-036]

B. Reduction of Indirect Lighting on the Beach

The installation <u>and maintenance</u> of ground level barriers including dense native vegetation is strongly encouraged and may be required to reduce the amount of lighting striking the beach/dune system.

C. Lighting for Pedestrian Traffic

Lights illuminating beach access points, dune crossovers, beach walkways, piers or any other structure seaward of the crest of the dune designed for pedestrian traffic shall be the minimum level necessary to maintain safety and shall be located and shielded such that lights and their illumination are not directly or indirectly visible from the beach.

E. Special Lighting Restrictions during the Nesting Season

 Effective May 1, 1988, and continuously throughout each nesting season (March 1 through October 31), external light sources that are <u>directly or indirectly</u> visible from the beach or illuminate directly or indirectly areas seaward of the crest of the dune shall be disconnected or otherwise modified to comply with this Chapter.

G. Enforcement and Implementation of Corrective Measures

 In areas where compliance with the lighting conditions of this article are not evidenced, non-compliant property owners shall be required to implement appropriate corrective measures, developed in consultation with ERM to correct negative impacts to sea turtles. Corrective measures shall be implemented in addition to applicable penalties and fines. Any corrective program implemented as a result of noncompliance with lighting conditions of this article shall remain in effect until such time that acceptable beachfront lighting is achieved. Relocation of nests where authorized by the FFWCC shall be considered only as a last resort and as a temporary measure while other solutions are being developed and implemented.

Section 13 Standards for SPZ

 A. There shall be no net loss of sand from the SPZ. Sand temporarily excavated from the SPZ shall be returned to the SPZ prior to the issuance of a building department CO where a CO is required, or within six months of the excavation for projects which

Notes:

Underlined language indicates proposed new language.

Language crossed out indicates language proposed to be deleted.

.... (ellipses) indicates language not amended which has been omitted to save space.

ARTICLE 14 - ENVIRONMENTAL STANDARDS SUMMARY OF AMENDMENTS

(Updated 07/31/09)

| | to not require a CO. In addition, the sand may not be degraded by mixing with any sediment, soil, |
|--|--|
| | or material, such that it will not meet the definition for beach compatible sand as defined. |
| | in material, such that it will not most the definition for bedon compatible said as defined. |
| •••• | |
| ection | 15 Fees |
| A. F | Fees shall be required as established by the approved fee schedule. |
| | and the second s |
| | |
| ection | 16 Violations |
| | |
| | nstallation of beachfront light fixtures in the limits described in Section 6.D, STPZ without ERM |
| a | approval. |
| •••• | |
| | |
| art 2. | ULDC, Art. 14.C.7.B, Approval of Development for Schools, New Construction of Utilities, Road Right-of-Way Projects, Projects Requiring DRO Review and Agriculture |
| | of 10 Acres in Size or Greater (page 32 of 50), is hereby amended as follows: |
| ason | for amendment: [ERM] Amend to add a designation for government and commercial projects, |
| | those that may be exempt from DRO review, to the list of sites requiring approval prior to |
| | of native vegetation and add language to specify when projects exempt from DRO review must |
| | plication for approval to remove native vegetation to ERM. |
| | |
| CHAPTE | R C VEGETATION PRESERVATION AND PROTECTION |
| ection | 7 Application, Process, and General Standards |
| | |
| _ | |
| | |
| (| Construction of Utilities, Road Right-of-Way Projects, Projects Requiring DRO Review and |
| | Construction of Utilities, Road Right-of-Way Projects, Projects Requiring DRO Review and Agriculture of 10 Acres in Size or Greater |
| | Construction of Utilities, Road Right-of-Way Projects, Projects Requiring DRO Review and Agriculture of 10 Acres in Size or Greater 1. Requirements and Process |
| | Requirements and Process a. Projects involving the development of a commercial projects, government projects, |
| | Construction of Utilities, Road Right-of-Way Projects, Projects Requiring DRO Review and Agriculture of 10 Acres in Size or Greater 1. Requirements and Process a. Projects involving the development of a commercial projects, government projects, schools, new construction of a utility, road right of way projects, projects requiring DRO |
| | Construction of Utilities, Road Right-of-Way Projects, Projects Requiring DRO Review and Agriculture of 10 Acres in Size or Greater 1. Requirements and Process a. Projects involving the development of a commercial projects, government projects, schools, new construction of a utility, road right of way projects, projects requiring DRO review, and agricultural parcels of 10 acres or greater shall apply to ERM for approval of |
| | Construction of Utilities, Road Right-of-Way Projects, Projects Requiring DRO Review and Agriculture of 10 Acres in Size or Greater 1. Requirements and Process a. Projects involving the development of a commercial projects, government projects, schools, new construction of a utility, road right of way projects, projects requiring DRO review, and agricultural parcels of 10 acres or greater shall apply to ERM for approval of said project on forms provided by ERM. Projects that are exempt from the DRO process |
| | Construction of Utilities, Road Right-of-Way Projects, Projects Requiring DRO Review and Agriculture of 10 Acres in Size or Greater 1. Requirements and Process a. Projects involving the development of a commercial projects, government projects, schools, new construction of a utility, road right of way projects, projects requiring DRO review, and agricultural parcels of 10 acres or greater shall apply to ERM for approval of said project on forms provided by ERM. Projects that are exempt from the DRO process must make application for approval to remove native vegetation to ERM within 30 days of |
| | Construction of Utilities, Road Right-of-Way Projects, Projects Requiring DRO Review and Agriculture of 10 Acres in Size or Greater 1. Requirements and Process a. Projects involving the development of a commercial projects, government projects, schools, new construction of a utility, road right of way projects, projects requiring DRO review, and agricultural parcels of 10 acres or greater shall apply to ERM for approval of said project on forms provided by ERM. Projects that are exempt from the DRO process |
| | Construction of Utilities, Road Right-of-Way Projects, Projects Requiring DRO Review and Agriculture of 10 Acres in Size or Greater 1. Requirements and Process a. Projects involving the development of a commercial projects, government projects, schools, new construction of a utility, road right of way projects, projects requiring DRO review, and agricultural parcels of 10 acres or greater shall apply to ERM for approval of said project on forms provided by ERM. Projects that are exempt from the DRO process must make application for approval to remove native vegetation to ERM within 30 days of |
| | Construction of Utilities, Road Right-of-Way Projects, Projects Requiring DRO Review and Agriculture of 10 Acres in Size or Greater 1. Requirements and Process a. Projects involving the development of a commercial projects, government projects, schools, new construction of a utility, road right of way projects, projects requiring DRO review, and agricultural parcels of 10 acres or greater shall apply to ERM for approval of said project on forms provided by ERM. Projects that are exempt from the DRO process must make application for approval to remove native vegetation to ERM within 30 days of |
| 1 | Construction of Utilities, Road Right-of-Way Projects, Projects Requiring DRO Review and Agriculture of 10 Acres in Size or Greater 1. Requirements and Process a. Projects involving the development of a commercial projects, government projects, schools, new construction of a utility, road right of way projects, projects requiring DRO review, and agricultural parcels of 10 acres or greater shall apply to ERM for approval of said project on forms provided by ERM. Projects that are exempt from the DRO process must make application for approval to remove native vegetation to ERM within 30 days of making application for an initial building permit for the project. [Ord. 2008-040] |
| 1 | Construction of Utilities, Road Right-of-Way Projects, Projects Requiring DRO Review and Agriculture of 10 Acres in Size or Greater 1. Requirements and Process a. Projects involving the development of a commercial projects, government projects, schools, new construction of a utility, road right of way projects, projects requiring DRO review, and agricultural parcels of 10 acres or greater shall apply to ERM for approval of said project on forms provided by ERM. Projects that are exempt from the DRO process must make application for approval to remove native vegetation to ERM within 30 days of making application for an initial building permit for the project. [Ord. 2008-040] ULDC, Art. 14.C.7.B.2, Approval of Development for Schools, New Construction of |
| 1 | Construction of Utilities, Road Right-of-Way Projects, Projects Requiring DRO Review and Agriculture of 10 Acres in Size or Greater 1. Requirements and Process a. Projects involving the development of a commercial projects, government projects, schools, new construction of a utility, road right of way projects, projects requiring DRO review, and agricultural parcels of 10 acres or greater shall apply to ERM for approval of said project on forms provided by ERM. Projects that are exempt from the DRO process must make application for approval to remove native vegetation to ERM within 30 days of making application for an initial building permit for the project. [Ord. 2008-040] ULDC, Art. 14.C.7.B.2, Approval of Development for Schools, New Construction of Utilities, Road Right-of-Way Projects, Projects Requiring DRO Review and Agriculture |
| 1 | Construction of Utilities, Road Right-of-Way Projects, Projects Requiring DRO Review and Agriculture of 10 Acres in Size or Greater 1. Requirements and Process a. Projects involving the development of a commercial projects, government projects, schools, new construction of a utility, road right of way projects, projects requiring DRO review, and agricultural parcels of 10 acres or greater shall apply to ERM for approval of said project on forms provided by ERM. Projects that are exempt from the DRO process must make application for approval to remove native vegetation to ERM within 30 days of making application for an initial building permit for the project. [Ord. 2008-040] ULDC, Art. 14.C.7.B.2, Approval of Development for Schools, New Construction of |
| 1 1 art 3. | Construction of Utilities, Road Right-of-Way Projects, Projects Requiring DRO Review and Agriculture of 10 Acres in Size or Greater 1. Requirements and Process 2. Projects involving the development of a commercial projects, government projects, schools, new construction of a utility, road right of way projects, projects requiring DRO review, and agricultural parcels of 10 acres or greater shall apply to ERM for approval of said project on forms provided by ERM. Projects that are exempt from the DRO process must make application for approval to remove native vegetation to ERM within 30 days of making application for an initial building permit for the project. [Ord. 2008-040] ULDC, Art. 14.C.7.B.2, Approval of Development for Schools, New Construction of Utilities, Road Right-of-Way Projects, Projects Requiring DRO Review and Agriculture of 10 Acres in Size or Greater (page 33 of 50), is hereby amended as follows: |
| art 3. | Construction of Utilities, Road Right-of-Way Projects, Projects Requiring DRO Review and Agriculture of 10 Acres in Size or Greater Requirements and Process a. Projects involving the development of a commercial projects, government projects, schools, new construction of a utility, road right of way projects, projects requiring DRO review, and agricultural parcels of 10 acres or greater shall apply to ERM for approval of said project on forms provided by ERM. Projects that are exempt from the DRO process must make application for approval to remove native vegetation to ERM within 30 days of making application for an initial building permit for the project. [Ord. 2008-040] ULDC, Art. 14.C.7.B.2, Approval of Development for Schools, New Construction of Utilities, Road Right-of-Way Projects, Projects Requiring DRO Review and Agriculture of 10 Acres in Size or Greater (page 33 of 50), is hereby amended as follows: for amendment: [ERM] Amend (2.e and 3.d) to replace Technical Compliance as a deadline for |
| art 3. | Construction of Utilities, Road Right-of-Way Projects, Projects Requiring DRO Review and Agriculture of 10 Acres in Size or Greater 1. Requirements and Process 2. Projects involving the development of a commercial projects, government projects, schools, new construction of a utility, road right of way projects, projects requiring DRO review, and agricultural parcels of 10 acres or greater shall apply to ERM for approval of said project on forms provided by ERM. Projects that are exempt from the DRO process must make application for approval to remove native vegetation to ERM within 30 days of making application for an initial building permit for the project. [Ord. 2008-040] 1 ULDC, Art. 14.C.7.B.2, Approval of Development for Schools, New Construction of Utilities, Road Right-of-Way Projects, Projects Requiring DRO Review and Agriculture of 10 Acres in Size or Greater (page 33 of 50), is hereby amended as follows: for amendment: [ERM] Amend (2.e and 3.d) to replace Technical Compliance as a deadline for a compliance with a deadline of prior to first Certificate of occupancy for single unit projects; add |
| art 3. eason itigation itigation | Construction of Utilities, Road Right-of-Way Projects, Projects Requiring DRO Review and Agriculture of 10 Acres in Size or Greater 1. Requirements and Process 2. Projects involving the development of a commercial projects, government projects, schools, new construction of a utility, road right of way projects, projects requiring DRO review, and agricultural parcels of 10 acres or greater shall apply to ERM for approval of said project on forms provided by ERM. Projects that are exempt from the DRO process must make application for approval to remove native vegetation to ERM within 30 days of making application for an initial building permit for the project. [Ord. 2008-040] 1. ULDC, Art. 14.C.7.B.2, Approval of Development for Schools, New Construction of Utilities, Road Right-of-Way Projects, Projects Requiring DRO Review and Agriculture of 10 Acres in Size or Greater (page 33 of 50), is hereby amended as follows: 1. for amendment: [ERM] Amend (2.e and 3.d) to replace Technical Compliance as a deadline for a compliance with a deadline of prior to first Certificate of occupancy for single unit projects; add a equivalents that could allow for planting of vegetation other than trees; add language to clarify |
| eason itigation itigation ihen 75 | Construction of Utilities, Road Right-of-Way Projects, Projects Requiring DRO Review and Agriculture of 10 Acres in Size or Greater 1. Requirements and Process 2. Projects involving the development of a commercial projects, government projects, schools, new construction of a utility, road right of way projects, projects requiring DRO review, and agricultural parcels of 10 acres or greater shall apply to ERM for approval of said project on forms provided by ERM. Projects that are exempt from the DRO process must make application for approval to remove native vegetation to ERM within 30 days of making application for an initial building permit for the project. [Ord. 2008-040] 1. ULDC, Art. 14.C.7.B.2, Approval of Development for Schools, New Construction of Utilities, Road Right-of-Way Projects, Projects Requiring DRO Review and Agriculture of 10 Acres in Size or Greater (page 33 of 50), is hereby amended as follows: 1. for amendment: [ERM] Amend (2.e and 3.d) to replace Technical Compliance as a deadline for a compliance with a deadline of prior to first Certificate of occupancy for single unit projects; add a equivalents that could allow for planting of vegetation other than trees; add language to clarify project completion shall be designated as a deadline for mitigation compliance; add language |
| Part 3. Reason ittigation ittigation when 75 nat spec | Construction of Utilities, Road Right-of-Way Projects, Projects Requiring DRO Review and Agriculture of 10 Acres in Size or Greater 1. Requirements and Process a. Projects involving the development of a commercial projects, government projects, schools, new construction of a utility, road right of way projects, projects requiring DRO review, and agricultural parcels of 10 acres or greater shall apply to ERM for approval of said project on forms provided by ERM. Projects that are exempt from the DRO process must make application for approval to remove native vegetation to ERM within 30 days of making application for an initial building permit for the project. [Ord. 2008-040] ULDC, Art. 14.C.7.B.2, Approval of Development for Schools, New Construction of Utilities, Road Right-of-Way Projects, Projects Requiring DRO Review and Agriculture of 10 Acres in Size or Greater (page 33 of 50), is hereby amended as follows: for amendment: [ERM] Amend (2.e and 3.d) to replace Technical Compliance as a deadline for a compliance with a deadline of prior to first Certificate of occupancy for single unit projects; add a equivalents that could allow for planting of vegetation other than trees; add language to clarify project completion shall be designated as a deadline for mitigation compliance; add language of the project completion shall be designated as a deadline for mitigation compliance; and amend |
| Part 3. Reason nitigation nitigation when 75 hat specents | Construction of Utilities, Road Right-of-Way Projects, Projects Requiring DRO Review and Agriculture of 10 Acres in Size or Greater 1. Requirements and Process 2. Projects involving the development of a commercial projects, government projects, schools, new construction of a utility, road right of way projects, projects requiring DRO review, and agricultural parcels of 10 acres or greater shall apply to ERM for approval of said project on forms provided by ERM. Projects that are exempt from the DRO process must make application for approval to remove native vegetation to ERM within 30 days of making application for an initial building permit for the project. [Ord. 2008-040] 1. ULDC, Art. 14.C.7.B.2, Approval of Development for Schools, New Construction of Utilities, Road Right-of-Way Projects, Projects Requiring DRO Review and Agriculture of 10 Acres in Size or Greater (page 33 of 50), is hereby amended as follows: 1. for amendment: [ERM] Amend (2.e and 3.d) to replace Technical Compliance as a deadline for no compliance with a deadline of prior to first Certificate of occupancy for single unit projects; add no equivalents that could allow for planting of vegetation other than trees; add language to clarify project completion shall be designated as a deadline for mitigation compliance; add language of the project completion shall be designated as a deadline for mitigation compliance; add language to clarify how native trees are to be replaced; add |
| Part 3. Reason initigation when 75 inat specification anguage | Construction of Utilities, Road Right-of-Way Projects, Projects Requiring DRO Review and Agriculture of 10 Acres in Size or Greater 1. Requirements and Process 2. Projects involving the development of a commercial projects, government projects, schools, new construction of a utility, road right of way projects, projects requiring DRO review, and agricultural parcels of 10 acres or greater shall apply to ERM for approval of said project on forms provided by ERM. Projects that are exempt from the DRO process must make application for approval to remove native vegetation to ERM within 30 days of making application for an initial building permit for the project. [Ord. 2008-040] 1. ULDC, Art. 14.C.7.B.2, Approval of Development for Schools, New Construction of Utilities, Road Right-of-Way Projects, Projects Requiring DRO Review and Agriculture of 10 Acres in Size or Greater (page 33 of 50), is hereby amended as follows: 1. for amendment: [ERM] Amend (2.e and 3.d) to replace Technical Compliance as a deadline for a compliance with a deadline of prior to first Certificate of occupancy for single unit projects; add a equivalents that could allow for planting of vegetation other than trees; add language to clarify project completion shall be designated as a deadline for mitigation compliance; add language |
| Part 3. Reason initigation when 75 nat specentary 5.a,d,e,f anguage lan sub | Construction of Utilities, Road Right-of-Way Projects, Projects Requiring DRO Review and Agriculture of 10 Acres in Size or Greater 1. Requirements and Process a. Projects involving the development of a commercial projects, government projects, schools, new construction of a utility, road right of way projects, projects requiring DRO review, and agricultural parcels of 10 acres or greater shall apply to ERM for approval of said project on forms provided by ERM. Projects that are exempt from the DRO process must make application for approval to remove native vegetation to ERM within 30 days of making application for an initial building permit for the project. [Ord. 2008-040] ULDC, Art. 14.C.7.B.2, Approval of Development for Schools, New Construction of Utilities, Road Right-of-Way Projects, Projects Requiring DRO Review and Agriculture of 10 Acres in Size or Greater (page 33 of 50), is hereby amended as follows: for amendment: [ERM] Amend (2.e and 3.d) to replace Technical Compliance as a deadline for n compliance with a deadline of prior to first Certificate of occupancy for single unit projects; add a equivalents that could allow for planting of vegetation other than trees; add language to clarify project completion shall be designated as a deadline for mitigation compliance; add language of the mitigation planting plan must be submitted and approved by ERM; and amend - Mitigation or Restoration) to add language to clarify how native trees are to be replaced; add that will allow for replacement of equivalent native vegetation; add a final mitigation planting |
| eason hitigation hen 75 hat spec 5.a,d,e,f inguage an sub | Agriculture of 10 Acres in Size or Greater Requirements and Process a. Projects involving the development of a commercial projects, government projects, schools, new construction of a utility, road right of way projects, projects requiring DRO review, and agricultural parcels of 10 acres or greater shall apply to ERM for approval of said project on forms provided by ERM. Projects that are exempt from the DRO process must make application for approval to remove native vegetation to ERM within 30 days of making application for an initial building permit for the project. [Ord. 2008-040] **Construction of Utilities, Road Right-of-Way Projects, Projects Requiring DRO Review and Agriculture of 10 Acres in Size or Greater (page 33 of 50), is hereby amended as follows: **For amendment:** [ERM] Amend (2.e and 3.d) to replace Technical Compliance as a deadline for a compliance with a deadline of prior to first Certificate of occupancy for single unit projects; add a requivalents that could allow for planting of vegetation other than trees; add language to clarify project completion shall be designated as a deadline for mitigation compliance; add language to Mitigation or Restoration) to add language to clarify how native trees are to be replaced; add that will allow for replacement of equivalent native vegetation; add a final mitigation planting mittal time frame; add a replacement requirement for mitigation plantings that do not survive; and |
| eason hitigation hitigation then 75 hat spec 5.a,d,e,f anguage lan subi | Construction of Utilities, Road Right-of-Way Projects, Projects Requiring DRO Review and Agriculture of 10 Acres in Size or Greater Requirements and Process a. Projects involving the development of a commercial projects, government projects, schools, new construction of a utility, road right of way projects, projects requiring DRO review, and agricultural parcels of 10 acres or greater shall apply to ERM for approval of said project on forms provided by ERM. Projects that are exempt from the DRO process must make application for approval to remove native vegetation to ERM within 30 days of making application for an initial building permit for the project. [Ord. 2008-040] **Construction of Utilities, Road Right-of-Way Projects, Projects Requiring DRO Review and Agriculture of 10 Acres in Size or Greater (page 33 of 50), is hereby amended as follows: **For amendment:** [ERM] Amend (2.e and 3.d) to replace Technical Compliance as a deadline for a compliance with a deadline of prior to first Certificate of occupancy for single unit projects; add an equivalents that could allow for planting of vegetation other than trees; add language to clarify project completion shall be designated as a deadline for mitigation compliance; add language of that will allow for replacement of equivalent native vegetation; add a final mitigation planting mittal time frame; add a replacement requirement for mitigation plantings that do not survive; and after of certification of planting completion to substitute for an ERM final inspection. |
| Part 3. Reason initigation when 75 hat specification begins and the specification begins are | Construction of Utilities, Road Right-of-Way Projects, Projects Requiring DRO Review and Agriculture of 10 Acres in Size or Greater Requirements and Process a. Projects involving the development of a commercial projects, government projects, schools, new construction of a utility, road right of way projects, projects requiring DRO review, and agricultural parcels of 10 acres or greater shall apply to ERM for approval of said project on forms provided by ERM. Projects that are exempt from the DRO process must make application for approval to remove native vegetation to ERM within 30 days of making application for an initial building permit for the project. [Ord. 2008-040] ULDC, Art. 14.C.7.B.2, Approval of Development for Schools, New Construction of Utilities, Road Right-of-Way Projects, Projects Requiring DRO Review and Agriculture of 10 Acres in Size or Greater (page 33 of 50), is hereby amended as follows: for amendment: [ERM] Amend (2.e and 3.d) to replace Technical Compliance as a deadline for a compliance with a deadline of prior to first Certificate of occupancy for single unit projects; add any of vegetation other than trees; add language to clarify the project completion shall be designated as a deadline for mitigation compliance; add language of the project completion planting plan must be submitted and approved by ERM; and amend - Mitigation or Restoration) to add language to clarify how native trees are to be replaced; add that will allow for replacement of equivalent native vegetation; add a final mitigation planting mittal time frame; add a replacement requirement for mitigation plantings that do not survive; and effect of certification of planting completion to substitute for an ERM final inspection. |

Application, Process, and General Standards

- B. Approval of Development for <u>Commercial Projects</u>, <u>Government Projects</u>, Schools, New Construction of Utilities, Road Right-of-Way Projects, Projects Requiring DRO Review and Agriculture of 10 Acres in Size or Greater
 2. Standards of Approval

Notes:

56 57

58 59

<u>Underlined language</u> indicates proposed new language. Language crossed out indicates language proposed to be deleted.

.... (ellipses) indicates language not amended which has been omitted to save space.

ARTICLE 14 – ENVIRONMENTAL STANDARDS SUMMARY OF AMENDMENTS

(Updated 07/31/09)

No approval shall be issued unless the application demonstrates that the project: [Ord. 2008-040]

. . . .

2

3 4

5

6

7

8

9

10

11

12 13

14 15

16 17

18

19 20

21 22

23 24

25

26 27

28 29

30

31 32 33

34

35 36

37

38

39

40 41

42

43 44

45 46

47

48

49

50 51

52

53

54 55

56

57

58

63

e. Incorporates into the design alternatives and modifications to avoid or minimize impacts to native vegetation. Existing native vegetation shall be incorporated into the site plan and protected during construction. Parcel improvement features shall be configured to minimize removal of existing native vegetation and maximize the use of areas dominated by prohibited and invasive non-native vegetation. Existing native vegetation that cannot be preserved in place shall be relocated to appropriate buffer and open space areas on the parcel. Relocatable native vegetation that cannot be incorporated into the parcel may be considered surplus. There is no requirement to provide vegetation for surplus. Nonrelocatable native vegetation that cannot be maintained on the parcel shall be mitigated for in accordance with Table 7.E.2.D-4, Tree Credit and Replacement or through planting equivalent native vegetation, accepted by ERM prior to the receipt of Technical Compliance the Certificate of Occupancy for single unit projects or 75% completion of construction of multi-unit projects, based on either total square footage or number of units to be constructed. A planting plan that clearly delineates proposed mitigation plantings from any required landscape plantings must be approved by ERM prior to the issuance of the first building permit for the project. [Ord. 2008-037] [Ord. 2008-040]

3. Establishing Native Upland Preserves

• • • •

d. All vegetation listed in Appendix 6, Prohibited Invasive Non-Native Vegetation, and Appendix 7, Invasive Non-Native Vegetation, shall be removed from the parcel and proper documentation submitted to ERM prior to issuance of Technical Compliance the Certificate of Occupancy for single unit projects or 75% completion of construction of multi-unit projects, based on either total square footage or number of buildings to be constructed, unless a phasing plan has been approved in writing by ERM. In addition to the removal requirement above, the vegetation identified in Appendix 9, Invasive Non-Native Vegetation within Preserves, shall be removed from the preserve area. The parcel owner shall thereafter maintain the parcel free of this vegetation. [Ord. 2008-040]

....

5. Mitigation or Restoration

a. When native trees are removed or damaged without a permit prior ERM approval or when trees that were to be preserved in place or relocated are damaged or destroyed during activities conducted with ERM approval, they shall be replaced at double the rate shown in the Table 7.D.2.D-4 Tree Credit and Replacement. For replacement vegetation which dies other than by damage or destruction, the replacement value shall be that in Table 7.D.2.D-4, Tree Credit and Replacement. Should replacement values not be found in the Table, the vegetation shall be replaced like size for like size. ERM may approve the planting of native vegetation equivalents other than the replacement values specified in Table 7.D.2.D-4, Tree Credit and Replacement. [Ord. 2008-040]

••••

- c. All vegetation planted to meet mitigation requirements shall be installed using best industry standards and provided with mulch, irrigation and required maintenance to insure survival in perpetuity.
- ed. All mitigation shall occur and proper documentation ,in the form of a final planting plan, shall be submitted to ERM prior to Technical Compliance the Certificate of Occupancy for single unit projects or 75% completion of construction of multi-unit projects, based on either total square footage or number of units to be constructed. [Ord. 2008-040]
- e. Any mitigation plantings found to have died within 360 days of plantings shall be replaced.
- f. A letter of certification of planting completion, that supports compliance with 14.7.B.c and 14.7.B.2.h, submitted to ERM by the registered Landscape Architect for the project prior to the issuance of the Certificate of Occupancy shall substitute for any required final inspection.
- <u>dg.</u> Any clearing activity after 1986 which cannot provide evidence of approval, will be required to restore <u>9nine</u> trees per 1500 square feet of cleared area. [Ord. 2008-040]

(This space intentionally left blank.)

Notes:

Underlined language indicates proposed new language.

Language crossed out indicates language proposed to be deleted.

.... (ellipses) indicates language not amended which has been omitted to save space.

ARTICLE 14 – ENVIRONMENTAL STANDARDS SUMMARY OF AMENDMENTS

(Updated 07/31/09)

Part 4. ULDC, Art. 14.C.8.M, Survey or Other Test Required (page 37 of 50), is hereby amended as follows:

Reason for amendment: [ERM] Amend to add language to allow an exemption from ERM approval for vehicles equipped with a boring apparatus to gain access to test sampling areas.

CHAPTER C VEGETATION PRESERVATION AND PROTECTION

8 Section 8 Exemptions

The following activities do not require an approval under this Chapter: [Ord. 2008-040]

M. Survey or Other Test Required

The necessary removal of vegetation by, or at the direction of, a State of Florida licensed professional surveyor and mapper, professional geologist, or professional engineer to conduct a survey or other required test, provided that no tree three inches or greater DBH is removed, the path cleared does not exceed five feet in width, and native vegetation is removed solely by hand. If necessary, soil sampling with a vehicle equipped with a boring apparatus may clear a path not to exceed the minimum width required to gain ingress and egress into the test sampling area.

Part 5. ULDC, Art. Art. 14.C.12.A.1, Violations [Related to alteration or removal of vegetation without approval] (page 38 of 50), is hereby amended as follows:

Reason for amendment: [ERM] Amend to identify the type of vegetation described by Section 12 as "native" in order to distinguish protected native vegetation from non-native vegetation that may be exempt from Article 14.C oversight.

CHAPTER C VEGETATION PRESERVATION AND PROTECTION

Section 12 Violations

A. Violations

A violation shall be:

 The alteration or removal of up to 1,500 square feet of <u>native</u> vegetation without an approval from ERM, unless expressly exempt under this Chapter. Alteration or removal of each additional 1,500 square feet of <u>native</u> vegetation or portion thereof in violation of this Chapter shall constitute a separate and additional violation. [Ord. 2008-040]

Part 6. ULDC, Art. 14.D.6.D, Removal of Prohibited Invasive Non-Native Vegetation, [Related to maintenance of prohibited vegetation on improved parcels] (page 41 of 50), is hereby amended as follows:

Reason for amendment: [ERM] Amend to delete an incorrect reference to Appendix 11.

Removal of Prohibited Invasive Non-Native Vegetation

CHAPTER D PROHIBITED INVASIVE NON-NATIVE VEGETATION REMOVAL ORDINANCE

Section 6

D. In accordance with Article 14.C.9, improved parcels located in unincorporated Palm Beach County, approved or constructed on or after April 28, 1986, shall be maintained free of prohibited vegetation listed in Appendix 6 & 11, Prohibited Invasive Non-Native Vegetation. The applicable year as described in Article 14.D.6.A and provided in Appendix 11, does not apply to these

parcels, instead parcel owners of these improved parcels shall immediately and perpetually maintain them free of all Prohibited Invasive Non-native Vegetation. [Ord. 2008-040]

(This space intentionally left blank.)

Notes:

Underlined language indicates proposed new language.

Language crossed out indicates language proposed to be deleted.

.... (ellipses) indicates language not amended which has been omitted to save space.

ARTICLE 14 - ENVIRONMENTAL STANDARDS SUMMARY OF AMENDMENTS

(Updated 07/31/09)

Notes:

Underlined language indicates proposed new language.

Language crossed out indicates language proposed to be deleted.

.... (ellipses) indicates language not amended which has been omitted to save space.

Relocated language is shown as *italicized* with reference in parenthesis.

Part 7. ULDC, Art. Art. 14.D.8.A.1, Enforcement [Related to failure of a parcel owner to remove prohibited Invasive Non-Native Vegetation] (page 41 of 50), is hereby amended as follows:

Reason for amendment: [ERM] Amend to correct the omission of Art. 14.D.6.A and correct a typing error, with the addition of the correct reference to Art. 14.D.6.D.

CHAPTER D PROHIBITED INVASIVE NON-NATIVE VEGETATION REMOVAL ORDINANCE

Section 8 **Enforcement**

- A. Violations of this Chapter shall be:
 - 1. Failure of a parcel owner to remove or eradicate Vegetation in accordance with Art. 14.D.6. Art. 14.D.6.A and D. Removal of Prohibited Invasive Non-Native Vegetation. [Ord. 2008-040]

U:\Zoning\CODERE\\2009\BCC Hearings\2009-01 Round\1 RPA 8-27\Exhibit H - Article 14 - Environmental Standards.docx



EXHIBIT I

ARTICLE 17 - DECISION MAKING BODIES SUMMARY OF AMENDMENTS

(Updated 07/08/09)

2 3 4

Part 1.

5

6 7 8

9

10

11

Section 1 **Powers and Duties**

12 13

14 15

16 17 18

19 20 21

26 27 28

29 30

35 36

37

38

39 40 41

42 43

49

50 51

48

52

53 54 55

60

Notes:

Underlined language indicates proposed new language.

Language crossed out indicates language proposed to be deleted.

numbered BCC districts.

.... (ellipses) indicates language not amended which has been omitted to save space.

Relocated language is shown as *italicized* with reference in parenthesis.

Reason for amendment: [Zoning] Amend to clarify the Powers and Duties of the BCC related to the

ULDC, Art. 17.A.1, Powers and Duties [Related to the BCC] (page 6 of 26), is hereby

following: amendments to the ULDC; approval of Lifestyle Commercial Centers (LCC); Unique Structures, pursuant to Architectural Guidelines; and approval of deviations from separation requirements for Homeless Resource Centers when located in PO zoned parcels.

CHAPTER A **BOARD OF COUNTY COMMISSIONERS**

amended as follows:

In addition to any authority granted to the Board of County Commissioners (BCC) by general or special

law, the BCC shall have the following powers and duties under the provisions of this Code: D. to initiate, hear, consider and approve, approve with conditions, or deny applications for

- nent permits requests to amend the text of this Code;
- M. to take such other action not delegated to the decision-making bodies set forth in this Article or other officials of PBC Departments, as the BCC may deem desirable and necessary to implement the provisions of the Plan and this Code; and
- O. to review, hear, consider, and approve, approve with conditions, or deny requests for deviations from: Article 4.B.1.A.70-1,a.1) Homeless Resource Center, Location and Separation Requirements, and Articles 5, 6, and 7 for development supporting government facilities within the PO Zoning District -: and [Ord. 2007-013]
- P. to hear, consider and approve, approve with conditions, or deny application for Unique

Part 2. ULDC, Art. 17.B.5.E, Annual Report (page 8 of 26), is hereby amended as follows:

Reason for amendment: [BCC] Amend to delete the requirement for the submittal of annual reports to the BCC from appointed boards. Staff followed up on the request by memo to the BCC dated 9/5/08 confirming their support to eliminate the requirement for certain annual reports.

CHAPTER B General Provisions

Section 5 **Rules of Procedure**

Annual Report

Each board shall submit an annual report to the BCC. The form, substance and submittal date for the Annual Report shall be established by County Administrator in a Policy and Procedure

ULDC, Art.17.C.1.C. & Art.17.C.1.E, Board Membership & Meetings [Related toLDRAB] Part 3. (page 9 of 26), is hereby amended as follows:

Reason for amendment: [Zoning] Amend to clarify the terms of office for LDRAB by eliminating the requirement for certain members to be appointed for two year terms instead of three, and by relocating language related to subcommittees.

CHAPTER C APPOINTED BODIES

Section 1 **Land Development Regulation Advisory Board**

a. Two Year Term

Even numbered organizations in Table 17.C.1.C-1, LDRAB Expertise, and even numbered in BCC districts and two at-large alternate members.

Three Year Term Odd numbered organizations in Table 17.C.1.C-1, LDRAB Expertise, and odd

Subcommittees

EXHIBIT I

ARTICLE 17 – DECISION MAKING BODIES SUMMARY OF AMENDMENTS

(Updated 07/08/09)

The LDRAB shall determine by majority vote to create subcommittees with the expertise necessary to make recommendations on specific Code amendments. Subcommittee appointments shall be made at a public meeting.

34. Terms of Office

Members of the LDRAB shall hold office until the first Tuesday after the first Monday in February of the year their term expires.

E. Meetings

2

4 5

6

7

8

9

10

11 12

13

14 15

16 17

18 19

20

212223

24

25

26

27

28

29 30

31

32

33 34

35

36

37

38

39

40

41 42

43

44

45

46

47

48

49

50

51

52

53

54 55

56 57

58

59

60

61 62

1. General

General meetings of the LDRAB shall be held as needed to dispense of matters properly before the LDRAB. Special meetings may be called by the Chair or in writing by a majority of the members of the LDRAB. Staff shall provide 24-hour written notice to each LDRAB member before a special meeting is convened.

c. Subcommittees

The LDRAB shall consider recommendations from the Zoning Director and determine by majority vote to create subcommittees with the expertise necessary to make recommendations on specific Code amendments. Subcommittee appointments shall be made at a regular LDRAB public meeting. [Relocated from C.1.C.3.c above]

Part 4. ULDC, Art. 17.C.10., Impact Fee Review Committee [Related to Annual Reports] (page 17 of 26), is hereby amended as follows:

Reason for amendment: [BCC / OFMB] Amend to retain the requirement for the Impact Fee Review Committee (IFRC) to submit annual reports to the BCC.

CHAPTER C APPOINTED BODIES

Section 10 Impact Fee Review Committee

F. Annual Report

The IFRC shall submit an annual report to the BCC. The form, substance and submittal date for the report shall be established by the County Administrator in a Policy and Procedure Memorandum.

Part 5. ULDC, Art. 17.C.13.B, Powers and Duties [Related to the Zoning Commission] (pages 19-20 of 26), is hereby amended as follows:

Reason for amendment: [Zoning] Amend to: eliminate redundant language; clarify powers and duties related to the rezoning process; require two of the nine Zoning Commission members to be architects registered in the State of Florida appointed by the American Institute of Architects; and to grant the ZC the authority to hear appeals related to green architecture.

CHAPTER C APPOINTED BODIES

Section 13 Zoning Commission

B. Powers and Duties

The ZC shall have the following powers and duties under the provisions of this Code:

- 1. to initiate, review, hear, consider, and make recommendations to the BCC to approve, approve with conditions, or deny applications to amend the text of this Code;
- 1.2. to initiate, review, hear, consider, and make recommendations to the BCC to approve, approve with conditions, or deny applications for development orders to amend the Official Zoning Map;
- 2.3. to review, hear, consider, and make recommendations to the BCC to approve, approve with conditions, or deny applications for development orders <u>pursuant to Art. 2.A.1.D.b, Zoning Commission for planned developments and traditional developments</u>;
- 3.4. to review, hear, consider, and approve, approve with conditions, or deny applications for development permits for Class B conditional uses and Type II variance applications. [Ord. 2006-036]
- 5. to review, hear, consider, and approve, approve with conditions, or deny applications for development permits for Class B conditional uses;
- 4.6. to make its special knowledge and expertise available upon request of the BCC to any official, department, board, commission or agency of PBC, the State of Florida or Federal government;

Notes:

<u>Underlined language</u> indicates proposed new language.

Language crossed out indicates language proposed to be deleted.

.... (ellipses) indicates language not amended which has been omitted to save space.

Relocated language is shown as *italicized* with reference in parenthesis.

BCC Zoning Hearing

EXHIBIT I

ARTICLE 17 – DECISION MAKING BODIES SUMMARY OF AMENDMENTS

(Updated 07/08/09)

| | 1 |
|------------|----------------------------|
| | |
| | 3 |
| | 4 |
| | 2 3 4 5 |
| | 6 |
| | 6 7 8 |
| | 8 |
| | 9 |
| 1 | 0 1 2 3 |
| 1 | 1 |
| 1 | 2 |
| 1 | 3 |
| 1 | 4 |
| 1 | 5 |
| 1 | 6 |
| 1 | 4 5 6 7 8 9 |
| 1 | 8 |
| 1 | 9 |
| 2 | 0 |
| 2 | ۱ ۲ |
| 2 | 2 |
| <u>く</u> っ | ა ⊿ |
| 2 | |
| 2 | 5 6 |
| 2 | 7 |
| 2 | ጸ |
| 2 | 01234567890123 |
| 3 | 0 |
| 3 | 1 |
| 3 | 2 |
| 3 | 3 |
| 3 | 4 |
| 3 | 5 |
| _ | 6 |
| | 7 |
| 3 | 8 |
| | 9 |
| 4 | 0 |

41

42

43

44

45

46

47 48 49

50

- 5.7. to make studies of the resources, possibilities and needs of PBC and to report its findings and recommendations, with reference thereto, from time to time, to the BCC;
- 6.8. to recommend to the BCC additional or amended rules of procedure not inconsistent with this Section to govern the ZC's proceedings; [Ord. 2006-036]
- <u>7.9.to hear appeals of interpretations or determinations of Art. 5, Supplementary Standards, and waive certain requirements made by the Zoning Director [Ord. 2006-036] to consider and render a final decision on appeals of denials of green architecture application.</u>

C. Commission Membership

1. BCC Appointed Members

The ZC shall be composed of nine seven members, to be appointed by the BCC. Each member of the BCC PBC Commissioner shall appoint one member to the ZC. The remaining two members shall be appointed by a majority vote of the BCC. The BCC shall also appoint two alternate members, a first alternate and a second alternate. The alternate members shall be appointed at large by a majority vote of the BCC. The alternate members shall vote only in the absence of regular members. The first alternate member shall have priority to vote in the absence of the first regular member's absence.

a. Qualifications

Although no specific experience requirements shall be necessary as a prerequisite to appointment, consideration shall be given to applicants who have experience or education in planning, law, architecture, natural resource management, real estate, and related fields.

- 1) eConsideration shall be given to applicants who have experience or education in planning, law, architecture, landscape architecture, interior design, land planning, natural resource management, real estate, and related fields.
- 2) The two members appointed by a majority vote of the BCC shall be architects registered in the State of Florida and shall be nominated by the PBC Chapter of the American Institute of Architects.

b. Terms of Office

- 4) Members of the ZC shall hold office until the first Tuesday after the first Monday in February of the year their term expires.
- 2) Whenever a vacancy occurs on the ZC, the full time member's position shall be served by an alternate member until a permanent member can be appointed by the BCC.

Part 6. ULDC, Art. 17.C.14.B, Jurisdiction, Authority and Duties [Related to the Zoning Director] (page 25 of 26), is hereby amended as follows:

Reason for amendment: [Zoning] Amend to clarify that the Zoning Director has the authority to grant waivers from certain sections of the ULDC.

CHAPTER C APPOINTED BODIES

Section 14 Zoning Director

B. Jurisdiction, Authority and Duties

In addition to the jurisdiction, authority and duties which may be conferred upon the Zoning Director by other provisions of PBC Code, the Zoning Director shall have the following jurisdictions, authority and duties under this Code:

11. to review and approve or deny requests for administrative waivers pursuant to the applicable section(s) of the ULDC.

Notes:

<u>Underlined language</u> indicates proposed new language.

Language crossed out indicates language proposed to be deleted.

.... (ellipses) indicates language not amended which has been omitted to save space.



ADULT ENTERTAINMENT SUMMARY OF AMENDMENTS

(Updated 06/30/09)

2 3

Part 1 ULDC, Art. 1.I.2.A.25, Adult Entertainment (page 27-29 of 109), is hereby amended as follows:

4 5

6

7

Reason for amendment: [County Attorney] Amend to 1) correct the reference to Adult Entertainment in the Supplementary Use Standards (scrivener's error) and 2) readopt all other provisions of Adult Entertainment to respond to updated Findings of Fact and two recent studies on the secondary effects of adult entertainment.

8 9

Back up material from the County Attorney's Office will be maintained at the Zoning Division and will also be made available at the BCC Hearing.

10 11

12

13

14

CHAPTER I Definitions & Acronyms

Section 2 **Definitions**

15 16 A. Terms defined herein or referenced in this Article shall have the following meanings:

17

18 19

20 21 22

23 24 25

37

43 44

64

- 25. Adult Entertainment Definitions for the purposes of Art. 4.B. 1.A.2.
 - Adult Arcade any place or establishment operated for commercial gain, which invites or permits the public to view adult material. For purposes of this Code, "adult arcade" is included within the definition of "adult theater."
 - Adult Bookstore/Adult Video Store An establishment which sells, offers for sale, or rents adult material for commercial gain and which meets either of the following two criteria: [Ord. 2005-051]
 - More than 30 percent of the gross public floor area is devoted to adult material; or [Ord. 2005-051]
 - More than 30 percent of the stock in trade consists of adult material. [Ord. 2005-051]
 - Adult Booth a small enclosed or partitioned area inside an adult entertainment establishment which is: (1) designed or used for the viewing of adult material by one or more persons and (2) is accessible to any person, regardless of whether a fee is charged for access. The term "adult booth" includes, but is not limited to, a "peep show" booth, or other booth used to view adult material. The term "adult booth" does not include a foyer through which any person can enter or exit the establishment, or a restroom.
 - Adult Dancing Establishment an establishment selling, serving or allowing consumption of alcoholic beverages, where employees display or expose specified anatomical areas to others regardless of whether the employees actually engage in dancing.
 - Adult Entertainment -
 - 1) Any adult arcade, adult theater, adult bookstore/adult video store, adult motel, or adult dancing establishment; or any establishment or business operated for commercial gain where any employee, operator or owner exposes his/her specified anatomical area for viewing by patrons, including but not limited to: massage establishments whether or not licensed pursuant to F.S. Chapter 480, tanning salon, modeling studio, or lingerie studio.
 - 2) Excluded from this definition are any educational institutions where the exposure of the specified anatomical area is associated with a curriculum or program.
 - An establishment that possesses an adult entertainment license is presumed to be an adult entertainment establishment.
 - Adult Entertainment Establishment any adult arcade, adult theater, adult bookstore/adult video store, adult motel, or adult dancing establishment; or any establishment or business operated for commercial gain where any employee, operator or owner exposes his/her specified anatomical area for viewing by patrons, including but not limited to: massage establishments whether or not licensed pursuant to F.S. §480, tanning salon, modeling studio, or lingerie studio.
 - Adult Material any one or more of the following, regardless of whether it is new or
 - 1) Books, magazines, periodicals or other printed matter; photographs, films, motion pictures, video cassettes, slides, or other visual representations; recordings, other audio matter; and novelties or devices; which have as their primary or dominant theme subject matter depicting, exhibiting, illustrating, describing or relating to specified sexual activities or specified anatomical areas; or;
 - Instruments, novelties, devices, or paraphernalia which are designed for use in connection with specified sexual activities.
 - Adult Motel a hotel, motel or similar commercial establishment which offers accommodations to the public for any form of consideration; provides patrons with closed-circuit television transmissions, films, motion pictures, video cassettes, slides, or other photographic reproductions which are characterized by the depiction or description

Notes:

Underlined language indicates proposed new language.

Language crossed out indicates language proposed to be deleted.

.... (ellipses) indicates language not amended which has been omitted to save space.

ADULT ENTERTAINMENT SUMMARY OF AMENDMENTS

(Updated 06/30/09)

of "specified sexual activities" or "specified anatomical areas;" and has a sign visible from the public streets which advertises the availability of this adult type of photographic reproductions.

- i. Adult Theater an establishment operated for commercial gain which consists of an enclosed building, or a portion or part thereof or an open-air area used for viewing of adult material. "Adult motels," "adult arcade," "adult booth" and "adult motion picture theater" are included within the definition of "adult theater". An establishment which has "adult booths" is considered to be an "adult theater".
- j. Commercial Gain operated for pecuniary gain, which shall be presumed for any establishment which has received a business tax receipt. For the purpose of this Code, commercial or pecuniary gain shall not depend on actual profit or loss. [Ord. 2007-013]
- k. **Educational Institution -** premises or site within a municipality or within the unincorporated area of PBC upon which there is a governmentally licensed child care facility for six or more children or elementary or secondary (K-12) school, attended in whole or in part by persons under 18 years of age.
- I. Employee Any person who works, performs, or exposes his/her specified anatomical areas in an establishment, irrespective of whether said person is paid a salary or wages by the owner or manager of the business, establishment, or premises. "Employee" shall include any person who pays any form of consideration to an owner or manager of an establishment, for the privilege to work performing or exposing his/her specified anatomical areas within the establishment.
- m. **Person -** includes an individual(s), firm(s), association(s), joint ventures(s), partnership(s), estate(s), trust(s), business trust(s), syndicate(s), fiduciary(ies), corporation(s), and all other or any other similar entity.
- n. **Religious Activities -** any daily, weekly, or periodic activity associated with or that occurs at a religious institution.
- o. **Religious Institution -** a premises or site which is used primarily or exclusively for religious worship and related religious ecclesiastical or denominational organization or established place of worship, retreat, site, camp or similar facilities owned or operated by a bona fide religious group for religious activities shall be considered a religious institution.
- p. **Residential Zoning District -** Includes the following zoning districts which have not been designated in the comprehensive plan as commercial or industrial:
 - 1) RE-Residential Estate.
 - 2) RT-Residential Transitional.
 - 3) RT-Residential Transitional.
 - 4) RS-Single Family Residential.
 - 5) RM-Multiple-Family Residential (Medium Density).
 - 6) TND-Traditional Neighborhood Development.
 - 7) PUD-Planned Unit Development.
- q. Specified Anatomical Areas less than completely and opaquely covered:
 - 1) Human genitals and pubic region; or
 - 2) the opening between the human buttocks, i.e., the anal cleft;
 - 3) that portion of the human female breast encompassed within an area falling below the horizontal line one would have to draw to intersect a point immediately above the top of the areola (the colored ring around the nipple); this definition shall include the entire lower portion of the female breast, but shall not include any portion of the cleavage of the human female breast exhibited by a dress, blouse, shirt, leotard, bathing suit, or other wearing apparel, provided the areola is not so exposed; or
 - 4) human male genitals in a discernibly turgid state, even if completely and opaquely covered.
- r. Specified Sexual Activities -
 - 1) Human genitals in a state of sexual stimulations, arousal, or tumescence;
 - acts of human anilingus, bestiality, buggery, cunnilingus, coprophagy, coprophilia, fellation, flagellation, masochism, masturbation, necrophilia, pederasty, pedophilia, sadism, sadomasochism, sexual intercourse, or sodomy;
 - 3) fondling or other erotic touching of human genitals, pubic region, buttock, anus, or female breast; or
 - excretory functions as part of or in connection with any of the activities set forth in subsections of Art. 4.B.1.A.2.b.17)-18), Specified Anatomical Areas and Specified Sexual Activities.

Notes:

2

3

4

5

6 7 8

9

10

11

12 13

14 15

16 17

18

19

20

21 22

23

24

25 26

27

28 29

30

31

32

33 34

35 36

37

38

39

40 41

42

43 44

45

46

47 48

49

50

51

52

53

54 55

56

57 58 59

60

61 62 63

Underlined language indicates proposed new language.

Language crossed out indicates language proposed to be deleted.

.... (ellipses) indicates language not amended which has been omitted to save space.

ADULT ENTERTAINMENT SUMMARY OF AMENDMENTS

(Updated 06/30/09)

Part 2. ULDC, Art. 3.B.2.B.2.a.3, Prohibited Uses (page 15 of 155), is hereby amended as follows:

3

5

8

9

10

11

12 13 **Reason for amendment:** [County Attorney] Amend to readopt all provisions of Adult Entertainment to respond to updated Findings of Fact.

6 CHAPTER B Overlays

7 Section 2 AZO, Airport Zoning Overlay

B. Applicability

2. Uses on Airport Properties

a. Use Regulations

3) Prohibited Uses

Prohibited uses include adult entertainment and billboards. [Ord. 2006-036]

•••

14 15 16

Part 3 ULDC, Art. 3.B.10.D.2, Prohibited Uses (page 27 of 155), is hereby amended as follows:

21

22

23

24 25

26

27

28

Reason for amendment: [County Attorney] Amend to readopt all provisions of Adult Entertainment to respond to updated Findings of Fact.

CHAPTER B Overlays

Section 10 PBIAO, Palm Beach International Airport Overlay

D. Uses

....

2. Prohibited Uses

Adult entertainment establishments, bulk storage of gas and oil, and outdoor retail sales (other than greenhouses, shadehouses or nurseries) shall be prohibited in the PBIAO district. **[Ord. 2004-051]**

29 30

31 32

Part 4. ULDC, Art. 3.B.15.A, Purpose and Intent (page 35 of 155), is hereby amended as follows:

33 34

Reason for amendment: [County Attorney] Amend to add a statement citing the Findings of Fact set forth in Art. 4.B.1.A.2 as support for the prohibition of adult entertainment uses within the Westgate Community Redevelopment Area Overlay and readopt all other adult entertainment provisions of the ULDC.

39 40

41

42

43 44

45 46

47

48

49

50

51

52 53

54

55

56

57 58

59

CHAPTER B Overlays

Section 15 WCRAO, Westgate Community Redevelopment Area Overlay

A. Purpose and Intent

The Westgate/Belvedere Homes Community Redevelopment Agency (WCRA) was created pursuant to F. S. §163 Part III, Community Redevelopment, to remove blighted conditions, enhance the PBC's tax base, improve living conditions, and preserve areas of low and moderate cost housing in the Westgate/Belvedere Homes area of unincorporated PBC.

The use of community redevelopment powers enables the BCC and the WCRA to make public improvements that encourage and enhance investment while providing neighborhood stability, prevent continuation of inefficient and incompatible land use patterns, and assist revitalization and rehabilitation of older commercial and residential areas in the Westgate/Belvedere Homes area. The WCRAO is established with the purpose and intent of encouraging development and redevelopment of the Westgate/Belvedere Homes area through regulatory incentives; arresting deterioration of property values; preserving and protecting existing, viable affordable housing; providing opportunity for the future development of affordable housing; implementing the 2004 Westgate/Belvedere Homes Community Redevelopment Plan (WCRA Plan); providing for mixed use development; and providing for increased residential densities and commercial intensities, without amendment to the Plan.

The WCRA Plan proposes to use smart growth and form based code principles that incorporates urban design and mixed use development to achieve infill, residential and commercial

Notes:

Underlined language indicates proposed new language.

Language crossed out indicates language proposed to be deleted.

.... (ellipses) indicates language not amended which has been omitted to save space.

redevelopment. Mixed use development is required to implement the goals of the WCRA Plan to

allow for a pedestrian friendly environment, the vertical integration of uses, and higher intensity

and density. The BCC finds that the secondary effects of adult entertainment establishments, as set out in the various studies, affidavits, and other materials cited in ULDC Article 4, Chapter B,

Section 1.A.2.f, "Findings of Fact", are incompatible with the stated purpose and intent of the WCRAO. Therefore, the BCC determines that adult entertainment establishments shall be prohibited within the WCRAO. [Ord. 2006-004]

Reason for amendment: [County Attorney] Amend to readopt all provisions of Adult Entertainment to respond to updated Findings of Fact.

Table 3.B.15.E - WCRAO Sub-area Use Regulations

| Table dibitoil Work to dab area doe regulations | | | | | | | | | | | | | | |
|---|-----------------------|---|---|---|---|---|---|---|--|--|--|--|--|--|
| Sub-areas | NR NRM NG NC UG UH UI | | | | | | | | | | | | | |
| Residential Uses | | | | | | | | | | | | | | |
| Commercial Uses | | | | | | | | | | | | | | |
| Adult entertainment 3 | Х | Х | Х | Х | Х | Х | Х | 2 | | | | | | |
| | | | | | | | | | | | | | | |

[Ord. 2006-004] [Ord. 2007-013]

Key

- Prohibited in Sub-area.
 - Subject to Use Regulations of zoning district. Permitted by Right **[Ord. 2007-013]**
- Ρ
 - Class A Conditional or Requested Use

Notes

3.

Adult entertainment shall also be prohibited as an accessory use to other principal uses within the sub-areas. [Ord. 2007-013]

16 18

17

19

20 21

22

ULDC, Table 4.A.3.A-1, (page 13 of 155), is hereby amended as follows: Part 6.

Reason for amendment: [County Attorney] Amend to readopt all provisions of Adult Entertainment to respond to updated Findings of Fact.

Table 4 A 3 A-1 - Use Matrix Continued

| | Table 4.A.S.A-1 - Ose Matrix Continued | | | | | | | | | | | | | | | | | | | | |
|---------------------|--|-------------------------|---|-------------|---|---|------|-------|-------|------------|---|---|---|---|---|---|------------------|---|---|---|--|
| | | Zoning District/Overlay | | | | | | | | | | | | | | | | | | | |
| | Agriculture/ Conservation | | | Residential | | | | | | Commercial | | | | | | | Industry/ Public | | | | |
| Use Type | Р | Α | Α | Α | R | R | R | R | R | С | С | С | С | С | С | I | I | Р | I | 0 | |
| | С | G | Р | R | U | Ε | Т | S | М | N | L | С | Н | G | R | L | G | 0 | Р | Т | |
| | | R | | S | S | | | | | | 0 | | 0 | | Ε | | | | F | E | |
| | | | | Α | Α | | | | | | | | | | | | | | | | |
| | | | | | | C | Comn | nerci | al Us | es | | | | | | | | | | | |
| Adult Entertainment | | | | | | | | | | | | | | S | | S | S | | | 2 | |
| | | | | | | | | | | | | | | | | | | | | | |

[Ord. 2005-002] [Ord. 2006-036] [Ord. 2007-001] [Ord. 2008-037]

Key:

- Permitted by right
- D Permitted subject to approval by the DRO
- S Permitted in the district only if approved by Special Permit
- Permitted in the district only if approved by the Zoning Commission (ZC)
- Permitted in the district only if approved by the Board of County Commissioners (BCC)

(This space intentionally left blank.)

23 24 25

26

Notes:

Underlined language indicates proposed new language.

Language crossed out indicates language proposed to be deleted.

.... (ellipses) indicates language not amended which has been omitted to save space.

ADULT ENTERTAINMENT SUMMARY OF AMENDMENTS

(Updated 06/30/09)

Part 7. ULDC, Art. 4.B.1.A.2, Adult Entertainment (page 20-25 of 155), is hereby amended as follows:

2 3 4

5

6

7

8

9

10 11

12 13

14

15

16

17

18

19 20

21

22

23 24 25

26 27

28

29 30

31

32

33 34

35

36 37

38 39

40

41

42

43 44

45

46

47 48

49

50

51

52 53

54

55

56

57 58

59

60

61

62

63 64

1

Reason for amendment: [County Attorney] Amend to 1) update the Findings of Fact set forth in Art. 4.B.1.A.2 to include two recent studies on the secondary effects of adult entertainment establishments in Palm Beach County; and 2) readopt all other provisions of Adult Entertainment.

CHAPTER B Supplementary Use Standards

Section 1 Uses

A. Definitions and Supplementary Standards for Specific Uses

2. Adult Entertainment

a. Establishment

Any adult arcade, adult theater, adult bookstore/adult video store, adult motel, or adult dancing establishment; or any establishment or business operated for commercial gain where any employee, operator or owner exposes his/her specified anatomical area for viewing by patrons, including but not limited to: massage establishments whether or not licensed pursuant to F.S. §480, tanning salon, modeling studio, or lingerie studio. **[Ord. 2004-051]**

b. Definitions, Adult Entertainment Establishment

The following definitions apply for the purposes of the Adult Entertainment Establishment provisions of this Code. [Ord. 2004-051]

1) Adult Arcade

Any place or establishment operated for commercial gain, which invites or permits the public to view adult material. For purposes of this Code, "adult arcade" is included within the definition of "adult theater." **[Ord. 2004-051]**

2) Adult Bookstore/Adult Video Store

An establishment which sells, offers for sale, or rents adult material for commercial gain and which meets either of the following two criteria:

- (a) More than 30 percent of the gross public floor area is devoted to adult material; or
- (b) More than 30 percent of the stock in trade consists of adult material. [Ord. 2004 051]

3) Adult Booth

A small enclosed or partitioned area inside an adult entertainment establishment which is: (1) designed or used for the viewing of adult material by one or more persons and (2) is accessible to any person, regardless of whether a fee is charged for access. The term "adult booth" includes, but is not limited to, a "peep show" booth, or other booth used to view adult material. The term "adult booth" does not include a foyer through which any person can enter or exit the establishment, or a restroom. [Ord. 2004-051]

4) Adult Dancing Establishment

An establishment selling, serving or allowing consumption of alcoholic beverages, where employees display or expose specified anatomical areas to others regardless of whether the employees actually engage in dancing. [Ord. 2004-051]

5) Adult Entertainment

- a) Any adult arcade, adult theater, adult bookstore/adult video store, adult motel, or adult dancing establishment; or any establishment or business operated for commercial gain where any employee, operator or owner exposes his/her specified anatomical area for viewing by patrons, including but not limited to: massage establishments whether or not licensed pursuant to F.S. Chapter 480, tanning salon, modeling studio, or lingerie studio. [Ord. 2004-051]
- b) Excluded from this definition are any educational institutions where the exposure of the specified anatomical area is associated with a curriculum or program. [Ord. 2004-051]
- c) An establishment that possesses an adult entertainment license is presumed to be an adult entertainment establishment. [Ord. 2004-051]

6) Adult Material

Any one or more of the following, regardless of whether it is new or used: **[Ord. 2004 – 051]**

a) Books, magazines, periodicals or other printed matter; photographs, films, motion pictures, video cassettes, slides, or other visual representations; recordings, other audio matter; and novelties or devices; which have as their primary or dominant theme subject matter depicting, exhibiting, illustrating, describing or relating to specified sexual activities or specified anatomical areas; [Ord. 2004 – 051] or;

Notes:

<u>Underlined language</u> indicates proposed new language.

Language crossed out indicates language proposed to be deleted.

.... (ellipses) indicates language not amended which has been omitted to save space.

ADULT ENTERTAINMENT SUMMARY OF AMENDMENTS

(Updated 06/30/09)

b) instruments, novelties, devices, or paraphernalia which are designed for use in connection with specified sexual activities. [Ord. 2004 – 051]

7) Adult Motel

2

3

4

5

6

7

8

9

10

11

12

13

14 15

16 17

18

19

20

21 22

23

24 25

26

27

28 29

30

31

32

33 34

35 36

37 38

39 40

41

42 43

44

45

46

47 48

49

50

51

52 53

54 55

56

57 58

59

60

61

62

63 64

65 66 A hotel, motel or similar commercial establishment which offers accommodations to the public for any form of consideration; provides patrons with closed-circuit television transmissions, films, motion pictures, video cassettes, slides, or other photographic reproductions which are characterized by the depiction or description of "specified sexual activities" or "specified anatomical areas;" and has a sign visible from the public streets which advertises the availability of this adult type of photographic reproductions. [Ord. 2004-051]

8) Adult Theater

An establishment operated for commercial gain which consists of an enclosed building, or a portion or part thereof or an open-air area used for viewing of adult material. "Adult motels," "adult arcade," "adult booth" and "adult motion picture theater" are included within the definition of "adult theater". An establishment which has "adult booths" is considered to be an "adult theater". [Ord. 2004-051]

9) Adult Video Store

See Adult Bookstore. [Ord. 2004-051]

10) Commercial Gain

Operated for pecuniary gain, which shall be presumed for any establishment which has received a business tax receipt. For the purpose of this Code, commercial or pecuniary gain shall not depend on actual profit or loss. [Ord. 2004-051] [Ord. 2007-0131]

11) Educational Institution

Premises or site within a municipality or within the unincorporated area of PBC upon which there is a governmentally licensed child care facility for six or more children or elementary or secondary (K-12) school, attended in whole or in part by persons under 18 years of age. [Ord. 2004-051]

12) Employee

Any person who works, performs, or exposes his/her specified anatomical areas in an establishment, irrespective of whether said person is paid a salary or wages by the owner or manager of the business, establishment, or premises. "Employee" shall include any person who pays any form of consideration to an owner or manager of an establishment, for the privilege to work performing or exposing his/her specified anatomical areas within the establishment. [Ord. 2004-051]

13) Person

Includes an individual(s), firm(s), association(s), joint ventures(s), partnership(s), estate(s), trust(s), business trust(s), syndicate(s), fiduciary(ies), corporation(s), and all other or any other similar entity. [Ord. 2004-051]

14) Religious Activities

Any daily, weekly, or periodic activity associated with or that occurs at a religious institution. [Ord. 2004-051]

15) Religious Institution

A premises or site which is used primarily or exclusively for religious worship and related religious ecclesiastical or denominational organization or established place of worship, retreat, site, camp or similar facilities owned or operated by a bona fide religious group for religious activities shall be considered a religious institution. **[Ord. 2004-051]**

16) Residential Zoning District

Includes the following zoning districts which have not been designated in the comprehensive plan as commercial or industrial: [Ord. 2004-051]

- a) AR-Agricultural Residential. [Ord. 2004-051]
- b) RE-Residential Estate. [Ord. 2004-051]
- c) RT-Residential Transitional. [Ord. 2004-051]
- d) RS-Single Family Residential. [Ord. 2004-051]
- e) RM-Multiple-Family Residential (Medium Density). [Ord. 2004-051]
- f) TND-Traditional Neighborhood Development. [Ord. 2004-051]
- g) PUD-Planned Unit Development. [Ord. 2004-051]

17) Specified Anatomical Areas

Less than completely and opaquely covered:

- a) Human genitals and pubic region; [Ord. 2004-051] or
- b) the opening between the human buttocks, i.e., the anal cleft; [Ord. 2004-051] or
- c) that portion of the human female breast encompassed within an area falling below the horizontal line one would have to draw to intersect a point immediately above the top of the areola (the colored ring around the nipple); this definition shall include the entire lower portion of the female breast, but shall not include any portion of the cleavage of the human female breast exhibited by a dress,

Notes:

Underlined language indicates proposed new language.

Language crossed out indicates language proposed to be deleted.

.... (ellipses) indicates language not amended which has been omitted to save space.

ADULT ENTERTAINMENT SUMMARY OF AMENDMENTS

(Updated 06/30/09)

blouse, shirt, leotard, bathing suit, or other wearing apparel, provided the areola is not so exposed; **[Ord. 2004-051]** or

 d) human male genitals in a discernibly turgid state, even if completely and opaquely covered. [Ord. 2004-051]

18) Specified Sexual Activities

- Human genitals in a state of sexual stimulations, arousal, or tumescence; [Ord. 2004-051]
- b) acts of human anilingus, bestiality, buggery, cunnilingus, coprophagy, coprophilia, fellation, flagellation, masochism, masturbation, necrophilia, pederasty, pedophilia, sadism, sadomasochism, sexual intercourse, or sodomy; [Ord. 2004-051] or
- c) fondling or other erotic touching of human genitals, pubic region, buttock, anus, or female breast; [Ord. 2004-051] or
- d) excretory functions as part of or in connection with any of the activities set forth in subsections of Art. 4.B.1.A.2.b.17)-18), Specified Anatomical Areas and Specified Sexual Activities. [Ord. 2004-051]

c. Exclusions

2

3

4

5

6

7

8

10

11 12

13

14

15

16 17

18

19 20

21 22

23 24

25 26

27

28 29

30

31

32 33

34

35 36

37

38

39 40

41

42 43

44

45

46

47

48 49

50

51

52

53

54 55

56

57 58

59

60

61 62

63 64

65 66

67

Excluded from this definition are any educational institutions where the exposure of the specified anatomical area is associated with a curriculum or program. [Ord. 2004-051]

d. License

An establishment that possesses an adult entertainment license is presumed to be an adult entertainment establishment. An adult entertainment use shall comply with the following supplementary use standards: A Special Permit for an adult entertainment establishment shall be issued or denied within 21 days of a determination of application sufficiency pursuant to the standards and procedures in Art. 2.D.2, Special Permit, and the requirements of the Code. The standards set forth in Art. 2.D.2.D.1 and 2.D.2.D.4 shall not be applied to special permits for adult entertainment uses. An aggrieved party has the right to immediately appeal a denial of application sufficiency for a Special Permit, denial of a Special Permit, or revocation or suspension of a permit to the Circuit Court in the Fifteenth Judicial Circuit of the State of Florida in accordance with the procedure and within the time provided by the Florida Rules of Appellate Procedure. [Ord. 2004 – 051]

e. Purpose and Intent

This Section is intended to provide for the proper location of adult entertainment uses in order to protect the integrity of adjacent neighborhoods, educational uses, religious uses, parks, and other commercial uses. Proper separation of adult entertainment uses prevents the creation of "skid-row" areas in unincorporated PBC that results from the concentration of these uses and their patrons. It is the intent of this Section to limit the secondary effects of adult entertainment uses. The standards in this Section are intended to ensure that residential districts, religious uses, educational uses, parks and other commercial uses are located in areas free from the secondary effects of adult entertainment uses. The location of residential districts, religious uses, educational uses, parks and other commercial uses within viable, unlighted and desirable areas supports the preservation of property values and promotes the health, safety and welfare of the public. [Ord. 2004-051]

f. Findings of Fact

Based on the evidence and testimony presented at the October 5, 2004 preliminary reading and the October 19, 2004 and November 16, 2004 Public Hearings before the BCC, and the August 27, 2009 preliminary reading and the September 24, 2009 and October 22, 2009 Public Hearings before the BCC, and on the findings incorporated in: the "Final Report to the City of Garden Grove: The Relationship Between Crime and Adult Business Operations on Garden Grove Boulevard", October 1991; "Adult Entertainment Businesses in Indianapolis: An Analysis" conducted by the Department of Metropolitan Development, Division of Planning, February, 1984; the "Study of the Effects of Concentration of Adult Entertainment Establishments in the City of Los Angeles" conducted by the Los Angeles City Planning Department for the Los Angeles City Council, June 1977; the study conducted by the City of Austin Texas; the "Presentation to the Orange County Commission" by the Metropolitan Bureau of Investigation (MBI) for the Ninth Judicial Circuit (Orlando area); the expert affidavit prepared for Palm Beach County by Eric Damian Kelly, PhD., FAICP, dated September 24, 2004; letter from Dale N. Tarvis, M.D.; "Analysis of Availability of Sites for Adult Entertainment in Palm Beach County" prepared for Palm Beach County by Duncan Associates, November 2003; the "Crime-Related Secondary Effects of Sexually-Oriented Businesses - Report to the County Attorney, Palm Beach County, Florida" prepared by Valerie Jenness, Ph.D., Richard McCleary, Ph.D., James W. Meeker, JD, Ph.D, August 15, 2007; the "Survey of Florida Appraisers - Effects of Land Uses on Surrounding Property Values" prepared for Palm Beach County by Duncan Associates, December 2007 (Report 2008); and

Notes:

<u>Underlined language</u> indicates proposed new language.

Language crossed out indicates language proposed to be deleted.

.... (ellipses) indicates language not amended which has been omitted to save space.

ADULT ENTERTAINMENT SUMMARY OF AMENDMENTS

(Updated 06/30/09)

information from Tampa, Florida detailing the effects of adult entertainment establishments in the Tampa area; the BCC hereby finds the following: **[Ord. 2004 – 051]**

- Commercial uses exist or may exist within unincorporated PBC where books, magazines, motion pictures, prints, photographs, periodicals, records, novelties and/or other devices that depict, illustrate, describe or relate to specified sexual activities are possessed, displayed, exhibited, distributed and/or sold. [Ord. 2004-051]
- 2) Commercial uses exist or may exist within unincorporated PBC:
 - a) Where the superficial tissues of one person are manipulated, rubbed, stroked, kneaded, and/or tapped by a second person, accompanied by the display or exposure of specified anatomical areas; [Ord. 2004-041]
 - b) Where dancers, entertainers, performers, or other individuals, who, for any form of commercial gain, perform or are presented while displaying or exposing any specified anatomical area; [Ord. 2004-051] or
 - c) Where lap dancing occurs. [Ord. 2004-051]
- 3) This competitive commercial exploitation of such nudity and semi-nudity is adverse to the public's interest and the quality of life, tone of commerce, and the community environment in PBC. [Ord. 2004-051]
 - a) When the activities described in Art. 4.B.1.A.2.b.17)-18), Specified Anatomical Areas and Specified Sexual Activities, are presented in commercial uses, other activities that are illegal, immoral, or unhealthful tend to accompany them, concentrate around them, and be aggravated by them. Such other activities include, but are not limited to, prostitution, solicitation for prostitution, lewd and lascivious behavior, possession, distribution, and transportation of obscene materials, sale or possession of controlled substances, and violent crimes against persons and land. [Ord. 2004-051]
 - b) When the activities described in Art. 4.B.1.A.2.b.17)-18), Specified Anatomical Areas and Specified Sexual Activities, are present in commercial uses within PBC, they tend to blight neighborhoods, adversely affect neighboring businesses, lower property values, promote crime, and ultimately lead residents and businesses to move to other locations. [Ord. 2004-051]
 - c) There is a direct relationship between the display and depiction of specified anatomical areas as described in Art. 4.B.1.A.2.b.17)-18), Specified Anatomical Areas and Specified Sexual Activities, and an increase in criminal activities, moral degradation and disturbances of the peace and good order of the community, and the occurrence of these activities are hazardous to the health and safety of those persons in attendance and tend to depreciate the value of adjoining land and harm the economic welfare of the community as a whole. These secondary effects are adverse to the public's interest and quality of life, the tone of commerce and the community environment in PBC. [Ord. 2004-051]
- 4) Based upon these findings, the BCC finds that there are a sufficient number of available locations for new adult entertainment uses within unincorporated Palm Beach County. [Ord. 2004 051]
- 5) Based upon these findings, it is in the interest of the health, safety, morals, and general welfare of the citizens of PBC that adult entertainment uses are regulated pursuant to the following standards.

g. Location

1) General

An adult entertainment use shall be located in the following minimum distances from the following uses. There shall be no variance to the locational standards in this Section. [Ord. 2004-051]

- a) Other Adult Entertainment Use 2,000 feet. [Ord. 2004-051]
- b) A Church or Place of Worship 1,000 feet. [Ord. 2004-051]
- c) An Educational Institution 1,000 feet. [Ord. 2004-051]
- d) A Public Park

500 feet. [Ord. 2004-051]

e) A Residential Zoning District

(Which is Designated as Residential by any Local Comprehensive Plan) 500 feet. [Ord. 2004-051]

- f) A Cocktail Lounge 750 feet. [Ord. 2004-051]
- 2) Measurement of Distance

Notes:

2

4 5

6

7

8

9

10

11

12 13

14 15

16 17

18

19

20

21 22

23 24

25

26 27

28 29

30 31

32

33 34

35 36

37

38

39 40

41

42

43

44

45

46

47 48

49 50

51

52 53

54 55

56

57 58

59

60

61 62

63

64

65

66

Underlined language indicates proposed new language.

Language crossed out indicates language proposed to be deleted.

.... (ellipses) indicates language not amended which has been omitted to save space.

11 14

30

31

32

40

41

The distance set forth in this Section shall be measured by drawing a straight line between the nearest point on the perimeter of the exterior wall or bay housing the proposed adult entertainment use to the nearest point on the property line of the relevant church or place of worship, educational institution, public park, residential zoning district. For the purpose of measuring the distance, also see Article 1.C, RULES OF CONSTRUCTION AND MEASUREMENT, between adult entertainment uses, the distance shall be measured by drawing a straight line between the nearest point on the perimeter of the exterior wall or bay of the proposed or existing adult entertainment establishment and the nearest point on the exterior wall or bay of another adult entertainment establishment. Measurement shall be made in a straight line, without regard to intervening structures or objects. [Ord. 2004-051]

3) WCRA Overlay

Adult entertainment is prohibited within the boundaries of the WCRAO, as per Table 3.B.15.E-7, WCRAO Sub-area Use Regulations. [Ord. 2006-004]

Subsequent Development within Locational Standards

The subsequent approval of a development order for a church or place of worship, elementary or secondary school, public park or residential district within the distances outlined in this Section shall not change the status of the adult entertainment use to that of a nonconforming use. [Ord. 2004-051]

A Type 2 incompatibility buffer, pursuant to Article 7.F, PERIMETER BUFFER LANDSCAPE REQUIREMENTS with canopy trees spaced a minimum of 20 feet on center and a wall a minimum of six feet in height shall be installed along any property line that abuts a residential district. [Ord. 2004-051]

Outdoor low-intensity lighting shall be provided that illuminates the entire parking and vehicular use area. The lighting shall be installed on structures that do not exceed 16 feet in height from finished grade. [Ord. 2004-051]

Nonconformity

Establishment of Nonconformity

Any adult entertainment use shall be deemed a nonconforming use and the standards of this Section shall not apply if the adult entertainment use on November 28, 1988: [Ord. 2004-051]

a) Location

Was in operation as an adult entertainment use, generally known and held out in the neighborhood and community as an adult entertainment establishment, and was open to the public as an adult entertainment establishment use; [Ord. 2004-**051]** and

b) Business Tax Receipt

Possessed a valid and current business tax receipt authorizing the general type of use, which would correspond to the adult entertainment use being claimed as nonconforming on November 28, 1988; and [Ord. 2004-051] [Ord. 2007-013]

c) Adult Entertainment License

Applied for an adult entertainment use under the terms of this Code, shall submit an application for an adult entertainment license pursuant to the PBC Adult Entertainment Code, Chapter 17, Article V of the PBC Code, as may be amended, with appropriate filing fees by August 15, 1992. [Ord. 2004-051]

Standards for Nonconformance

A nonconforming adult entertainment use as determined in Article 4.B.1.A.2.k, Nonconformity, above shall be subject to the following supplementary standards, in addition to Article 1.F, NONCONFORMITIES Article 1.F, NONCONFORMITIES. [Ord. 2004-051]

Was in operation as an adult entertainment use, was generally known and held out in the neighborhood and community as an adult entertainment establishment, and was open to the public as an adult entertainment establishment use; [Ord. 2004-051] and

b) Landscape Buffer

The adult entertainment use shall construct and install a Type 2 incompatibility buffer, as defined in Article 7.F, PERIMETER BUFFER LANDSCAPE REQUIREMENTS, with canopy trees spaced a maximum of 20 feet on center along any property line that abuts a residential district, within 90 days of the date of issuance of the adult entertainment license by the occupational licensing department. [Ord. 2004-051]

Building Permit

If a building permit for exterior structural renovation or remodeling or a paving or parking permit is issued for the adult entertainment use, the requirements of

Notes:

Underlined language indicates proposed new language.

Language crossed out indicates language proposed to be deleted.

.... (ellipses) indicates language not amended which has been omitted to save space.

ADULT ENTERTAINMENT SUMMARY OF AMENDMENTS

(Updated 06/30/09)

Article 7, LANDSCAPING, shall apply to the entire site of the adult entertainment use. [Ord. 2004-051]

Part 8. ULDC Table 6.A.1.B – Minimum Off-Street Parking and Loading Requirements (page 5 of 37), is hereby amended as follows:

Reason for amendment: [County Attorney] The following provisions of ULDC Table 6.A.1.B – Minimum Off-Street Parking and Loading Requirements, are readopted as follows, all other portions of Table 6.A.1.B – Minimum Off-Street Parking and Loading Requirements shall remain as currently adopted.

Table 6.A.1.B - Minimum Off-Street Parking and Loading Requirements - Cont'd

| - | | |
|----------------------------------|--|-----------------------------|
| Use Type: Commercial | Parking ¹ | Loading ² |
| Adult entertainment | 1 space per 200 sq. ft. | N/A |
| | | |
| [Ord. 2005-002] | | |
| Loading Key: | | |
| Standard "A" - One space for the | ne first 5,000 square feet of GFA, plus one for each additional 30 | 0,000 square feet of GFA. |
| Standard "B" - One space for the | ne first 10,000 square feet of GFA, plus one for each additional | 15,000 square feet of GFA. |
| Standard "C" - One space for t | he first 10,000 square feet of GFA, plus one for each additional | 100,000 square feet of GFA. |

Standard "D" - One space for each 50 beds for all facilities containing 20 or more beds.

Standard "E" - One space for the first 10,000 square feet of GFA, plus one for each additional 20,000 square feet of GFA.

The space shall be a minimum of 12 feet in width and 18.5 feet in length for uses that require limited loading.

Notes:<u>Underlined language</u> indicates proposed new language.

Language crossed out indicates language proposed to be deleted.

.... (ellipses) indicates language not amended which has been omitted to save space.

U:\Zoning\CODEREV\2009\BCC Hearings\2009-01 Round\1 RPA 8-27\Exhibit J - Adult Entertainment.docx

ARCHITECTURAL GUIDELINES SUMMARY OF AMENDMENTS

(Updated 7/08/09)

2

4 5

6 7 8 9

10 11

16 17 18 19 20 21

22

23

24

25 26 27

28 29 30

31 32 33 34

40 41 42 43

45 46 47

48

44

49 50 51 52 53 54

56

58 59 60

55

64 65 66 67

ARCHITECTURAL GUIDELINES AMENDMENTS - WHITE PAPER

INTRODUCTION: To address recommendations from the Palm Beach County Chapter of American Institute of Architects (AIA PB) regarding amendments to the Article 5.C Architecture of the Unified Land Development Code (ULDC). The purpose of the architectural code amendments is to address issues put forth by the AIA PB regarding the architectural code requirements and the architectural review process.

BACKGROUND AND SUMMARY: In 2000, the Palm Beach County Zoning Division was directed by the Board of County Commissioners (BCC) to establish a Task Team made up of industry representatives and staff that would be responsible for establishing an architectural ordinance for the ULDC. The ordinance would entail (3) three main functions: Process, Application, and Design Standards. In August 2001, the BCC adopted the architectural ordinance, established by the Task Team, which became effective October 2nd 2001. Further regulations were added to the ULDC in 2006 that provided additional requirements for Big Box stores. The overall architectural guidelines provide a large degree of flexibility by allowing the applicant to submit architectural elevations through any of the following processes: BCC, Zoning Commission (ZC), Final Development Review Officer (DRO), or building permit submittal (Site Plan Approval). Overall, the flexibility in the process has been quite successful and beneficial for both the applicants and staff.

On September 18, 2008, the BCC received a letter from the Palm Beach County Chapter of the American Institute of Architects (AIA PB) proposing suggestions on possible amendments to the architectural section of the ULDC. These recommendations are aimed at facilitating and enhancing the current architectural regulations.

The issues put forth by the AIA PB:

- Current architectural regulations do not accomplish the original intent of the adopted guidelines to combat Big Box stores
- Lack of staff being Registered Architects
- Suggestion of allowing architecture to be reviewed by adjacent municipalities for approval

On November 3, 2008, Barbara Alterman, the Executive Director for Planning, Zoning, and Building responded to the AIA PB's letter concerning the current architectural regulations and offered staff's position regarding the issues put forth by AIA PB. Staff offered to meet with the AIA PB to discuss suggestions on amending the architectural code.

On December 4, 2008, staff was instructed by the BCC to establish a workshop with staff and AIA PB members as a measure to improve certain aspects of the architectural code.

On January 14, 2009, staff met with AIA PB representatives: Robert Currie, Richard J. Logan, and Mark Beatty to discuss recommendations and potential amendments to the architectural section of the ULDC.

PROPOSED ARCHITECTURAL CODE AMENDMENTS:

- Identify Architectural Styles list various architectural styles and certain common elements associated with those styles.
- Deviations to allow for deviations/variances for architecture. Deviations will permit more flexibility and will allow architects to engage in a higher level of creative design.
- Unique Structures Involve architects in establishing a new definition for "unique structure" and include standards that help classify a unique structure.
- Involvement of Local Architects in the Review Process a proposal to have local architects review certain types of projects. i.e. deviations, variances, unique structures.

Architectural amendments that will be processed in 2009 will address the four main elements listed above. The Land Development Review Committee will convene to discuss further amendments to the architectural guidelines of the ULDC.

RECOMMENDATIONS:

- Threshold review existing types of developments subject to Architectural Review, expand exemptions to include all residential (except WFH), industrial, and agricultural, not adjacent to residential or visible from a street.
- Expanded exemptions specify what non residential projects subject to BCC, DRO, and ZC are required to comply with architectural guidelines.

Notes:

Underlined language indicates proposed new language.

Language crossed out indicates language proposed to be deleted.

.... (ellipses) or [Renumber Accordingly] indicates unchanged code text/figures omitted to save space. Relocated language is shown as *italicized* with reference in parenthesis.

ARCHITECTURAL GUIDELINES SUMMARY OF AMENDMENTS

(Updated 7/08/09)

- Process defines deviation/variance and unique structure process.
- Standards refine existing standards to be more descriptive and allow a greater degree of flexibility.
- Relocation The relocating of non architecture provisions to other Articles of the ULDC i.e., mechanical equipment, pedestrian amenities, and walkways.
- Architectural Styles Define various architectural styles and list elements (i.e., roof, façade, etc) associated with each style.
- Peer Review Delete the Peer Review process and allow provisions for variances, deviations, and unique projects, which would essentially serve as a similar function to the Peer Review process. The Peer Review process has not been widely used throughout the architecture community.

The BCC provided instruction to establish an Architecture Advisory Board or add architects to the Zoning Commission to help review and make final determinations on unique structures and architectural variances.

LDRAB Subcommittee Meetings: An LDRAB Architectural Subcommittee was established to consider recommendations from industry and staff on amending certain provisions of the architecture code. The objectives of the Subcommittee were:

- 1) Define Architectural Compatibility
- 2) Clarify the Unique Structure process
- 3) Establish process for Variances
- 4) Establish Green Building provisions
- 5) Amend Zoning Commission membership to include 2 regular Registered Architects starting in February 2010
- 6) Reference 5 style sheets for typical Florida architectural styles

The Architecture Subcommittee meeting first convened on April 14, 2009 and continued to the final meeting which concluded on June 16, 2009. During these meetings, numerous recommendations were thoroughly discussed and evaluated as a measure to enhance the ULDC's architectural regulations and to allow a greater degree of flexibility with regards to the review process and architects overall level of creativity. There were lengthy discussions on defining architectural compatibility where input from staff and industry members helped create a more objective and thorough definition. The definition was expanded upon by adding additional elements to the definition to gauge the level of architectural compatibility in context with the surrounding area.

The Architectural Subcommittee meetings were effective in reaching consensus with industry recommendations on amending and enhancing certain aspects of the architecture code as well as incorporating environmental design concepts into ULDC. The new architectural amendments eliminated the threshold requirements of multi-family buildings with more than 16 units that were subject to architectural review and made only certain residential projects: Workforce Housing (WFH), Transfer of Development Rights (TDRs), and Congregate Living Facilities (CLFs) subject to the architectural guidelines. Certain language in Article 5.C which was not entirely architecture related was relocated to a more applicable section of the ULDC. The Peer Review Process was also eliminated due to the process not being widely used by applicants.

Another major topic of discussion was the necessity of creating a strong definition and standards for Unique Structures. The new definition of Unique Structure and the corresponding standards help differentiate whether a structure is unique or not. Previously any project deviating from the architecture code was considered a Unique Structure. The Subcommittee members worked to create a process that would allow deviations from architectural guidelines, but not fall under the classification of Unique Structure. A Type II variance would now allow certain deviations from architectural provisions.

Green Architecture was another new definition that was incorporated into the code. Under this definition Green Architecture would only apply to the exterior of the building in which the focus would mainly pertain to the façade, roofline, exterior treatment, and fenestration. A point system was established for Nonresidential Design Elements and Green Architecture. The point system is designed to encourage greater use of Green Architecture throughout Palm Beach County by giving applicants the ability to obtain points through methods and techniques of Green Architecture. If the applicant has obtained enough points, the Zoning Director can grant waivers from specific architectural requirements. The industry members of the Architectural Subcommittee provided great insight on utilizing various environmentally conscious design methods and sustainable strategies of architecture.

Notes:

Underlined language indicates proposed new language.

Language crossed out indicates language proposed to be deleted.

.... (ellipses) or **[Renumber Accordingly]** indicates unchanged code text/figures omitted to save space. Relocated language is shown as *italicized* with reference in parenthesis.

ARCHITECTURAL GUIDELINES SUMMARY OF AMENDMENTS

(Updated 7/08/09)

The Zoning Commission membership has been amended to now include two registered architects from the Institute of Architects (AIA). The two members will be able to provide expertise and guidance with architectural projects and assist in making final determinations. The two architects will be added to the Zoning Commission in February 2010.

8

9

1

2

3

The members also worked on adding additional design elements to the existing Architectural Style Sheets as well as identifying two new styles: Art Deco and Green Buildings that could be included in the architectural styles sheets. The Architectural Style Sheets are helpful for applicants in the review process by providing a verbal and visual illustration of a defined architectural style and the various elements associated with that particular style.

10 11 12

13

14

MOTION FROM SUBCOMMITTEE: A motion was made on the June 16th 2009 meeting to recommend the proposed amendments to LDRAB for review. Staff indicated they would continue to work on the Green Building point system with input from interested Subcommittee members prior to finishing the amendments.

15 16 17

18

19 20

SUBCOMMITTEE MEMBERS:

LDRAB - Jose Jaramillo, Ron Last

Industry - Robert Currie, Mark Beatty, Jess Sowards,

Staff - Jon MacGillis, Jan Wiegand, Timothy Sanford

21 22 23

ULDC, Art. 1.I.2, Definitions [Related to Architect] (page 34 of 109), is hereby amended Part 1. as follows:

24 25

> Reason for amendment: [Zoning and Industry] Amend to list all architectural definitions in one location and add new architectural definitions for Architectural Compatibility and Unique Structure.

26 27

28

29

CHAPTER I Definitions & Acronyms

Section 2 **Definitions**

34

35

36 37

38

39

40 41 42

43 44

45

46

47

48

49

50

51

52 53

54 55

56

57

58

59

60

61 62

63

A. Terms defined herein or referenced in this Article shall have the following meanings:

- 83. Architectural Terms for the purposes of Art. 5.C.
 - 83.a. Architect a person licensed to engage in the practice of architecture under F.S. Chapter 481, Part I, and includes the term "registered architect."
 - Architectural Compatibility similar architectural composition that is agreeable, consistent, complimentary, and provides a degree of architectural integration with the structures in the surrounding area. Particular attention should be given to proportion, unity, harmony, and context.
- 84c. Architectural Composition for the purposes of Art. 5, the scale, height, mass, proportion, color, form, style, detail, treatment, texture, construction material, and roof design of a project
 - Architectural Style Sheets examples of various architectural elements components that define a particular character, style, or classification of architecture.
 - Balance the pleasing or harmonious arrangement or proportion of parts or elements in a design or composition.
 - Green Architecture a building designed to limit its environmental impact through environmentally conscious methods of design and construction. The focus shall pertain to the exterior of the building i.e. façade, roofline, exterior treatment, fenestration.
 - Harmony the orderly or congruent arrangement of elements or parts of a whole.
 - Order the condition of logical, harmonious, or comprehensible arrangement in which each element of a group is properly disposed with reference to other elements and to its
 - Proportion the comparative, proper, or harmonious relation of one part to another or to the whole with respect to magnitude, quantity, or degree.
 - Ŀ Rhythm - movement characterized by a patterned repetition or alternative of formal elements or not if it is in the same or a modified form.
 - Scale certain proportion to size, extent, or degree usually judged in relation to some standard or point of reference.
 - Style key elements associated with the style of a building.
 - Unique Structure a structure that is unusual, unequal, rare, or has distinct characteristics in relation to the architectural compatibility of a defined area. Scale, proportion, unity, and harmony shall be considered for unique structure classification.
 - Unity the state or quality of being combined into one that promotes a singleness effect.

Notes:

Underlined language indicates proposed new language.

Language crossed out indicates language proposed to be deleted.

.... (ellipses) or [Renumber Accordingly] indicates unchanged code text/figures omitted to save space. Relocated language is shown as *italicized* with reference in parenthesis.

ARCHITECTURAL GUIDELINES SUMMARY OF AMENDMENTS

(Updated 7/08/09)

8584. Architectural Features - for the purposes of Art. 9, architectural features include the architectural style, scale, massing sitting, general design and general arrangement of the exterior of the building or structure, including the type, style and color of roofs, type and texture of building material, public access open courtyards, windows, doors, and appurtenances. These features will include interior spaces where the interior has been given historic designation under the procedures listed in Art. 9.B.3.A, Application for Historic Site or District Designation. [Renumber accordingly] D. Terms defined herein or referenced in this Article shall have the following meanings:

- - 35. Development Permit any amendment to the text of this code or Official Zoning Map (rezone), conditional use, special use, planned development, site plan/final subdivision plan, subdivision, building permit, variance, special exception, certificate of conformity, unique structure, or any other official action of PBC having the effect of permitting the development of land or the specific use of land.

2

3

4

5 6

7

8

9

10 11

12

13 14 15

16 17 18

19

20

21 22

23

24

25

26

27

28 29

30

31

32

33

34

35

36 37

38

39

40

41

42

43 44

45

46

47

48

49

50 51

52 53

54 55

61

ULDC, Art. 2.B.2, Conditional Uses and Development Order Amendments (page 16-17 Part 2. of 53), is hereby amended as follows:

Reason for amendment: [Zoning] Amend Public Hearing Procedures to add Unique Structure and relocate standards from review of Article 5.C.

PUBLIC HEARING PROCEDURES CHAPTER B

Section 2 Conditional Uses, Requested Uses, and Development Order Amendments, and **Unique Structures**

B. Standards for Conditional Uses, Requested Uses and Development Order Amendments

Standards for Unique Structure

In order to be considered a Unique Structure, the BCC and ZC shall consider and find that all five standards listed below have been satisfied by the applicant prior to making a motion or decision for approval of a Unique Structure. A request for a unique structure which fails to meet any of these standards shall be deemed adverse to the public interest and shall not be approved.

1a. Consistency with the Plan

The proposed architectural composition is consistent with the purposes, goals, objectives, and policies of the Plan, including standards for building and structural intensities and densities. [Relocated from Art. 5.C.1.E.2. Unique Structure]

2b. Complies with Other Standards of Code

The proposed architectural composition complies with all standards imposed on it by all other applicable provisions of this Code for use, layout, function, and general development characteristics. [Relocated from Art. 5.C.1.E.2. Unique Structure]

3e. Architectural Compatibility

The proposed architectural composition is compatible consistent with the Architectural Style, (see Technical Manual for examples) as defined in this Code and generally consistent with the: uses, scale, proportion, unity, harmony and context character of the land architecture in the surrounding and in the vicinity of the land proposed for development area. [Relocated from Art. 5.C.1.E.2, Unique Structure]

4d. Design Minimizes Environmental Impact

The proposed architectural composition minimizes environmental impacts, including but not limited to water, air, stormwater management, wildlife, vegetation, wetlands, and the natural functioning of the environment. [Relocated from Art. 5.C.1.E.2. Unique Structure]

5e. Circumstances

Whether and to what extent it can be demonstrated that there are any circumstances that warrant a deviation support the designation. [Relocated from Art. 5.C.1.E.2. Unique Structure]

[Renumber accordingly.]

(This space intentionally left blank.)

Notes:

Underlined language indicates proposed new language.

Language crossed out indicates language proposed to be deleted.

.... (ellipses) or [Renumber Accordingly] indicates unchanged code text/figures omitted to save space. Relocated language is shown as *italicized* with reference in parenthesis.

ARCHITECTURAL GUIDELINES SUMMARY OF AMENDMENTS

(Updated 7/08/09)

Part 3. ULDC, Art. 2.B.3.A, Type II Variance[Related to Type II Variance] (page 18 of 53), is hereby amended as follows:

2 3 4

5

8

9

10

11 12

13

14 15

16 17

18 19 20

1

Reason for amendment: [Zoning] 1) Provisions from paragraph below changed to a bullet style format; and 2) amend to allow a variance from Article 5.C, Design Standards.

6 CHAPTER B PUBLIC HEARING PROCEDURES

7 Section 3 Type II Variance

A. Purpose

To allow a deviation from certain standards of this Code when special circumstances or conditions peculiar to the property exist and the literal enforcement of this Code would result in undue and unnecessary hardship. A Type II variance is required when deviations are requested for:

- 1. any project that is subject to BCC or ZC approval;
- 2. any project requesting 5 five or more variances;
- 3. variances from 5.C. Architecture, with the exception of Design Elements Subject to ZC or BCC Approval, Rural Design Elements or Large Scale Commercial Development;
- 4. any variance request greater than 15 percent of a required standard; and
- 5. any airport zoning variance as described in Art. 2.B.3.D.2, Airport Variance. [Ord. 2006-036]

Part 4. ULDC, Art. 3.E.1.C.1, Design Objectives (page 80 of 155), is hereby amended as follows:

22 23 24

25

26

27

28

29 30

31 32

33

34

35

36 37

38

39

40

41

42

21

Reason for amendment: [Zoning] Amend to relocate requirement for pedestrian amenities found in Art. 5.C.1.H.1.g. Pedestrian Amenities to Art. 3.E.1.C.1, Design Objectives to PDDs where more appropriate for applicability.

CHAPTER E PLANNED DEVELOPMENT DISTRICTS (PDDs)

Section 1 General

C. Objectives and Standards

1. Design Objectives

<u>h.</u> For PDD only, a minimum of one pedestrian amenity for each 100,000 square feet of GFA or fraction thereof shall be incorporated into the overall development to create a pedestrian friendly atmosphere. Suggested amenities include, but are not limited to: [Relocated from Art. 5.C.1.H.1.g, Pedestrian Amenities]

- 1) public art; [Relocated from Art. 5.C.1.H.1.g, Pedestrian Amenities]
- 2) clock tower; [Relocated from Art. 5.C.1.H.1.g, Pedestrian Amenities]
- 3) water feature/fountain; [Relocated from Art. 5.C.1.H.1.g, Pedestrian Amenities]
- 4) outdoor patio, courtyard or plaza; and [Relocated from Art. 5.C.1.H.1.g, Pedestrian Amenities]
- 5) tables with umbrellas for open air eating in common areas and not associated with tenant use (i.e. restaurant) or outdoor furniture. [Relocated from Art. 5.C.1.H.1.g, Pedestrian Amenities]

47

48

Part 5. ULDC, Art.5.C.1, Architectural Guidelines [Related to Threshold and Exemptions] (page 28 of 75), is hereby amended as follows:

53

54

58 59 **Reason for amendment:** [Zoning and Industry] 1) Amend multi-family threshold requirement to delete 16 units and to have regulations apply for the following residential Workforce Housing, Transfer Development Rights and Congregate Living Facilities; 2) expand exemption to include recreation buildings for standard zoned subdivisions; 3) clarify review process; and 4) add new standards and review process for Green Architecture.

CHAPTER C DESIGN STANDARDS

55 Section 1 Architectural Guidelines

56 .. 57

B. Threshold

This Chapter shall apply to the following projects, buildings and related signs:

1. General

Notes:

<u>Underlined language</u> indicates proposed new language.

Language crossed out indicates language proposed to be deleted.

.... (ellipses) or **[Renumber Accordingly]** indicates unchanged code text/figures omitted to save space. Relocated language is shown as *italicized* with reference in parenthesis.

ARCHITECTURAL GUIDELINES SUMMARY OF AMENDMENTS

(Updated 7/08/09)

7

12

13

14

20

21

32

38

39

65

66

67

c. Multi-family buildings with more than 16 units for Workforce Housing (WFH); Transfer Development Rights (TDR'S); and, Congregate Living Facilities (CLF's); [Ord. 2006-036]

C. Exemptions

Recreational buildings and accessory structures within a PUD or a standard zoning district.

Reason for amendment: [Zoning] Amend to add reference to Unique Structure and Type II Variance process and change Methods of Architecture Review to Types to be consistent with Rules of Construction of the ULDC.

E. Review Process

PZB shall review all applicable buildings for compliance with this Chapter during the building permit or zoning review process, and provide a written determination of compliance with the requirements of this Chapter. An application submitted for any type of review process listed below may apply for Unique Structure designation or Type II Variance, pursuant to Art. 2.B.2, Conditional Uses, Requested Uses, Development Order Amendments and Unique Structures:

Methods Types of Review

An applicant or PBC may request review for compliance with this Chapter in accordance with any one of the following methods: [Ord. 2005 - 002]

a. Method Type I - Projects Requiring BCC Approval

Method Type II - Projects Requiring ZC Approval

Method Type III - Projects Requiring DRO or Site Plan Approval

d. Method Type IV - Projects Requiring Building Permit Approval

2. Unique Structure

Deviation from any requirement in this Chapter may be approved by the ZC or BCC. Deviations for projects or buildings only requiring DRO approval or a building permit may be granted by the ZC. The ZC and BCC shall consider the following standards when considering the architectural composition of a unique project or building. Failure to comply with any of the following standards shall be deemed adverse to the public interest:

Reason for amendment: [Zoning] Amend to establish Unique Structure and Green Architecture process.

Purpose and Intent

To recognize structures that comply with the definition in Art. 1, Unique Structure, that by the nature of their: scale, massing, proportion, rhythm, style, harmony, order, balance, etc, warrant a special designation. PBC has diverse architectural styles in the various Tiers that are reflective of the historical evolution of the community. The architecture guidelines were established to preserve and enhance those communities through common building design elements. The allowance for unique structures will continue to foster preservation of key design elements while recognizing new and creative design and materials. An applicant may apply for Unique Structure designation pursuant to Art. 2.B.2, for any of the types of review outlined in Art. 5.C.1.E. A Unique Structure designation will require the applicant to clearly demonstrate that by complying with the standard architectural guidelines in Section 5.C.1.H, Guidelines, the overall design would be compromised. A structure classified as unique does not have to apply for variances, but shall comply with the standards in Art. 2.B.2.C. The Unique Structure process should not be requested if the applicant can seek variances for minor code deviations as provided for in Art. 2.B.2.

b. Applicability

An applicant seeking a Unique Structure designation shall submit the request on forms specified by the PBC official responsible for reviewing the application, pursuant to Art. 5.C.1.F, Application Requirements.

Review Process

The Unique Structure shall be reviewed pursuant to Section 5.C.1.E, Review Process and Art. 2.B.2.C, Standards for Unique Structure. Staff shall review the request and prepare a Staff Report for approval, approval with conditions or denial to the Zoning Commission. The Zoning Commission will make a finding and recommendation to the BCC that the request is consistent with the required standards of Art. 2.B.2.C. The BCC shall make the final decision to approve, approve with conditions or deny the designation of Unique Structure.

Notes:

Underlined language indicates proposed new language.

Language crossed out indicates language proposed to be deleted.

.... (ellipses) or [Renumber Accordingly] indicates unchanged code text/figures omitted to save space. Relocated language is shown as *italicized* with reference in parenthesis.

The proposed architectural composition is consistent with the purposes, goals, objectives, and policies of the Plan, including standards for building and structural intensities and densities. [Relocated to Art. 2.B.2.C. Standards for Unique Structure]

b. Complies with Other Standards of Code

The proposed architectural composition complies with all standards imposed on it by all other applicable provisions of this Code for use, layout, function, and general development characteristics. [Relocated to Art. 2.B.2.C, Standards for Unique Structure]

c. Compatibility

 The proposed architectural composition is compatible as defined in this Code and generally consistent with the uses and character of the land surrounding and in the vicinity of the land proposed for development. [Relocated to Art. 2.B.2.C, Standards for Unique Structure]

d. Design Minimizes Environmental Impact

The proposed architectural composition minimizes environmental impacts, including but not limited to water, air, stormwater management, wildlife, vegetation, wetlands, and the natural functioning of the environment. [Relocated to Art. 2.B.2.C, Standards for Unique Structure]

e. Circumstances

Whether and to what extent it can be demonstrated that there are any circumstances that warrant a deviation. [Relocated to Art. 2.B.2.C.Standards for Unique Structure]

3. Peer Review Green Architecture

The applicant may select an architect licensed in the State of Florida to certify to PZB that the proposed project or building is in compliance with this Chapter. PZB shall provide a Peer Review Certification Form (PRCF) for this purpose. Certification shall substitute for a staff determination of consistency with this Chapter.

a. Purpose and Intent

To encourage and promote the design and construction of green architecture. This Section provides for waivers from the architecture design guidelines, provided the applicant can achieve the minimum points necessary to be classified as Green Architecture. In order to design sustainable architecture, certain allowances for waivers in Section 5.C.1.H, Guidelines, need to be recognized and allowed if minimum standards are met. The provisions in Table 5.C.1.E-1, Green Architecture Designation Rating Program, provide alternative design solutions to achieve green architecture while still complying with the general intent of the architecture guidelines.

b. Applicability

An applicant proposing to utilize the Green Building Architecture waiver provisions for the construction of new or structurally renovated buildings shall be required to comply with the following:

- 1) Submit an application as required in Section 5.C.1.F, Application Requirements
- Comply with the review process outlined below in Section 5.C.1.E.3.c,
- 3) Comply with the requirements outlined in Table 5.C.1.E-1, Green Architecture Designation Rating Program.

c. Review Process

The Green Architecture designation application shall be reviewed and approved, approved with conditions, or denied in conjunction with one of the review processes outlined in Art. 5.C.1.E, Review Process. If the application is denied the applicant can appeal the decision to the Zoning Commission with within 30 days of the decision date on a form prepared by the Zoning Director. The registered architect shall complete the required Zoning application, which will require compliance with the Green Architecture Designation Rating Program, Table 5.C.1.E.

1) Calculating Points

The registered architect shall be responsible for calculating the total points obtained for requirements listed in Table 5.C.1.E-1. Any requirement that does not have specific qualitative and or quantitative measurements the registered architect shall refer to the USGBC Green Building Council rating system to determine acceptable national measurements. In order for the Zoning Director to grant the Green Architecture designation, the applicant shall obtain a minimum of 30 out of a total of 50 points from Table 5.C.1.E-1. The applicant may choose one or any combination of these categories to achieve the minimum 30 point requirement. If a minimum of 30 points cannot be achieved, then the architecture shall comply with Art. 5.C.1.H. The registered architect of the building shall be required to monitor the building construction until final Certificate of Occupancy to ensure compliance with the Green Architecture approval.

Notes:

<u>Underlined language</u> indicates proposed new language.

Language crossed out indicates language proposed to be deleted.

.... (ellipses) or **[Renumber Accordingly]** indicates unchanged code text/figures omitted to save space. Relocated language is shown as *italicized* with reference in parenthesis.

ARCHITECTURAL GUIDELINES SUMMARY OF AMENDMENTS

(Updated 7/08/09)

Table 5.C.1.E-1 - Green Architecture Designation Rating Program

| I - | <u>Table 5.C.1.E-1 – Green Architecture Designation Rat</u> | | |
|----------------|---|---------------------------|---------------------|
| | <u>Requirements</u> | Allocated Points | <u>Total Points</u> |
| | Roof Configuration | | <u>12</u> |
| • | Flat planted green roof for cooling and storm water management on a | <u>2</u> | |
| • | minimum of 50% of the roof area 30% of the gross area of the roof surface is planted with vegetative plants | <u>2</u> | |
| • | Roof that incorporates clear story glazing, solar tubes and or light wells | <u>2</u> <u>1</u> 1 | |
| • | Roof that incorporates energy strategies (photovoltaic solar panels, solar thermal panels for hot water) and specific slopes related to the suns solar | <u> </u> | |
| | path thru the sky | | |
| • | Roof that incorporates thermal chimneys as passive cooling devices Roof that is designed to harvest rain water for non potable uses | 1 1 2 | |
| • | Roof materials that are highly reflective (light colored standing seam metal; | <u> 2</u> | |
| | white single membrane for flat roofs and green planted roofs) | <u>2</u> | |
| • | Roof materials that have a Solar Reflectance Index of 78 for low-sloped roof and 29 for steep-sloped roof for a minimum of 75% of the roof surface (refer | = | |
| | to the USGBC for roof type, slope and reflectance/emittance information) | | |
| | Façade, Exterior Treatment, Fenestration Details, Entries and Color | | 33 |
| | Facade | | <u></u> |
| • | The building exterior design treatments vary based on the orientation related | <u>5</u> | |
| | to the sun (south facade might have an expanse of glazing and shading devices and light shelves; east and west facade have a limited surface area | | |
| | with a small amount of glazing area; north facade opens to allow the cool | | |
| | north daylight to enter the facility) Building form takes on natural shapes that relate to the solar system | <u>5</u> | |
| | | | |
| • | Exterior Treatment The building shape, form and orientation take advantage of the suns path | <u>5</u> | |
| | across the sky (innovative building forms inspired by nature, building forms | <u> </u> | |
| | are shaped to harvest daylight, building forms are shaped to harvest solar energy from photovoltaic panels for the generation of electric and heat | | |
| | energy for solar water systems) | | |
| • | The following typical architectural features or details such as: windows, | <u>N/A</u> | |
| | awnings, covered arcades, sills, shutters, relief's trims, columns, pilasters, quoins, reveals, cornices, horizontal banding, arches, decorative vents, | | |
| | and/or accent tile, shall be integrated into the facade to avoid blank walls. | | |
| | Fenestration Details | | |
| • | Achieve a minimum glazing factor of 2% in a minimum of 75% of all regularly | <u>4</u> | |
| | occupied areas The building has an expanse of glazing and permanent shading devices and | <u>4</u> | |
| | light shelves to harvest daylight | <u> </u> | |
| • | The use of high performance glazing and/or automatic photocell-based | <u>4</u> | |
| | controls Entries | | |
| • | All public entries are easily identifiable and integrated into the building | <u>N/A</u> | |
| | architecture Each freestanding principal structure does have a minimum of one clearly | N/A | |
| • | defined primary public entrance feature and does incorporate a minimum of | 11// | |
| | one primary entry feature design element such as: canopies, porte-cochere, | | |
| | or porticos; wall recess or projection a minimum of 12 inches in depth; covered arcades, a minimum of eight feet clear in width; peaked roof forms; | | |
| | arches, columns or pilasters | N1//A | |
| • | A minimum of one secondary decorative treatment has been provided such as: overhangs, cornices, and eaves; decorative moldings or trims around | <u>N//A</u> | |
| | windows and doors; covered public outdoor patio or plaza incorporated with | | |
| | entry area which are not part of a tenant space; special pavers, bricks, decorative concrete, or other similar pavement treatment; architectural | | |
| | details, such as tile work or moldings. | | |
| | Color Cociety continue gual any radiation control and anti-correction point | 2 | |
| | Specialty coatings such as: radiation control and anti-corrosive paint The use of light colored reflective paint | <u>3</u> <u>3</u> | |
| | Recycled Materials | | <u>5</u> |
| • | Minimumum of 50% of non-hazardous building construction materials, components and demolition debris is reused, recycled or salvaged | <u>2.5</u> | |
| • | Minimum of 5% of the sum, based on cost of the total value of building | <u>2.5</u> | |
| | materials with recycled content are used and permanently installed. | | |
| | Mechanical, electrical and plumbing components and specialty items such as elevators and equipment shall not be included | | |
| Key: | | | |
| | No points are allocated for these requirements. If the registered archite | | strate these Code |
| | requirements, if applied would conflict with Green Architecture, waivers may be g | ranted. | |

Reason for amendment: [Zoning] Amend to allow DRO to review amendments to architectural elevations reviewed by ZC and BCC.

4. Administrative Changes Amendments by DRO

Notes:

<u>Underlined language</u> indicates proposed new language. Language crossed out indicates language proposed to be deleted.

.... (ellipses) or [Renumber Accordingly] indicates unchanged code text/figures omitted to save space. Relocated language is shown as *italicized* with reference in parenthesis.

ARCHITECTURAL GUIDELINES SUMMARY OF AMENDMENTS

| | (Opualed 1100/03) |
|--------------------------------|---|
| | Minor changes amendments to BCC or ZC approved architectural elevations pursuant to Review Types I and II may be approved by the Zoning Director provided the changes do not reduce compatibility with surrounding properties. Changes shall be limited to the following: |
| | |
| Part 6. | ULDC, Art.5.C.1.F, Application Contents [Related to Architectural Guidelines] (page 30 of 75), is hereby amended as follows: |
| Passan f | for amendment: [Zoning and Industry] Amend language to reference application fo |
| Architectu | re, Unique Structure and Green Architecture. Application contents will be located in the n, not the ULDC. |
| CHAPTER | R C DESIGN STANDARDS |
| Section 1 | Architectural Guidelines |
| F. Aı | oplication Contents Requirements |
| | ne application form and requirements for Architecture Review, including Unique Structure and |
| | reen Architecture shall be submitted on forms specified by the PBC official responsible fo |
| | viewing the application. All application documents shall be consistent with the Technica |
| | anual. Applicable PZB applications shall be supplemented with the following requirements: color elevations, including all architectural features and building height; |
| | screening for mechanical, air conditioning, electrical, and satellite dish equipment; |
| | architectural finishes (e.g. manufacturer or material specifications for roof, color chips or pair |
| 0. | samples, etc.); |
| 4. | types of building materials; |
| 5. | roof types, pitch, and material; |
| 6. | |
| 7. | screening of loading bays, garage doors, overhead doors, outdoor storage, dumpster |
| 0 | garbage disposal, and recycling areas; |
| o. 9. | detail and orientation of all facade-mounted and site lighting fixtures; structural/architectural focal point details (e.g. fountains, gazebos, porte-cochere, etc.); and |
| | details of all sign types, including color elevations, architectural finishes, building materia illumination tint, letter size, letter height, logos, amplification, address, and sign ar calculations |
| | |
| Part 7. | ULDC, Art. 5.C.1.H.1, Nonresidential Design Elements [Related to architectura composition and treatment] (page 33 of 75), is hereby amended as follows: |
| Reason fo | or amendment: [Zoning and Industry] Clarify application of Code requirements. |
| CHAPTER | R C DESIGN STANDARDS |
| Section 1 | Architectural Guidelines |
| H. G | uidelines |
| 1. | |
| | a. General |
| | Similar architectural composition and treatment shall be provided on all sides of each building contiguous to or visible from a public street or residential zoning district. |
| | dc. Facade |
| | [Renumber accordingly.] |
| | |
| Reason fo | or amendment: [Zoning] Clarify application of Code requirement applicable to color. |

54 55

56

57 58

59 60 61

fe. Color

Color shall be used considered to achieve architectural compatibility with architecture in the surrounding area and to complement the project structures within a development.

Reason for amendment: [Zoning] Relocate provisions to other appropriate Articles; Article 3, Overlays and Zoning Districts, PDD Section and Article 6, Parking.

Notes:

<u>Underlined language</u> indicates proposed new language. Language crossed out indicates language proposed to be deleted.

.... (ellipses) or [Renumber Accordingly] indicates unchanged code text/figures omitted to save space. Relocated language is shown as *italicized* with reference in parenthesis.

ARCHITECTURAL GUIDELINES SUMMARY OF AMENDMENTS

(Updated 7/08/09)

| 4 |
|---|
| 5 |
| 6 |
| 7 8 9 10 11 12 13 14 15 16 17 18 19 20 1 22 23 24 25 26 27 28 29 30 31 32 33 34 35 36 37 38 39 40 41 42 |
| 8 |
| 10 |
| 11 |
| 12 |
| 13 |
| 14 |
| 15 |
| 16 |
| 17 |
| 18 |
| 19 |
| 20 |
| 27 |
| 22 |
| 23 |
| 25 |
| 26 |
| 27 |
| 28 |
| 29 |
| 30 |
| 31 |
| 32 |
| 33 |
| 34 |
| 35 |
| 36 |
| 37 |
| 38 |
| 39 40 |
| 40 11 |
| 42 |
| 43 |
| 44 |
| 44 |
| 45 |
| |
| 46 |
| 47 |
| 4 <i>1</i> 48 |
| 49 |
| 50 |
| 51 |
| 52 |
| 53 |
| 54 |
| 55 |
| 56 |

2

g. Pedestrian Amenities

For PDD only, a minimum of one pedestrian amenity for each 100,000 square feet of GFA or fraction thereof shall be incorporated into the overall development to create a pedestrian friendly atmosphere. Suggested amenities include, but are not limited to:

- 1) public art;
- 2) clock tower:
- 3) water feature/fountain;
- 4) outdoor patio, courtyard or plaza; and
- tables with umbrellas for open air eating in common areas and not associated with tenant use (i.e. restaurant) or outdoor furniture. [Relocated to Art. 3.E.1.C.1.Design Objectives]

h. Walkways

A continuous internal pedestrian walkway shall be provided from each adjacent perimeter public sidewalk to all customer entrances. The design of the walkway shall include all of the following: [Relocated to Art. 6.A.1.D.14.b.2 Pedestrian Circulation]

- 1) one native canopy tree for each 25 linear feet with a maximum spacing of 50 feet between trees; [Relocated to Art. 6.A.1.D.14.b.2 Pedestrian Circulation]
- 2) one bench every 200 feet between the public sidewalk and building; and [Relocated to Art. 6.A.1.D.14.b.2 Pedestrian Circulation]
- 3) walkways traversing vehicular use areas shall be accented with special pavers, bricks, decorative concrete, stamped concrete, or similar decorative pavement treatment. [Relocated to Art. 6.A.1.D.14.b.2 Pedestrian Circulation]

[Renumber accordingly.]

Part 8. ULDC, Art. 5.C.1.H.2, Multi-Family Design Elements (page 36 of 75), is hereby amended as follows:

Reason for amendment: [Zoning] Revise exemptions for residential projects to comply with BCC Architecture Workshop directive given on March 30, 2009.

2. Multi-Family Design Elements

In addition to the guidelines for non-residential projects, multi-familyprojects <u>buildings for Workforce Housing (WFH); Transfer Development Rights (TDR's); and Congregate Living Facilities (CLF's)</u> shall adhere to the following guidelines:

Part 9. ULDC, Art. 6.A.1.D.14.b.2) Pedestrian Circulation [Related to design and construction standards for pedestrian circulation] (page 23 of 37), is hereby amended as follows:

Reason for amendment: [Zoning] Amend to relocate pedestrian walkway requirement found in Art. 5.C.1.H.1.h. Walkways to Art. 6.A.1.D.14.b.2) Pedestrian Circulation in parking Code.

CHAPTER A PARKING

Section 1 General

- D. Off-Street Parking
 - 14. Design and Construction Standards
 - b. Construction
 - 2) Pedestrian Circulation

....

- d) A continuous internal pedestrian walkway shall be provided from each adjacent perimeter public sidewalk to all customer entrances. The design of the walkway shall include all of the following: [Relocated from Art. 5.C.1.H.1.h, Walkways]
 - (1) one native canopy tree for each 25 linear feet with a maximum spacing of 50 feet between trees; [Relocated from Art. 5.C.1.H.1.h, Walkways]
 - (2) one bench every 200 feet between the public sidewalk and building; and [Relocated from Art. 5.C.1.H.1.h, Walkways]
 - (3) walkways traversing vehicular use areas shall be accented with special pavers, bricks, decorative concrete, stamped concrete, or similar decorative pavement treatment. [Relocated from Art. 5.C.1.H.1.h, Walkways]

Notes:

57

58

59 60

61

62 63 64

<u>Underlined language</u> indicates proposed new language.

Language crossed out indicates language proposed to be deleted.

.... (ellipses) or **[Renumber Accordingly]** indicates unchanged code text/figures omitted to save space. Relocated language is shown as *italicized* with reference in parenthesis.

EXHIBIT L

HOMELESS RESOURCE CENTERS SUMMARY OF AMENDMENTS

(Updated 07/08/09)

| 1 2 Part 1 3 4 | | DC, Art. 1.I.2.A.24, Homeless Resource Center (page 59 of 109), is hereby amended follows: |
|------------------------------------|--------------------|--|
| | on for am | endment: [Community Services] Amend to add a definition for Homeless Resource Centers. |
| 6 7 CHAF | PTER I | DEFINITIONS AND ACRONYMS |
| 8 Section | on 2 | Definitions |
| 9 H | l. Ter | ms defined herein or referenced Article shall have the following meanings: |
| 10 11 12 13 14 | <u>24.</u> | Homeless Resource Center - A facility that provides multiple services for the homeless population. Typical services include: counseling, kitchen and dining facilities, medical and dental outpatient facilities, temporary housing, intake, social services, employment services, and administrative offices. |
| 16 17 Part 2 18 19 | | DC, Table 2.A.1.D.1.a, Board of County Commissioners [Related to Processes, thority and Applicability] (page 76 of 155), is hereby amended as follows: |
| 20 Reas | | nendment: [Community Services] Amend to grant the BCC authority to approve deviations equirements for Homeless Resource Centers located in the PO Zoning District. |
| 25 D 26 27 | . Author 1. Pro | the purposes of this Article, the authority of the BCC, ZC, DRO and Zoning Director shall |
| 28 29 30 31 32 33 | | limited to the development order applications specified below. [Ord. 2006-036] Board of County Commissioners (BCC) The BCC, in accordance with the procedures, standards and limitations of this Article shall consider the following types of development order applications: |
| 34 35 36 37 | | 8) Waivers; and [Ord. 2008-003] 9) Unique Structures- ;and [Ord. 2008-003] 10) Deviations from separation requirements for Homeless Resource Centers in the PO Zoning District, pursuant to Art.4.B.1.A70-1. |
| 38 39 40 41 42 | | |
| 13 14 15 16 | | |
| 17 10 | | |

Notes:

49 50

<u>Underlined language</u> indicates proposed new language. Language crossed out indicates language proposed to be deleted.

.... (ellipses) indicates language not amended which has been omitted to save space. Relocated language is shown as *italicized* with reference in parenthesis.

(This space intentionally left blank.)

EXHIBIT L

HOMELESS RESOURCE CENTERS SUMMARY OF AMENDMENTS

(Updated 07/08/09)

Part 3. ULDC, Table 3.E.1.B - PDD Use Matrix (page 76 of 155), is hereby amended as follows:

1

Reason for amendment: [Community Services] Amend to address the needs of the homeless population and to allow for the siting of homeless resource centers in strategic locations throughout unincorporated Palm Beach County to provide emergency shelter and services for the homeless.

Table 3.E.1.B - PDD Use Matrix cont'd

| | PUD | | | | | MUPD | | | | | | | MXPD | | | PIPD | | | | | | |
|--------------------------|-----|------|---|---|---|-----------------------|----------|-------|----------|-----|----|----------|------|--------------------------|---|------|----------|----------|---|---|---|-------------|
| | | Pods | | | | Land Use Designations | | | | | | | | Land Use Designations | | | | Use Zone | | | | |
| | R | С | R | С | Α | С | С | С | С | С | ı | 1 | c | С | С | С | ı | С | 1 | М | R | N |
| Use Type | Е | 0 | E | ı | G | L | н | L | н | R | N | N | L | Н | L | н | N | 0 | N | н | v | 0 |
| | s | М | С | V | R | | | 0 | 0 | | D | s | | | 0 | 0 | D | М | D | Р | Р | Т |
| | | | | | 1 | | | | | | | Т | | | | | 1 | | 1 | D | D | E |
| | | | | | Р | | | | | | | | | | | | L | | G | | | |
| | | | | | | Pι | ıblic | and (| Civic | Use | es | | | | | | | | | | | |
| | | | | | | | | | | | | | | | | | | | | | | |
| Homeless Resource Center | | | | | | | <u>R</u> | | <u>R</u> | | | <u>R</u> | | | | | <u>R</u> | <u>R</u> | | | | <u>70-1</u> |
| | | | · | | | | · | | | | | | | | | | | | | | | |
| | | _ | | | | | _ | | | _ | _ | _ | | | | | | _ | | | | |

[Ord. 2005-002] [Ord. 2006-004] [Ord. 2006-013] [Ord. 2008-037]

Notes:

- P Permitted by right
- D Permitted subject to approval by the DRO
- S Permitted in the district only if approved by Special Permit
- R Permitted in the district only if approved by the Board of County Commissioners (BCC) as a requested use.

Part 4. ULDC, Table 3.F.1.F - TDD Use Matrix (page 118 of 155), is hereby amended as follows:

10 11 12

13

7 8 9

> Reason for amendment: [Community Services] Amend to include the new use to ensure consistency between all use matrices

Table 3.F.1.F - Traditional Development Permitted Use Schedule

| District | | | TND | | | | | N | | | |
|--------------------------|-----|-----------------------------|-----------------------|---------|--------|-----------------------|-----|-------|------|----------|-------------|
| Tier | U | rban/Suburban (| U/S) | Ex | urban/ | Rural | U/S | Ex/ | А | 0 | |
| Pods | Res | Neighborhood Center (NC) | Open Space/ Rec | Res | NC | Open Space/ Rec | | Rural | Dev. | Preserve | E S |
| | | P | ublic and | Civic L | Jses | | - | | | • | |
| | | | | | | | | | | | |
| Homeless Resource Center | | | | | | | | | | | <u>70-1</u> |
| | | | | | | | | | | | |

[Ord. 2005 – 002] [Ord. 2005-041] [Ord. 2006-004] [Ord. 2006-013] [Ord. 2008-037]

Notes:

- Permitted by right.
- D Permitted s
 S Permitted ii
 R Requested
 [Ord. 2005-002] Permitted subject to approval by the DRO.
- Permitted in the district only if approved by Special Permit.
 - Requested Use.

14

15 16 17

18 19 20

(This space intentionally left blank.)

21

Notes:

<u>Underlined language</u> indicates proposed new language.

Language crossed out indicates language proposed to be deleted.

.... (ellipses) indicates language not amended which has been omitted to save space.

3 4 5

6

Part 5. ULDC, Table 4.A.3.A-1 – Use Matrix (page 15 of 155), is hereby amended as follows:

Reason for amendment: [Community Services] Amend to address the needs of the homeless population and to allow for the siting of homeless resource centers in strategic locations throughout unincorporated Palm Beach County to provide emergency shelter and services for the homeless.

Table 4.A.3.A-1 - Use Matrix Continued

| | | Zoning District/Overlay | | | | | | | | | | | | | | | | | | |
|--|------------------------------|-------------------------|---|-------------|---|---|---|---|------------|---|---|----------|----------|------------------|---|----------|---|---|----------|-------------|
| | Agriculture/ Conservation | | | Residential | | | | | Commercial | | | | | Industry/ Public | | | | N | | |
| Use Type | Р | Α | Α | AR | | R | R | R | R | С | С | С | С | С | С | ı | ı | Р | ı | 0 |
| | С | G | Р | R | U | E | Т | s | М | N | L | С | н | G | R | L | G | 0 | Р | Т |
| | | R | | s | s | | | | | | 0 | | 0 | | Е | | | | F | Е |
| | | | | Α | Α | | | | | | | | | | | | | | | |
| Public and Civic Uses | | | | | | | | | | | | | | | | | | | | |
| | | | | | | | | | | | | | | | | | | | | |
| Homeless Resource Center | | | | | | | | | | | | <u>B</u> | <u>B</u> | <u>B</u> | | <u>D</u> | | | <u>B</u> | <u>70-1</u> |
| | | | | | | | | | | | | | | | | | | | | |
| [Ord. 2005 – 002] [Ord. 2006-013][Ord. 2008-037] | | | | | | | | | | | | | | | | | | | | |
| Key: | | | | | | | | | | | | | | | | | | | | |
| P Permitted by right | | | | | | | | | | | | | | | | | | | | |

- D Permitted subject to approval by the DRO
- Permitted in the district only if approved by Special Permit
- Permitted in the district only if approved by the Zoning Commission (ZC)
- Permitted in the district only if approved by the Board of County Commissioners (BCC)

7

8 9

Part 6. ULDC, Art.4.B.1.A.63, Government Services is hereby amended as follows:

10 11 12

Reason for amendment: [Community Services] Amend to address the needs of the homeless population and to allow for the siting of homeless resource centers in strategic locations throughout unincorporated Palm Beach County to provide emergency shelter and services for the homeless.

13 14 15

17

18 19

20 21

CHAPTER B SUPPLEMENTARY USE STANDARDS

16 Section 1 **Uses**

A. Definitions and Supplementary Standards for Specific Uses

63. Government Services

Buildings or facilities owned or operated by a government entity and providing services for the public, excluding utility and recreational services. Typical uses include administrative offices for government agencies, public libraries, police, and fire stations, and homeless resource centers.

22 23 24

25

26

Homeless Resource Centers

These facilities shall comply with the supplementary standards indicated in Note 70-1 of this Chapter, Homeless Resource Center.

27 28 29

30

Part 7. ULDC, Art.4.B.1.A, Supplementary Use Standards is hereby amended as follows:

31 32 33 Reason for amendment: [Community Services] Amend to address the needs of the homeless population and to allow for the siting of homeless resource centers in strategic locations throughout unincorporated Palm Beach County to provide emergency shelter and services for the homeless.

34 35

CHAPTER B SUPPLEMENTARY USE STANDARDS

36

Section 1 Uses

38 39 40

41

42 43

37

A. Definitions and Supplementary Standards for Specific Uses

Homeless Resource Center <u>70-1.</u>

A facility that provides multiple services for the homeless population. Typical services include: counseling, kitchen and dining facilities, medical and dental outpatient facilities, temporary housing, intake, social services, employment services, and administrative

Notes:

Underlined language indicates proposed new language.

Language crossed out indicates language proposed to be deleted.

.... (ellipses) indicates language not amended which has been omitted to save space.

EXHIBIT L

HOMELESS RESOURCE CENTERS SUMMARY OF AMENDMENTS

(Updated 07/08/09)

a. Location and Separation Requirements

For the purpose of required separations, measurements shall be made from facade to facade, except where the separation required is between a structure and a district boundary.

- 1) A minimum 250 foot separation shall be required from the property line of residentially zoned parcels. Type II variance relief may be requested if this standard cannot be met. Facilities located in the PO zoning district may request a deviation from this requirement pursuant to the standards in Article 5.A.3, Deviations for the PO Zoning District.
- 2) A Homeless Resource Center (HRC) shall not be located within a 1,200 foot radius of another HRC.
- 3) The applicant shall obtain certification from Palm Beach County Fire Rescue that a fire rescue facility is available to serve the proposed facility. Certification shall be provided prior to issuance of the development permit.

b. Facility Use

A minimum of 25% of the GFA shall be reserved for accessory service delivery other than temporary housing.

c. Subsequent Development with Locational Standards

The subsequent approval of a development order for a residential district shall not change the status of the HRC to a nonconforming use.

Part 8. ULDC, Table 6.A.1.B - Minimum Off-Street Parking and Loading Requirements (page 7 of 37), is hereby amended as follows:

Reason for amendment: [Community Services] Amend to add parking requirements for homeless resource centers.

Table 6.A.1.B - Minimum Off-Street Parking and Loading Requirements – Cont'd

| Use Type: Public/Civic | Parking ¹ | Loading ² | | | | | |
|---|---|----------------------|--|--|--|--|--|
| | | | | | | | |
| Homeless Resource Centers | 1 space per 200 sq. ft. of accessory service delivery areas | Ē | | | | | |
| | | | | | | | |
| [Ord. 2005-002] [Ord. 2006-004] [Ord. 2006-013] | | | | | | | |

[Ora. 2005-002] [Ora. 2006-004] [Ora. 2006-013]

Loading Key:

Standard "A" - One space for the first 5,000 square feet of GFA, plus one for each additional 30,000 square feet of GFA.

Standard "B" - One space for the first 10,000 square feet of GFA, plus one for each additional 15,000 square feet of GFA.

Standard "C" - One space for the first 10,000 square feet of GFA, plus one for each additional 100,000 square feet of GFA.

Standard "D" - One space for each 50 beds for all facilities containing 20 or more beds

Standard "E" - One space for the first 10,000 square feet of GFA, plus one for each additional 20,000 square feet of GFA.

The space shall be a minimum of 12 feet in width and 18.5 feet in length for uses that require limited loading.

U:\Zoning\CODERE\/\2009\BCC Hearings\2009-01 Round\1 RPA 8-27\Exhibit L - Homeless Resource Centers.docx

Notes:

<u>Underlined language</u> indicates proposed new language.

Language crossed out indicates language proposed to be deleted.

.... (ellipses) indicates language not amended which has been omitted to save space.

EXHIBIT M

MANATEE PROTECTION PLAN **SUMMARY OF AMENDMENTS**

(Updated 07/31/09)

1 2 3

Part 1.

Section 1

4 5

6

7

8 9

18 19 20

21 22 23

24

25

26 27

28 29 30

35 36 37

38

39 40 41

> 43 44

> > 45

42

46 47 48

49 50

57

U:\Zoning\CODEREV\2009\BCC Hearings\2009-01 Round\1 RPA 8-27\Exhibit M - Manatee Protection Plan.docx

Notes:

Underlined language indicates proposed new language.

Language crossed out indicates language proposed to be deleted.

.... (ellipses) indicates language not amended which has been omitted to save space.

Relocated language is shown as *italicized* with reference in parenthesis.

Reason for amendment: [ERM] Amend to incorporate the Manatee Protection Plan approved by the Board of County Commissioners (BCC) on August 21, 2007, in accordance with the Coastal Management Element (CME) Policy 1.1-m of the County Comprehensive Plan.

ULDC, Art. 4.B.1.A.82, Marine Facility (page 60 of 155), is hereby amended as follows:

SUPPLEMENTARY USE STANDARDS CHAPTER B

A. Definitions and Supplementary Standards for Specific Uses

82. Marine Facility

Uses

A commercial facility related to boating. Typical uses include boat docks, marinas, boatyards, yacht clubs, charter boat operations, and boatels. Any marine facility with five or more slips shall comply with the Boat Facility Siting Plan of the Palm Beach County Manatee Protection Plan.

Part 2 ULDC, Art. 5.B.1.A.5.a, Docks (page 12 of 75), is hereby amended as follows:

Reason for amendment: [ERM] Amend to incorporate the Manatee Protection Plan approved by the Board of County Commissioners (BCC) on August 21, 2007, in 2007 in accordance with the Coastal Management Element (CME) Policy 1.1-m of the County Comprehensive Plan.

CHAPTER B ACCESSORY AND TEMPORARY USES

Section 1 **Supplementary Regulations**

A. Accessory Uses and Structures

5. Docks

a. Accessory Docks

Applicants shall comply with the Boat Facility Siting Plan of the Palm Beach County Manatee Protection Plan. This requirement does not apply to single family docks and only applies to expansion of existing marine facilities or development of new marine facilities with five or more slips. Accessory docks located on the same lot as a residence shall meet a five foot setback from the side property lines. Accessory docks not located on the same lot as a residence shall comply with the following setbacks:

ULDC, Art.1.I.2.M.18, Marine Facility (page 68 of 109), is hereby amended as follows: Part 3.

Reason for amendment: [ERM] Amend definition for marine facility for consistency with supplementary use standards.

CHAPTER I DEFINITIONS AND ACRONYMS

Section 2 **Definitions**

M. Terms defined herein or referenced Article shall have the following meanings

18. Marine Facility A commercial facility related to boating. Typical uses include boat docks, marinas, boatyards, yacht clubs, charter boat operations, and boatels. Any marine facility with five or more slips shall comply with the Boat Facility Siting Plan of the Palm Beach County Manatee Protection Plan.



(Updated 07/08/09)

Reason for amendment: [BCC] The BCC directed staff to convene an LDRAB Subcommittee and work

with interested parties to develop language and amend the ULDC to add provisions that allow renewable

energy. The definition for electric power facility has also been clarified to ensure consistency with the

Comp Plan. The Planning Division is also making amendments to the Comp Plan to encourage the

development of renewable energy facilities. The proposed ULDC amendments are consistent with the

ULDC, Art. 1.I.2, Definitions [Related to Electric Power Facilities and Renewable

2 3

Part 1.

9 10 11

12 13

14 15 16

17

22 23 24

25 26 27

28

CHAPTER I DEFINITIONS AND ACRONYMS

Section 2 **Definitions**

Comp Plan changes.

E. Terms defined herein or referenced Article shall have the following meanings:

Energy] (pages 51 & 82 of 109), is hereby amended as follows:

- 12. Electric Power Facilities The principal use of power for electric generation. Any electric generating facility that uses any process or fuel and includes any associated facility that directly supports the operation of the electrical power facility.
- R. Terms defined herein or referenced Article shall have the following meanings:
 - 22. Renewable Energy Facility, Solar A facility that uses photovoltaic, thermal or other systems with a principal use of producing electrical or thermal power from the sun.
- Part 2. ULDC, Table 3.E.1.B-21, PDD Use Matrix [Related to Renewable Energy] (pages 17 of 155), is hereby amended as follows:

Reason for amendment: [BCC] Amend the PDD Use Matrix to add the two new use types, indicate where they can be located, and the approval process.

Table 3.E.1.B-21 - PDD Use Matrix cont'd

| | PUD | | | | MUPD Land Use Designations | | | | MXPD Land Use Designations | | | PIPD Use Zone | | | | | | | | | | |
|----------------------------|-----|---|----------|-----|-----------------------------|----------|-------|-----|----------------------------------|----------|----------|------------------|----|----------|-------|----------|----|------|----|---|----------|--------------|
| | | F | od | S | | Lâ | and I | Use | Desi | gnat | ions | S | De | sign | atior | าร | Us | e Zo | ne | | | |
| | R | С | R | С | Α | С | С | С | С | С | I | 1 | C | С | C | С | ı | С | ı | М | R | N |
| Use Type | Е | 0 | Е | - 1 | G | L | Н | L | Н | R | N | N | L | Н | L | Н | N | 0 | N | Н | ٧ | 0 |
| | s | М | С | V | R | | | 0 | 0 | | D | s | | | 0 | 0 | D | М | D | Р | Р | Т |
| | | | | | 1 | | | | | | | Т | | | | | 1 | | 1 | D | D | E |
| | | | | | Р | | | | | | | | | | | | L | | G | | | |
| | | | | | Utili | ities | and | Exc | avat | ion l | Jses | 5 | | | | | | | | | | |
| | | | | | | | | | | | | | | | | | | | | | | |
| Renewable Energy Facility, | | D | <u>D</u> | D | | <u>D</u> | D | D | D | <u>D</u> | <u>D</u> | D | | <u>D</u> | | <u>D</u> | D | D | D | B | <u>B</u> | <u>106-1</u> |
| <u>Solar</u> | | | | | | | | | | | | | | | | | | | | | | |
| •••• | | | | | | | | | | | | | | | | | | | | | | |

[Ord. 2005-002] [Ord. 2006-004] [Ord. 2007-001]

Notes:

38

- Permitted by right
- Permitted subject to approval by the DRO
- Permitted in the district only if approved by Special Permit
 - Permitted in the district only if approved by the Board of County Commissioners (BCC) as a requested use.

(This space intentionally left blank.)

Notes:

<u>Underlined language</u> indicates proposed new language.

Language crossed out indicates language proposed to be deleted.

.... (ellipses) indicates language not amended which has been omitted to save space.

(Updated 07/08/09)

TND

Open

Space/

Rec

Utilities and Excavation

Urban/Suburban (U/S)

Neighborhood

Center (NC)

ULDC, Table. 3.F.1.F-45, TDD Use Matrix [Related to Renewable Energy] (pages 118 of

[BCC] Amend the TDD Use Matrix to add the two new use types, for

Open

Space/

Rec

U/S

Ex/

Rural

AGR

Dev

Preserve

Exurban/Rural

N/C

Res

2 3

4 5

6

Part 3.

Table 3.F.1.F-45 - Traditional Development Permitted Use Schedule (Continued) District

Reason for amendment:

consistency with all use matrices.

Tier Land Use Zone

Renewable Energy Facility, Sola

[Ord. 2005 - 002] [Ord. 2005-041] [Ord. 2006-036] [Ord. 2007-001] [Ord. 2008-037]

Notes P Permitted by right.

D S R Permitted subject to approval by the DRO.

Permitted in the district only if approved by Special Permit.

155), is hereby amended as follows:

Res

hereby amended as follows:

they can be located, and the approval process.

Requested Use.

Part 4.

8 9

10

11 12

13

14 15

16

Table 4 A 3 A-1 - Use Matrix Continued

Reason for amendment: [BCC] Amend the Use Matrix to add the two new use types, indicate where

ULDC, Art. 4.A.3.A-1, Use Matrix [Related to Renewable Energy] (pages 78 of 155), is

| | | | | abie | 3 4. <i>⊦</i> | 1.3.F | \- - | USE | ivia | IIIX (| SOU | tinue | ea | | | | | | | | | | |
|-------------------------------------|------------------------------|----------|-------------|----------|--------------------------|----------|---------------|------------|----------|----------|----------|------------------|------------------------------|----------|----------|----------|---|----------|----------|-------------------------|--|--|--|
| | | | | | | | | Zoni | ng Di | strict | /Ove | rlay | | | | | | | | | | | |
| | Agriculture/ Conservation | | Residential | | | | | Commercial | | | | Industry/ Public | | | | N | | | | | | | |
| Use Type | Р | Α | Α | Α | R | R | R | R | R | С | С | С | С | С | С | I | I | Р | I | 0 | | | |
| | С | G | Р | R | υ | Е | Т | S | M | N | L | С | н | G | R | L | G | 0 | Р | Т | | | |
| | | R | | S | S | | | | | | 0 | | 0 | | Е | | | | F | Ε | | | |
| | | | | Α | Α | | | | | | | | | | | | | | | | | | |
| | | | | | | Uti | ilities | & E | cava | tion | | | | | | | | | | | | | |
| | | | | | | | | | | | | | | | | | | | | | | | |
| Renewable Energy Facility, Solar | | <u>D</u> | <u>D</u> | <u>D</u> | <u>D</u> | <u>D</u> | D | <u>B</u> | <u>B</u> | <u>D</u> | <u>D</u> | <u>D</u> | <u>D</u> | <u>D</u> | <u>D</u> | <u>D</u> | D | <u>D</u> | <u>D</u> | <u>106-</u> <u>1</u> | | | |
| | | | | | | | | | | | | | | | | | | | | | | | |
| Ord 2006-0041 [Ord | 2007. | <u></u> | | | | | | | | | | | Ord 2006-0041 [Ord 2007-004] | | | | | | | | | | |

Key:

- Permitted by right
- D Permitted subject to approval by the DRO
- Permitted in the district only if approved by Special Permit
- Permitted in the district only if approved by the Zoning Commission (ZC)
- Permitted in the district only if approved by the Board of County Commissioners (BCC)

(This space intentionally left blank.)

22 23

21

Notes:

Underlined language indicates proposed new language.

Language crossed out indicates language proposed to be deleted.

.... (ellipses) indicates language not amended which has been omitted to save space.

Relocated language is shown as *italicized* with reference in parenthesis.

Ν O T

Ε

S

106-1

(Updated 07/08/09)

Part 5. ULDC, Art. 4.B.1.A, Definitions and Supplementary Standards for Specific Uses [Related to Electric Power Facilities and Renewable Energy] (page 73 of 155), is hereby amended as follows:

[BCC/Zoning/Planning] The BCC directed staff to convene an LDRAB Reason for amendment: Subcommittee and work with interested parties to develop language and amend the ULDC to add provisions that allow renewable energy. The definition for electric power facility has also been clarified to ensure consistency with the Comp Plan.

CHAPTER B SUPPLEMENTARY USE STANDARDS

Section 1

A. Definitions and Supplementary Standards for Specific Uses

44-1. **Electric Power Facility**

Uses

106-1. Renewable Energy Facility, Solar

operation of the electrical power facility.

A facility that uses photovoltaic, thermal or other systems with a principal use of producing electric or thermal power from the sun.

The principal use of power for electric generation. Any electric generating facility that

uses any process or fuel and includes any associated facility that directly supports the

Minimum Lot Size

Lots shall comply with the minimum lot dimension requirements pursuant to Table 3.D.1.A-17- Property Development Regulations, or the applicable PDD requirements.

Minimum Setback Requirements

Accessory electric poles, distribution and transmission lines shall be exempt from the minimum setback requirements indicated below.

1) Lots 50 acres or greater

Facilities located on lots 50 acres or greater in size shall be setback a minimum of 25 feet from the side and rear property lines. The facility shall comply with the minimum front and side corner setbacks of the applicable zoning district.

2) Lots less than 50 acres

Facilities located on lots less than 50 acres in size shall be setback a minimum of 15 feet from the side and rear property lines. The facility shall comply with the minimum front and side corner setbacks of the applicable zoning district.

Lots adjacent to existing residential uses

Facilities located on lots adjacent to existing residential uses shall be setback a minimum of 35 feet along the affected property line.

Additional setback

One additional foot of setback shall be required in addition to the minimum setback indicated above for each one foot of height, or fraction thereof, over 20 feet.

c. Perimeter Buffers and Interior Tree Requirements

- 1) A 6 foot high hedge shall be incorporated into the buffer required pursuant to Art. 7.F., Perimeter Buffer Landscape Requirements. Palms may be substituted for 50% of the required canopy trees. This buffer may be modified pursuant to Art. 7.B.3., Alternative Landscape Plan.
- These facilities shall be exempt from interior landscape requirements for the developable area pursuant to Table 7.C.3-1, Minimum Tier Requirements.

d. Substation

Substations associated with the facility shall be subject to the requirements of Art. 4.1.A.134., Utility Minor.

e. Collocation with Existing Electric Power Facilities

Solar facilities located on a site with an existing electric power facility shall be approved pursuant to the approval process indicated in the appropriate use matrix, and shall not be subject to a legislative development order amendment pursuant to Article 2.B.2.F, Development Order Amendment.

60 61

62

63 64 Part 6. ULDC, Table. 6.A.1.B, Minimum Off-Street Parking and Loading Requirements [Related to Electric Power Facilities and Renewable Energy] (page 73 of 155), is hereby amended as follows:

Notes:

<u>Underlined language</u> indicates proposed new language.

Language crossed out indicates language proposed to be deleted.

.... (ellipses) indicates language not amended which has been omitted to save space.

(Updated 07/08/09)

Reason for amendment: [BCC/Zoning/Planning] Amend parking requirements to include renewable facilities. These facilities are unmanned and do not require more than one parking space.

| Table 6.A.1.E | B - Minimum Off-Street Parking and Loading Red | quirements – Cont'd | | | | | | | | |
|---|---|-----------------------------|--|--|--|--|--|--|--|--|
| Use Type: Utilities and Excavation | Parking ¹ | Loading ² | | | | | | | | |
| | | | | | | | | | | |
| Renewable Energy Facility, <u>Solar</u> | 1 space per site: and 1 space per 200 sq. ft. of office space | N/A | | | | | | | | |
| | | | | | | | | | | |
| [Ord. 2005-002] | | | | | | | | | | |
| Loading Key: | | | | | | | | | | |
| Standard "A" - One space for the | ne first 5,000 square feet of GFA, plus one for each additional 3 | 0,000 square feet of GFA. | | | | | | | | |
| Standard "B" - One space for the | ne first 10,000 square feet of GFA, plus one for each additional | 15,000 square feet of GFA. | | | | | | | | |
| Standard "C" - One space for the | ne first 10,000 square feet of GFA, plus one for each additional | 100,000 square feet of GFA. | | | | | | | | |
| Standard "D" - One space for e | ach 50 beds for all facilities containing 20 or more beds. | | | | | | | | | |
| Standard "E" - One space for the first 10,000 square feet of GFA, plus one for each additional 20,000 square feet of GFA. The space shall be a minimum of 12 feet in width and 18.5 feet in length for uses that require limited loading. | | | | | | | | | | |

Notes:

<u>Underlined language</u> indicates proposed new language.

Language crossed out indicates language proposed to be deleted.

.... (ellipses) indicates language not amended which has been omitted to save space.

EXHIBIT 0

TRAFFIC PERFORMANCE STANDARDS SUMMARY OF AMENDMENTS

(Updated 07/31/09)

1 2

3

4 5 6

7

8 9

10 11

16 17 18

19 20

21 22 23

24 25

26

27

28

29

45

55

57

56

58

Section 2

CHAPTER B

Underlined language indicates proposed new language.

Standard

Language crossed out indicates language proposed to be deleted.

.... (ellipses) indicates language not amended which has been omitted to save space.

Relocated language is shown as *italicized* with reference in parenthesis.

Project Buildout/Five-Year Standard

Part 1. ULDC, Art. 5.E.1.C, Traffic Volume, (page 42 of 75), is hereby amended as follows:

Reason for amendment: [Traffic Performance Standards] Amend to clarify the source of the traffic volume information to be used in making this determination. The MPO traffic volume map is no longer published and has been replaced by the traffic volume table published on the Palm Beach County Traffic Division website.

PERFORMANCE STANDARDS **CHAPTER E**

Section 1 **Major Intersection Criteria**

As specified in this Code, certain specific uses shall be located at major intersections or internal to a PDD that is located at a major intersection. For the purpose of this Chapter, to be considered a major intersection each roadway at the intersection, shall meet at least one of the following standards:

C. Traffic Volume

The <u>current</u> average traffic volume on the roadway is greater than ten thousand trips per day as shown on the Metropolitan Planning Organization (MPO) Peak Season Traffic Volume Map Table published by the Palm Beach County Traffic Division;

Part 2. ULDC, Art. 12.B.1, General (page 12 of 62), is hereby amended as follows:

Reason for amendment: [Traffic Performance Standards] Amend to revise the calculation for an intersection CRALLS so as to more equitably weight the LOS standards applicable to each approach (or leg) of the intersection in deriving the number that will be applicable to overall intersection.

CHAPTER B Standard

Section 1 General

There is hereby established a TPS for all Major Thoroughfares within PBC. Except as specifically provided in this Article, no Site Specific Development Order shall be issued for a proposed Project which would violate this standard. This standard consists of two tests. The first test relates to the Buildout Period of the Project and requires that the Project not add Traffic in the Radius of Development Influence which would have Total Traffic exceeding the Adopted LOS at the end of the Buildout Period. The second test relates to the evaluation of traffic five years in the future and requires that the Project not add Traffic in the Radius of Development Influence which would have Total Traffic exceeding the Adopted LOS at the end of the Five-Year Analysis Period. Total Traffic for Test 2 is based in part upon Background Traffic information from the TPS Database. Where a CRALLS service volume has been adopted, those volumes shall apply. Where a CRALLS service volume has been adopted for one or more of the LINKs onlythat constitute the legs of the intersection, the allowable service volume for the intersections at both ends of the CRALLS links shall be calculated as follows: Allowable CRALLS intersection volume = [sum of CRALLS Link volume(s) for LINK LOS D volumes (for those LINKS without CRALLS), whichever is applicable, for all legs of intersection/(sum of x 1400. Where CRALLS service volumes have been adopted for contiguous links that meet at a common intersection, the allowable service volume for the intersection shall be calculated as follows: Allowable CRALLS intersection volume = the average of the two CRALLS Link volumes/Link LOS D volume(s) for all legs of intersection)] x 1400. For Test 2 purposes, LOS E volumes and a 1500 critical sum shall be used in the preceding formulas for determination of the allowable CRALLS intersection volumes. [Ord. 2006-043] [Ord. 2007-013]

Part 3. ULDC, Art. 12.B.2.A.1, Part One Intersections (page 13 of 62), is hereby amended as follows:

Reason for amendment: [Traffic Performance Standards] Amend to 1) provide a methodology or standard by which unsignalized intersections should be analyzed when they are the major intersection(s) "nearest to the point at which the Project's Traffic enters each Project Accessed Link"; 2) add a new paragraph "c" which will correct the omission.

Notes:

EXHIBIT O

TRAFFIC PERFORMANCE STANDARDS SUMMARY OF AMENDMENTS

(Updated 07/31/09)

A. Buildout Test - Test 1- Part One and Two

No Project shall be approved for Site Specific Development Order unless it can be shown to satisfy the requirement of Parts One and Two of Test 1 One as outlined below.

1. Part One - Intersections

This Part requires analysis of Major Intersections, within or beyond the Radius of Development Influence, where a Project's traffic is significant on a Link within the Radius of Development of Influence. For purposes of this Part One, Major Intersections also includes intersections of a Major Thoroughfare and a non-thoroughfare road or other point of access where: 1) the intersection is signalized or where projected traffic volumes warrant a signal; and 2) the non-thoroughfare approach is projected to carry at least 200 two-way, peak hour trips and, 3) the non-thoroughfare approach represents 20 percent or more of the intersection critical sum volume. [Ord. 2005-002]

• • • •

- b. For <u>signalized</u> intersections that are not part of the SIS, SIS Connectors, FIHS, or TRIP funded facilities, analyze the Major Intersections using the Highway Capacity Manual (HCM) 1985 Planning Methodology (CMA). The intersections shall operate below the threshold of 1,400 vehicles per hour as a Critical Volume using CMA, or the Project shall fail Test 1. In the event that one or more intersections exceed the 1,400 Critical Volume threshold identified in Table 12.B.2.C-2 or the intersections are part of the SIS, SIS Connectors, FIHS, or TRIP funded facilities, the applicant shall conduct the intersection analysis of those intersections using the HCM Operational Analysis using the most recent version of the HCM. [Ord. 2007-013]
 - e. 1) The HCM <u>CMA and</u> Operational Analysis shall comply with the default input values published by the County Engineer no more frequently than twice per year. Revisions to the input values may be made subject to approval by the County Engineer to reflect actual or projected field conditions where substantial differences from the published values can be demonstrated.
 - 2) If the intersection average total delay or the Critical Volume is at or below the thresholds identified in Table 12.B.2.C-2 1B, the Project passes Part One of Test 1 and continues with the Part Two Link Analysis. If the intersection average total delay or the Critical Volume exceeds the thresholds identified in Table 12.B.2.C-2 1B, the Project fails Part One of Test 1. [Ord. 2007-013]
- c. For unsignalized Major Intersections, the intersections shall be analyzed using the most recent version of the HCM Unsignalized Intersection Analysis and all minor movements of Rank 2 or higher shall operate at LOS E or better. In addition, a signal warrant analysis with Total Traffic for the intersection may be required by the County Engineer.
 - 1) If a minor movement is not projected to operate at LOS E or better, then the applicant may make intersection improvements in accordance with applicable Palm Beach County or FDOT Design Standards to satisfy the LOS standard. If these improvements require signalization of the intersection and if signalization is expected to be warranted at any time up to 24 months after the Project's final certificate of occupancy, then the Project may also be required to fund signalization. If, with these improvements, all minor movements of Rank 2 or higher will operate at LOS E or better, the Project passes Part One of Test One.
 - 2) If no geometric intersection improvements are determined to be feasible by the County Engineer, then the applicant shall agree to fund signalization of the intersection if warranted at any time up to 24 months after the Project's final certificate of occupancy. If the applicant is not willing to agree to fund signalization of the intersection if warranted, the Project fails Part One of Test One.

Part 4. ULDC, Art. 12.B.2.A.1.a.2, Part One - Intersections [Related to analysis of traffic at major intersections] (page 13 of 62), is hereby amended as follows:

Reason for amendment: [Traffic Performance Standards] Amend to clarify that the significance calculation for a Single Point Urban Interchange (SPUI) is only applicable to a Project located on Southern Boulevard that impacts a SPUI as its nearest Major Intersection.

CHAPTER B STANDARD

Section 2 Project Buildout/Five-Year Standard

61 | **A.** <u>E</u>

A. Buildout Test - Test 1- Part One and Two

No Project shall be approved for Site Specific Development Order unless it can be shown to satisfy the requirement of Parts One and Two of Test 1-One as outlined below.

1. Part One – Intersections

Notes:

<u>Underlined language</u> indicates proposed new language.

Language crossed out indicates language proposed to be deleted.

.... (ellipses) indicates language not amended which has been omitted to save space.

EXHIBIT O

TRAFFIC PERFORMANCE STANDARDS SUMMARY OF AMENDMENTS

(Updated 07/31/09)

a. The following major intersections shall be analyzed: [Ord. 2007-013]

2)

2) For a Project on Southern Boulevard, The Single Point Urban Interchange(s) on Southern Blvd. where it is the nearest Major Intersection to the point at which the Project's Traffic enters the Project Accessed Link and where the Project Traffic entering and exiting the intersection is significant. For purposes of determining significance of the traffic entering and exiting the intersection, the traffic entering and exiting the ramps shall be considered against the combined LOS D capacity of the ramps, which shall be 4,200 vehicles per hour. [Ord. 2007-013]

Part 5. ULDC, Art. 12.C.1.C.4.c, TPS Database (page 24 of 62), is hereby amended as follows:

Reason for amendment: [Traffic Performance Standards] The TPS Database software program for developing intersection volumes requires the entering and exiting volumes to balance. Even though not all approaches at intersections may have Project Traffic with the normally-required 1% LOS D impact, they still need to be summed to produce the 1% or more significant traffic on another approach(es) in order for the program to accept the Project's Traffic assignment.

CHAPTER C TRAFFIC IMPACT STUDIES

Section 1 Traffic Impact Study

C. Traffic Volume Components

The traffic impact study shall address the Total Traffic volumes at the Project Buildout Year and the Five- Year Analysis Period as outlined for Test 1 and Test 2. [Ord. 2006-043] [Ord. 2007-013]

4. Background Traffic

c. TPS Database [Ord. 2006-043]

Using the TPS Database, all traffic from the unbuilt portion of Projects which have received a concurrency reservation prior to the County Engineer's approval of the proposed Project's traffic study which will add significant trips to any Link within the proposed Project's Radius of Development Influence during the Buildout Period of proposed Project shall be specifically accounted for in projecting Traffic for Test 1. For major intersections, the TPS Database shall specifically account for all Project Traffic volumes if at least one approach to the intersection has a Project Traffic volume greater than or equal to 1% of the adopted LOS D. No double counting of trips shall occur. For Test 2, only the traffic generated from the unbuilt portions of the Projects as set forth above which are projected to be built during the Five-Year Analysis Period shall be considered. [Ord. 2005-002] [Ord. 2006-043]

Part 6. ULDC, Art. 12.D.3, Approval of Traffic Impact Study (page 26 of 62), is hereby amended as follows:

Reason for amendment: [Traffic Performance Standards] Amend to prevent applicants with traffic approval letters from indefinitely retaining unused traffic capacity when other development projects that are ready to proceed could utilize that capacity. Also, it would result in applicants having to update traffic studies that have not proceeded to development order approval with new traffic data that is mandated for use each year if they desired to maintain their capacity reservation.

CHAPTER D PROCEDURE

Section 3 Approval of Traffic Impact Study

When the County Engineer has found the proposed Traffic Impact Study to comply with the requirements of this Article, the County Engineer shall issue an approval letter to the applicant with copies to the appropriate local governing bodies. This approval letter shall contain, at a minimum, a summary of the project, its impacts on the surrounding roadway network, and any conditions of approval necessary to ensure compliance with this Article. The approval letter shall be valid no longer than one year from date of issuance, unless an application for a Site Specific Development Order has been approved, an application for a Site Specific Development order has been submitted, or the approval letter has been superseded by another approval letter for the same property. [Ord. 2007-013]

Notes:

Underlined language indicates proposed new language.

Language crossed out indicates language proposed to be deleted.

.... (ellipses) indicates language not amended which has been omitted to save space.

EXHIBIT O

TRAFFIC PERFORMANCE STANDARDS SUMMARY OF AMENDMENTS

(Updated 07/31/09)

Part 7. ULDC, Art. 12.K.3.C, Criteria [Related to supporting documentation to demonstrate impacts on proposed developments, (page 37 of 62), is hereby amended as follows:

Reason for amendment: [Traffic Performance Standards] Amend to provide a reference to the State's Strategic Intermodal System (SIS) in the same place in the Article 12 language where the FIHS is referenced. Under State Statute, FDOT has the authority to establish the LOS standard for SIS and FIHS facilities because of their statewide importance. State guidelines also require that the impact on SIS facilities be considered if there is a reduction in LOS standards elsewhere.

CHAPTER K Transportation Concurrency Exception Areas (TCEA)

11 Section 3

Criteria

C. The guidelines and policies and programs to implement the TCEA must demonstrate by supporting data and analysis, including short and long-range traffic analysis, that consideration has been given to the impacts of the proposed development within the TCEA on the FIHS and SIS.

Part 8. ULDC, Art. 12.L.5, Required Traffic Study (page 38 of 62), is hereby amended as follows:

Reason for amendment: [Traffic Performance Standards] Amend to provide a reference to the State's Strategic Intermodal System (SIS) in the same place in the Article 12 language where the FIHS is referenced.

CHAPTER L TRANSPORTATION CONCURRENCY EXEMPTION FOR PROJECTS THAT PROMOTE PUBLIC TRANSPORTATION

Section 5 Required Traffic Study

 Projects utilizing this exemption will submit a traffic study that is consistent with all of the provisions of this Article. They shall also provide a transportation analysis that illustrates their impact on the FIHS <u>and SIS</u> to ensure that those impacts are considered in the approval process.

Part 9. ULDC, Art. 12.M.3.B.5, Reports (page 40 of 62), is hereby amended as follows:

Reason for amendment: [BCC] Amend to delete the requirement for the submittal of annual reports to the BCC from appointed boards. Staff followed up on the request by memo to the BCC dated 9/5/08 confirming their support to eliminate the requirement for certain annual reports.

CHAPTER M Five-Year Road Program

Monitoring of County's Adherence to and Implementation of the Adopted Five-Year Road Program

B. Independent Five-Year Road Program Oversight and Advisory Council

5. Reports

Section 3

b. The Oversight and Advisory Council shall meet at least quarterly and shall submit an annual report by January 31 of each year to the BCC detailing its findings on PBCs implementation of the adopted Five-Year Road Program, the general effectiveness of PBCs road building efforts, and to conduct the other tasks contained in Article 12.M.3.B.3, Activities. The Oversight and Advisory Council may submit other reports to the BCC regarding actual as opposed to planned performance and shall respond to other requests from the BCC.

 $\label{lem:coder} \mbox{U:\Zoning\CODEREV\2009\BCC Hearings\2009-01 Round\1 RPA 8-27\Exhibit O - Traffic Performance Standards.docx} \\ \mbox{docx} \$

Notes:

<u>Underlined language</u> indicates proposed new language.

Language crossed out indicates language proposed to be deleted.

.... (ellipses) indicates language not amended which has been omitted to save space.

EXHIBIT P

AFFORDABLE HOUSING PROGRAM SUMMARY OF AMENDMENTS

(Updated 07/31/09)

1 2 Part 1. ULDC, Art. 1.I.2.A, Definitions (page 29 of 109), is hereby amended as follows: 3 4 Reason for amendment: [Planning] Amend to define the Affordable Housing Program. 5 6 **CHAPTER I Definitions & Acronyms** 7 Section 2 **DEFINITIONS** 8 A. Terms defined herein or referenced Article shall have the following meanings: 9 10 33. Affordable Housing Program - a voluntary program used by an applicant seeking 11 additional density for an affordable housing development. 12 13 14 15 Part 2. ULDC, Art. 1.I.3, Abbreviations and Acronyms (page 105 of 109), is hereby amended as 16 follows: 17 Reason for amendment: [Planning] Amend to add acronym (AHP) for Affordable Housing Program. 18 19 20 CHAPTER I **Definitions & Acronyms** 21 Section 3 **Abbreviations and Acronyms** 22 23 **AHP** Affordable Housing Program 24 25 26 ULDC, Art. 5.G, Density Bonus Program [Related to Affordable Housing Program] 27 Part 3. 28 (page 60 of 75), is hereby amended as follows: 29 30 Reason for amendment: [Planning] 1) Amend Art. 5.G to add a new section entitled Affordable Housing 31 Program. & [BCC] Amend to delete the requirement for the submittal of annual reports to the BCC. Staff 32 followed up on the request by memo to the BCC dated 9/5/08 confirming their support to eliminate the requirement for certain annual reports; 2) amend to indicate the criteria that will guide the determination to 33 be made by the Planning Director or designee; 3) to correct the format of the numbers of the design 34 35 requirements; 4) amend to delete repetitive text; 5) amend to correct document name; 6) amend to correct the name of the Overlay. 36 37 CHAPTER G DENSITY BONUS PROGRAMS 38 The WHP or the TDR Program are the required methods for increasing density above the maximum 39 40 density permitted by a property's FLUA designation within unincorporated PBC, unless an applicant can both justify and demonstrate a need for a Site Specific FLUA Amendment and demonstrate that the 41 42 current FLUA designation is inappropriate, as outlined in Art. 2.C, FLU Amendments. [Ord. 2008-003] 43 44 Section 2 **Affordable Housing Program (AHP)** A. Purpose and Intent 45 46 47 48 49

The AHP implements HE Policies 1.1-o and 1.5-g of the Plan, among others, by establishing an AHP. The AHP is a voluntary program used by an applicant seeking additional density for an affordable housing development. An AHP applicant elects to provide at a minimum 65% of the total number of dwelling units targeted to households at incomes of 60% of Area Median Income (AMI) and below. In any proposal a maximum of 20% of all units will target incomes of 30% and below AMI. The program ensures a minimum affordability period, and provides for a density bonus and other incentives. The program is intended to increase the supply of housing opportunities for persons employed in PBC in jobs that residents rely upon to make the community viable.

B. Applicability

In cases of conflict between this Chapter and other Articles of this Code, the provisions of this Chapter shall apply. The AHP shall apply to developments with a residential component of 10 or more dwelling units with all units being built on site. This shall include the expansion of existing projects that add 10 or more dwelling units, where the program shall apply to those units being

Notes:

50

51

52

53

54

55

56

57

58

59

<u>Underlined language</u> indicates proposed new language.

Language crossed out indicates language proposed to be deleted.

.... (ellipses) indicates language not amended which has been omitted to save space.

(Updated 07/31/09)

<u>added.</u> Requirements and limitations are further defined in Table 5.G.2.B-17, Affordable Housing <u>Program.</u>

1. Exemptions

All cCongregate living facilities (CLFs); and, nursing or convalescent facilities.

2. <u>Limitation on Restrictions</u>

AHP units shall not be subject to restrictions beyond income qualifications except those restrictions imposed by a governmental agency providing affordable housing financing.

3. When WHP and AHP Units are Proposed (WHP and AHP Units Proposed by the Applicant)

Consideration may be given to developments requesting both WHP and AHP units within their proposal with the final determination to be made by by the Planning Director or designee based on the programmatic requirements imposed by a governmental agency providing affordable housing funding or another entity with programmatic requirements (e.g., Habitat for Humanity or a Community Land Trust).

Table 5.G.2.B-17 - Affordable Housing Program

| | | C 3.G.Z.B-17 - Anordable floasing frogram | | | | | | |
|--------------------------|-----------------------------|--|--|--|--|--|--|--|
| Applicability | | | | | | | | |
| | Threshold | Required > or= to 10 residential dwelling units | | | | | | |
| Location: | Tier or Overlay | <u>U/S</u> | | | | | | |
| | <u>FLU (1)</u> | <u>LR-1, LR-2, LR-3, MR-5, HR-8, HR-12, HR-18</u> | | | | | | |
| Density Bor | us Incentive | | | | | | | |
| LR-1 thru | <u>ı LR-3</u> | $0 - 30\%^3$ | | | | | | |
| MR-5 thr | u HR-18 (2) | <u>0 – 100%³</u> | | | | | | |
| Notes: | | - | | | | | | |
| 1. Shall al | so apply to mixed use proj | ects with applicable underlying FLU designations for Commercial and Industrial Mixed Use | | | | | | |
| <u>Develop</u> | oment. | | | | | | | |
| A dens | ity bonus of >30% shall | be permitted subject to meeting the additional standards of Art. 5.G.2.E, Additional | | | | | | |
| Require | ments for >30% Density Bo | <u>onus.</u> | | | | | | |
| 3. Percent | ages shall be rounded up to | o the nearest whole number. | | | | | | |
| | _ | | | | | | | |
| Affordability | y: A minimum of 65% of a | Il units at 60% of AMI or below and a 20% maximum of all units at 30% and below AMI. | | | | | | |

16 17

18

19

20 21

22

23

24

25

26

27 28

29

30 31

32 33

34

35

1 2

3

4

5

6 7

8

9

10

11 12

13

14

15

C. Design Requirements

AHP units shall be designed to be compatible with the overall project, as follows:

- 1. All AHP units shall be constructed on site;
- 2. All units shall be designed to a compatible exterior standard as other units within the development or pod; and
- 3. AHP units may be clustered or dispersed throughout the project.

D. AHP Incentives

All projects with 10 or more residential units shall be eligible for AHP Incentives.

1. Density Bonus

Table 5.G.2.B-17 - Affordable Housing Program, delineates the ranges of density bonus allowed for the AHP by land use category. For the purposes of this Section, permitted density shall be the number of units allowed by the standard density allowed by the Plan; or, the maximum density allowed by the Plan, where developed as a PDD, TDD or other density provision of the Plan. TDR units or any other density bonus shall not be included as part of the permitted density for purposes of calculating the AHP density bonus. To ensure compliance with the compatibility requirement of HE Objective 1.5 of the Plan, projects requesting a density bonus shall be subject to the requirements of Table 5.G.2.D-18, Review Process, and Art. 5.G.2.E. Additional Requirements for Density Bonus.

Table 5.G.2.D-18 - Review Process

| Density Bonus | DRO Approval | Class A Conditional Use | Requested Use |
|-------------------------------|--------------|-------------------------|---------------|
| Standard District >30% - 50% | <u>X</u> | | |
| Standard District >50% - 100% | | <u>X</u> | |
| PDD or TDD >30% 100% | | | <u>X</u> |

38 39 40

36 37

(This space intentionally left blank.)

41 42

Notes:

<u>Underlined language</u> indicates proposed new language.

Language crossed out indicates language proposed to be deleted.

.... (ellipses) indicates language not amended which has been omitted to save space.

16 17

18

19

20 21 22 23 24 25 26 27 28 29 30 31 32 33 34 35 36 37 38 39 40 41

42 43 44 45 46 47 48 49 50 51 52 53 54 55 56 57

58

59

60

61 62

63

64

65 66

67

AFFORDABLE HOUSING PROGRAM SUMMARY OF AMENDMENTS

(Updated 07/31/09)

2. <u>Traffic Performance Standards Mitigation</u>

AHP Special Methodologies

TPS mitigation shall be permitted for AHP projects in accordance with Art. 12.H.6, Affordable Housing.

AHP Traffic Concurrency Hall Pass

TPS mitigation shall also include the option of applying for an AHP Traffic Concurrency Hall Pass separate from a development order application. The AHP Traffic Concurrency Hall Pass serves as a provisional traffic concurrency approval for a period of not more than 90 days, during which it must be merged into an application submitted for a Concurrency Reservation approval. The AHP Traffic Concurrency Hall Pass is described further in Art. 2.F.

3. Expedited Review

The following expedited review processes may apply to a proposed AHP development:

Design Review

Review of multifamily or townhouse structures by the Building Division and Fire Rescue shall be allowed concurrent with final DRO review, prior to permit application.

Platting

- If only a boundary plat is required for an existing single lot, building permits may be issued after submittal of the final plat for recordation.
- If a subdivision plat is required, permits will be concurrently reviewed, but only issued at recording of the plat.
- Pursuant to Article 3.E.1.G.1.a, Permits, Building permits for sales offices, sales models, gate houses, entry features, and utilities may be issued prior to the recording of a final plat.

4. Density Bonus Development Options

Purpose and Intent

To provide flexibility from property development and other related regulations in order to provide greater opportunity for cost effective development of AHP units. These provisions are not intended to supersede deviations that are normally addressed through the variance process. These options shall only be granted at the time of approval for the entire project, and shall not be granted on a lot-by-lot basis.

Applicability

Projects with ten or more units that utilize a density bonus incentive and are subject to the requirements of the AHP may utilize the Development Options listed herein.

Justification Report

Use of Density Bonus Development Options shall not be granted by right, and shall require submittal of a justification report that demonstrates that deviations are the minimum needed to allow for the use of density bonus incentives. The report shall include the following:

- The regulations that are proposed to be modified.
- The amounts and specifics of the requested deviation(s).
- The areas within the development that the deviation(s) will be applied to.
- Graphic representations such as, but not limited to, site plans, elevations, perspectives, and typical examples, showing how the deviations will meet the intent of the district and AHP with emphasis on open space, privacy, maintenance, and public health, safety and welfare.

Site Plan Approval

All projects requesting Density Bonus Development Options shall submit an application and site plan to the DRO for certification where applicable, and for final site plan approval for all others. The site plan shall indicate in the tabular data all Development Options requested and where feasible, a regulating plan shall be included to provide typical examples. Approval shall be granted only for the minimum deviations needed to allow for the use of density bonus incentives and where the requirements of all applicable reviewing agencies have been met.

Drainage

Any reduction in lot size or open space area, or increase in building coverage shall be subject to approval of a drainage study demonstrating that reduced pervious surface area will not create adverse drainage issues.

Option 1 - AR, and RT Districts

The zoning for parcels electing to use this option must be in compliance with Table 3.C.1.A, Future Land Use (FLU) Designation and Corresponding Standard Zoning Districts.

1) AR FAR Calculations

New SFD lots in the AR district shall be permitted to calculate FAR based on the acreage of the FLU designation.

Notes:

<u>Underlined language</u> indicates proposed new language.

Language crossed out indicates language proposed to be deleted.

.... (ellipses) indicates language not amended which has been omitted to save space.

10

11

12 13

14 15

16

17

18

19 20

21 22

23

24

25

26

27

28

29

30

31 32

33 34

35

36

37

38

39

40

41

42 43

44

45

46

47

48

49

50 51

52 53

54

55 56

AFFORDABLE HOUSING PROGRAM SUMMARY OF AMENDMENTS

(Updated 07/31/09)

2) RT PDR Deviations

Deviations from the minimum PDRs for the RT district with a LR-2 or LR-3 FLU designation may be in accordance with Table 5.G.1.D-19, RT Deviations for WHP, only for those projects that qualify for maximum density in accordance with Table 2.1-1, Residential Categories and Allowed Densities, of the FLU Element of the Plan, and utilize a minimum density bonus of 20 percent.

Table 5.G.2.D-19 - RT Deviations for AHP (1)

| | | | Table 3.G. | <u> 2.D-13 - K 1</u> | Deviations | IUI AIIF | _ | |
|--------------------|-------------------------|-------------|------------------|-----------------------|----------------------|--------------|---------------------------|-------------------------------|
| Zening | | | | Lot Dime | nsions | | <u>Set</u> | backs |
| Zoning District | <u>Applicability</u> | <u>FLU</u> | Size | Width and Frontage | Building Coverage | <u>Depth</u> | <u>Side</u> | <u>Rear</u> |
| RT RT | Infill, TDR | <u>LR-1</u> | 14,000 sf | <u>ND</u> | <u>ND</u> | <u>ND</u> | <u>ND</u> | <u>ND</u> |
| RT | Infill, TDR, WHP AHP | <u>LR 2</u> | <u>12,000 sf</u> | <u>85'</u> | <u>35%</u> | <u>100'</u> | <u>ND</u> | <u>ND</u> |
| RT | Infill, TDR, WHP AHP | <u>LR 3</u> | <u>9,000 sf</u> | <u>65'</u> | <u>40%</u> | <u>80'</u> | 1 st Floor 10' | 1 st , floor – 15' |
| Notes: | | | | | | | | |
| ND N | lo deviation. | | | | • | | | |

<u>1.</u>

Eligible projects must quality for maximum density in accordance with Table 2.-1, Residential Categories and Allowed Densities, of the FLU Element of the Plan, and use.

Option 2 - TND Regulations

Projects eligible for this option shall be permitted to utilize the PDRs of Table 3.F.3.E-52, TND Residential Lot Size and Setback Regulations, subject to meeting the requirements of Art. 3.F.3.E.5, Residential Uses and the following limitations:

- U/S Tier Only:
- Project does not qualify to be a TND or use Option 1 or 3;
- If the subject site has a LR-1, LR-2, LR-3 or MR-5 FLU designation, the project shall meet all requirements for and be approved as a PDD;

Option 3 - Flexible Regulations

Projects with MR-5, HR-8, HR-12, HR-18 FLU designations, or if approved as a PDD or TDD, may deviate from the residential requirements of Table 3.D.1.A.-17, Property Development Regulations, or Table 3.D.2.B-19, ZLL Property Development Regulations,

- SFD units may be permitted up to a maximum ten percent deviation for the following PDRs: lot size; width and frontage; building coverage; and, side, and rear setbacks.
- SFD units limited to one floor with no loft or other similar feature, may be permitted up to a maximum 20 percent deviation for the following PDR's: building coverage: and front and side street setbacks.
- ZLL lots may be permitted up to a maximum lot width reduction of five feet, and ten percent deviation from the minimum lot size, building coverage, and front setback for units with front loading garages.

Option 4 - PDD Open Space Reduction

<u>Projects which elect to utilize a density bonus of not less than 15 percent, may reduce the 40 percent open space requirement of Table 3.E.2.C-27, PUD Land Use Mix, to not less than 15 percent, may reduce the 40 percent open space requirement of Table 3.E.2.C-27, PUD Land Use Mix, to not less than 15 percent, may reduce the 40 percent open space requirement of Table 3.E.2.C-27, PUD Land Use Mix, to not less than 15 percent, may reduce the 40 percent open space requirement of Table 3.E.2.C-27, PUD Land Use Mix, to not less than 15 percent, may reduce the 40 percent open space requirement of Table 3.E.2.C-27, PUD Land Use Mix, to not less than 15 percent open space requirement of Table 3.E.2.C-27, PUD Land Use Mix, to not less than 15 percent open space requirement of Table 3.E.2.C-27, PUD Land Use Mix, to not less than 15 percent open space requirement of Table 3.E.2.C-27, PUD Land Use Mix, to not less than 15 percent open space requirement of Table 3.E.2.C-27, PUD Land Use Mix, to not less than 15 percent open space requirement of Table 3.E.2.C-27, PUD Land Use Mix, to not less than 15 percent open space requirement of Table 3.E.2.C-27, PUD Land Use Mix, to not less than 15 percent open space requirement open space requi</u> than 30 percent open space, provided the project incorporates common usable open space areas as defined in Article 1, Usable Open Space for AHP.

Option 5 - Internal Incompatibility Buffers

Required incompatibility buffers between SFD and MF units within an AHP development shall not be required.

Option 6 - Relocation of Units to Civic Tracts

Residential units may be permitted in a civic pod subject to PREM approval. This may include collocating residential units with civic uses. The DRO shall have the following authority where PREM approval is obtained after BCC approval of the overall project:

- In the case of a civic site cash out, the deletion of the civic pod and increase in residential pod area; or,
- The relocation of residential units to a civic pod, or the relocation of residential units where the civic pod is deleted.

E. Additional Requirements for Density Bonus

Projects requesting a density bonus shall comply with the following:

Sector Analysis

AHP projects shall be equitably distributed so that there is no undue concentration of verylow and low income housing throughout the County. Table 5.G.1.F-20, AHP Density Bonus Guide indicates the Step 1 density bonus permitted. The concentration of very-low and low income housing within a sector will be taken into consideration when determining the Step 1 density bonus permitted. Additional density may be added in accordance with Table 5.G.2.F-20, AHP Density Bonus Multipliers (Step 2). This Step 2 analysis considers the proposed development and its location to neighborhood amenities; a public transit option; employment and shopping opportunities; grocery store (excluding convenience store); public school;

Notes:

<u>Underlined language</u> indicates proposed new language.

Language crossed out indicates language proposed to be deleted.

.... (ellipses) indicates language not amended which has been omitted to save space.

34 35

36

37

38

39

40

41

18

19

Notes:

Underlined language indicates proposed new language.

Language crossed out indicates language proposed to be deleted.

Relocated language is shown as *italicized* with reference in parenthesis.

.... (ellipses) indicates language not amended which has been omitted to save space.

For each multiplier column, only one of the four options (the closest amenity) may apply.

AFFORDABLE HOUSING PROGRAM SUMMARY OF AMENDMENTS (Updated 07/31/09)

medical facilities; social services; and, public recreation facilities. Prior to submittal of an AHP pre-application, the applicant shall meet with the Planning Director or designee to establish the sector within which the distribution analysis shall be conducted. The boundaries of the sector shall be approved by the Planning Director or designee. The maximum AHP density bonus, total Step 1 plus Step 2, not to exceed a 100% bonus as recommended by the Planning Director or designee.

Table 5.G.2.F-20 - AHP Density Bonus Guide (Step 1)

| % of Very Low & Low Income Housing (60% of AMI & below) in Sector | <u>> 40%</u> | <u>40-30%</u> | <u>30-20%</u> | <u>20-0%</u> |
|---|-----------------|------------------|------------------|--------------|
| Step 1 Density Bonus | up to 30% | <u>up to 50%</u> | <u>up to 80%</u> | up to 100% |
| | | | | |

Table 5.G.2.F-21 - AHP Density Bonus Multipliers (Step 2)

| Proximity to Proposed Development | Public Transit Option | Employment & Shopping Opportunities 150,000 sf, guide (Office, Industrial, Business, Govt., Community/ Regional Commercial, Retail Center) | Grocery Store (excluding Convenience Store) | Public School (Elementary, Middle, High School or Community College) | Medical Facilities (Hospital, Health Care, Urgent Care, Medical Offices) | Social Services (Daycare, Full-Service Community Centers, Public Library) | Public Recreation Facilities Off-Site (Public Parks, Ballfields, etc.) | Maximum AHP Density Bonus |
|-----------------------------------|-----------------------------|---|--|--|--|--|---|------------------------------------|
| > 0 up to 1/4 Mile * | <u>20%</u> | <u>20%</u> | <u>20%</u> | <u>20%</u> | <u>20%</u> | <u>10%</u> | <u>10%</u> | |
| > 1/4 up to 1/2 Mile * | <u>15%</u> | <u>15%</u> | <u>15%</u> | <u>15%</u> | <u>15%</u> | <u>5%</u> | <u>5%</u> | 4000/ |
| > ½ up to 1 Mile * | <u>0</u> | <u>10%</u> | <u>10%</u> | <u>10%</u> | <u>10%</u> | <u>2.5%</u> | <u>2.5%</u> | <u>100%</u> |
| > 1 up to 2 Miles * | <u>0</u> | <u>5%</u> | <u>5%</u> | <u>5%</u> | <u>5%</u> | <u>0%</u> | <u>0%</u> | |
| Notes: | | | | | | | | |

- The sector shall be proportional to the size and character of the proposed development. At a minimum, the sector shall consist of one or more neighborhoods that include features such as schools, shopping areas, an integrated network of residential and collector streets bounded by arterial roads, civic uses, localized shopping, and employment opportunities. For data and analysis purposes, the sector shall be adjusted to accommodate census tracts or census block groups but shall not extend beyond important physical boundaries that may include a major arterial roadway or a wildlife <u>refuge.</u>
- Housing characteristics, (such as household family incomes &-and affordable housing stock data) for the sector shall be derived from the most current available census data. The analysis of housing and demographic data within the sector shall be in a manner and form approved by the Planning Director.

2. Pre-Application

An application for density bonus shall require the submittal of a pre-application prior to submittal of a Zoning or Building permit application for purposes of establishing a density bonus determination.

a. Contents

The pre-application shall be in a form established by the Planning Director, and made available to the public.

Sufficiency Review

The pre-application shall be subject to the provisions of Art. 2.A.1.G.3, Sufficiency Review.

Compliance

The density bonus shall not be granted until the project is found in compliance with Policy HE 1.5.h. in the Plan.

Density Determination The Planning Director or designee shall provide a written density determination letter within ten working days of determining the pre-application is sufficient. The determination shall be based on the sector analysis, size, location and development characteristics of

the project with consideration given towards affordability, accessibility, proximity to mass

(Updated 07/31/09)

transit or employment centers, compatibility, quality of design, pedestrian and vehicular circulation, open space, and resource protection. The Planning Director shall prepare a report for the applicant, DRO, ZC, or BCC, whichever is appropriate, making a determination of compliance with this chapter, consistency with the Plan and recommend approval, approval with conditions, or denial of the request.

F. Affordability Requirements

1. Sales and Rental Prices of AHP Units

All AHP units shall be offered for sale or rent at an attainable housing cost for the targeted AHP income range (60% of AMI or below). The sale and rent prices will be based on the Area Median Income (AMI), and the household income limits for PBC (West Palm Beach/Boca Raton metropolitan statistical area) as published annually by HUD and based on the annual Florida Housing Finance Corporation Multi-Family Rental Figures.

2. Master Covenant

Prior to final DRO approval, the applicant shall record in the public records of Palm Beach County a Covenant binding the entire project, in a form provided for by the County, which identifies each AHP unit. In the event the project is not subject to final DRO approval, the applicant must submit a recorded copy of the Covenant to Building Division prior to issuance of the first building permit. The Covenant shall include, but not be limited to, restrictions requiring: that all identified AHP units shall be sold, resold, or rented only to very low or low income qualified households at an attainable housing cost for the targeted income range; that these restrictions remain in effect for 25 years from the date of the certificate of occupancy of each unit; and that in the event a unit is resold before the 25-year period conclude, a new 25-year period shall take effect on the date of resale. The Covenant shall further provide monitoring and compliance requirements including but not limited those set forth below to ensure compliance with the AHP. Every deed for sale of an AHP housing unit shall incorporate by reference the controlling Covenant.

3. Monitoring and Compliance

At the time of sale, resale, or rent of any AHP unit established pursuant to this program, the seller shall provide the County Administrator, or designee, documentation sufficient to demonstrate compliance with the AHP. Such documentation shall include but not be limited to information regarding the identity and income of all occupants of the AHP unit. The owner or lessee of the AHP unit shall submit to the County Administrator, or designee, on a form provided by the County, an annual report containing information and documentation to demonstrate continued compliance with the AHP and a copy of any monitoring information provided to and received from the appropriate funding agency/source. The County may conduct site visits at reasonable times, or perform other independent investigation to verify continued compliance with the AHP.

4. Enforcement

The County may enforce the requirements of the AHP through any cause of action available at law or equity, including but not limited to seeking specific performance, injunctive relief, rescission of any unauthorized sale or lease, and tolling of the 25-year term of the AHP, or the term required by the funding agency/source if more restrictive.

6. Compatibility

The resulting development shall be compatible with surrounding residential land uses, as described herein.

H. Annual Report

The Executive Director of PZB shall submit an annual report to the BCC indicating the status of the AHP.

Section 23 Transfer of Development of Rights (TDRs) – Special Density Program

A. Purpose and Intent

The purpose of this Chapter is to provide for a TDR Program, including the establishment of a TDR Bank, to facilitate both the protection of environmentally sensitive lands, the preservation of agriculture on lands designated as AGR on the FLUA, and to promote orderly growth in PBC. This is accomplished by allowing development rights to be severed from environmentally sensitive lands and lands designated as AGR and transferred to sites where additional development can be accommodated. The TDR program is designed to redistribute population densities, or development potential, to encourage the most appropriate and efficient use of resources, services and facilities.

Further, it is the purpose and intent of this Chapter to provide an alternative to the development of environmentally sensitive lands and lands designated as AGR on the FLUA by establishing a mechanism to seek economic relief from the limitation of development imposed on these lands. TDR can mitigate inequities in the valuation of land by providing a means of compensating landowners whose property is restricted, by permitting the sale of development rights, and making landowners in more intensively developed areas pay for the right to develop beyond the existing density, by purchasing development rights.

Notes:

Underlined language indicates proposed new language.

Language crossed out indicates language proposed to be deleted.

.... (ellipses) indicates language not amended which has been omitted to save space.

(Updated 07/31/09)

The TDR Program allows a property owner to achieve a density bonus by purchasing the increase in density from the PBC TDR Bank, or from a property owner with land in a designated sending area, without going through the land use amendment process. In order to increase density, the site must meet the requirements to become a designated receiving area and follow the procedures as described in this Chapter. After development rights have been transferred from the sending area to the receiving area, an appropriate conservation easement or an agricultural conservation easement shall be attached to the sending area and recorded in the public records of PBC, restricting future development potential. [Ord. 2005 – 002] [Ord. 2008-003]

B. Authority

2

3

4 5

6 7

8

9

10

11

12 13

14

15

16 17

18

19

20

21 22

23

24 25

26 27 28

29

30

31 32

33 34

35

36

37

38

39 40

41

42

43

44 45

46

47 48

49

50

51

52

53

54 55

56

57

58 59

60

61 62

63

64

65

66

The BCC has the authority to adopt this pursuant to Article VIII, Sec. 1, Fla. Const., the PBC Charter, F.S. §125.01, et seq. and F.S. §163.3161, et seq.

C. Applicability

This Chapter shall apply to property in unincorporated PBC which is located within designated sending areas, as defined in Article 5.G.2.F, Sending Areas. Development rights may be transferred from sending areas pursuant to the procedures contained in this Chapter, to property which meets the qualifications to receive such density according to Article 5.G, Density Bonus Programs, and the standards contained herein.

The use of TDR shall be allowed in all residential zoning districts within the U/S Tier and shall be approved pursuant to this Chapter. TDR units may be utilized for all housing types. Additionally, TDR units may be converted to CLF beds subject to the provisions of Article 4.B.1.A.34, Congregate Living Facility, whereby the total approved density, including TDR units, is utilized when calculating permissible CLF occupants per Table 4.B.1.A-4, Maximum Permissible Occupancy in Type 3 Congregate Living Facilities.

D. Previous Approvals

All previously approved transfers of development rights, as long as they remain in force, shall remain valid and shall not be affected nor changed by subsequent revisions to the TDR Program.

E. Administration

1. General

Except as otherwise specified, the TDR Program shall be administered by the Executive Director of PZB.

2. Responsibilities

The Executive Director of PZB shall be responsible for:

- a. Establishing, administering and promoting PBCs TDR Program;
- b. Establishing and administering the TDR Bank;
- c. Ensuring the orderly and expeditious processing of TDR applications under this Chapter;
- d. Ensuring the contracts for sale and purchase of development rights are executed and all deeds and conservation easements are filed in the public records of PBC;
- e. Ensuring that the Property Appraisers Office is notified of all TDRs;
- f. Ensuring that the densities approved through the TDR Program are placed on the FLUA as notations following approval of the TDR receiving area; and, [Ord. 2008-003]
- g. Ensuring that the FLUA is amended by a staff initiated Site Specific Plan amendment to reflect an appropriate land use designation for land acquired by PBC whose units are placed in the TDR bank. [Ord. 2008-003]

F. Sending Areas

1. General

Sending areas represent those areas of PBC that are designated by the BCC to warrant protection. The owner of property in a designated sending area may transfer the development rights to a parcel of land in a designated receiving area, subject to the provisions of this Chapter.

2. Eligible Sending Areas

- a. Lands designated RR-20 on the FLUA;
- b. Lands designated as priority acquisition sites by the Environmentally Sensitive Lands Acquisition Selection Committee (ESLASC) or the Conservation Land Acquisition Selection Committee (CLASC) that meet the criteria listed below:
 - Rarity in PBC of native ecosystems present on the environmentally sensitive lands site;
 - Diversity of the native ecosystems present on the environmentally sensitive lands site; or
 - 3) Presence of species listed as endangered, threatened, rare or of special concern by the U.S. Fish and Wildlife Service, the Florida Fish and Wildlife Conservation Commission, the Florida Committee on Rare and Endangered Plants and Animals, or the Florida Department of Agriculture.
- c. Lands designated AGR on the FLUA;
- d. Privately owned lands designated CON on the FLUA; and
- e. Other sites determined by the BCC to be worthy of protection, provided that the sites:
 - 1) Further the purpose of the TDR Program in keeping with the criteria listed above; or

Notes:

Underlined language indicates proposed new language.

Language crossed out indicates language proposed to be deleted.

.... (ellipses) indicates language not amended which has been omitted to save space.

(Updated 07/31/09)

2) Further other PBC Goals, Objectives, and Policies. At such a time that the BCC determines that a parcel of land is environmentally sensitive, or preservation of the site is in the public interest, the parcel is eligible to become a sending area. The site shall be designated by resolution of the BCC.

3. Overlap in Sending Areas

In such cases where a parcel of land is both a priority acquisition site and designated RR-20 or AGR on the FLUA, all provisions in this Chapter pertaining to the priority acquisition sites shall prevail.

4. Transfer Rate

 The owner of land which is designated as a sending area may elect to transfer development rights as provided in this Chapter. Development rights may be transferred from sending areas according to the following schedule. For the purposes of this Subsection, acres means gross acreage.

- a. Development rights may be transferred from property designated RR-20 on the FLUA at the rate of one development right per five acres. The minimum land area eligible for the TDR as a sending area shall be ten acres.
- b. Development rights may be transferred from property designated AGR on the FLUA at the rate of one development right per one acre. The minimum land area eligible for the transfer of development rights as a sending area shall be 20 acres unless the sending area parcel is located adjacent to other preserved properties, in which case the minimum land area shall be five acres.
- c. Development rights may be transferred from priority acquisitions sites (both residential and non-residential) located outside of the U/S Tier at a transfer rate of one development right per five acres. The minimum land area eligible for the TDR as a sending area shall be five acres.
- d. Development rights may be transferred from privately owned lands designated CON on the FLUA at a rate of one development right per ten acres. The minimum land area eligible for the transfer of development rights as a sending area shall be ten acres.
- e. Development rights may be transferred from all environmentally sensitive sites described in Article 5.G.2.F.2, Eligible Sending Areas, at a rate which equals the maximum density permitted by the future land use designation for the property. The minimum land area eligible for the transfer of development rights as a sending area shall be determined by the BCC, upon a recommendation from PZB and ERM.

5. Computation of Development Rights

The number of development rights assigned to a sending area parcel of land shall be determined by the Executive Director of PZB pursuant to Article 5.G.2.F.2, Eligible Sending Areas, and Article 5.G.2.I, TDR: Sending Area Procedure, as calculated below:

- a. All development rights shall be in whole numbers, no fractions shall be permitted. Any fractional residential unit that may occur during calculations shall be converted upward, if one-half or more of a whole unit, or downward, if less than one-half of a whole unit, to the nearest whole unit.
- b. The amount of development rights assigned to a sending area parcel shall be reduced by one dwelling unit for every conforming residential structure situated on the property at the time of approval.

6. Restriction on Future Use

Upon BCC or DRO approval of the TDR transfer, a conservation easement or agricultural conservation easement shall be recorded in the public records of PBC. The BCC or DRO shall determine which easement is appropriate for the sending area as part of the approval of the TDR transfer. Prior to recordation of the easement, a legally enforceable maintenance plan providing for perpetual maintenance of the sending area shall be established by the property owner and approved by ERM. No further development permit or development order for the designated receiving area shall be issued by PBC until the applicable easement is recorded in the public records of PBC. The easement shall restrict the use of the sending area in perpetuity. In particular, a conservation easement shall require that the sending area be maintained in its natural state while an agricultural conservation easement shall restrict the use of the sending area to bona fide agriculture, fallow land, or uses permitted in the Conservation Water Resources Area (WRA) future land use category; all other development rights of the subject property shall be considered transferred in perpetuity.

7. Existing Uses

Conforming residential dwelling units which existed prior to making application to transfer development rights shall be permitted to remain as legal conforming uses. All other existing uses on the sending area shall cease.

8. Remaining Land Area

If all of the development rights assigned to a sending area are not transferred off the site, the remaining land, if proposed for development, shall be developed in accordance with this Code and in a manner which is compatible with the surrounding area. This provision shall not

Notes:

<u>Underlined language</u> indicates proposed new language.

Language crossed out indicates language proposed to be deleted.

.... (ellipses) indicates language not amended which has been omitted to save space.

(Updated 07/31/09)

apply to sending areas designated AGR on the FLUA; these parcels are required to transfer all development rights off the site.

If the owner of land in a sending area only transfers a portion of the development rights available for the property, PBC, upon a recommendation from PZB and ERM, reserves the right to determine which portion of the land is subject to the applicable conservation easement. The intent is to link environmentally sensitive land, to link agricultural land, and to link open space areas, when feasible, and allow compatible development to occur on the remainder of such sites.

G. Transfer of Development Rights (TDRs) Bank

1. General

2

3

4

5

6

7

8

9

10

11

12

13

14

15

16

17 18

19

20

21 22

23

24 25 26

27

28 29

30

31

32

33 34

35 36

37

38

39 40

41

42

43

44

45

46 47

48

49

50

51 52

53

54

55

56

57 58

59

60

61 62

63

64 65

66 67 The purpose of this Chapter is to authorize the establishment of a TDR Bank. The TDR Bank is hereby created in order to, among other things, facilitate the purchase and transfer of development rights as hereinafter provided and maintain an inventory of those development rights purchased by PBC.

2. Establishment of Development Rights for the Bank

Development rights for the TDR Bank shall be generated from environmentally sensitive lands purchased by PBC, including the priority acquisition sites meeting the criteria in Article 5.G.2.F.2, Eligible Sending Areas, through August 30, 1999. Priority acquisition sites in the unincorporated area of PBC which are not purchased as part of the acquisition program shall maintain the opportunity to transfer development rights on the private market. The TDR Bank shall be maintained by the Executive Director of PZB and shall be reviewed in accordance with the FLUE of the Plan to determine the need for additional units.

Development rights in the TDR Bank generated under the TDR Program shall remain in the TDR Bank until sold by PBC, the TDR Bank is dissolved, or the units are otherwise disposed of

3. Transfer Rate From the Purchase of Environmentally Sensitive Lands

a. Land Purchased Inside the U/S Tier

The number of development rights within the bank shall equal the maximum density allowed by the FLU designation as established by the applicable PBC or municipal Comprehensive Plan.

b. Land Purchased Outside the US Tier

The number of development rights severed, or generated for the bank, shall equal the TDR transfer rate established in Article 5.G.2.F, Sending Areas.

4. The Application, Sale, and Value of Development Rights

PBC may sell development rights to property owners who meet the receiving area criteria pursuant to this Chapter.

- a. A property owner seeking an increase in density must apply to become a receiving area and submit a draft Contract for Sale and Purchase of Development Rights as part of the application described in Article 5.G.2.J, TDR: Receiving Area Procedure.
- b. The value and price of a development right shall be set by the BCC. The BCC may utilize the following to set the price:
 - 1) The current market value; or
 - 2) A recommendation from the LUAB and the Planning Division. The BCC may discount the price of development right as provided in the Plan; or
 - 3) TDR applications not subject to approval by the BCC requesting TDR units from PBC's TDR Bank shall utilize the price set by the BCC.

5. Annual Report

The Executive Director of PZB shall present an annual report to the BCC which outlines the number of development rights currently in the bank; the number of rights available for sale; the number of rights sold during the year; the purchase price per development right; recommendations for improving the TDR Program; and any other information deemed relevant.

<u>56</u>. Revenue from the Sale of TDRs

The revenue generated from the sale of development rights from the TDR Bank shall be allocated to the Natural Areas Fund administered by ERM for acquisition and management of environmentally sensitive lands and wetlands.

H. TDR Receiving Areas

Development rights shall only be transferred to those parcels which meet the qualifications for designation as receiving areas.

1. Eligible Receiving Areas

- a. PDDs and TDDs. The total density of the project, including the TDR units, shall be utilized for calculating the minimum PDD or TDD acreage threshold; and
- b. Residential Subdivisions which are not within a PDD or TDD.

2. Qualify as a Receiving Area

- a. Be located within the U/S Tier; [Ord. 2004-040] [Ord. 2008-003]
- b. Be compatible with surrounding land uses and consistent with the Plan;
- c. Meet all concurrency requirements;

Notes:

<u>Underlined language</u> indicates proposed new language.

Language crossed out indicates language proposed to be deleted.

.... (ellipses) indicates language not amended which has been omitted to save space.

15

16

17

18

19

32 33

50 51

AFFORDABLE HOUSING PROGRAM SUMMARY OF AMENDMENTS

(Updated 07/31/09)

- d. Meet all requirements as outlined in this Code; and
- Be compatible with adjacent Environmentally Sensitive Lands.

3. Compatibility with Adjacent Environmentally Sensitive Lands

A receiving area shall not degrade adjacent environmentally sensitive lands. Receiving areas, therefore, shall reduce the intensity/density of that portion of the development which is contiguous to any regionally significant natural resource as defined by the Treasure Coast Regional Planning Council, environmentally sensitive land as defined by the ESLASC or CLASC, or sites designated as preserve areas according to Article 14.C, Vegetation Preservation and Protection, so that the development is compatible with, and does not negatively impact the environmentally sensitive area, by providing a buffer zone of native vegetation according to the following table.

Table 5.G.2.H-21 - Required Buffer Zone

| Density of Adjacent Pod/ Development Area | Required Buffer Zone of Native Vegetation |
|--|---|
| Net density less than or equal to three units per acre | 50 foot buffer |
| Net density greater than three and less than or equal to five units per acre | 100 foot buffer |
| Net density greater than five units per acre | 200 foot buffer |

4. Applicability TDR Increased Buffer and Setbacks for LR-1, LR-2 and LR-3PDD

The perimeter buffer and building setbacks for a TDR receiving area in a PDD with a LR-1, LR-2 or LR-3 FLU designation shall be upgraded where ZLL, TH, MFD or SFD using RS PDRs are located within 125 feet of any SFD with a lot size of 14,000 feet or greater, or any vacant parcels with a LR-1, LR-2 or LR-3 FLU designation. [Ord. 2008-037]

Increased Buffer Widths

Where applicable, the perimeter buffer shall be increased by 15 feet for projects having ZLL or SFD units, and 20 feet for TH and MFD units. [Ord. 2008-037]

Upgraded Landscaping

Where an increased buffer width is required, an additional native palm or tree shall be provided for each 30 linear feet, with a maximum spacing of 90 feet between clusters. [Ord. 2005 - 002] [Ord. 2008-037]

Increased Setbacks

Where applicable, when a development has a more intense housing classification, an additional ten-foot rear setback shall be required. For the purposes of this Section, housing classification shall be ordered from least intense to most intense, as indicated in Table 5.G.2.H-23, Housing Classification. [Ord. 2005 - 002] [Ord. 2008-037]

Table 5.G.2.H-23 - Housing Classification

| Housing Type gle-family residential (RT PDRs); or o lot line homes. | | | | | | |
|---|--|--|--|--|--|--|
| o lot line homes. | | | | | | |
| | | | | | | |
| | | | | | | |
| gle family residential (RS PDRs): | | | | | | |
| bile homes; | | | | | | |
| vnhouses; or | | | | | | |
| ti-family. | | | | | | |
| e II or III Congregate Living Facilities. | | | | | | |
| [Ord. 2005 – 002] [Ord. 2008-037] | | | | | | |
| | | | | | | |

5. Prohibitions

Under no circumstances shall a receiving area contain a sending area as defined in Article 5.G.2.F.2, Eligible Sending Areas. This shall not apply if the project is providing all of the units at prices attainable by persons making between 30%-120% of AMI. The County shall establish the actual prices for each unit and each unit shall be deed restricted consistent with Art. 5.G.1.G, Affordability Requirements. [Ord. 2008-003]

TDR Density Bonus Limitations

1. WHP 50 Percent Requirement

In accordance with FLUE Policy 2.6-a.5 of the Plan, 50 percent of all TDR density bonus units shall be provided as WHP units. These units shall be constructed on site; comply with the affordability range requirements of Table 5.G.1.B, Workforce Housing Program and Art. 5.G.1.G, Affordability Requirements; and, Art. 5.G.1.C, Design Requirements. The project shall only be eligible to apply for the following WHP incentives: Art. 5.G.1.D.2, TPS Mitigation; Art. 5.G.1.D.3, Expedited Review; and, Art. 5.G.1.D.4, Density Bonus Development Options. [Ord. 2008-003]

AHP 100 Percent Requirement

When using the voluntary AHP, all TDR density bonus units shall be provided as AHP units. These AHP units shall be constructed on site; comply with the affordability range requirements of Table 5.G.2.B, Affordable Housing Program and Art. 5.G.2.F, Affordability

Notes:

<u>Underlined language</u> indicates proposed new language.

Language crossed out indicates language proposed to be deleted.

.... (ellipses) indicates language not amended which has been omitted to save space.

(Updated 07/31/09)

Requirements; and, Art. 5.G.2.C, Design Requirements. The project shall only be eligible to apply for the following AHP incentives: Art. 5.G.2.D.2, TPS Mitigation; Art. 5.G.2.D.3, Expedited Review; and, Art. 5.G.2.D.4, Density Bonus Development Options.

3. WHP and AHP Units

Consideration may be given to developments requesting both WHP and AHP units within the proposal. In this instance, the Planning Director or designee will determine which program's (WHP or AHP) density bonus criteria will be utilized based on the programmatic requirements imposed by a governmental agency providing affordable housing funding or another entity with programmatic requirements (e.g., Habitat for Humanity or a Community Land Trust).

. Permitted Density Ranges

The maximum number of development rights which may be transferred to the receiving parcel shall be determined in accordance with Article 5.G.2.H, Receiving Areas, Article 5.G.2.J, TDR: Receiving Area Procedure, and the following: [Ord. 2008-003]

a. Standard Density Bonus

Approved receiving areas may receive a bonus density as follows: [Ord. 2008-003]

- 1) Receiving areas in the U/S Tier west of Florida's Turnpike: up to two du/acre; or, [Ord. 2008-003]
- 2) Receiving areas in the U/S Tier east of the Florida Turnpike, but not in a Countywide Community Revitalization Team (CCRT) relation and relation and relation and Infill Overlay area: up to three du/acre; or, [Ord. 2008-003]
- Receiving areas in the <u>a</u> Revitalization and Redevelopment and Infill Overlay: up to four du/acre. [Ord. 2008-003]
- 4) The bonus density may be less than the total bonus density indicated in 1, 2 and 3 above when an additional WHP or AHP density bonus has also been utilized. (See item d. below)

b. Additional Density Bonus

Receiving areas meeting one or both of the following criteria shall be eligible for an additional one du/acre density bonus above the aforementioned density bonus ranges. [Ord. 2008-003]

- Receiving areas within ¼ mile radius of a public park excluding golf courses), community commercial facility or mass transit facility within the U/S Tier; and [Ord. 2008-003]
- Receiving areas within ¼ mile radius of a regional commercial facility or a major industrial facility within the U/S Tier. [Ord. 2008-003]

In order to be eligible for the additional one du/acre density bonus, at least 25 percent of the receiving area must be located within the required radius. The density bonus shall apply to the entire receiving area. [Ord. 2008-003]

c. LR-1, 2 and 3 FLU Density Limitation

To mitigate any potential adverse impacts in low-density residential neighborhoods (as determined by residential FLU designation), the maximum TDR density bonus in the LR-1, LR-2 and LR-3 FLU designations shall not exceed 100 percent of the standard or maximum density, exclusive of any other density bonus allowed on the subject site. Exceptions shall be permitted for any project that is located in the URA or entirely surrounded by one or more of the following: **[Ord. 2008-037]**

- 1) Parcels with an MR-5 or higher FLU designation; or [Ord. 2008-037]
- 2) Parcels with a non-residential FLU designation or use; or [Ord. 2008-037]
- 3) Open space 100 feet in width or greater; or [Ord. 2008-037]
- 4) A major street. [Ord. 2008-037]
- d. A development's WHP or AHP density bonus increase will be given consideration when assigning the number of TDR units recommended to the development. Other factors to be considered include: the location of the proposed development and it's relationship to the study area; the housing type(s) proposed; if the development site is located within ½ mile radius of a public park (neighborhood or regional park, not a golf course); civic uses (schools/libraries); a mass transit facility; child care facilities; medical facilities; a super market; a community commercial facility; employment opportunities; and within ½ mile radius of social services; a regional commercial facility; an industrial facility; additional civic uses and employment opportunities.

J. TDR: Sending Area Procedure

1. Sending Parcel Application

The property owner of lands which are designated sending areas as defined under Article 5.G.2.F.2, Eligible Sending Areas, must make application to PZB for an administrative determination in order to be formally designated as a sending area. The purpose of this administrative determination is to ascertain the exact number of development rights the property owner is entitled to. The application shall include, at a minimum:

- a. Proof of ownership;
- b. A legal description of the property; and,

Notes:

Underlined language indicates proposed new language.

Language crossed out indicates language proposed to be deleted.

.... (ellipses) indicates language not amended which has been omitted to save space.

(Updated 07/31/09)

c. Contract, or option, for the purchase and sale of development rights (unless requesting a TDR Certificate, as outlined in Article 5.G.2.I.6, Development Rights Certificates. The application shall be submitted to the Executive Director of PZB. Applications for a sending area designation may be accepted for review and processing at any time.

2. Review Process

a. Environmentally Sensitive Lands and Lands Designated RR-20 or CON on the ${\sf FLUA}$

Prior to the first scheduled DRO meeting to consider the TDR application, the Executive Director of PZB shall review the sending area application and make a determination regarding the number of units associated with the parcel. As part of review of the application, the Executive Director of PZB shall notify ERM of the application and request that a site check be conducted.

ERM shall complete a site check to ensure that the site has not been altered and the site meets the criteria provided in Article 5.G.2.F.2, Eligible Sending Areas, ERM shall complete a written recommendation to the Executive Director of PZB regarding the site.

b. Land Designated AGR on the FLUA

Prior to the first scheduled DRO meeting to consider the TDR application, the Executive Director of PZB shall review the sending area application and make a determination regarding the number of units associated with the parcel. As part of review of the application, the Executive Director of PZB shall complete a site check to ensure that the site is suitable for bona fide agricultural or other open space purposes consistent with the AGR provisions in the Plan.

Sending area applications which are not submitted in conjunction with a receiving area application shall be reviewed and acted upon within 25 days.

3. Written Determination

The property owner shall receive a written determination from the Executive Director of PZB indicating how many development rights can be transferred from the property. The number of development rights for the site shall be documented and be kept on file in the PZB Department.

The written document shall be valid for a period of 12 months. If any modifications or alterations are made to the property during the 12 month period, the property owner shall not be permitted to participate in the TDR Program.

4. Easement Agreement/Restriction

Prior to site plan certification, the applicable conservation easement, in a form and content acceptable to the County Attorney shall be recorded in the public records of PBC. The easement shall restrict future use of the land consistent with the requirements in Article 5.G.2.F.6, Restriction on Future Use. Prior to recordation of the easement, a legally enforceable Maintenance Plan providing for perpetual maintenance of the sending area shall be established by the property owner and approved by ERM.

5. Re-Submittal of Application

The owner of a sending parcel may re-apply until all development rights have been severed from the property.

6. Development Rights Certificates

Environmentally sensitive lands and lands designated as CON or RR-20 on the FLUA must be deeded to, and accepted by PBC, subject to the discretion of the BCC, before the Certificate can be issued. Environmentally sensitive lands and lands designated as CON or RR-20 on the FLUA deeded to, and accepted by PBC, shall be managed by PBC or its designee. AGR lands shall be managed by the property owner in perpetuity as provided in the Maintenance Plan.

a. Eligibility

Development Rights Certificates shall only be issued to property owners of ESL or RR-20 land that deed without compensation environmentally sensitive land to PBC or property owners of AGR land that record an agricultural conservation easement, and follow the procedures in this Chapter. The development rights certificate shall require that restrictions be placed on the sending area prior to the sale of those development rights. A minimum transfer of five acres is required.

b. Issuance of the Certificate

Upon completion of the application process, and recordation of the deed transferring ownership of the property to PBC, or recordation of the agricultural conservation easement and approval by ERM of a legally enforceable maintenance plan providing for perpetual maintenance of the sending area, the property owner shall be issued a Development Rights Certificate. The Certificate shall indicate the exact number of development rights which can be sold, transferred, or traded, by the holder of such Certificate. The Certificate shall remain in effect until applied to a TDR receiving area in accordance with provisions of this Chapter.

Notes:

<u>Underlined language</u> indicates proposed new language.

Language crossed out indicates language proposed to be deleted.

.... (ellipses) indicates language not amended which has been omitted to save space.

(Updated 07/31/09)

c. Unused Certificates

A property owner of AGR land, with an agricultural conservation easement recorded, may reassociate development rights to the original sending parcel provided that no development rights have been sold. A written request to reassociate the development rights shall be submitted to the Executive Director of PZB along with proof of ownership and a legal description of the property. Prior to approval of a request to the reassociate development rights, the applicant must petition and receive BCC approval to release the easement recorded against the sending area parcel.

7. Limitations

 The amount of development rights assigned to a sending area parcel, or indicated on a certificate, shall be reduced by one for every conforming residential structure situated on the property at the time of application.

K. TDR: Receiving Area Procedure

1. General

Receiving areas shall be approved concurrent with issuance of a Development Order for a PDD, TDD or a residential subdivision, except for the SCO PIPD, which shall be approved by the DRO. The following procedures shall be followed in order to become a receiving area to obtain the density bonus. [Ord. 2005 – 002]

2. Preapplication Conference

Prior to submittal of an application requesting a receiving area density bonus, the applicant must attend a preapplication conference with the appropriate PZB staff, pursuant to Article 2.A, General, to review the proposed development, and the requirements and procedures of the TDR Program.

3. Review Process

The review process for TDR applications is based upon the density and type of residential development proposed.

- a. The transfer of two units per acre or less to a residential subdivision is reviewed by the DRO and shall be subject to the provisions of Article 2.D.1.C, Review Procedures, except as provided below. Parcels which meet the minimum acreage thresholds for a PDDs or TDD shall not utilize this Chapter option;
- b. The transfer of more than two units per acre to a residential subdivision is reviewed as a Class A conditional use and shall be subject to the provisions of Article 2.B, Public Hearing Procedures, except as provided below. Parcels which meet the minimum acreage thresholds for a PDDs or TDD are allowed to utilize the option contained in this paragraph, provided the parcel meets the PDDs PDRs contained in Article 3.E, Planned Development Districts (PDDS), or contained in Article 3.F, Traditional Development Districts (TDDS):
- c. The transfer of any density to a planned development is reviewed as a requested use and shall be subject to the provisions of Art. 3.E, Planned Development Districts (PDDs), except for SCO PIPD, which shall be approved by the DRO. A general application by a property owner for receiving area status and a density bonus shall be accepted for review and processing pursuant to Art. 2, Development Review Process. [Ord. 2005 002]
- d. BCC approval is required for any project that is requesting a combined density increase/transfer through the WHP and TDR programs that exceeds two units per acre. [Ord. 2005-041]

4. Contents of Application

In conjunction with the general application for a residential subdivision, a rezoning to a PDD or TDD, or an amendment to a previously approved PDD, TDD or residential subdivision submitted to the Zoning Division pursuant to Article 2, Development Review Process, or Article 2.D.1, Development Review Officer, as applicable, an applicant for receiving area status and a density bonus must submit a supplemental TDR Application.

The application shall be submitted in a form established by the Executive Director of PZB and made available to the public. A site plan which shows the location of roadways, parking areas, buffer areas, recreation and open space areas, and building areas shall be a part of the application. Additionally, the applicant shall include typical building footprints and elevations as a part of the application.

5. Standards

In addition to fulfilling the requirements of Article 5.G.2.H, Receiving Areas, to qualify as a receiving area and be eligible for an increase in density, all applications requesting receiving area designation shall comply with these standards:

- a. The transfer of development rights is by deed, and the deed shall be recorded before final site plan approval;
- b. The transfer is to a parcel of land which meets all the requirements of this Code and within which the transferred densities have been included and amended;
- The proposed development meets all concurrency requirements at the level of impact calculated to include the TDR density;

Notes:

Underlined language indicates proposed new language.

Language crossed out indicates language proposed to be deleted.

.... (ellipses) indicates language not amended which has been omitted to save space.

(Updated 07/31/09)

| d. | If the transfer is between two private parties, at the time the transfer is approved, the |
|----|--|
| | sending area from which the transfer will occur shall be subject to a conservation |
| | easement and shall be identified on the Zoning Map. Pending recording of the |
| | conservation easement, no development approvals or development permits will be issued |
| | for the sending area or receiving area; |
| e. | If the transfer of rights is from the PBC TDR Bank, all rights have been accounted for and |

- If the transfer of rights is from the PBC TDR Bank, all rights have been accounted for and there are enough development rights in the bank to cover the project;
- f. The proposed development and density are compatible with the surrounding area and land use: and
- g. The proposed development and density do not negatively impact adjacent environmentally sensitive lands.

6. Contract for Sale and Purchase of Development Rights

A contract for sale and purchase of development rights, an escrow agreement and a deed of TDR shall be required as part of the approval of a TDR transfer. The contract shall be recorded prior to certification of the site plan for a TDR receiving area. Prior to issuance of the first building permit, the funds from the escrow agreement shall be released to PBC or evidence of payment to a private party

shall be provided, the deed shall be recorded and a copy of the recorded deed shall be provided to PZB. Building permits for sales models and/or temporary real estate sales and management offices permitted pursuant to this Code shall be exempted from this requirement regarding the release of escrow funds.

L. Notification to Property Appraisers Office

Upon recordation of the deed of transfer, the Executive Director of PZB shall notify, within 20 days, the Property Appraiser's Office in writing that development rights have been transferred from the sending area or TDR Bank to the receiving area in perpetuity.

M. County Initiated Land Use Amendment

Following recording of the deed, the Planning Division, upon direction from the BCC, shall initiate a Site Specific Plan Amendment to designate the property with a CON designation or place a notation which reflects the use of the property as an Agricultural Reserve Preservation Area (AGR/P). Densities obtained through the TDR Program shall be placed on the FLUA as notations following approval of the TDR receiving area.

N. Overall Accounting System for TDR Density

PZB shall maintain an overall accounting system for monitoring density availability and density transfers in the TDR Program. The accounting system shall include both private development rights and development rights in PBC's TDR Bank.

Density needed for the TDR Program may be derived from different sources including, but not limited to:

1. Density Reduction

Approved Site Specific Plan Amendments since 1990 which resulted in a density reduction; and.

2. PUD Unused Density

At such a time that the TDR Program, any subsequent density bonus programs, or amendments to the Plan requesting an increase in density, deplete the number of units available from previous amendments, PZB shall begin to monitor the PUD units which have been approved through the zoning process, but which have remained unused. The later units may at that time be considered as a source for density for the TDR Program.

Section 34 Property Development Regulations (PDRs) for Density Bonus Program Development

A. Purpose and Intent

The purpose and intent of this Chapter is to provide flexibility from traditional PDRs in order to provide greater opportunity for cost effective development for housing approved in conjunction with a density bonus program. The regulations represent the minimum regulations acceptable without compromising minimum health and safety standards.

B. Applicability

The provisions of this Chapter may be applied to all residential development which receives a density bonus for workforce housing, as defined in the Plan.

C. Threshold

100 percent of the units subject to the density bonus, or a minimum of 50 percent of the total number of units in the project, whichever is greater, shall be set aside for workforce housing in accordance with the applicable density bonus program in the Plan.

1. Lot Dimensions

The lot dimensions in all residential districts for all housing types may be reduced by 20 percent.

2. Building Intensity

Notes:

<u>Underlined language</u> indicates proposed new language.

Language crossed out indicates language proposed to be deleted.

.... (ellipses) indicates language not amended which has been omitted to save space.

EXHIBIT P

AFFORDABLE HOUSING PROGRAM SUMMARY OF AMENDMENTS

(Updated 07/31/09)

The maximum building coverage and floor area ratio for all residential districts for all housing types may be increased by 20 percent.

3. Setbacks

The minimum building setbacks/separations for all residential districts for all housing types may be reduced by 20 percent, except for the front setback in the RS and RM districts, which may be reduced by 40 percent.

[Renumber accordingly]

U:\Zoning\CODEREV\2009\BCC Hearings\2009-01 Round\1 RPA 8-27\Exhibit P - Affordable Housing Program.docx

Notes:

<u>Underlined language</u> indicates proposed new language.

Language crossed out indicates language proposed to be deleted.

.... (ellipses) indicates language not amended which has been omitted to save space.



CRIME-RELATED SECONDARY EFFECTS OF SEXUALLY-ORIENTED BUSINESSES

REPORT TO THE COUNTY ATTORNEY
PALM BEACH COUNTY, FLORIDA

Valerie Jenness, Ph.D.*
Richard McCleary, Ph.D.
James W. Meeker, JD, Ph.D.

August 15, 2007

* Alphabetical authorship. Figures and tables in this report are color-coded and must be reproduced in color.

Introduction

| 1. | THE SECONDARY EFFECTS DOCTRINE | | | | | | | | | |
|----|--|---|----|--|--|--|--|--|--|--|
| | 1.1 | Young v. American Mini-Theatres | 3 | | | | | | | |
| | 1.2 | CITY OF RENTON V. PLAYTIME THEATRES, INC. | ۷ | | | | | | | |
| | 1.3 | CITY OF LOS ANGELES V. ALAMEDA BOOKS, INC. | 5 | | | | | | | |
| | 1.4 | THE POST-ALAMEDA BOOKS CASE LAW | 7 | | | | | | | |
| 2. | THE CRIMINOLOGICAL THEORY OF SECONDARY EFFECTS | | | | | | | | | |
| | 2.1 | 2.1 THE THEORETICAL ROLE OF SUBCLASSES | | | | | | | | |
| | 2.2 | THE THEORETICAL ROLE OF ALCOHOL | 14 | | | | | | | |
| | 2.3 | THE THEORY OF MITIGATION EFFECTS | 15 | | | | | | | |
| | 2.4 | DIURNAL RISK CYCLES | 16 | | | | | | | |
| | 2.5 | CONCLUDING REMARKS ON CRIMINOLOGICAL THEORY | 17 | | | | | | | |
| 3. | SECO | NDARY EFFECT STUDIES CORROBORATE THEORY | 18 | | | | | | | |
| | 3.1 | SOB-control contrasts: Phoenix, 1979 | 19 | | | | | | | |
| | 3.2 | Before-after contrasts: Garden Grove, 1991 | 20 | | | | | | | |
| | 3.3 | ADULT CABARETS | 22 | | | | | | | |
| | 3.3.1 | Greensboro, NC (2003) | 22 | | | | | | | |
| | 3.3.2 | DAYTONA BEACH, FL (2004) | 24 | | | | | | | |
| | 3.4 | PEEP SHOWS | 27 | | | | | | | |
| | 3.4.1 | CENTRALIA, WA (2003) | 28 | | | | | | | |
| | 3.4.2 | SAN DIEGO, CA (2002) | 28 | | | | | | | |
| | 3.5 | OFF-SITE SOBS | 30 | | | | | | | |
| | 3.6 | CONCLUDING REMARKS: THE FISHER REPORT | 32 | | | | | | | |
| 4. | Тне Р | PALM BEACH COUNTY DATA | 35 | | | | | | | |
| | 4.1 | THE STATISTICAL MODEL | 39 | | | | | | | |
| | 4.2 | THE POISSON DENSITY FUNCTION | 40 | | | | | | | |
| | 4.3 | RISK VS. DISTANCE FROM THE POINT-SOURCE | 43 | | | | | | | |
| | 4.4 | THE POISSON REGRESSION MODEL | 44 | | | | | | | |
| | 4.5 | ANALYTIC RESULTS | 45 | | | | | | | |
| | 46 | CONCLUDING REMARKS: THE DANNER REPORT | 48 | | | | | | | |

| DAT | A, REFERENCES, AND AUTHORITIES | 51 |
|--|--|--|
| 5.1 | SITE VISITS | 51 |
| 5.2 | CRIME DATA | 51 |
| 5.3 | METHODOLOGICAL AND STATISTICAL AUTHORITIES | 51 |
| 5.4 | CRIMINOLOGICAL AUTHORITIES | 53 |
| 5.5 | ALCOHOL-EROTICA AUTHORITIES | 55 |
| 5.6 | SECONDARY EFFECT STUDIES | 55 |
| 5.7 | OTHER MISCELLANEOUS REPORTS | 57 |
| 5.8 | SUPREME COURT CASES CITED | 58 |
| 5.9 | CIRCUIT COURT CASES CITED | 59 |
| APP | ENDICES | |
| 1. | Stata 9.2 Output | 60 |
| 2. | Crime Definitions | 62 |
| 3. | "Matching" errors always favor the plaintiff | 64 |
| | LES AND FIGURES undary Effect Studies Relied on by Legislatures | 18 |
| Secondary Effects in Phoenix, AZ | | 19 |
| Secondary Effects in Garden Grove, CA | | 21 |
| Results of the 2003 Greensboro Study | | 24 |
| Results of the 2004 Daytona Beach Study | | 26 |
| UCR "Serious" Crime, Centralia, WA | | 28 |
| 911 Calls in San Diego | | 30 |
| Crime Incidents Before and After the Opening of an SOB | | 32 |
| SOB and Control Sites | | 36 |
| Paln | | |
| Palm Beach County Risk-Distance Functions, <i>Property Crime</i> | | 37 |
| Palm Beach County Risk-Distance Functions, <i>Personal Crime</i> | | 37 37 |
| Paln | Beach County Risk-Distance Functions, <i>Total Crime</i> Beach County Risk-Distance Functions, <i>Property Crime</i> | |
| | Beach County Risk-Distance Functions, <i>Total Crime</i> Beach County Risk-Distance Functions, <i>Property Crime</i> | 37 |
| Paln | Beach County Risk-Distance Functions, <i>Total Crime</i> Beach County Risk-Distance Functions, <i>Property Crime</i> Beach County Risk-Distance Functions, <i>Personal Crime</i> | 37 38 |
| Palm UCF | Beach County Risk-Distance Functions, <i>Total Crime</i> Beach County Risk-Distance Functions, <i>Property Crime</i> Beach County Risk-Distance Functions, <i>Personal Crime</i> Beach County Risk-Distance Functions, <i>All Other Crime</i> | 37 38 38 |
| Palm UCR Simi | Beach County Risk-Distance Functions, <i>Total Crime</i> Beach County Risk-Distance Functions, <i>Property Crime</i> Beach County Risk-Distance Functions, <i>Personal Crime</i> Beach County Risk-Distance Functions, <i>All Other Crime</i> Robberies for Two Florida Counties, Year 2000 | 37 38 38 39 |
| Palm UCF Simu Cone | Beach County Risk-Distance Functions, <i>Total Crime</i> Beach County Risk-Distance Functions, <i>Property Crime</i> Beach County Risk-Distance Functions, <i>Personal Crime</i> Beach County Risk-Distance Functions, <i>All Other Crime</i> Robberies for Two Florida Counties, Year 2000 Blated Spatial Distributions of 48 Crimes | 37 38 38 39 42 |
| Palm UCF Simu Cone Pois | Beach County Risk-Distance Functions, <i>Total Crime</i> Beach County Risk-Distance Functions, <i>Property Crime</i> Beach County Risk-Distance Functions, <i>Personal Crime</i> Beach County Risk-Distance Functions, <i>All Other Crime</i> Robberies for Two Florida Counties, Year 2000 Blated Spatial Distributions of 48 Crimes Centric Parcels Centered on a Point-Source | 37 38 38 39 42 43 |
| Palm UCF Simu Cone Pois Pois | a Beach County Risk-Distance Functions, <i>Total Crime</i> a Beach County Risk-Distance Functions, <i>Property Crime</i> a Beach County Risk-Distance Functions, <i>Personal Crime</i> a Beach County Risk-Distance Functions, <i>All Other Crime</i> a Robberies for Two Florida Counties, Year 2000 alated Spatial Distributions of 48 Crimes centric Parcels Centered on a Point-Source son Regression Parameter Estimates: Total Crime | 37 38 38 39 42 43 46 |

Introduction

The Palm Beach County Attorney has retained us to collect and analyze data relating to the crime-related secondary effects of sexually-oriented businesses (hereafter, "SOBs") in Palm Beach County; and to formulate and express opinions on secondary effects issues raised in *Palm Beach County v. Casablanca East.*¹ Our expertise as statisticians and criminologists, coupled with our prior research on crime-related secondary effects of SOBs and our analyses of Palm Beach County crime data, lead to three general opinions:

Opinion 1: The criminological theory of ambient crime risk known as the "routine activity theory" predicts that SOBs will have large, significant crime-related secondary effects. This effect is predicted because SOBs draw patrons from wide catchment areas. Because they are disproportionately male, open to vice overtures, and reluctant to report victimization to the police, SOB patrons are perceived as "soft" targets. High densities of "soft" targets attract predatory criminals to SOB sites, including vice purveyors who dabble in crime and criminals who pose as vice purveyors in order to lure or lull potential victims.

Opinion 2: Over the last thirty years, crime-related secondary effect studies have used a range of quasi-experimental designs to demonstrate that SOBs have large, significant crime-related secondary effects.

Opinion 3: Given that well-established criminological theory predicts that SOBs will have crime-related secondary effects, and given that the theoretical prediction has been consistently confirmed by the empirical literature, it is a *scientific fact* that SOBs pose ambient crime risks.

In addition to these three general opinions, we have several opinions that are specific to Palm Beach County and this lawsuit.

An expert report submitted by Dr. Randy D. Fisher expresses opinions that contradict our three general opinions.² Dr. Fisher argues, first, that criminological theory does *not* predict that SOBs will have crime-related secondary effects. Even if this were the case, however, in Dr. Fisher's opinion, the consistent empirical finding of the literature is a spurious methodological artifact; more rigorous studies conducted by Dr. Fisher and his colleagues find no secondary effects whatsoever. Therefore, we disagree with each of Dr. Fisher's contradictory opinions.

Opinion 4: Dr. Fisher's critique of the secondary effects literature relies on an

¹ Case no. CA-02-03813 AF, Circuit Court, 15th Judicial Circuit, Palm Beach County.

² Randy D. Fisher, Ph.D. *Do adult businesses have adverse effects on the communities that surround them? An empirical and historical analysis of the the concept of "Adverse Secondary Effects."* Hereafter, we refer to this undated report as "the Fisher Report."

idiosyncratic methodological canon that has been rejected by the social science community and the courts. Judged by conventional methodological criteria, the secondary effect studies relied on by Palm Beach County are a sufficient factual predicate for its SOB ordinances. The crime-related secondary effect studies conducted by Dr. Fisher and his colleagues, moreover, are *not* more rigorous than the studies relied on by Palm Beach County. Nor do the results of Dr. Fisher's studies support his general opinions on the secondary effects of SOBs. Like the studies relied on by Palm Beach County, Dr. Fisher's studies find that SOBs have large, statistically significant secondary effects.

A second expert report submitted by Dr. Terry A. Danner appears to support Dr. Fisher's general opinions.³ Based on his analysis of 911 calls-for-service to the Palm Beach County Sheriff's Office, Dr. Danner concludes that the crime-related secondary effects of local SOBs are no larger than the analogous effects of local bars and taverns. We disagree with Dr. Danner's premise and conclusion.

Opinion 5: The weak correlation between 911 calls and ambient crime makes it (statistically) difficult to detect crime-related secondary effects. For this reason, criminologists do not generally use 911 calls to measure ambient crime risk.

Opinion 6: Nevertheless, Dr. Danner's analysis of 911 calls fails to address the threshold question of whether SOBs and non-SOB bars in Palm Beach County have equivalent crime-related secondary effects.

To address this threshold question, we collected *crime incident reports* from the Palm Beach County Sheriff's Office for the five years between 2001 and 2005. Our analyses of these data lead to a different answer and conclusion.

Opinion 7: In both absolute and relative terms, Palm Beach County SOBs have large, statistically significant crime-related secondary effects. As one moves toward an SOB site, victimization risk rises precipitously. The risk diminishes as one moves away from the site. The effect is realized in all categories of crime. Although an analogous effect is found for non-SOB bars and taverns, it is significantly smaller than the effect for SOBs.

Our analyses of crime incident data corroborate the criminological theory of secondary effects, described in our first opinion, and contribute to the consistent body of empirical evidence.

³ Terry A. Danner, Ph.D. *The Crime-related Secondary Effects of Adult Cabarets in Palm Beach County.* Hereafter, we refer to this April 28th, 2005 report as "the Danner Report."

This report begins with a discussion of the secondary effects doctrine. We then describe the criminological theory of secondary effects (Section 2) and the corroborating empirical evidence (Section 3) that makes the SOB-crime relationship a *scientific fact*. In Section 4, we report the results of our analyses of Palm Beach County. Readers who are familiar with the legal and criminological foundations may skip to Section 4. Other readers will benefit from our introductions to law, criminology, and the secondary effects literature.

1. The secondary effects doctrine⁴

In this present suit, SOB plaintiffs challenge the Constitutionality of Palm Beach County Ordinance 2004-051 (hereafter, "Ordinance"). Like many recent challenges, this one relies on a two-pronged argument:

- Insufficient factual predicate: In its consideration of the Ordinance, the Palm Beach County Commission relied on methodologically flawed secondary effects studies.
- *Contrary local evidence*: Nevertheless, whether or not SOBs in other jurisdictions have secondary effects, local evidence demonstrates that Palm Beach County SOBs do not.

The Fisher and Danner Reports advance these two arguments. The substance of those reports are discussed in Sections 3 and 4 below. For present purposes, this section describes the legal basis of the typical two-pronged argument used to challenge the Constitutionality of the Palm Beach County Ordinance.

1.1 Young v. American Mini-Theatres⁵

In the late 1960s, Boston's city planners proposed to concentrate all of the city's SOBs in a single small district, the "combat zone." This proposal was designed to keep vice activity out of the city's other districts while allowing police to focus resources on a small area, thereby reducing the risk of crimes associated with vice. By 1970, however, the failure of the "combat zone" experiment was obvious.⁶

⁴ See, e.g., C.J. Andrew. The secondary effects doctrine: the historical development, current application, and potential mischaracterization of an elusive judicial precedent. *Rutgers Law Review*, 2002, 54:1175.

⁵ Young v. American Mini-Theatres, Inc., 427 U.S.50 (1976).

⁶ See, e.g., Garnett, N.S. Relocating disorder. *Virginia Law Review*, 2005, 91:1076-1134; also, Skogan, W.G. *Disorder and Decline: Crime and the Spiral of Decay in American*

At about the same time, in the 1970s, Detroit relied on affidavits by social scientists and real estate experts to argue that concentrations of SOBs would destroy the neighborhoods in which they are concentrated. This argument was used to justify the enactment of an ordinance that set minimum distances between SOBs. When existing SOBs were forced to relocate, the Constitutionality of the Detroit ordinance was challenged. In treating SOBs and non-SOBs differently, the challenge argued, the Detroit ordinance violated basic Constitutional protections. Borrowing from the vocabulary of antitrust cases, the U.S. Supreme Court ruled in *Young v. American Mini-Theatres* that governments could enact adult business ordinances as long as the ordinances were aimed at mitigating adverse secondary effects. By this test, the Court upheld the Detroit ordinance.

1.2 CITY OF RENTON V. PLAYTIME THEATRES, INC.8

Although the decision in *Young* required that regulations be based on empirical evidence of secondary effects, it said nothing about the quantity or quality of the evidence. These questions were addressed ten years later in the *City of Renton v. Playtime Theatres, Inc.* In the early 1980s, Renton, Washington enacted a zoning ordinance that in many respects resembled the ordinance challenged in *Young*. Because Renton did not have SOBs, it could not base its ordinance on local studies. A year later, however, two theaters located in a prohibited district began to show x-rated films. In the ensuing challenge, the Supreme Court ruled that the ordinance complied with the *Young* standard because its sole purpose was to mitigate secondary effects. On the evidentiary issue raised in the challenge, Justice Rehnquist wrote:

The First Amendment does not require a city, before enacting such an ordinance, to conduct new studies or produce evidence independent of that already generated by other cities, so long as whatever evidence the city relies upon is reasonably believed to be relevant to the problem that the city addresses.⁹

Renton legitimized the practice of basing a local ordinance on the findings from studies of secondary effects in other communities rather than requiring original empirical research on the community at issue. *Renton* also set a reliability threshold, albeit a low one, for the government's secondary effects evidence. The evidence must be "reasonably believed to be relevant."

Neighborhoods. University of California Press, 1992.

⁷ American Mini-Theatres, Inc. v. Gribbs 518 F.2d 1014 (1975) at 1018.

⁸ City of Renton v. Playtime Theatres, Inc., 475 U.S. 41 (1986).

⁹ *Id.* at 51.

1.3 CITY OF LOS ANGELES V. ALAMEDA BOOKS, INC.¹⁰

The Supreme Court revisited this issue sixteen years later in *City of Los Angeles v. Alameda Books*. This case originated in 1977 when Los Angeles conducted a comprehensive secondary effects study. The study found, among other things, that concentrations of SOBs generated high ambient crime rates. Based on this finding, Los Angeles enacted an ordinance requiring SOBs to be separated by a minimum distance. The ordinance was amended in 1983 to prevent businesses from evading the minimum distance rule by merging into a single entity. Instead of requiring minimum distances between SOBs, the amended ordinance required minimum distances between distinct adult activities. Recognizing that some SOBs combine an adult bookstore with an adult video arcade, multiple-activity businesses were forced to segregate their "on-site" and "off-site" activities. Justice Souter in his dissent characterized this model as "commercially natural, if not universal."

In 1995, two multiple-activity businesses challenged the amended ordinance. Because the 1977 study did not address the secondary effects of combining multiple activities under one roof, it was argued, Los Angeles had no evidence that multiple-activity businesses generated secondary effects. The District Court agreed and the 9th Circuit Court affirmed, but the U.S, Supreme Court took a different view.

As often happens in First Amendment cases, the Supreme Court's decision in *City of Los Angeles v. Alameda Books, Inc.* did not produce a clear majority holding. While acknowledging the limitations of the 1977 study, Justice O'Connor writing for the plurality argued that Los Angeles could infer from its study that concentrations of adult *activities* would also generate secondary effects, thus Los Angeles had complied with the evidentiary requirement of *Renton*. Concurring, Justice Kennedy wrote:

[W]e have consistently held that a city must have latitude to experiment, at least at the outset, and that very little evidence is required ... As a general matter, courts should not be in the business of second-guessing fact-bound empirical assessments of city planners ... The Los Angeles City Council

¹⁰ City of Los Angeles v. Alameda Books, Inc., 535 U.S. 425 (2002).

Los Angeles Dept of City Planning, *Study of the Effects of the Concentration of Adult Entertainments in the City of Los Angeles* (City Plan Case No. 26475, City Council File No. 74-4521-S.3, June 1977) as cited in *Alameda Books id* 429.

¹² Id. 425.

¹³ *Id.* 465.

knows the streets of Los Angeles better than we do ... It is entitled to rely on that knowledge; and if its inferences appear reasonable, we should not say there is no basis for its conclusion.¹⁴

Justice Kennedy found that the City's position was supported by both its 1977 study and "common experience" and that the 1983 ordinance was reasonably likely to reduce secondary effects substantially and reduce the number of adult entertainment businesses very little.¹⁵

In a dissenting opinion, Justice Souter argued that imposing stricter evidentiary standards on governments would guard against potential abuses. As he explained:

If combating secondary effects of property devaluation and crime is truly the reason for the regulation, it is possible to show by empirical evidence that the effects exist, that they are caused by the expressive activity subject to the zoning, and that the zoning can be expected either to ameliorate them or to enhance the capacity of the government to combat them (say, by concentrating them in one area), without suppressing the expressive activity itself.¹⁶

In Justice Souter's view, collecting this empirical evidence did not impose a burden on government. On the contrary:

Increased crime, like prostitution and muggings, and declining property values in areas around adult businesses, are all readily observable, often to the untrained eye and certainly to the police officer and urban planner. These harms can be shown by police reports, crime statistics, and studies of market value, all of which are within a municipality's capacity or available from the distilled experiences of comparable communities.¹⁷

Applying this standard, Justice Souter argued that Los Angeles had offered neither a rationale nor evidence to support the proposition that an adult bookstore combined with video booths would

¹⁴ *Id.* at 451-52.

¹⁵ *Id.* at 452-53.

¹⁶ *Id.* at 457.

¹⁷ *Id.* at 458.

produce the claimed secondary effects.¹⁸ The plurality clearly rejected Justice Souter's argument that the city must empirically demonstrate that the ordinance reduces crime.¹⁹

Although *Alameda Books* reaffirmed *Renton* in crucial respects, thereby supporting governments, the plurality opinion described how an SOB could challenge government regulations:

This is not to say that a municipality can get away with shoddy data or reasoning. The municipality's evidence must fairly support the municipality's rationale for its ordinance. If plaintiffs fail to cast direct doubt on this rationale, either by demonstrating that the municipality's evidence does not support its rationale or by furnishing evidence that disputes the municipality's factual findings, the municipality meets the standard set forth in *Renton*. If plaintiffs succeed in casting doubt on a municipality's rationale in either manner, the burden shifts back to the municipality to supplement the record with evidence renewing support for a theory that justifies its ordinance.²⁰

Following *Alameda Books*, plaintiffs have challenged the Constitutionality of SOB ordinances using the formula delineated by the plurality opinion. This involves, first, challenging the factual predicate of the ordinance and, second, introducing local secondary effects evidence to argue that local SOBs have no secondary effects.

1.4 THE POST-ALAMEDA BOOKS CASE LAW

Two post-*Alameda Books* decisions by the 11th Circuit Court are especially relevant to this present suit. In *Peek-A-Boo Lounge v. Manatee County*,²¹ the County had relied on reports of secondary effects in nearby jurisdictions. The plaintiff countered this evidence with reports by Drs. Fisher and Danner.²² The opinions of Drs. Fisher and Danner in *Peek-A-Boo* were virtually identical to their opinions in this present suit. When the County failed to counter the opinions of Drs. Fisher and Danner, the court concluded:

¹⁸ *Id.* at 461-64.

¹⁹ *Id.* at 439.

²⁰ *Id.* at 438-39.

²¹ *Peek-A-Boo Lounge of Bradenton, Inc. v. Manatee County*, 337 F.3d 1251 (11th Circuit, 2003).

²² *Id.*, 54-56.

...[A]s the record now stands, we have before us an ordinance adopted only on the basis of speculative finding and outdated, foreign studies whose relevance to local conditions appears questionable in light of current data. Appellants have placed in the record evidence suggesting that plaintiffs' businesses, which have operated continuously in Manatee County for over fifteen years, do not cause secondary effects.²³

In reversing and remanding, the 11th Circuit panel found that the County had initially met its burden of proof; however, the plaintiff had successfully challenged the evidence, thereby shifting the burden back to the County.

The *Peek-A-Boo* decision was followed by a controversial trial court decision in *Daytona Grand 1*. The Daytona Beach SOB ordinance relied on the testimony of experts and other interested parties, on laboratory studies, and on police reports. The plaintiff introduced reports by Drs. Daniel Linz²⁵ and Fisher. In addition to the argument that the City's secondary effects evidence was insufficient, Drs. Linz and Fisher analyzed 911 calls-for-service near Daytona Beach SOBs and non-SOB controls. They asserted that their analyses found no significant differences between SOB and non-SOB neighborhoods.

Daytona Beach relied on cross-examination at trial to undermine the credibility of Drs. Linz and Fisher and their study. The trial court was impressed, however, by the experts' reliance on "basic methods of scientific reasoning" and by the fact that Dr. Linz's studies had been subjected to peer review. The trial court ruled that *Alameda Books* and *Peek-A-Boo* had raised

²³ *Id.*. 60.

²⁴ Daytona Grand Inc. v. City of Daytona Beach, Florida 410 F. Supp. 2d 1173 (2006).

²⁵ Professor of Communication at the University of California, Santa Barbara, Dr. Linz is a prolific expert witness for SOB plaintiffs.

²⁶ Supra note 4 at 41.

²⁷ *Id.* at 43. Dr. Linz argues that, to be scientifically valid, secondary effects evidence must meet the admissibility criteria suggested in *Daubert v. Merrell Dow Pharmaceuticals* 509 US 579 (1993); see Paul B., Linz, D. & Shafer, B.J. (2001). Government regulation of adult businesses through zoning and anti-nudity ordinances: Debunking the legal myth of negative secondary effects. *Communication Law and Policy*, 6.2, 355-391. This argument has been rejected by courts in at least four federal circuits see footnote 31.

the City's evidentiary bar;²⁸ that the plaintiff's experts had cast doubt on the City's secondary effects evidence, shifting the burden of proof back to the City; and that City had not carried its burden of proof. Though upholding the City's zoning ordinances, the trial court found the SOB nudity ordinance unconstitutional.

In *Dayton Grand 2*,²⁹ an 11th Circuit panel upheld the trial court's ruling on Daytona Beach's zoning ordinances but found that the City had carried its evidentiary burden at trial. The claim that *Alameda Books* and *Peek-A-Boo* had raised the evidentiary bar was specifically rejected:

We do not agree, however, with Lollipop's claim that either *Alameda Books* or *Peek-A-Boo Lounge* raises the evidentiary bar or requires a city to justify its ordinances with empirical evidence or scientific studies.³⁰

The 11th Circuit panel also rejected the methodological argument put forth by Drs. Linz and Fisher, that the scientific validity of secondary effects evidence had to be judged by the admissibility criteria suggested in *Daubert*.³¹

The *Daytona Grand 2* decision reaffirmed *Renton* with respect to the quality of secondary effects evidence. If the government's rationale is reasonable, it need not demonstrate that its rationale is the *only* reasonable one; nor must it rule out competing theories that contradict the rationale.³² The mere ability of plaintiffs to draw alternative conclusions from the evidence does

²⁸ It is apparently this analysis by the trial court that leads Dr. Fisher to conclude that the evidentiary bar for the County in this case has been raised (see the Fisher Report, p. 5).

²⁹ Daytona Grand, Inc. v. City of Daytona Beach, Florida No. 06-12022 (11th Cir. 2007)

³⁰ *Id.*, p. 40.

The 7th Circuit was the first to reject this argument: "A requirement of *Daubert*-quality evidence would impose an unreasonable burden on the legislative process, and further would be logical only if *Alameda Books* required a regulating body to prove that its regulation would – undeniably – reduce adverse secondary effects. *Alameda Books* clearly did not impose such a requirement." *G.M. Enters. Inc. v. Town of St. Joseph, Wis.*, 350 F.3d 631, 640 (7th Cir. 2003). This was followed by the 8th, 9th and 11th circuits, see *SOB, Inc.*317 F.3d 856 (8th Cir. 2003), *Gammoh v. City of La Habra*, 395 F.3d 114 (9th Cir. 2005), and *Daytona Grand, Inc. v. City of Daytona Beach, Florida* No. 06-12022 (11th Cir. 2007).

³² *Id.*, at 43.

not bar the government from "reaching other reasonable and different conclusions."³³ In sum, the plaintiff had "failed to cast direct doubt on the aggregation of evidence"³⁴ reasonably relied upon by the City when it enacted its ordinances.

Finally, the 11th Circuit panel criticized Drs. Linz and Fisher for using 911 calls-for service to measure ambient crime risk, calling this use of these data "problematic." We will return to this particularly relevant point after we describe the criminological theory of secondary effects.

2. THE CRIMINOLOGICAL THEORY OF SECONDARY EFFECTS

Drawing on elements of deterrence and rational choice theories, routine activities theory posits that the rate of criminal victimization is increased when there is a "convergence in space and time of the three minimal elements of direct contact predatory violations."³⁶ In its original formulation, the three elements of routine activities theory are: motivated offenders, suitable targets of criminal victimization, and the absence of capable guardians of persons or property.

³³ *Id.*, at 42.

³⁴ *Id.*, 44.

³⁵ Supra note 9 at 45.

³⁶ P. 589, "Social Change and Crime Rate Trends: A Routine Activity Approach," by L.E. Cohen and M. Felson. 1979. American Sociological Review 44:588-608. For elaborations, empirical tests, and applications of routine activities theory, see Ronald V. Clarke and Marcus Felson's Routine Activity and Rational Choice: Advances in Criminological Theory (New Brunswick: Transaction Publishers, 1993); M. Felson's Crime and Everyday Life, Second Edition (Thousand Oaks, California: Pine Forge Press, 1998); and Terrance D. Miethe and Robert F. Meier's Crime and its Social Context: Toward an Integrated Theory of Offenders, Victims, and Situations (Albany, NY: State University of New York Press, 1994). Routine activities theory is one of the most widely tested and accepted theories in modern social science. In 2005 alone, according to the Social Science Citation Index, the 1979 Cohen-Felson article was cited 621 times. In the last 30 years, the routine activity theory of crime risk has been tested thousands of times using diverse data drawn from equally diverse historical eras and research sites. It continues to marshal considerable support in the process. Indeed, Ronald Akers, a major figure in theoretical criminology who is very committed to assessing the empirical viability of criminological theories, concluded that decades of empirical "research on routine activities has reported numerous findings that are consistent with the assumptions in routine activities theory" (Akers 2000, p. 36). For example, see Cohen et al. (1981), Sherman et al. (1989), Kennedy and Forde (1990), and Mustaine and Tewksbury (1998).

According to Cohen and Felson (1979), a change in any one of these elements will change the crime rates for a geographic area, but the presence of all three will produce a multiplier effect on crime rates.

Adapted to secondary effects phenomena, the routine activity theory of crime holds that ambient crime risk is the product of four factors:

SOB sites have relatively high ambient crime risks because they attract a comparatively large number of *targets* to their sites and because, in the eyes of the rational offender, the targets have high *expected values* – or in the language Cohen and Felson (1979), they are "suitable targets." The product of these two risk factors attracts predatory *offenders* with predictable consequences. Finally, because these offenders are rational, they avoid sites with visible *police presence*, thus effectively avoiding – in the language of Cohen and Felson (1979) again – "capable guardians" that might deter crime.

The rational offenders in this theory move freely from site to site, stopping at sites with high expected values³⁷ and low police presence. They are "professional" criminals in the sense that they lack legitimate means of livelihood and devote substantial time to illegitimate activities. Some are vice purveyors who dabble in crime; others are criminals who use the promise of vice to lure and lull victims. In either case, they view SOB patrons as exceptionally valuable targets.

The characteristics that give adult business patrons their high expected values are inherent to the commercial activities that attracted them to the site. They are disproportionately male and open to vice overtures; they carry cash; and most importantly, when victimized, they are reluctant to involve the police. From the offender's perspective, they make "perfect" victims.

The connection between crime and vice has been depicted in popular literature for at least 250 years. John Gay's *Beggar's Opera* (*ca.* 1765), concerns a predatory criminal MacHeath and the vice ring composed of Lucy, Jenny, and Peachum. This observation is reinforced by the empirical literature on criminal lifestyles and thought processes. In the earliest and best-known empirical study, Clifford R. Shaw describes the daily life of "Stanley," a delinquent who lives

³⁷ If a site has N targets with values v_1 , ..., v_N , the site's *expected value* is $E(v) = (v_1 + ... + v_N)/N$. This is the "average" that an offender would expect to take from a randomly selected victim at the site.

with a prostitute and preys on her clients.³⁸

Criminological thinking on this point has changed very little in the more than 75 years since the publication of Shaw's *The Jack-Roller*. More recently, Richard Wright and Scott Decker interviewed 86 active armed robbers to document the rational choices of predatory criminals.³⁹ When asked to describe a perfect victim, all of the active armed robbers mentioned a victim who is involved in vice, either as a seller or a buyer. Indeed, three of the armed robbers interviewed by Wright and Decker worked as prostitutes. As Wright and Decker explained, "From their perspective, the ideal robbery target was a married man in search of an illicit sexual adventure; he would be disinclined to make a police report for fear of exposing his own deviance" (p. 69). The rational calculus described by these three prostitute-robbers echoes the descriptions of other professional predators. A synthesis of the extensive literature leads to the conclusion that, from the perspective of the predatory criminal, SOB patrons are high-value targets situated in an environment with comparatively few capable guardians.

Given a choice of crime sites with roughly equal expected values, rational offenders prefer the site with the lowest level of capable guardianship, most often revealed through police presence. Thinking of police presence in strictly physical terms, an increase or decrease in the number of police physically on or near a site reduces ambient risk. However, police presence can also be virtual through remote camera surveillance and similar processes.

Whether physical or virtual, the *effectiveness* of police presence can be affected – for better or worse – by broadly defined environmental factors. For example, due to the reduced effectiveness of conventional patrolling after dark, crime risk rises at night, peaking around the time that taverns close. Darkness has a lesser effect on other policing strategies, which raises the general principle of *optimizing* the effectiveness of police presence. One theoretical reason why SOB subclasses might have qualitatively different ambient risks is that they have different optimal policing strategies.

The concept of "capable guardians" is not only a reference to law enforcement. In addition, it refers to non-state agents who are present and can play a role in detecting, reporting, and processing crime. Because potential guardians might avoid high-risk areas, of course, the concept becomes problematic in this application. The presence of potential witnesses to crimes also plays a role. However, as described earlier, the reluctance of those who frequent SOBs to

³⁸ Shaw, C.R. *The Jack-Roller: A Delinquent Boy's Own Story*. University of Chicago Press, 1966 [1930]). See also, Snodgrass, J. *The Jack-Roller at Seventy*. Lexington, MA: Lexington Books, 1982.

³⁹A Wright, R.T. and S.H. Decker. *Armed Robbers in Action: Stickups and Street Culture*. Northeastern University Press, 1997.

report crime at or near an SOB ensures that they generally do not serve as capable guardians. That is, they do not serve as agents of informal social control precisely because they are not inclined to work collaboratively with formal state agents (i.e., law enforcement agents) to detect, report, and process crime at or near SOBs.

2.1 THE THEORETICAL ROLE OF SUBCLASSES⁴⁰

Because all SOB subclasses draw valuable targets to their sites, criminological theory holds that all will have crime-related secondary effects. Nevertheless, if the defining property of a subclass affects any of the risk factors (i.e., the number and/or value of the targets at the site, the number of offenders who have pursued targets to the site, or the effectiveness of police presence at the site), criminological theory allows for qualitative differences in ambient crime risk among the subclasses.

In some instances, subclass-specific risks arise because the defining property of the subclass implies (or creates) idiosyncratic opportunities (or risks) for particular types of crime. Compared to the complementary subclass, for example, SOBs that serve alcohol present idiosyncratic opportunities for non-instrumental crimes, especially simple assault, disorderly conduct, etc. Likewise, SOBs that provide on-premise entertainment present idiosyncratic opportunities for vice crime, customer-employee assault, etc. Criminologists call this etiological crime category "opportunistic." There are many obvious examples and SOB regulations often treat subclasses differently because their ambient opportunity structures are different.

In addition to subclass-specific opportunity structures, the defining property of an SOB subclass may compromise the effectiveness of common policing strategies. To illustrate, policing SOBs that provide on-site entertainment (adult cabarets, peep shows, etc.) may require that police officers inspect the interior premises. Because this places officers at risk of injury, policing on-site SOBs requires specially trained and equipped officers, prior intelligence, specialized backup manpower, and other resources. Because potential offenders can wait inside the premises without arousing suspicion, moreover, routine drive-by patrols to "show the flag" are less effective.

The optimal policing strategies for two subclasses are sometimes incompatible or even mutually exclusive. To illustrate, for the subclass of off-site SOBs, which includes adult video and book stores, the optimal policing strategy often involves neighborhood patrols by uniformed officers in marked cars. Visibility is a key element of this strategy. For the subclass of on-site SOBs, on the other hand, including adult cabarets, the optimal policing strategy often involves boots-on-the-ground deployments of plainclothes officers and unmarked cars. Invisibility is a key element of this strategy. Obviously, neighborhood patrols by plainclothes officers driving

⁴⁰ The SOB subclass involved in *Palm Beach County v. Casablanca East* offers live adult entertainment and alcohol. We will refer to an SOB in this subclass an "adult cabaret."

unmarked cars would defeat a major purpose of drive-by patrols; likewise, sending uniformed officers into an adult cabaret would be an inefficient method of control and might pose a physical danger to the officers, patrons, and employees. As a general rule, distinct SOB subclasses may require distinct policing strategies to mitigate ambient crime risks.

To some extent, differences among the optimal policing strategies for SOB subclasses amount to differences in cost. In many (but certainly not all) instances, the least expensive policing strategy involves drive-by patrols by uniformed officers in marked cars. Beyond the deterrent value of visible drive-by patrols, patrol officers can keep watch for known offenders and suspicious activity. When potential problems are spotted, the patrol officers can forward the information to a specialized unit or, if necessary, handle it on the spot, requesting backup resources only as needed. It is obvious that adult cabarets, the SOB subclass involved in *Palm Beach County v. Casablanca East*, require more expensive policing strategies.

2.2 THE THEORETICAL ROLE OF ALCOHOL

Proximity to alcohol is a key component of the criminological theory of secondary effects. Alcohol aggravates an SOB's already-high ambient crime risk by lowering the inhibitions and clouding the judgments of the SOB's patrons. In effect, alcohol makes the soft targets found at the SOB site considerably softer. The available data corroborate this theoretical expectation in all respects. Predatory criminals prefer inebriated victims, 42 e.g., and SOBs that serve alcohol (e.g., adult cabarets) or that are near liquor-serving businesses pose accordingly larger and qualitatively different ambient public safety hazards. 43 Governments rely on this consistent finding of crime-related secondary effect studies as a rationale for limiting nudity in liquor-serving businesses.

⁴¹ See, e.g., National Research Council. *Fairness and Effectiveness in Policing: The Evidence*. National Academies Press, 2004.

⁴² See, e.g., Wright and Decker (1997): "[E]ach of (the armed robbers) expressed a preference for intoxicated victims, who were viewed as good targets because they were in no condition to fight back." (p. 70); "Several [armed robbers] said that they usually chose victims who appeared to be intoxicated because, as one put it, 'Drunks never know what hit them."" (p. 87).

⁴³ A 1991 study of Garden Grove, California by McCleary and Meeker found a large, significant increase on ambient crime risk when an alcohol-serving establishment opened within 500 feet (*ca.* one city block) of an SOB. Secondary effect studies in Greensboro (2003) and Daytona Beach (2004) found that alcohol-serving SOBs had larger secondary effects than retail alcohol outlets. These studies will be discussed in Section 3.

2.3 THE THEORY OF MITIGATION STRATEGIES

The routine activity theory of crime points to strategies for mitigating the crime-related secondary effects of SOBs. In principle, the effects of a mitigation strategy can be *direct* or *indirect*. *Direct* effects are typically realized through *direct* manipulation of the risk factors, including:

- Reducing target density. Residential victimization risk can be reduced by mandating long distances between SOB sites and residences. Codes that disperse SOB sites mitigate crime risk by reducing target density.
- *Hardening targets.* ⁴⁴ Codes that mandate on-site security (lighting, uniformed guards, etc.); or that facilitate intensive police patrolling; or that limit alcoholic beverages mitigate crime risk by this mechanism.
- Reducing offender density. Codes that disperse targets across sites make sites less attractive to offenders. Codes that mandate on-site security also "work" through this mechanism, of course.

The effects of these example mitigation strategies are *direct* because each is realized *directly* through one of the routine activity theory's risk factors.

In practice, of course, mitigation strategies often have complex effects, working *directly* through one of routine activity theory's risk factors, or, more often, working *indirectly* through some distal mechanism. The mitigation strategies with *indirect* effects can be divided into two categories:

- Optimization/reallocation strategies. Minor modifications of a code can sometimes reduce the costs of compliance (to the SOB) or the cost of enforcement (to the government) or both. Resources saved by the modification can then be reallocated to other strategies.
- *"Broken windows" enforcement.* By focusing police resources and attention on SOB sites, codes can reduce risk through a complex set of pathways. 45 Codes that regulate the internal environment of the SOB site

⁴⁴ The classic statement on target-hardening is Oscar Newman's *Defensible Space: Crime Prevention Through Urban Design.* (New York: MacMillan, 1973).

⁴⁵ The best known statement of this effect is "Broken windows: The police and neighborhood safety." by J.Q. Wilson and G.L. Kelling, *Atlantic Monthly*, 1982, 249:29-38. Wilson and Kelling argue persuasively that police visibility in a neighborhood can have a greater impact on

are an example of this mechanism. Regular inspections and routine, visible police presence in the neighborhood have the effect of reducing ambient crime risk.

The effects of optimization/reallocation and "broken windows" strategies are *indirect* in the sense that neither aims to *directly* alter one of the theory's risk factors. Rather, both types of strategy aim at extra-theoretical factors.

The theoretical distinction between *direct* and *indirect* effects is not useful in all instances. Nor is it always feasible to distinguish the unique contributions of several factors to a mitigation strategy's *direct* and *indirect* effects.

The effects of optimization/reallocation and "broken windows" strategies are *indirect* in the sense that neither aims *directly* at one of the theory's risk factors. Rather, both types of strategy aim at extra-theoretical factors. The distinction between *direct* and *indirect* effects is not useful in all instances. Nor is it always feasible to distinguish the unique contributions of several factors to a mitigation strategy's *direct* and *indirect* effects. Still it is important to acknowledge the role of direct and indirect effects.

2.4 DIURNAL RISK CYCLES

One the most common (and most effective) mitigation strategies involves limiting the hours in which SOBs may operate. This is also one of the more contentious mitigation strategies. In *Fantasyland Videos v. County of San Diego*, ⁴⁶ the plaintiff's expert, Dr. Daniel Linz, argued that, because there are fewer crimes committed during night-time hours, San Diego County had no legitimate grounds for limiting an SOB's hours of operation. The trial court was not convinced by Dr. Linz's argument and upheld the San Diego County ordinance.

Dr. Linz's argument ignores the per-target crime risk. When businesses close for the night and people go home, the crime incidence rate drops. Although the crime incidence rate drops, per-target crime risk nonetheless rises. If a business stays open around-the-clock, its ambient crime risk rises steadily after sundown, peaking in the early morning hours. From this general rule, we infer that, when an SOB is open 24-hours, its ambient crime risk is highest during the hours of darkness.

Routine activity theory predicts the diurnal victimization risk cycle. Darkness softens a

victimization risk than police activities that target crime per se. Modern police methods are based on this theory.

⁴⁶ Fantasyland Video v. County of San Diego, 373 F. Supp. 2nd 1094 (2005).

target, making it more appealing to predators. Although several mechanisms operate here, the most salient is the effect of darkness on routine policing strategies. Virtually all policing tactics become more difficult and less effective in darkness. Police resources are stretched thinner yet when bars and taverns close, making soft targets even softer at closing time. Governments have historically attempted to mitigate the heightened risk by ordering high-risk public places (parks, beaches, playgrounds, etc.) closed from dawn to dusk; by imposing curfews on high-risk persons (teen-agers, e.g.); and by closing high-risk businesses (bars, SOBs, etc.) during times of acute risk.

A few years before the *Fantasyland* suit, a consortium of 24-hour SOBs challenged a similar City of San Diego closing-time ordinance.⁴⁷ The challenge was settled and the plaintiffs were allowed to continue operating around the clock. In the following years, one of the SOBs experienced several crime-precipitated deaths in the over-night shift. As a consequence, in 2007, the SOB voluntarily limited its hours of operation.⁴⁸ Several other City of San Diego SOBs have adopted the same voluntary mitigation strategy.

2.5 CONCLUDING REMARKS ON CRIMINOLOGICAL THEORY

Strong criminological theory predicts that, *without exception*, SOBs will generate ambient public safety hazards. The ambient public safety hazard arises because SOBs attract customers from wide catchment areas. The customers attracted to SOB sites are disproportionately male, open to vice overtures, and carry cash; more importantly, when victimized, they are reluctant to involve the police. From the point of view of rational criminals, these characteristics make SOB customers "perfect" victims. The density of high-value targets at SOB sites attracts offenders with predictable consequences.

The legal debate over crime-related secondary effects ignores the role of criminological theory. Any criminologist who was unaware of the large body of crime-related secondary effects studies would nevertheless, relying on routine activity theory, *expect* SOBs to pose ambient public safety hazards. Indeed, this theoretical expectation is so strong that criminologists would suspect the findings of any study that failed to find a secondary effect.

As it turns out, the data – including Palm Beach County data – corroborate criminological theory. Before reporting the results of our Palm Beach County analyses, we review the broader secondary effects literature.

⁴⁷ Mercury Books v. City of San Diego (U.S. District Court, Southern District of California, 00-CV2461).

⁴⁸ See, e.g., D.F. Baker and J. Hughes, "Two officers kill robber's alleged getaway driver." *San Diego Union-Tribune*, April 19th, 2007.

3. SECONDARY EFFECT STUDIES CORROBORATE THEORY

Criminological theory leads us to *expect* crime-related secondary effects and, in fact, *that is exactly what we find*. Table 3 lists 18 secondary effect studies conducted over a 30-year period in rural, urban, and suburban settings.⁴⁹ These 18 studies span all regions of the U.S. and every conceivable SOB subclass. Despite this diversity, the studies converge around the consensus finding that SOBs have large, significant crime-related secondary effects.

| Table 3 - Secon | uary Effect Sit | udies Relied on by Legislatu | ires |
|------------------|-----------------|------------------------------|------|
| Los Angeles, CA | 1977 | Manhattan, NY | 1994 |
| Whittier, CA | 1978 | Times Square, NY | 1994 |
| St. Paul, MN | 1978 | Newport News, VA | 1996 |
| Phoenix, AZ | 1979 | Dallas, TX | 1997 |
| Minneapolis, MN | 1980 | San Diego, CA | 2002 |
| Indianapolis, IN | 1984 | Greensboro, NC | 2003 |
| El Paso, TX | 1986 | Centralia, WA | 2003 |
| Austin, TX | 1986 | Daytona Beach, FL | 2004 |
| Garden Grove, CA | 1991 | Sioux City, IA | 2006 |

The 18 studies listed in Table 3 are also *methodologically* diverse. Some of the studies use a before/after difference to estimate a secondary effect. Others use SOB-control differences for that purpose. Some of these SOB-control studies select control areas by "matching." Others use statistical models (e.g., regression) to adjust irrelevant differences between the SOB and control areas. Methodological attacks on the literature typically focus on idiosyncratic design features of each study. Despite their methodological idiosyncracies, the studies all report remarkably similar findings. *This consensus renders any methodological challenge implausible*.

Ideally, one could read each of the 18 studies listed in Table 3 and draw inferences from

⁴⁹ The bibliographic citations of these and other studies are listed in Section 5.

⁵⁰ Our authority on quasi-experimental design is *Experimental and Quasi-Experimental Designs for Research* by D.T. Campbell and J.C. Stanley (Rand-McNally, 1966). Campbell and Stanley call before/after designs "pretest-posttest" designs; they call SOB-control designs "static group comparison" designs. In general, before/after comparisons are prone to fewer threats to internal valid and, hence, are "stronger" than SOB-control designs. The strongest of all "pretest-posttest" designs is the "time-series" design.

their similarities and differences. Given the broad consensus finding, however, there is little to learn from the minor details of specific studies. Therefore, the following subsections review the findings of several important studies. The studies reviewed were not selected randomly; rather they were selected to illustrate the diversity of this literature. Our review begins with studies that illustrate the methodological diversity of the secondary effects literature. We then review findings for the major SOB subclasses. Finally, in Section 3.6, we return to the issue of scientific methodology to discuss the methodological arguments of Dr. Fisher.

3.1 SOB-control contrasts: Phoenix, 1979

With respect to internal validity, true experiments are the strongest designs.⁵¹ Because true experiments are not feasible, secondary effect studies rely on *quasi-experimental designs*. Except for random assignment, quasi-experimental and true experimental designs use similar structures to control threats to validity. The strongest quasi-experimental design compares ambient crime risk at a site before and after the opening of an SOB. Before-after contrasts are not always possible, unfortunately.

A somewhat weaker quasi-experimental design compares ambient crime risk at an SOB site to ambient crime risk at a control site. Though weaker in principle, SOB-control contrasts are often more practical. The validity of an SOB-control contrast is a function of similarity of the SOB and control sites. Barring out-and-out dishonesty, the differences will be small and roughly random, thereby cancelling each other.

| | Adult Business Areas | Control Areas | Secondary Effect |
|---------------------|-------------------------|------------------|---------------------|
| | Tir cus | 111 0005 | Бујест |
| Property Crime Rate | 122.86 | 87.90 | 139.8 % |
| Personal Crime Rate | 5.81 | 5.11 | 113.7 % |
| Sexual Crime Rate | 9.40 | 1.62 | 580.2 % |

⁵¹ An experimental design controls common threats to validity by random assignment. To estimate the crime-related secondary effects of SOBs experimentally, we would compile a list of the business sites in a jurisdiction and open SOBs in a random sample of sites. Random assignment (and hence, experimenting) is not possible.

In 1979, the City of Phoenix conducted a study of crime-related secondary effects.⁵² To estimate the crime-related secondary effects of SOBs, crime rates in SOB areas were compared to crime rates in "matched" control areas (i.e., areas that were similar but that had no SOBs). The comparisons are summarized in Table 3.1. Compared to crime rates in the control areas, the UCR property crime rate was 39.8 percent higher in SOB areas; the UCR personal crime rate was 13.7 percent higher; and the UCR sex crime rate was 480.2 percent higher in the SOB areas. By any reasonable standard, these are *large*, *significant* crime-related secondary effects.

In the 30 years following this study, legislatures around the U.S. have accepted and relied upon its findings. Experts retained by SOBs and SOB plaintiffs, such as Dr. Fisher in this case, have argued, on the other hand, that the 1979 Phoenix study is "fatally flawed" and that its findings are wholly implausible. This contrary view is incorrect, in our opinion. Although the design of this study leaves much to be desired – especially by today's standards – many of the study's methodological shortcomings obscure the effect, making it seem smaller than actually is. In our opinion, a stronger design would have produced a *larger*, *more significant* effect estimate. This is a general rule. Weak designs favor the null hypothesis – that SOBs have no crime-related secondary effects – while strong designs tend to reject the null hypothesis. We will have more to say about this general rule in Section 3.6 below.

3.2 Before-after contrasts: Garden Grove, 1991

Prior to 1990, virtually all crime-related secondary effect studies compared crime rates in police districts with SOBs to crime rates in districts without SOBs. ⁵³ By contemporary standards, the design of these studies was weak. Existing police districts comprised areas of several square miles, e.g., and sometimes had several SOBs. Researchers handled these problems as best they could through matching and, rarely, through statistical adjustment. The wide use of weak "static group comparison" designs was dictated by economics. Prior to 1990, relatively few police departments had sophisticated management information systems.

Citing these methodological flaws, experts working for the SOB industry characterized these studies as exemplars of *Alameda Books*' "shoddy research." Ironically, the methodological flaws in these early studies favor a null finding (i.e., no secondary effects) and stronger designs would most likely have yielded larger, more significant effect estimates. Ignoring this point, the "static group comparison" design assumes that SOB and control neighborhoods are equivalent on relevant crime risk factors. If this assumption is unwarranted, observed secondary effects cannot

⁵² Although the study was conducted by City employees, Dr. McCleary and other Arizona State University faculty served as advisors and consultants.

⁵³ Studies in Los Angeles (1977), Amarillo (1977), Whittier (1978), St. Paul (1978), Phoenix (1979), Indianapolis (1984), El Paso (1986), and Austin (1986) used this design.

be attributed to the SOBs. The surest, simplest way to control this threat to validity is to use a before-after design.

In the early 1990s, Drs. McCleary and Meeker conducted a secondary effect study in Garden Grove, California that is considered to be the most scientifically rigorous, valid study of crime-related secondary effects in the literature. The design of the 1991 Garden Grove study differed from what had been done previously in many respects. Because the data in this study consisted of address-located crime incidents, crime rates could be estimated within 500 feet of an SOB. Also, because the data spanned ten years, relatively stronger before/after contrasts were feasible. Finally, and most importantly, Drs. McCleary and Meeker were able to take advantage of several nearly ideal control businesses for the before/after contrasts.

Observing ambient crime before and after an SOB opened in a neighborhood, Drs. McCleary and Meeker found that crime risk rose whenever an SOB *opened* its doors for business. Of course, the validity of a before/after inference requires that other plausible explanations be ruled out. To control the common "threats to internal validity," Drs. McCleary and Meeker replicated each before/after analysis for other SOBs in Garden Grove. If the before/after differences were due to a coincidental artifact, for example a general rise in crime or an increase in police surveillance, it would be observed at other Garden Grove SOBs. If the same effect were not found at the control sites, on the other hand, the effect could be attributed confidently to the newly opened SOB.

Table 3.2 - Secondary Effects in Garden Grove, CA: Business Openings Total "Serious" Crime, One Year Before/After

| | Test Sites | | | Control Sites | | |
|--------------|------------|-------|------|---------------|-------|------|
| | Before | After | | Before | After | |
| March, 1982 | 71 | 106 | 1.49 | 76 | 78 | 1.03 |
| March, 1986 | 31 | 68 | 2.19 | 80 | 92 | 1.15 |
| August, 1988 | 32 | 50 | 1.56 | 41 | 40 | 0.98 |
| Total | 134 | 224 | 1.67 | 197 | 210 | 1.06 |

Source: Final Report to the City of Garden Grove, pp. 26-28.

⁵⁴ Final Report to the City of Garden Grove: The Relationship between Crime and Adult Business Operations on Garden Grove Boulevard. October 23, 1991. Richard McCleary, Ph.D. and James W. Meeker, J.D., Ph.D.

Secondary effects for three business openings are reported in Table 3.2. When a new SOB opened, total "serious" crimes in a 500-foot radius around the site rose, on average, 67 percent. To control for the confounding effects of citywide crime trends, changes in police activity, and other common threats to internal validity, these before-after differences were compared to the analogous differences for the addresses of existing SOBs. Total "serious" crimes in a 500-foot radius around these "control" sites rose, on average, only 6 percent. The secondary effect observed when new SOBs open is, thus, substantively large and statistically significant.

Social scientists (and their government clients) learned two things from the 1991 Garden Grove study. First and foremost, when relatively stronger before-after quasi-experimental designs are possible, the same ambient public safety hazards are found. The Garden Grove findings corroborate the findings in the Los Angeles (1977), Phoenix (1979), Indianapolis (1984) studies. Second, however, and more important, the 1991 Garden Grove study taught us how expensive a crime-related secondary effect study can be.

3.3 ADULT CABARETS

Recent lawsuits have questioned whether the subclasses have similar effects. To address these questions, researchers have begun to report subclass-specific effects. The SOB subclass in *Palm Beach County v. Casablanca East*, so-called "adult cabarets" are the oldest and, in some respects, the most interesting subclass. Dr. Danner and others have argued that an adult cabaret is essentially a business that sells alcohol by the drink (a "bar"or "tavern" as we will call them), but where employees are nude. Eliminating the nudity transforms the adult cabaret into a bar or tavern and vice versa. Like all arguments-by-analogy, this one is imperfect. Nevertheless, accepting the analogy, the crime-related secondary effects of an adult cabaret can be estimated by comparing ambient crime for adult cabarets and taverns. Several studies have used bars and taverns as controls for adult cabarets and *all have found that adult cabarets have higher ambient crime rates*.

3.3.1 **Greensboro**, NC (2003)

In 2002, Dr. Daniel Linz conducted a crime-related secondary effect study in Greensboro, NC.⁵⁵ Analyzing 911 calls-for-service, Dr. Linz concluded that:

⁵⁵ Evaluating Potential Secondary Effects of Adult Cabarets and Video/Bookstores in Greensboro: A Study of Calls for Service to the Police, by Daniel Linz, Ph.D. and Mike Yao, November 30th, 2003. Dr. Linz is a prolific secondary effects expert for SOB plaintiffs, often in collaboration with Dr. Fisher. Their best known collaboration is the 2004 study of Daytona Beach adult cabarets which we review below.

The presence of adult cabarets and adult video/bookstores in "neighborhoods" was unrelated to sex crimes in the area. We found that several adult video/bookstore were located in high person and property crime incident "neighborhoods." We examined the "neighborhoods" and local areas surrounding the adult video/bookstores (1000 foot radius) further and we found that the adult video/bookstores were not the primary source of crime incidents in these locations ... (T)here is no support for the City of Greensboro's theory that adult businesses produce adverse secondary effects. The results of our study show that adult businesses are not associated with crime events. ⁵⁶

Due to the technical nature of Dr. Linz's statistical analyses, the City of Greensboro retained McCleary to "translate" Dr. Linz's numerical results into plain words. Dr. Linz's report was a difficult read, even for statisticians. The numbers on which his conclusion was based were scattered across 18 pages of computer output in an appendix. Few report readers consult appendices under any circumstances. In this instance, however, a critical reading of the report's appendices required technical skills (that most of the report's readers lack) and great tolerance for numerical detail. When the actual numbers were finally examined, it became clear that Dr. Linz had overstated the basis of his strongly-worded conclusion. Put simply, Dr. Linz's numbers contradicted his words.

The results of Dr. Linz's analyses are plotted in Figure 3.3.1. The green bars in Figure 3.3.1 report the ambient crime levels⁵⁸ for Greensboro's "control" neighborhoods; these neighborhoods have no taverns and no SOBs. The blue and red bars report the ambient crime levels for neighborhoods with taverns and neighborhoods with adult cabarets, respectively. To facilitate interpretation, the ambient crime levels in control neighborhoods are fixed at 100 percent; the effects in tavern neighborhoods (blue bars) and adult cabaret neighborhoods (red bars) are easily interpreted, thus, as multiples of the control neighborhood effects (green bars). Because the social, demographic, and economic variables that are presumed to "cause" crime vary across neighborhoods, unadjusted crime levels may be deceiving. To control for these confounding effects, Dr. Linz adjusted his raw numbers with a statistical model. We will not discuss the technical details of Dr. Linz's statistical model here.

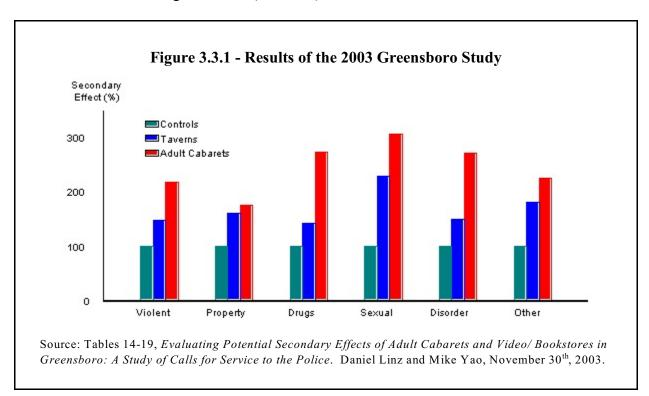
As the adjusted effects plotted in Figure 3.3.1 show, Dr. Linz found that ambient crime in

⁵⁶ Linz-Yao Greensboro study, p. 3 (counting the title sheet as p. 1).

⁵⁷ Richard McCleary. A Methodical Critique of the Linz-Yao Report: Report to the Greensboro City Attorney. December 15, 2003.

⁵⁸ We use the term crime "levels" because, strictly speaking, crime "rates" are difficult to tease out of 911 calls-for-service. We will return to this issue later.

tavern neighborhoods (blue bars) range from 148 percent (violent crimes) to 229 percent (sexual crimes) of the ambient crime in control neighborhoods. Because tavern neighborhoods are the criminological "gold standard" of ambient crime, that result was expected.⁵⁹ What Dr. Linz did not expect to find, however, was that adult cabaret neighborhoods (red bars) would have more crime than the tavern neighborhoods (blue bars).



Crime-related secondary effects in Greensboro's adult cabaret neighborhoods ranged from 175 percent (for property crime) to 307 percent (for sexual crime) of the ambient crime levels in control neighborhoods. These effect estimates are large in every sense and, of course, they are not surprising. The surprise was that the estimates in Figure 3.3.1 were reported in a study commissioned by a consortium of SOB plaintiffs.

3.3.2 DAYTONA BEACH, FL (2004)

In 2004, Dr. Linz collaborated with Dr. Fisher on a study of secondary effects in Daytona

Most of the research on the relationship between taverns and ambient crime risk is due to the work of Denn Roncek. See D.W. Roncek and M.A. Pravatiner. "Additional Evidence that Taverns Enhance Nearby Crime." *Social Science Research*, 1989, 73:185-188.

Beach. 60 With minor exceptions, the design of the Daytona Beach study was identical to the Greensboro design. 61 Analyzing 911 calls-for-service once again, Drs. Linz and Fisher concluded that adult cabarets, had no significant crime-related secondary effects:

We are able to account for crime events in Daytona Beach with a moderately high level of accuracy using variables found by other researchers to be related to crime. The social disorganization variables and especially the presence of an (*sic*) alcohol beverage retail sale establishments in the blocks (that did not feature adult entertainment) accounts largely for this explanatory power. The presence of an adult cabaret in the census block explained only to (*sic*) a trivial amount of variability in crime incidents when these other variables were considered ... From these analyses we are able to reliably conclude that once we control for variables known to be related to crime there is not a meaningful relationship between the presence of an adult cabaret in the neighborhood and crime events.⁶²

This conclusion is worded more cautiously than the conclusion in Greensboro. Indeed, the authors go so far in the Daytona Beach report as to admit that, as in Greensboro, the Daytona Beach results amount to statistically significant crime-related secondary effects:

There are analyses reported below where there are small but statistically significant relationships due to the exceptionally large N (sample size) employed in the analyses (at times over 1,100 census blocks)...[But] we favor "strength" over a technical "significance."

This is a highly technical statistical issue. In our opinion, Drs. Linz and Fisher misunderstand the assumptions of their model as well as the statistical problem of an "exceptionally large N" that, in their opinion, obviates the statistical model.

Their opinion is incorrect. Not withstanding the large *statistical* size of their effect estimates, the effect estimates reported by Drs. Linz and Fisher in Daytona Beach are *substantively* large. Figure 3.3.2 plots the results of the Daytona Beach analyses using the same

⁶⁰ Evaluating Potential Secondary Effects of Adult Cabarets in Daytona Beach, Florida: A Study of Calls for Service to the Police in Reference to Ordinance 02-496 by Daniel Linz, Ph.D., Randy D. Fisher, Ph.D. and Mike Yao, April 7th, 2004.

 $^{^{61}}$ Because the Daytona Beach SOBs were adult cabarets, Linz, Fisher, and Yao excluded bookstores and video arcades from the study.

⁶² Linz-Fisher-Yao Daytona Beach study, p. 36 (counting the title sheet as p. 1).

⁶³ Linz-Fisher-Yao Daytona Beach study, p. 23 (counting the title sheet as p. 1).

conventions used in Figure 3.3.1. Ambient crime levels in control neighborhoods (green) are fixed at 100 percent again so that the levels in tavern neighborhoods (blue) and adult cabaret neighborhoods (red) can be interpreted as multiples of the controls. With two exceptions, adult cabaret neighborhoods have higher ambient crime levels than tavern neighborhoods. Given the well-known relationship between taverns and ambient crime, the Daytona Beach analyses corroborate the consensus finding of the literature. Like the broader SOB class, adult cabarets, pose large, statistically significant ambient public safety hazards.

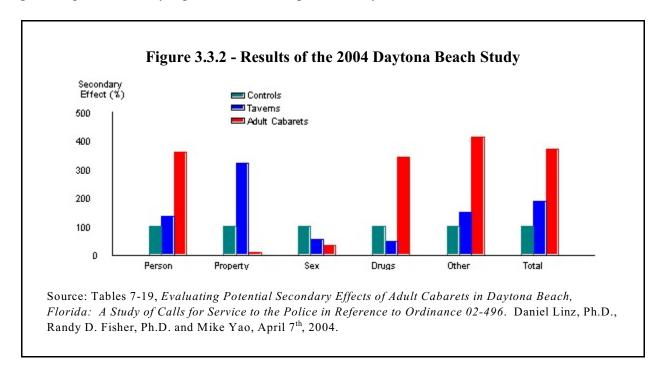


Figure 3.3.2 speaks for itself. Tavern neighborhoods (blue) have 90 percent more total crime than control neighborhoods (green). Adult cabaret neighborhoods (red) have 270 percent more total crime than control neighborhoods (green). In substantive terms, taverns have *large* secondary effects and adult cabarets have even *larger* secondary effects. The fact that these effect estimates are also *statistically* large adds little to our understanding of Figure 3.3.2.

The fact that the estimates *are* statistically large and statistically *significant* poses a dilemma for Drs. Linz and Fisher. If the estimates were statistically small, Drs. Linz and Fisher could argue that the estimates were due to chance (regardless of their substantive size). Denied this solution to the dilemma, Drs. Linz and Fisher argue that statistical significance of the estimates is an artifact of an "exceptionally large N."

This is a specious argument on two grounds. First, samples of 1,100 are not large enough to obviate the statistical model used by Drs. Linz and Fisher. Second, if samples of 1,100 were large enough to obviate the statistical model, as claimed, then *all* of effect estimates would be statistically significant. In fact, however, of the 84 parameter estimates reported by Drs. Linz and

Fisher, 42 are statistically significant and 42 are not.

In *Daytona Grand 1* the District Court found that Drs. Linz and Fisher had, through the use of "scientific" studies, cast doubt on the City's "purely anecdotal evidence or opinions based on highly unreliable data."⁶⁴ The 11th Circuit was not convinced. In *Daytona Grand 2*,⁶⁵ the 11th Circuit rejected the *Daubert*-based methodological criteria that Drs. Linz and Fisher used to cast doubt on the City's evidence. The panel also questioned the use of 911 calls by Drs. Linz and Fisher to measure crime risk and, more important, noted that several of the reported secondary effect estimates were statistically significant.

The experts are no doubt correct that factors other than the presence of adult theaters affect crime rates in Daytona Beach: crime is plainly caused by many factors. But that does little to undermine the City's conclusion that adult theaters *also* affect crime rates, especially when the experts' own analysis shows a statistically significant correlation between adult theaters and increased crime in half of the areas in the study.⁶⁶

This observation by the 11th Circuit panel is consistent with our Figure 3.3.2.

3.4 PEEP SHOWS

The term "peep show" refers to an SOB where patrons can view (or preview) DVDs. In his *Alameda Books* opinion, Justice Souter characterized this SOB subclass as the "commercially natural, if not universal" business model.⁶⁷ Justice Souter's characterization refers to the practice of "previewing" DVDs prior to purchase. Although some patrons may use the booths to inform their purchasing decisions, arguably, this has become a relatively minor function of the booths. Booths pose a special problem for routine policing. The industry changes rapidly. New business models arrive and prove their commercial viability while older business models become less viable and evolve or go out of business. The internet now plays a major role in this process. It is unclear whether the peep show business model will survive.

⁶⁴ *Supra* note 23 at 41-42.

⁶⁵ Supra note 28.

⁶⁶ *Id.*, at 47-48

⁶⁷ City of Los Angeles v. Alameda Books, Inc., 535 U.S. 425, 2002.

3.4.1 CENTRALIA, WA (2003)

Centralia, Washington is a small city (*ca.* 14,000 population) on Interstate 5 between Olympia and Portland. In December, 2003, an adult bookstore opened in a building that had been a residential dwelling. In addition to selling videos for off-premise viewing, the SOB had coin-operated viewing booths. Shortly after opening its doors for business, the City moved to enforce zoning ordinances prohibiting SOBs in residential neighborhoods. When the SOB filed a lawsuit, ⁶⁸ the City defended itself with the crime incident statistics summarized in Table 3.4.1.

Table 3.4.1 - UCR "Serious" Crime, Centralia, WA

| | Before | After | Change | Odds Ratio |
|----------------------|--------|-------|--------|-------------------|
| SOB Area | 9 | 17 | 1.889 | _ |
| All Other Centralia | 3358 | 3358 | 0.966 | 1.956 |
| Control Areas | 23 | 19 | 0.826 | 2.058 |

Source: Richard McCleary, Crime Risk in the Vicinity of a Sexually Oriented Business: Final Report to the City Attorney's Office. February 28th, 2004.

In the impact area, defined by a 250-foot radius around the SOB site, serious crime rose by nearly 90 percent after the SOB opening. In the rest of Centralia, during the same period, serious crime dropped by nearly four percent. The statistical significance of these before-after contrasts can be tested by comparing the value of the odds ratio reported in Table 3.4.1 to its standard error. By chance alone, odds ratios larger than this one occur less than eight times in one thousand trials or samples.

Although it is highly unlikely that the effect reported in Table 3.4.1 is due to chance, it is always possible that the observed effect is due to some uncontrolled threat to internal validity. If that were the case, we would expect crime to rise when any other type of business, say, for example, a bread store, moves into a vacant residential structure. In fact, three businesses *did* open in Centralia during this time frame. But as reported in Table 3.4.1, ambient crime in a 250-foot radius around the sites dropped when these non-SOBs opened.

3.4.2 SAN DIEGO, CA (2002)

In terms of validity, the Centralia findings are credible because they are based on a before-after design. Because Centralia is a relatively small town, on the other hand, and because

⁶⁸ Washington Retailtainment, Inc. et al. v. City of Centralia, Washington. U.S. District Court for the Western District of Washington at Tacoma, Case No. C03-5137FDB

the findings are based on only one SOB, common sense might argue that the Centralia findings do not generalize to all peep shows or to large cities. Common sense turns out to be wrong.

In the preceding year, Dr. Daniel Linz conducted a study of 19 peep shows in San Diego.⁶⁹ Comparing 911 calls-for-service in the peep show and control areas, Dr. Linz found no statistically significant differences. In statistical terms, i.e., the 19 peep show area had approximately the same number of 911 calls as the control areas. When Drs. McCleary and Meeker were retained by the City to re-analyze the data, they discovered that Dr. Linz had glossed over several important points.⁷⁰

First, the difference between peep show and control areas was 15.7 percent; in other words, compared to control areas, the peep show areas had 15.7 percent more 911 calls. Although a 15.7 percent difference in 911 calls is large by any *substantive* standard, in *statistical* terms, the difference was small (or insignificant). How can an effect be *substantively* large but *statistically* small? McCleary and Meeker attributed this discrepancy to two aspects of Dr. Linz's design:

- Ambient impact: Dr. Linz defined the impact areas to extend 1,050 feet from the site (vs. 250 feet in Centralia).
- *Crime measurement:* Dr. Linz used police 911 calls-for-service to measure crime (*vs.* UCR crime incidents in Centralia).

Both of these design features affect the *statistical power* of a design. Regardless of how large or small the effect might be in substantive terms, both of these design features minimize the statistical size of the effect.

Table 3.4.2 demonstrates the implications of the design used by Dr. Linz. Using publicly available data, Drs. McCleary and Meeker calculated the reliability of San Diego 911 calls and adjusted the statistical size of the reported effect.⁷¹ Although the adjustment left the substantive size of the reported effect unchanged, it quadrupled the statistical size of the effect. As shown in

⁶⁹ A Secondary Effects Study Relating to Hours of Operation of Peep Show Establishments in San Diego, California. September 1, 2002. Daniel Linz and Bryant Paul. Submitted in Mercury Books v. City of San Diego U.S. District Court, Southern District of California (00-CV2461).

⁷⁰ R. McCleary and J.W. Meeker, *A Methodical Critique of the Linz-Paul Report: A Report to the San Diego City Attorney's Office.* March 12, 2003.

⁷¹ For details, see Richard McCleary and James W. Meeker. "Do Peep Shows "Cause" Crime? *Journal of Sex Research*, 2006, 43:194-196.

Table 3.4.2, had Dr. Linz used UCR crime incidents (vs. 911 calls-for-service), the statistical confidence level of his finding would have exceeded 99 percent!

| | Linz-Paul | McCleary-Meeker |
|--------------------------------|-----------|-----------------|
| Peep show areas | 1552.6 | 1552.6 |
| Control areas | 1342.2 | 1342.2 |
| Substantive Effect Size | 210.4 | 210.4 |
| Statistical Effect Size | 0.629 | 2.521 |
| Statistical Confidence | 44.7 % | 99.2 % |

Source: McCleary, R. and J.W. Meeker. Do peep shows "cause" crime? *Journal of Sex Research*, 2006, 43:194-196.

3.5 OFF-SITE SOBS

Although off-site SOBs (i.e., SOBs that sell merchandise exclusively for off-site use) have been around since the advent of home VCRs, recent lawsuits have raised questions about the regulation of this SOB subclass. In *Encore Videos*, ⁷² a 5th Circuit panel questioned whether criminological theory applied to this SOB subclass. To the extent that off-site SOBs attract similar "soft-target" patrons, the criminological theory outlined in Section 2 predicts that the subclass will have similar secondary effects. As it turned out, however, the 5th Circuit decision in *Encore Videos* had nothing to do with the applicability of criminological theory. In a 2007 decision, the 5th Circuit upheld a Kennedale, Texas ordinance aimed at off-site SOBs. ⁷³ The panel found in *H and A Land Corp*. that the Kennedale ordinance had relied upon at least one study of off-site SOBs, thus it was Constitutional.

The Court also took the opportunity to clarify the short note in *Encore Videos* that had been misinterpreted as questioning the applicability of criminological theory. As it stands now, a government can regulate off-site adult book and video stores as long as it relies upon a study of this subclass. For that purpose, we review a study that corroborates the theoretical expectation with respect to the off-site subclass.

⁷² Encore Videos, Inc. v. City of San Antonio (310 F 3d 812, 2002)

⁷³ H and A Land Corp. v. City of Kennedale, TX., 480 F.3d 336 No. 05-11474 (5th Cir. Feb. 22nd, 2007). Several days after the 5th Circuit decision, a customer was shot by a robber outside one of the off-site SOB plaintiffs in this suit. See, e.g., Boureois (2007).

Sioux City, Iowa is located about 100 miles north of Omaha on Interstate 29. SOBs are nothing new to Sioux City. Two SOBs had operated without incident in the city's older downtown area for decades. Although both businesses sold sexually explicit DVDs for off-site use, most of their revenue came from coin-operated viewing booths. Nevertheless, strictly speaking, both belonged to the adult business subclass that Justice Souter characterized as the "commercially natural, if not universal" model. In terms of "look and feel," the two businesses were indistinguishable from SOBs in larger cities.

In March, 2004, a third adult business opened in Sioux City. Unlike the two existing businesses, this one had no viewing booths. It was located in a newer area of the city and lacked the garish appearance associated with SOBs generally and, in particular, with Sioux City's two existing SOBs. During subsequent litigation, the trial judge commented on this fact:

[T]he first impression of the store is a far cry from the first image that most people would likely have of an "adult book store" or "sex shop." There is nothing seedy about the neighborhood, store building, or store front. In fact, from a quick driveby, one would likely assume that the business was a rather upscale retail store for women's clothing and accessories. There are no "adult" signs or banners proclaiming "peep shows," "live entertainment booths," "XXX movies," "live models," "adult massage," or any of the other tasteless come-ons all too familiar from adult entertainment stores that exist in virtually every American city of any size and which one may find scattered along interstates and highways even in rural America.⁷⁵

The trial judge's drive-by impression may overstate the point. Few passers-by would mistake the SOB for anything other than what it was.

Regardless of its look and feel, the SOB was located in a prohibited zone. When Sioux City attempted to enforce its zoning code, the SOB sued, arguing that off-site SOBs lacked the typical crime-related secondary effects associated with SOBs. To counter this argument, Sioux City produced police reports for all crime incidents that occurred within 500 feet of the SOB during the four years between January 1, 2002 and December 31, 2005.

Table 3.5 breaks down these incidents by broad categories for the 793 days before and 668 days after the SOB opened. To control plausible threats to internal and statistical conclusion validity, the City collected analogous police incident reports for an adjacent control area, a 500

⁷⁴ City of Los Angeles v. Alameda Books, Inc, 535 U.S. 425 (2002).

⁷⁵ Doctor John's, Inc. v. City of Sioux City, IA., 389 F.Supp.2d 1096, 1103 (N.D. Iowa 2005), quoting from court's ruling on plaintiff's motion for preliminary injunction.

circle centered on a non-SOB. Because the two circles are tangent to each other and to the same thoroughfare, they have similar traffic flows. And because they have similar mixes of businesses and similar incident rates, their underlying ambient crime risks are similar.

| | SO | SOB | | Control | |
|----------|--------|-------|--------|---------|--|
| | Before | After | Before | After | |
| Property | 10 | 20 | 21 | 26 | |
| Personal | 1 | 3 | 0 | 1 | |
| Other | 6 | 18 | 11 | 9 | |
| Total | 17 | 41 | 32 | 36 | |

Source: R. McCleary and A.C. Weinstein, "Do 'off-site' adult businesses have secondary effects? Legal doctrine, social theory, and empirical evidence." ASC, Atlanta, November 14, 2007.

The odds ratio reported in Table 3.5 expresses the ambient crime risk in the SOB circle as a multiple of the risk in the control circle. The value of 2.33 is interpreted to mean that ambient crime risk more than doubled following the opening of the SOB. The t-statistic associated with this estimate, t=2.22, has a confidence level greater than 0.95, so by the conventional criteria, the effect estimate is statistically significant.

3.6 CONCLUDING REMARKS: THE FISHER REPORT

The SOB-crime relationship is a *scientific fact* because, first, it is predicted by strong criminological theory; and second, because the theoretical predictions have been tested and validated in a broad range of times, places, and situations. The 18 studies listed in Table 3 illustrate this range. The theory has been tested in every geographical region and in rural, urban, and suburban settings; tests of the theory have been based on several quasi-experimental designs and have measured ambient crime risk in several ways. Not withstanding this diversity, all of the empirical tests find that SOBs pose large, significant ambient public safety hazards.

Nevertheless, Dr. Fisher expresses the contrary opinion that the consensus finding of the secondary effects literature is a methodological artifact. Each of the studies that legislatures routinely rely upon is flawed, in Dr. Fisher's opinion. If these flaws were corrected, according to Dr. Fisher, the studies would arrive at very different conclusions; and indeed, more methodologically rigorous studies conducted by Dr. Fisher and his colleagues find no significant secondary effects.

We disagree on both points. First, studies conducted by Dr. Fisher and his colleagues are neither more nor less rigorous than the studies listed in Table 3. Second, despite claims to the contrary, the studies conducted by Dr. Fisher and his colleagues have consistently revealed large, significant secondary effects. See Figures 3.3.1 and 3.3.2 above. Beyond this disagreement, however, Dr. Fisher's methodological arguments against the secondary effects literature appear to be irrelevant to this suit.

Dr. Fisher's methodological critiques assume an idiosyncratic interpretation of *Alameda Books* and *Peek-A-Boo Lounge*, namely that these decisions have somehow raised the evidentiary bar that the County must reach to demonstrate that its ordinances are aimed at reducing secondary effects. To Dr. Fisher's idiosyncratic interpretation of *Alameda Books* and *Peek-A-Boo* has been flatly rejected by the courts:

We do not agree, however, with Lollipop's claim that either *Alameda Books* or *Peek-A-Boo Lounge* raises the evidentiary bar or requires a city to justify its ordinances with empirical evidence or scientific studies."⁷⁷

Dr. Fisher's idiosyncratic interpretation of case law is compounded when he adopts the Paul-Linz-Shafer⁷⁸ argument that a legislature cannot rely on secondary effects evidence that would be inadmissible under the *Daubert* criteria. ⁷⁹ But the courts have rejected this argument too. ⁸⁰

Although the Paul-Linz-Shafer article is well known to SOB plaintiffs, it has had virtually no impact on any scientific or scholarly literature. Excluding self-citations, as of May, 15, 2007, the Linz-Paul-Shafer article was cited only twice in peer-reviewed journals. The methodological rules endorsed by Linz-Paul-Shafer are not derived from primary authorities on design, statistical

⁷⁶ Fisher Report, p. 5.

⁷⁷ Daytona Grand, Inc., v. City of Daytona Beach, Florida No. 06-12022 (11 th Cir. 2007) p. 40.

⁷⁸ Paul, B., Linz, D. & Shafer, B.J. (2001). Government Regulation of Adult businesses Through Zoning and Anti-Nudity Ordinances: Debunking the Legal Myth of Negative Secondary Effects. *Communication Law and Policy*, 6. 2, 355-391.

⁷⁹ Daubert v. Merrell Dow Pharmaceuticals 509 US 579 (1993).

The Paul-Linz-Shafer argument has been rejected by four Circuits. See *G.M. Enters*. *Inc. v. Town of St. Joseph, Wis.*, 350 F.3d 631, 640 (7 th Cir. 2003); *SOB, Inc.*317 F.3d 856 (8th Cir. 2003), *Gammoh v. City of La Habra*, 395 F.3d 114 (9th Cir. 2005); *Daytona Grand, Inc. v. City of Daytona Beach, Florida* No. 06-12022 (11 th Cir. 2007).

hypothesis testing, or criminology. Indeed, we are aware of no methodological experts who would endorse the Linz-Paul-Shafer view of scientific method.

To criticize the validity of a secondary effect study, Dr. Fisher *identifies* some weakness in the study's design and, then, *characterizes* the weakness as a "fatal flaw." Because *all* secondary effect studies are quasi-experiments, *all* have uncontrolled threats to internal validity – or "flaws." Most of these "flaws" have benign consequences, however; and because they have no effect on the study's conclusions, they are *methodologically irrelevant*.

A methodologically relevant "flaw" must have the potential to *change* the outcome of a study. Most methodological "flaws" lack this potential. The potential effects of some "flaws" are *trivially small*, e.g., and can often be ignored. Even when the potential effect of a "flaw" is non-trivial, however, it may lack the potential to change a study's outcome. If the "flaw" makes a large secondary effect larger or a small effect smaller, e.g., the broad inference drawn from the study will be unchanged. Even if the "flaw" had the potential to change a study's findings, the "flaw" must have the potential to generate a spurious secondary effect where none exists to be methodologically relevant in the secondary effects context.

If a "flaw" *obscures* the presence of a secondary effect, on the other hand, it favors the plaintiff at the expense of the defendant. Dr. Fisher's methodological critiques assume that the "flaws" he identifies have the potential to generate spurious secondary effects. In fact, most of the "flaws" that he identifies have the opposite effect. This is certainly true of Dr. Fisher's first and third "minimal requirements for quasi-experimental designs." 81

- Dr. Fisher faults the designs of many secondary effects studies because the "study and control areas are not well matched." Barring scientific fraud, study-control matching errors invariably *obscure* a secondary effect, making it appear *smaller* than it truly is.⁸²
- Dr. Fisher faults the designs of many secondary effects studies because crime was not measured "for a sufficient period of time for the statistical differences to validly reflect the impact of adult businesses." But barring scientific fraud again, insufficiently large samples invariably *obscure* a secondary effect, making it appear *smaller* than it truly is. 83

⁸² We give a short mathematical proof of this claim in Appendix 3.

⁸¹ Fisher Report, pp. 8-9.

⁸³ This is a consequence of the Central Limit Theorem. For a proof, see Stuart, A. and J.K. Ord, *Kendall's Advanced Theory of Statistics, Volume I.*, Chapter 7.35.

This same argument applies to the second of Dr. Fisher's three "minimal requirements for quasi-experimental designs," but with one qualification. Dr. Fisher notes that:

...some of the "foreign" studies concede that the adult businesses were subjected to heightened scrutiny or "proactive policing" during the period from which data was [sic] derived. This obviously invalidates these data for comparisons with control areas where ordinary levels of police scrutiny were maintained.⁸⁴

Most criminologists would agree that proactive policing can (and ordinarily *will*) generate higher numbers of "victimless" vice crimes, drugs, prostitution, etc. Most criminologists would also agree that proactive policing will *reduce* robbery, loitering, assault, vandalism, theft, and all of the other non-"victimless" crimes that weigh heavily in any secondary effect.

In sum, Dr. Fisher's methodological critique of the secondary effects studies routinely relied upon by legislatures consists largely of *identifying* some "flaw" in a study. Because these studies are all quasi-experiments, and because *every* quasi-experiment has at least one "flaw," this is a red herring. After identifying a methodological "flaw," however, Dr. Fisher presents no evidence to suggest that the "flaw" has the potential to generate a spurious adverse secondary effect. In fact, virtually all of the methodological "flaws" identified by Dr. Fisher lack this potential.

4. THE PALM BEACH COUNTY DATA

We are now ready to consider the crime-related secondary effects of Palm Beach County SOBs. To demonstrate that Palm Beach County SOBs do *not* have crime-related secondary effects, the Danner Report compared crime statistics at SOBs that offer live entertainment and serve alcohol ("adult cabarets") to the analogous statistics at non-SOB ("cabarets"). Because the salient difference between the two business categories is adult entertainment, differences in their crime statistics can be interpreted as secondary effects estimates. As Dr. Danner notes:

[I]t was an assumption of the research design that these two samples are reasonable comparable in that they both contain area businesses that serve alcohol to patrons and attempt to encourage an atmosphere of relaxed inhibitions and socialization.⁸⁵

Although there may be problems with this assumption, especially at the extreme, our analyses rest on the same assumption.

⁸⁴ Fisher Report, p. 9.

⁸⁵ The Danner Report, p. 4 (counting the title page as p. 1).

Table 4 lists nine SOB adult cabarets (in red) and six non-SOB cabarets (in blue) whose crime statistics were used in our analyses. This sample includes one SOB ("Cupid's") that was not included in Dr. Danner's sample and substitutes one non-SOB control ("Club 109") for a non-SOB control ("Club 901") that appears to be misidentified in the Danner Report. The differences between our two samples are relatively minor and do not affect the substantive conclusions drawn from our analyses.

Although our analyses use the same SOB-control contrast, our design differs from Dr. Danner's in two crucial respects. First, whereas Dr. Danner analyzes 911 calls-for-service, we analyze crime incident reports from 2001-2005 filed by the Palm Beach County Sheriff's Office. Second, whereas Dr. Danner limits his analysis to 911 calls to the SOB and control addresses, our analyses include crime incident reports to all addresses within 1,100 feet of the SOB and control addresses. In our opinion, Dr. Danner's analyses of address-specific 911 calls fail to capture the essence of *ambient crime risk*, the kernel of a crime-related secondary effect. We will elaborate on this point after we report the substantive results of our analyses.

Table 4 - SOB and Control Sites

SOBs

T's Lounge, 312 S. Congress Landing Strip, 383 N. Military Mermaid Bar, 1211 S. Congress Flash Dance, 4458 Purdy Sugar Daddy's, 704 S. Military Club Diamonds, 1000 N. Congress Cheetah, 3342 Shawnee Club Peek-A-Boo, 3174 Lake Worth Cupid's, 4430 Forest Hill ^a

Controls

Club 109, 109 S. Olive b Club 35 Sunset, 609 8th Coco Bongo, 2677 Forest Hill Monkey Club, 219 Clematis OHM Lounge, 124 N. Dixie Spanky's, 500 Clematis Gatsby's, 901 Village c

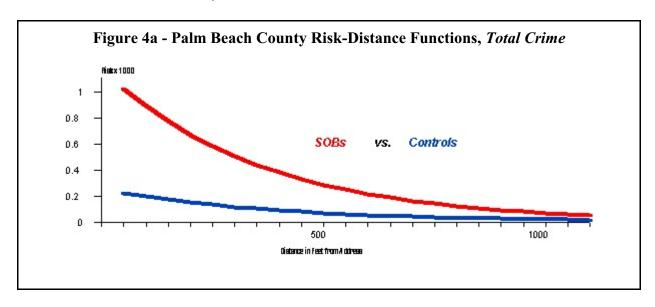
"Cupid's" was excluded from the Danner Report's sample.
 "Club 109" was misidentified in the Danner the Report as "Club 901".
 "Gatsby's" was misidentified in the Danner Report as "Beach".

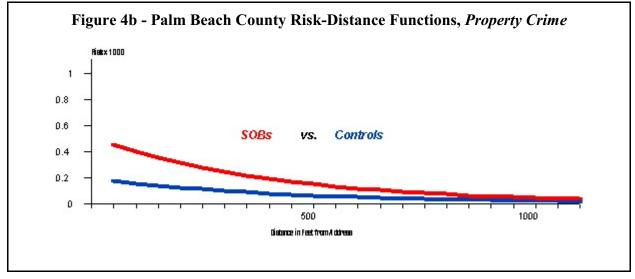
Figure 4a plots the total crime risk-distance relationship for SOBs (in red) and controls (in blue). Risk-distance plots are often used to document the ambient crime risks at "nuisance" sites, especially SOBs.⁸⁶ Technical details of this plot, including the calculation and

⁸⁶ See, e.g., McPherson, M. and G. Silloway. *An Analysis of the Relationship between Adult Entertainment Establishments, Crime, and Housing Values*. Minnesota Crime Prevention Center, Inc. October, 1980.

interpretation of the numbers (i.e., "risk x 1000"), are described in the subsequent sections. For the present, ignoring these technical details, two conclusions jump out of the risk-distance functions.

• In terms of total crime, the SOBs (red) and non-SOB controls (blue) are risky places. As one moves closer to an SOB or non-SOB address, the risk (defined loosely, as the probability of becoming a crime victim) rises. As one moves away, the risk diminishes.

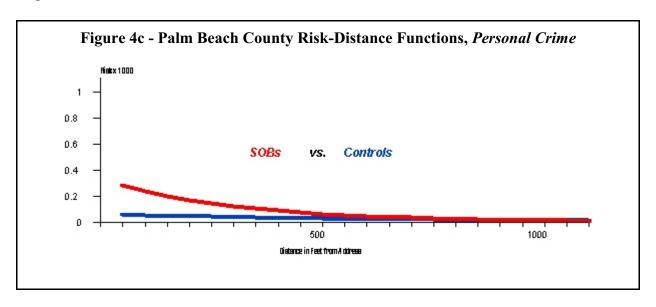


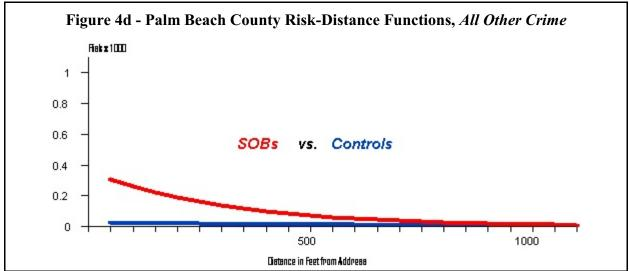


• Nevertheless, SOB sites are much riskier than non-SOB control sites. At a distance of 500 feet, approximately a long city block, victimization risk at an SOB site is more than four times the risk at a control site. At 1,000

feet, the risk is substantially lower for both sites. But even at that distance, SOB sites are 3.5 times riskier than control sites.

Although the risk-distance functions plotted in Figure 4a are visually striking secondary effects evidence, graphic images can be manipulated to exaggerate the magnitude of an effect. Tests of statistical significant are used to guard against manipulations of this sort. In fact, the SOB-control difference plotted in Figure 4a is statistically significant by the conventional criterion of 95 percent confidence.





Figures 4b-d plot the analogous risk-distance functions for three complementary crime categories. Total crime can be broken down into property crime (burglary, theft, vandalism, etc.), personal crime (robbery, assault, etc.), and a residual category of all other crime (including most

notably, vice crimes).⁸⁷ The categories in Figures 4b-c are presented to demonstrate that the SOB-control difference extend across a broad range of crime categories, reflecting the diversity of offenders who are attracted to SOB sites. This is not the only possible taxonomy, of course; it is a reasonable taxonomy, however, and it is easily explained. It appears that our general finding holds regardless of the taxonomy.

Sections 4.1-4.5 describe technical details, including the statistical assumptions of the risk-distance functions plotted in Figures 4a-d, the crime incident data, the estimation algorithms, and the interpretation of statistical results. These technical details are important to readers who intend to replicate or criticize our findings. Most readers will not appreciate these technical details, however. Those readers are advised to skim Sections 4.1-4.5 and go to Section 4.6 where we comment further on the Danner Report.

4.1 THE STATISTICAL MODEL

The statistical results plotted in Figures 4a-d are derived from statistical analyses based on the Poisson family of models. Our development of the analytic models and results begins with a discussion of *crime risk*. To the individual, the notion of crime risk is associated with vague feelings about the probability of becoming a victim. From vicarious experience then, the individual knows to avoid exceptionally risky times (late night) and places (dark alleys). To translate vague feelings into precise numbers, we can equate crime *risk* with the annual crime *rates* reported in the news media.

| TABLE 4.1 - UCR | Robberies fo | or Two Florid | a Counties, | YEAR 2000 |) |
|-------------------|--------------|---------------|-------------|--------------|-------------|
| | Robberies | Population | Rate | Area | Rate |
| Palm Beach County | 2,369 | 1,131,184 | 0.0021 | 1,974 | 1.2 |
| Dade County | 9,138 | 2,253,362 | 0.0041 | <i>1,946</i> | 4. 7 |

Table 4.1 reports robbery rates in 2000 for Palm Beach and Dade Counties. The *per capita* robbery rates (in red) were 0.0021 and 0.0041. For purely aesthetic reasons, the news media report these rates as whole numbers per 1,000 residents. So the Palm Beach and Dade County rates could be expressed identically as 2.1 and 4.1 robberies per 1,000 residents per year. Because *per capita* rates have practical advantages, however, that metric is preferred.

In either the *per capita* or per 1,000 metric, compared to Palm Beach County, Dade County is nearly twice as *risky*. The risk ratio statistic makes this point:

⁸⁷ The crime code definitions are reported in Appendix 2.

Risk Ratio =
$$0.0041 / 0.0021 \approx 1.95$$

To interpret this ratio, imagine a hypothetical tourist who spends a week in both counties. This tourist is twice as likely to be robbed in Dade County. The risk is exceeding low in either county, of course. This point is made clear by the waiting time statistic. In Palm Beach County, a hypothetical average tourist will spend more than 476 years waiting to be robbed:

Waiting Time =
$$1 / 0.0021 \approx 476.2$$
 years

In Dade County, on the other hand, the wait is "only" 244 years:

Waiting Time =
$$1 / 0.0041 \approx 243.9$$
 years

The waiting time statistic illustrates a practical advantage of *per capita* rates; mean (or average) waiting time is the inverse of the *per capita* rate.

This relationship depends on the two simple Poisson assumptions of *homogeneity* and *independence*. The homogeneity assumption requires that the individual's victimization risk be constant from time to time. However, in fact, risk varies by time of day, day of the week, and so forth. Because the hypothetical tourist cannot be in two counties at the same time, comparing risk across counties requires imagination.

Spatial heterogeneity is a more problematic assumption. The right-hand columns of Table 4.1 (in blue) report *ambient* crime risks for Palm Beach and Dade Counties. These ambient crime rates are calculated as the ratio of robberies per year to land area. At the scale of the two counties – slightly less than 2,000 square miles – ambient crime risk is meaningless. Indeed, "bad" parts of low-risk counties are more dangerous to the hypothetical tourist than "good" parts of high-risk counties.

Fortunately, at the smaller geographical scales that are relevant to this secondary effect phenomenon, the consequences of heterogeneity vanish. Given a reasonably small area – say, a few city blocks – a simple ambient crime rate captures all of the essential features of crime risk. We will elaborate on this point shortly.

4.2 THE POISSON DENSITY FUNCTION

In the early 19th Century, French mathematician, S.D. Poisson developed an interest in the

scattered distribution of crimes across Paris neighborhoods. Poisson proposed the probability density function that bears his name to describe the spatial scatter of crime incidents. Briefly, if x is the number of crimes that occur in a neighborhood (or any other fixed area) during a year (or any other fixed period of time), the probability that exactly k crimes will occur in the neighborhood during the next year is given by the Poisson density function,

Prob(x = k) =
$$\lambda^k e^{-k} / k!$$
 where λ is the crime rate⁸⁹

To illustrate how this density function works, in 2000, the robbery rate in Dade County was

$$\lambda = .0041$$
 per capita robberies

Plugging this mean into the Poisson density function, the probability that a randomly selected Dade County resident will *not* be robbed in the next year is

$$Prob(x = 0) = (0.0041)^0 e^{-0.0041} / 0! \approx 0.99591$$

Or in other words, 99.59 percent of the resident population will *not* experience a robbery next year. The proportion who will experience k=1 robbery is,

$$Prob(x = 1) = (0.0041)^1 e^{-0.0041} / 1! \approx 0.00408$$

which, not surprisingly, is the *per capita* robbery rate. A very small (and unfortunate) proportion of these cases will experience a second robbery. For k=2 robberies,

$$Prob(x = 2) = (0.0041)^{2} e^{-0.0041} / 2! \approx 0.00000584$$

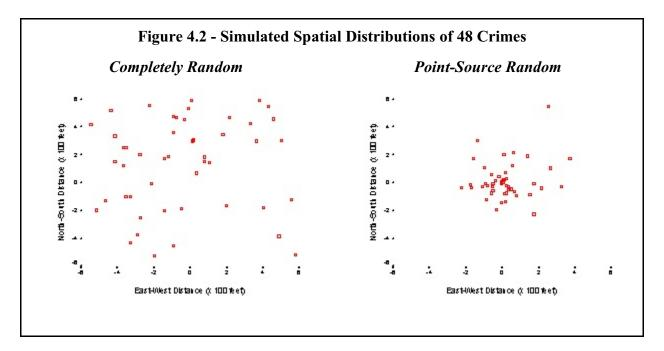
and so forth. Using the same Poisson density function, one can calculate the proportion of individuals who experience k = 3, 4, ... robberies. The proportions approach zero rapidly.

These probabilities apply to a randomly selected individual who spends a year wandering the streets of Dade County. This way of thinking about crime rates is inherently temporal or longitudinal. The same Poisson density function can be used to calculate the probabilities of

⁸⁸ Published in 1837 as *Recherches sur la probabilité des jugements en matière criminelle et matière civile*. Although one probably exists, no English translation is found on Amazon.com. In any event, the history and technical details are given in F. Haight, *Handbook of the Poisson Distribution* (John Wiley and Sons, New York 1967).

⁸⁹ The Poisson mean, λ (lambda), is estimated in the ordinary way. If there are $\sum x$ crime incidents scattered over N city blocks in a given year, then $\lambda = \sum x / N$ incidents per city block per year. To evaluate the Poisson density function for k=0 crimes, remember that λ^0 =0!=1.

inherently spatial phenomena, however. To illustrate, the simulated Poisson processes in Figure 4.2 have distributed or scattered 48 crime incidents across virtually identical 1,210,000 square-foot neighborhoods. Although both Poisson distributions were generated with the same crime rate (λ =48 crimes/area/year), in terms of their visual appearance, the two distributions are as different as night and day.



The left-hand distribution in Figure 4.2 is *completely random*.⁹¹ Crime risk is distributed evenly across the blocks of this neighborhood. The right-hand distribution has the same crime rate but risk emanates from a point-source, hence the name *point-source random*.⁹² As one moves away from the point-source, risk diminishes exponentially. Spatial distributions of this type rarely arise by chance alone: rather, they are typically generated by point-sources such as

 $^{^{90}}$ In this instance, since there are 48 crime incidents scattered over an area of 1,210,000 square feet, $\lambda = 48/1,210,000 \approx 0.00004$ incidents per square foot.

 $^{^{91}}$ P.J. Diggle (*Statistical Analysis of Spatial Point Patterns, 2nd Ed.*. Arnold, 2002) uses "complete spatial randomness" as a synonym for "Poisson." The Cartesian (X_i , Y_i) co-ordinates of the ith *completely random* crime were drawn from a uniform distribution of the segment (-6,6).

⁹² The polar (θ_i, δ_i) co-ordinates of the ith *point-source random* crime were drawn from a uniform distribution of the segment $(0,2\pi)$ for θ_i) and an exponential distribution of the segment (0,6) for δ_i). The polar co-ordinates (θ_i, δ_i) translate into the Cartesian plane as $X_i = \delta_i \cos(\theta_i)$ and $Y_i = \delta_i \sin(\theta_i)$.

SOBs.

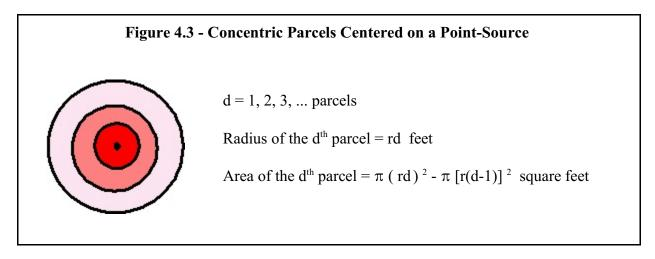
4.3 RISK VS. DISTANCE FROM THE POINT-SOURCE

Under simple Poisson assumptions, an area can be divided into a sample of parcels (i.e., "parcelated") in any useful manner. If the sample is large, the division algorithm can be arbitrary or haphazard. The parcels can be a mix of trapezoids, squares, circles, or any irregular shape and no two parcels need have the same shape or area. The only requirement is that each parcel's area be *calculable*. Given the sample of parcels, the ambient rates are calculated in the ordinary way. Wait a fixed period of time – say, one year. Count the number of crimes that occurred in each of the parcels and divide each parcel's count by its area.

Formally, if CRIME_d denotes the number of crimes that occurred in the d^{th} parcel, then the ambient crime rate for the d^{th} parcel is

$$RATE_d = CRIME_d / AREA_d$$

where Area d is the surface area of the dth parcel. Rate d is a property of the dth parcel. Unlike the *per capita* crime rates that we read about in newspapers, this ambient rate has no inevitable consequences for individuals. If Rate d is particularly high, individuals can avoid the risk by avoiding the dth parcel (and other "bad" neighborhoods).



When ambient risk emanates from a point-source, a sensible division algorithm results in a set of concentric circular parcels as shown in Figure 4.3. Noise is a good model of ambient crime risk in many respects. Noise emanates from its point-source in all directions, for instance, and decays rapidly with distance. So does ambient crime risk when it emanates from a source such as, in this instance, an SOB. Like noise, ambient crime risk emanates in all directions and diminishes with distance from the point-source. In the real world, of course, an orderly emanation process will be distorted by buildings, walls, and other obstacles. If we have a

reasonably large sample of point-sources, however, the effects of these obstacles will "average out," revealing the expected ambient risk pattern.

To construct the risk-distance functions that were plotted in Figures 4a-d, we first constructed concentric parcels around each of the nine SOB and seven non-SOB control sites. Each of the d=22 concentric parcels were separated by radii of r=50 feet. We then counted the number of crime incidents recorded in each the concentric parcels and, from these counts, estimated crude Poisson rates for the parcels. The final step consisted of regressing the rates on a set of explanatory variables. The regression results allow us to test the "best" risk-distance estimates for statistical significance

4.4 THE POISSON REGRESSION MODEL

Our model is an application of a statistical model developed by Stiger and McCleary for a similar problem on an isolated site. ⁹³ To adapt the Stiger-McCleary model to the required multisite case, we incorporated appropriate error terms for each of the sites. The resulting family of models are known, variously, as Poisson hierarchical, ⁹⁴ multi-level, ⁹⁵ or random co-efficient models. ⁹⁶

In its simplest form, the model equates the number of crime incidents in the ith concentric parcel with the *area* of the parcel and the *distance* of the parcel from the SOB. That is, for any of our sites,

$$\lambda_i$$
 = function (Area_i, Distance_i) $i = 1,..., 22$ concentric parcels

To take advantage of maximum likelihood theory, 97 we specify a conventional log-linear ("link") function between λ_i and Distance $_i$. Thus,

$$Log \ (\lambda_i \mid Area_i) \quad = \quad \beta_0 + \beta_1 \ Distance_i + \tau_i \qquad where \ \tau_i \sim N(\mu, \, \varphi)$$

⁹³ In "Confirmatory spatial analysis by regressions of a Poisson variable," (*Journal of Quantitative Anthropology*, 1989, 2:13-38) Mark Stiger and Richard McCleary model the spatial distribution of bones at an archaeological site.

⁹⁴ Bryk, A.S. and S.W. Raudenbush. *Hierarchical Linear Models: Applications and Data Analysis Methods*. Sage, 2002.

⁹⁵ Goldstein, H. *Multilevel Statistical Models*, 2nd Ed. Halsted Press, 1995.

⁹⁶ Longford, N.T. Random Coefficient Models. Oxford University Press, 1993.

⁹⁷ McCullagh, P. and J.A. Nelder. *Generalized Linear Models*, 2nd Edition. Chapman and Hall, 1989.

The stochastic term τ_i accounts for the effects of the many small measurement errors that accrue from various sources. Because there are 16 distinct sites, nine SOBs and seven non-SOB, we add another subscript to the simple model. Thus,

Log
$$(\lambda_{ij} \mid Area_i) = \beta_0 + \beta_1$$
 Distance $j + \tau_{ij} = 1, ..., 16$ SOB sites

Adding a second subscript allows for (i x j = $22 \times 16 =$) 352 distinct Poisson means. Hypothetically, the distinct Poisson means (λ_{ij}) covary with the type of site (SOB vs. control), distance from the site, and possibly by the interaction of site-type and distance. Incorporating these two variables into the model,

$$Log(\lambda_{ij} \mid Area_{ij}) = \beta_0 + \beta_1 Distance_{ij} + \beta_2 SOB_{ij} + \beta_3 (SOB_{ij} \times Distance_{ij}) + \tau_{ij}$$

Coding SOB $_{ij}$ as a dichotomous (0,1) indicator allows parameters β_2 and β_3 to be interpreted as an SOB-specific intercept and slope, respectively. If Palm Beach County SOBs have no crime-related secondary effects, then the null hypothesis corresponds to,

$$H_0$$
: $\beta_2 = \beta_3 = 0$

To test H_0 we compare β_2 and β_3 to the value of τ_{ij} . Finally, independent of all other considerations, to account for site-specific variance, each of the 16 SOB non-SOB sites is allowed its own stochastic term. Conceptually, this can be written as

$$Log(\lambda_{ij} \mid Area_{ij}) = \zeta_j + \beta_1 Distance_{ij} + \beta_2 SOB_{ij} + \beta_3 (SOB_{ij} \times Distance_{ij}) + \tau_{ij}$$

where $\zeta_{j} \sim \Gamma(\beta_{0}, \psi)$.

4.5 ANALYTIC RESULTS

Parameter estimates from XTPOISSON in Stata Version 9.2 are reported in Tables 4.5a-d for total, property, personal, and all other crime respectively. The columns of these tables are defined as follows:

- The numbers in the column labeled "β" are the actual regression parameter estimates. Because these numbers are reported in the natural logarithm metric, their substantive interpretation is difficult.
- The numbers in the column labeled "s(β)" are the associated standard errors derived from maximum likelihood. The ratio of a β to the corresponding s(β) is used to test the statistical significance of an effect.

⁹⁸ The Stata 9.2 output for these models is found in Appendix 1.

- The numbers in the column labeled " $t(\beta)$ " are the ratios of the corresponding β and $s(\beta)$. Under the null hypothesis, absolute values of $t(\beta)$ larger than 2.0 are statistically significant at the conventional 95 percent confidence level.
- The column of numbers labeled "exp(β)" are exponentiated parameter estimates. Whereas a β is difficult to interpret, exp(β) is interpreted as the multiplicative effect of the variable.
- The value of "X²" reported in the last row of each table tests the null hypothesis that the parameters associated with SOBs, β_2 and β_3 , are not different than zero. If $\beta_2 = \beta_3 = 0$, there is no difference between the risk-distance functions of SOBs and non-SOBs.

Because all four of the X^2 values reported in Tables 4a-d occur by chance with probabilities smaller than 0.05, the null hypothesis,

$$H_0$$
: $\beta_2 = \beta_3 = 0$

is rejected at the conventional 95 percent confidence level for all four crime categories. It is highly improbable that the ambient crime risk differences between SOBs and non-SOBs are due to chance. Instead, the evidence leads to the strong conclusion that there are large and statistically significant secondary effects associated with SOBs in Palm Beach County.

| | β | $s(\beta)$ | $t(\beta)$ | $\exp(\beta)$ |
|---|---------|------------|------------|---------------|
| Constant (β ₀) | -8.2889 | 0.2894 | -28.64 | .00025 |
| Distance (β_1) | -0.0026 | 0.0001 | -24.63 | .99743 |
| SOB (β_2) | 1.5461 | 0.3825 | 4.04 | 4.69293 |
| SOB • Distance (β ₃) | -0.0003 | 0.0001 | -2.32 | .99974 |

The magnitudes of the secondary effects are difficult to express as a single number. In each of Tables 4a-d, the value of $\exp(\beta_2)$, corresponding to the dichotomous variable SOB, is interpreted as the multiplicative secondary effect at the site itself (i.e., when Distance equals zero feet). For total crime then, the value of $\exp(\beta_2) = 4.69293$ is interpreted to mean that the average SOB has approximately 4.7 time greater victimization risk than the average non-SOB control; or in other words, that the crime rate at the average SOB is 4.7 time higher than the crime rate at the average non-SOB control.

| | | | `• ′ | $\exp(\beta)$ |
|--|---------|--------|--------|---------------|
| Constant (β_0) | -8.5563 | 0.3462 | -24.72 | .00019 |
| Distance (β_1) | -0.0023 | 0.0001 | -21.07 | .99773 |
| SOB (β_2) | 0.9774 | 0.4591 | 2.12 | 2.65766 |
| SOB • Distance (β ₃) | -0.0002 | 0.0001 | -1.67 | .99979 |

| | β | $s(\beta)$ | $t(\beta)$ | $\exp(\beta)$ |
|--|---------|------------|------------|---------------|
| Constant (β ₀) | -9.7092 | 0.3941 | -24.63 | .00006 |
| Distance (β_1) | -0.0017 | 0.0002 | -10.45 | .99834 |
| SOB (β_2) | 1.6912 | 0.5196 | 3.25 | 5.42586 |
| SOB • Distance (β ₃) | -0.0016 | 0.0002 | -8.77 | .99835 |

| | β | $s(\beta)$ | $t(\beta)$ | $\exp(\beta)$ |
|-----------------------------------|----------|------------|------------|---------------|
| Constant (β ₀) | -10.5222 | 0.3187 | -33.02 | .00003 |
| Distance (β_1) | -0.0014 | 0.0002 | -6.43 | .99855 |
| $SOB(\beta_2)$ | 2.5986 | 0.4044 | 6.43 | 13.44444 |
| SOB • Distance (β_3) | -0.0018 | 0.0002 | -7.20 | .99824 |

Moving away from the site, the magnitude of the secondary effect decays exponentially at the rate of $exp(\beta_3)$. Specifically, at a distance of Z feet from the SOB site, the magnitude of the secondary effect is,

$$\exp(\beta_2) \times \exp(\beta_3)^{Z}$$

Thus, for total crime again, the value of $\exp(\beta_3)$ = .99743 implies that, at 500 feet from the SOB site, the secondary effect has decayed to

$$4.69293 \text{ x } (.99743)^{500} \approx 1.30$$

At a distance of 500 feet then, the average SOB has approximately a 1.3 times greater crime risk than the average non-SOB control.

4.6 CONCLUDING REMARKS: THE DANNER REPORT

Analyzing official crime data from the Palm Beach County Sheriff's Department, we find that Palm Beach County SOBs have large, significant crime-related secondary effects. Analyzing another set of crime data, however, Dr. Danner finds that the crime-related secondary effects of SOBs are no larger than the analogous effects of non-SOB controls. The difference between our finding and Dr. Danner's finding can be attributed to differences in the measures of crime and ambient risk.

Whereas we have used crime incident reports to measure crime, Dr. Danner uses 911 calls-for-service. And whereas we measure ambient risk in a relatively large area around the SOB and non-SOB sites, Dr. Danner measures address-specific risk. To analyze his data, Dr. Danner rank-orders the sample of SOB and non-SOB control addresses on two types of 911 calls recorded at the address. For crime-related calls, Dr. Danner finds that SOB addresses have a monthly average of 2.5 calls, compared to 2.9 for non-SOB control addresses. For public order calls, SOB addresses have 3.1 calls per month, compared to 2.0 for non-SOB control addresses. Dr. Danner concludes that his analysis:

... does not provide compelling evidence that the addition of various levels of nude dancing to the 'nightclub type environment' produces a pattern of crime and public disorder that appears to be uniquely attributable to the adult cabaret category of business and that the generalization contained in the 'Finding of Fact' section of the Palm Beach County Adult Entertainment ordinance must be called into question by the findings of this research.⁹⁹

There are three fundamental problems with this conclusion. First, by failing to subject these differences to tests of statistical significance, Dr. Danner has violated a crucial methodological rule endorsed by Dr. Fisher.¹⁰⁰ Ignoring this problem, Dr. Danner's analyses assume that a secondary effect is restricted to the address of the site. If the effect "seeps out" across the

⁹⁹ Danner Report, p. 8.

Dr. Fisher faults the 1986 Austin, TX report on similar grounds: "This problem is made worse by the failure of the authors to perform any tests of statistical significance to determine whether these differences reflect anything more than chance or random variation" (Fisher Report, p. 11).

neighborhood, on the other hand, his secondary effect estimates are biased in an unknown way. The risk-distance functions plotted in Figures 4a-d raise this point. But even ignoring that problem, Dr. Danner's analyses assume that 911 calls-for-service are an acceptable measure of crime risk and that assumption is unwarranted.

All large police agencies, including the Palm Beach County Sheriff's Office, record 911 calls for planning and budgeting purposes. ¹⁰¹ In a pinch, 911 databases can generate "quick and dirty" snapshots of crime problems. In the long run, however, police agencies use crime incident reports to measure crime risk. Criminologists have the same views. The low reliability and biases of 911 calls are so well known and so widely accepted that criminological journals no longer publish research that uses 911 calls to measure crime risk. ¹⁰²

Nevertheless, 911 calls-for-service seem to be the preferred secondary effect measure for SOB plaintiffs. There are at least three reasons why an SOB plaintiff might prefer 911 calls to a more compelling and defensible measure of ambient crime risk:

- Because relatively few "victimless" crimes (drugs, prostitution, etc.) come in through 911 channels, 911 calls understate the incidence of these crimes by a large factor.
- Due to their lower reliability, 911 calls make *substantively large* secondary effect estimates *statistically small*. 103

¹⁰¹ These common uses of 911 calls are discussed in most undergraduate policing texts. See, e.g., Roberg, R.R., J. Crank and J. Kuykendall, *Police and Society*. Wadsworth, 1999.

¹⁰² See, e.g., McCleary, R. and J.W. Meeker. *Journal of Sex Research*, 2006, 43:194-6. They explain: "Modern criminologists do not use calls-for-service to measure crime or crime risk. In 2000-2004, the official journals of the two national criminology professional associations, *Criminology and Justice Quarterly*, published 245 articles. Of the 100 that analyzed a crime-related statistic, 98 analyzed Uniform Crime Reports and/or surveys; two analyzed calls-for-service, but even in these two cases, calls-for-service were not used to measure crime or crime risk" (p. 196.)

¹⁰³ McCleary and J.W. Meeker (*Journal of Sex Research*, 2006, 43:194-6) demonstrate this property of 911 calls in a San Diego secondary effects study. In that study, Dr. Daniel Linz and his colleagues find that, compared to control areas, SOB areas have 15.7 percent more callsfor-service; but since the difference is not statistically significant, Dr. Linz *et al.* conclude that the "true difference" is zero. Correcting for the reliability of calls-for-service, McCleary and Meeker show that the secondary effect is highly significant.

• Finally, in many cases, the address recorded on a 911 call-record is not the location of the precipitating incident. This geo-coding convention can be used to mask an address-specific public safety hazard.

This last problem merits special comment. If a business is familiar with the coding conventions, 911 records can be manipulated to make the business look more or less in need of police service. To build a case for more police service, the proprietor can complain to the police about problems that might otherwise be handled informally. Or alternatively, to mask a public safety hazard, the proprietor can handle problems informally, thereby creating fewer 911 records and making the business seem safer than it actually is.

Manipulations of this sort are legal, strictly speaking. At the extreme, manipulating the 911 record-keeping system crosses the line. In a recent Manatee County case, for example, an SOB bribed at least two deputies to illegally circumvent and/or to falsify 911 records.

Another Manatee deputy, Daniel E. Martin, 35, told sheriff's investigators that one of the Cleopatra's door girls had his cell phone and would call him personally to quell customer disturbances ... Former Manatee deputy Joshua R. Fleischer, 25, who resigned this month, told a detective that whenever he was dispatched to Cleopatra's for a disturbance he listed the address as the "3900" block of U.S. 41 – deliberately misidentifying the actual address in the 3800 block. Fleischer, according to the detective, did not want his reports associated with the club. 104

The investigation into this scandal has spread to surrounding counties. The relevant point, for our purposes, is that business proprietors who are familiar the geo-coding conventions can (and in Manatee County, at least, *do*) attempt to manipulate the system.

We could continue to list the problems posed by using 911 calls to measure ambient crime risk. Recent case law obviates the need to do so, however. At least four Circuits have rejected attempts by plaintiffs to use local studies based on 911 calls-for-service (also called Computer Assisted Dispatch CAD) data to cast direct doubt on an ordinance that the local government supported with evidence of the sort relied upon by the County. ¹⁰⁵ In short, analyses

¹⁰⁴ StripClub News, September 22nd, 2006, "Investigation tied to strip club leads to resignations and charges."

¹⁰⁵ The 11th Circuit in *Daytona Grand 2* pointed out the limitations of 911 calls *Supra* note 29 at 44-46. In footnote 33 of that case the court noted three other circuits that have rejected attempts by plaintiffs to use studies based on 911 calls to cast direct doubt on an ordinance: *Gammoh v. City of La Habra*, 395 F.3d 1114, 1126-27 (9th Cir. 2005), *G.M. Enter., Inc.*, 350 F.3d 631, 639 (7th Cir. 2003), and *SOB, Inc.*, 317 F.3d 856, 863 & n.2 (8th Cir. 2003).

of these data are not sufficient to meet the standards required under *Alameda Books* to cast doubt on the evidence proffered by the County to support the ordinance.

5. DATA, REFERENCES, AND AUTHORITIES

5.1 SITE VISITS

On June 1st and 2nd, 2006, Drs. Jenness and Meeker visited Palm Beach County. On the evening of June 1st, 2006, they inspected SOB sites, accompanied by a representative of the County Planner's Office. Drs. Jenness and Meeker observed the interiors of each SOB as well as the surrounding neighborhoods. On June 2nd, 2006, they met with County officials, including employees of the County Planner's Office, the Sheriff's Office, and senior members of the vice-squad charged with policing vice in the County. The purpose of these meetings was to secure maps of the County and machine-readable crime incident reports. On June 2nd, 2006, they also toured the County, accompanied by a representative of the City Planner's Office, to observe both the SOB and control sites used in the analysis reported in Section 4.

5.2 CRIME DATA

To determine whether Palm Beach County SOBs have crime-related secondary effects, we collected official crime data from the Palm Beach County Sheriff's Office. Specifically, we collected and thereafter geo-coded all crime incident reports from 2001-2005 that occurred in the Sheriff's jurisdiction (i.e., in the county rather than in a city municipality). The Palm Beach County Sheriff officially reported 300,925 crimes in the county during this five year period. We successfully geo-coded 220,356 of those incidents. The resulting 73.2% hit rate on the addresses is considered acceptable. For purposes of analyses, the crime incident reports were coded as property, personal, and all other crime. The definitions of these categories are given in an appendix. Proximity to SOB and/or control sites were calculated from the Pythagorean theorem using a common arbitrary origin point.

5.3 METHODOLOGICAL AND STATISTICAL AUTHORITIES

- Bryk, A.S. and S.W. Raudenbush *Hierarchical Linear Models: Applications and Data Analysis Methods* Sage 2002.
- Cameron, A.C. and P.K. Trivedi. *Regression Analysis of Count Data, Econometric Society Monograph30*. (Cambridge U Press, 1998).
- Campbell, D.T. and J.C. Stanley, *Experimental and Quasi-Experimental Designs for Research* (Rand-McNally, 1966).
- Cohen, J. Statistical Power Analysis for the Behavioral Sciences, 2nd Ed. (L.E. Erlebaum Associates, 1988)

- Cohen, J and P. Cohen. *Applied Multiple Regression / Correlation Analysis for the Behavioral Sciences*. (LEA, 1975).
- Cook, T.D. and D.T. Campbell, *Quasi-Experimentation: Design and Analysis Issues for Field Settings* (Houghton-Mifflin, 1979).
- Diggle, P.J. Statistical Analysis of Spatial Point Patterns, 2nd Ed. Arnold, 2002.
- Draper, N.R. and H. Smith. Applied Regression Analysis, 3rd ed. (Wiley 1998).
- Feller, W. An Introduction to Probability Theory and its Applications, Volume I, 3rd Ed. (Wiley, 1968 [1st Ed., 1950]).
- Goldstein, H. Multilevel Statistical Models, 2nd Ed. Halsted Press, 1995.
- Greenberg, D.F. Mathematical Criminology (Rutgers U Press, 1979).
- Haight, F. Handbook of the Poisson Distribution (Wiley, 1967).
- Kahane, L. Regression Basics. Sage, 2001.
- Kendall, M. and Alan Stuart, Chapter 22 of *The Advanced Theory of Statistics*, 4th Ed. (Charles Griffin and Co., 1979 [1st Ed., 1946]).
- Lipsey, M. Design Sensitivity: Statistical Power for Experimental Research. (Sage Publications, 1990).
- Longford, N.T. Random Coefficient Models Oxford University Press, 1993.
- McCullagh, P. and J.A. Nelder *Generalized Linear Models, 2ed Edition* Chapman and Hall, 1989.
- Rubin, D. Matched Sampling for Causal Effects. Cambridge University Press, 2006.
- Shadish, W.R., T.D. Cook, and D.T. Campbell, *Quasi-Experimental Designs for Generalized Causal Inference* (Houghton-Mifflin, 2002).
- Stiger, M. And R. McCleary "Confirmatory spatial analysis by regression of a Poisson variable" *Journal of Quantitative Anthropology* 1989, 2:13-38.
- Stuart, A. And J.K. Ord. *Kendall's Advanced Theory of Statistics, Volume I (3rd Ed.)*. London: Oxford University Press, 1986.

5.4 CRIMINOLOGICAL AUTHORITIES

- Akers, R.L. Criminological Theories: Introduction and Evaluation. Los Angeles: Roxbury, 2000.
- Bennett, T., and R. Wright. *Burglars on Burglary: Prevention and the Offender*. (Gower, 1984).
- Clarke R. V. and M Felson. *Routine Activity and Rational Choice: Advances in Criminological Theory* New Brunswick: Transaction Publishers, 1993.
- Cohen, L.E. and M. Felson. Social change and crime rate trends: A routine activity approach. *American Sociological Review*, 1979, 44:588-608.
- Cohen, L.E., J.E. Kluegel and K.C. Land. Social inequality and predatory criminal victimization: An exposition and test of a formal theory. *American Sociological Review*, 1981, 46:505-524.
- Danner, T.A. Violent times: A case study of the Ybor City Historical District. *Criminal Justice Policy Review*, 2003, 14:3-29.
- Feeney, F. Robbers as Decision-Makers. Pp. 53-71 in Cornish D. and R. Clarke (eds.), *The Reasoning Criminal: Rational Choice Perspectives on Offending*. (Springer-Verlag, 1986).
- Felson, M. Crime and Everyday Life, 2nd Ed. Pine Forge Press, 1998.
- Felson, M. Crime and Nature. Sage, 2006.
- Fleisher, M. Beggars and Thieves: Lives of Urban Street Criminals. (U Wisconsin Press, 1995).
- Frank, K. *G-Strings and Sympathy: Strip Club Regulars and Male Desire*. Duke University Press, 2002.
- Garnett, N.S. Relocating Distorder Virginia Law Review, 2005, 91:1076-1134.
- Goldstein, H. Problem-Oriented Policing. Wiley, 1990.
- Katz, J. Seductions of Crime: Moral and Sensual Attractions in Doing Evil (Basic Books, 1988).
- Katz, J. The Motivation of the Persistent Robber. In Tonry, M. (ed.), *Crime and Justice: A Review of Research* (U Chicago Press, 1991).

- Kennedy, L.W. and D.R. Forde. Routine activities and crime: An analysis of victimization in Canada. *Criminology*, 1990, 28:137–152.
- Klinger, D. and G.S. Bridges. Measurement errors in calls-for-service as an indicator or crime. *Criminology*, 1997, 35:529-41.
- McCleary, R. and J.W. Meeker. Do peep shows "cause" crime? *Journal of Sex Research*, 2006, 43:194-196.
- Miethe, T.D. and R.F. Meier, Crime and its Social Context: Toward and Integrated Theory of Offenders, Victims, and Situations Albany, NY: State University of New York Press, 1994.
- Mustaine, E.E. and R. Tewksbury. Predicting risks of larceny theft victimization: a routine activity analysis using refined lifestyle measures. *Criminology*, 1997, 36:829–858.
- National Research Council. *Fairness and Effectiveness in Policing: The Evidence*. National Academies Press, 2004.
- Newman, O. Defensible Space: Crime Prevention Through Urban Design (MacMillan, 1973).
- Roberg, R.R., J. Crank, and J. Kuykendall, *Police and Society* Wadsworth, 1999.
- Roncek D.W. and M.A. Pravatiner "Additional Evidence that Taverns Enhance Nearby Crime" *Social Science Research* 1989, 73:185-188.
- Sanchez, L.E. Sex, violence citizenship, and community: an ethnography and legal geography of commercial sex in one American city. Ph.D. Dissertation, Criminology, Law and Society, University of California, Irvine, 1998.
- Scott, M.S. *Assaults in and Around Bars*. U.S. Department of Justice, Office of Community Oriented Policing. 2002.
- Shaw, C.R. *The Jack-Roller: A Delinquent Boy's Own Story*. University of Chicago Press, 1966 [1930].
- Sherman, L.W., P.R. Gartin and M.E. Buerger. Hot spots of predatory crime: routine activities and the criminology of place. 1989, *Criminology*, 27:27–56.
- Shover, N. Great Pretenders: Pursuits and Careers of Persistent Thieves. (Westview, 1996).
- Skogan W.G. Disorder and Decline: Crime and the Spiral of Decay in American Neighborhoods. University of California Press, 1992.

- Wilson, J.Q. and G.L. Kelling. Broken windows: The police and neighbor-hood safety. *Atlantic Monthly*, 1982, 249:29-38.
- Wright, R.T. and S.H. Decker. *Armed Robbers in Action: Stickups and Street Culture* (Northeastern U Press, 1997).

5.5 ALCOHOL-EROTICA AUTHORITIES

- Davis, K.C., J. Norris, W.H. George, J. Martell, and R,J. Heiman. Men's likelihood of sexual aggression: The influence of alcohol, sexual arousal, and violent pornography. *Aggressive Behavior*, 2006 (in press).
- Davis, K.C., J. Norris, W.H. George, J. Martell, and R.J. Heiman. Rape myth congruent beliefs in women resulting from exposure to violent pornography: effects of alcohol and sexual arousal. *Journal of Interpersonal Violence*, 2006 (in press).
- Norris, J., K.C. Davis, W.H. George, J. Martell, and J.R. Heiman. Alcohol's direct and indirect effects on men's self-reported sexual aggression likelihood. *Journal of Studies on Alcohol*, 2002, 63, 688-695.

5.6 SECONDARY EFFECT STUDIES RELIED UPON BY LEGISLATURES

- Amarillo, TX, 1977. A Report on Zoning and Other Methods of Regulating Adult Entertainment in Amarillo. City of Amarillo Planning Department, September 12th, 1977.
- Austin, TX, 1986. *Report on Adult Oriented Businesses in Austin*. Office of Land Development Services, May 19th, 1986.
- Centralia, WA, 2004. Crime Risk in the Vicinity of a Sexually Oriented Business: A Report to the Centralia City Attorney's Office. Richard McCleary, Ph.D. February 28, 2004.
- Crime-Related Secondary Effects Of Sexually-Oriented Businesses. Report to the Board of County Commissioners, Manatee County, FL, R. McCleary, April 5th, 2005.
- Dallas, TX, 1997. An Analysis of the Effects of SOBs on the Surrounding Neighborhoods in Dallas, Texas. Peter Malin, MAI. April, 1997.
- Daytona Beach, FL, 2004. Evaluating Potential Secondary Effects of Adult Cabarets in Daytona Beach Florida: A Study of Calls for Service to the Police in Reference to Ordinance 02-496. D. Linz, R.D. Fisher, and M. Yao. April 7th, 2004.
- Daytona Beach. FL, 2006. A Methodological Critique of Evaluating Potential Secondary Effects of Adult Cabarets in Daytona Beach, Florida: A Study of Calls for Service to the Police

- in Reference to Ordinance 02-496. R. McCleary, May 1st, 2006.
- Ft. Wayne, IN, 2001. *Measurement of Negative Secondary Effects Surrounding Exotic Dance Nightclubs in Fort Wayne, Indiana*. Daniel Linz and Bryant Paul. February 13th, 2001.
- Garden Grove, CA, 1991. Final Report to the City of Garden Grove: The Relationship between Crime and Adult Business Operations on Garden Grove Boulevard. October 23, 1991. Richard McCleary, Ph.D. and James W. Meeker, J.D., Ph.D.
- Greensboro, NC, 2003. Evaluating Potential Secondary Effects of Adult Cabarets and Video/Bookstores in Greensboro: A Study of Calls for Service to the Police. Daniel Linz and Mike Yao, November 30th, 2003.
- Greensboro, NC, 2003. A Methodical Critique of the Linz-Yao Report: Report to the Greensboro City Attorney. R. McCleary. December 15th, 2003.
- Indianapolis, IN, 1984. *Adult Entertainment Businesses in Indianapolis, An Analysis*. Department of Metropolitan Development, Division of Planning. March, 1984.
- Los Angeles, CA, 1977. Study of the Effects of the Concentration of Adult Entertainment Establishments in the City of Los Angeles. Department of City Planning, June, 1977.
- Los Angeles, CA, 2007. *Crime-Related Secondary Effects of Sexually-Oriented Businesses: Report to the Los Angeles City Attorney.* Richard McCleary, Ph.D. May 6th, 2007.
- Minneapolis, MN, 1980. An Analysis of the Relationship between Adult Entertainment Establishments, Crime, and Housing Values. Minnesota Crime Prevention Center, Inc. M. McPherson and G. Silloway, October, 1980.
- Montrose, IL, 2005. Report to the Effingham County Attorney. R. McCleary. April 26th, 2005.
- Newport News, VA, 1996. *Adult Use Study*. Department of Planning and Development. March, 1996.
- New York Times Square, NY, 1994. Report on the Secondary Effects of the Concentration of Adult Use Establishments in the Times Square Area. Insight Associates. April, 1994.
- Phoenix, AZ, 1979. Adult Business Study. City of Phoenix Planning Department, May 25, 1979.
- San Diego, CA, 2002. A Secondary Effects Study Relating to Hours of Operation of Peep Show Establishments in San Diego, California. Daniel Linz and Bryant Paul. September 1, 2002.

- San Diego, CA, 2003. A Methodical Critique of the Linz-Paul Report: A Report to the San Diego City Attorney's Office. R. McCleary and J.W. Meeker. March 12, 2003.
- St. Paul, MN, 1978. Effects on Surrounding Area of Adult Entertainment Businesses in St. Paul. Department of Planning and Economic Development and Community Crime Prevention Project, June, 1978.
- Sioux City, IA, 2006. *Affidavit of Richard McCleary, Ph.D.* Doctor John's vs. City. U.S. District Court, Northern District of Iowa, Western Division, Civil No. C03-4121 MWB. January 31st, 2006.
- Toledo, OH, 2004. Evaluating Potential Secondary Effects of Adult Cabarets and Video/Bookstores in Toledo, Ohio: A Study of Calls for Service to the Police. Daniel Linz and Mike Yao. February 15th, 2004.
- Toledo, OH, 2004. A Methodological Critique of the Linz-Yao Report: Report to the City of Toledo, OH. R. McCleary and J.W. Meeker. May 15th, 2004.
- Whittier, CA, 1978. Staff Report, Amendment to Zoning Regulations, Adult Businesses in C-2 Zone with Conditional Use Permit, Case No. 353.015. January 9th, 1978.

5.7 OTHER MISCELLANEOUS REPORTS

- Anonymous. "Investigation tied to strip club leads to resignations and charges." *StripClub News*, September 22nd, 2006.
- Baker, D.F. and J. Hughes, "Two officers kill robber's alleged getaway driver." *San Diego Union-Tribune*, April 19th, 2007.
- Bourgeois, P. "Man shot outside video store in Kennedale." *Fort Worth Star-Telegram*, March 1st, 2007.
- C.B. Cooper and E.D. Kelly. *Everything You Always Wanted to Know About Regulating Sex Businesses*. American Planning Association (PAS 495/496), 2001.
- Crime-Related Secondary Effects of Sexually-Oriented Businesses: Report to the Hillsborough County Commission. Richard McCleary, Ph.D. August 30th, 2006.
- *Crime-Related Secondary Effects Of Sexually-Oriented Businesses.* Richard McCleary, Ph.D. Presentation to the Flagler Beach City Commission, April 3rd, 2006.
- Danner Report: The Crime Related Secondary Effects of Adult Cabarets in Palm Beach County
 An expert report submitted in the case of Bond, Lynch, and Song v. Palm Beach County

- Case No. 04-80213 by Terry A. Danner.
- Enriquez, R., J.M. Cancino and S.P. Varano. A legal and empirical perspective on crime and adult establishments: A secondary effects study in San Antonio, Texas. *American University Journal of Gender, Social Policy and the Law.* 2006, 15.
- Fisher Report: Do adult businesses have adverse effects on the communities that surround them? An empirical and historical analysis of the concept of 'Adverse Secondary Effects An expert report submitted in the case of: Bond, Lynch, and Seng v. Palm Beach County Case No. 04-80213 by Randy D. Fisher.
- Examining the link between sexual entertainment and crime: The presence of adult businesses and the prediction of crime rates in Florida. Fisher, R.D., Benton, C.V, Linz, D. and Paul, B. Manuscript under review at Law and Human Behavior.
- Linz, D., B. Paul, K.C. Land, M.E. Ezell and J.R. Williams. An examination of the assumption that adult businesses are associated with crime in surrounding areas: A secondary effects study in Charlotte, North Carolina. *Law and Society Review*, 2004, 38(1):69-104
- Paul, B., D. Linz and B.J. Shafer. Government regulation of "adult" businesses through zoning and anti-nudity ordinances: de-bunking the legal myth of negative secondary effects. *Communication Law and Policy*, 2001, 6:355-391.
- Report of the Attorney General's Working Group on the Regulation of Sexually Oriented Businesses. Hubert H. Humphrey III, Attorney General, State of Minnesota, June 6, 1989.

5.8 Supreme Court Cases Cited

Young v. American Mini-Theatres, Inc., 427 U.S. 50 (1976).

City of Renton v. Playtime Theatres, Inc., 475 U.S. 41 (1986).

Daubert v. Merrell Dow Pharmaceuticals 509 U.S. 579 (1993).

City of Los Angeles v. Alameda Books, Inc., 535 U.S. 425 (2002).

5.9 COURT OF APPEALS CASES CITED

Encore Videos, Inc. V. City of San Antonio 310 F.3d 812 (5th Cir. 2002).

H and A Land Corp. V. City of Kennedale 480 F.3d 336 (5th Cir. 2007).

CRIME-RELATED SECONDARY EFFECTS - PAGE 59

G.M. Enters. Inc. V. Town of St. Joseph, Wis., 350 F.3d 631 (7th Cir. 2003).

SOB, Inc. 317 F.3d 856 (8th Cir. 2003).

Gammoh v. City of La Habra 395 F.3d 114 (9th Cir. 2005)

Peek-A-Boo Lounge of Bradenton, Inc. V. Manatee County, 337 F.3d 1251 (11th Cir. 2003).

Daytona Grand, Inc. V. City of Daytona Beach Florida, No. 06-12022 (11th Cir. 2007)

APPENDICES

1. Stata 9.2 Output for Tables 4.5a-d

Total Crime

| Random-effects Group variable | | ession | | | f obs f groups | | |
|---|--|---|-----------------------------------|---|--|---|---|
| Random effects | u_i ~ Gamma | | | Obs per | | | 21.8 |
| Log likelihood | = -6304.054 | 4 | | Wald chi Prob > c | 2(3) hi2 | = | 4488.22 |
| crimes | Coef. | Std. Err. | z | P> z | [95% Co | nf. | Interval] |
| a o b | 1.546058 0025734 000265 -8.288907 (exposure) | .3825473 .0001045 .000114 .2894281 | 4 0 4 | 0.000 0.000 0.020 0.000 | .796279 002778 000488 -8.85617 | c | 2 205027 |
| | 5866526 | | | | | 5 | .0598198 |
| | .556186 | | | | | | |
| Likelihood-rat | | | | | | | |
| | | | | | | | |
| Property Crime | | | | | | | |
| Random-effects Group variable | | ession | | | f obs f groups | | 352 16 |
| | | | | | | | |
| Random effects | u_i ~ Gamma | | | Obs per | group: mi av ma | | 22.0 |
| Random effects Log likelihood | _ | 7 | | _ | av ma 2(3) | g = = | 22.0 |
| Log likelihood | - = -4427.725 Coef. | Std. Err. | z | Wald chi Prob > c | av ma 2(3) hi2 | g = x = = = = = = = = = = = = = = = = = | 22.0 22 2039.92 0.0000 Interval] |
| Log likelihood crimes sob dist interact _cons area | | Std. Err. .4591383 .0001077 .0001243 .3461978 | 2.13 -21.07 -1.67 -24.72 | Wald chi Prob > c P> z 0.033 0.000 0.095 0.000 | av ma 2(3) 2hi2 [95% Co -077550002480000450 -9.23482 | g = x = = = = = = = = = = = = = = = = = | 22.0 22 2039.92 0.0000 Interval] 1.87734 0020581 .0000363 -7.877756 |
| Log likelihood crimes sob dist interact _cons area | Coef977445500226910002073 -8.556291 (exposure)2174515 | Std. Err. .4591383 .0001077 .0001243 .3461978 | 2.13 -21.07 -1.67 -24.72 | Wald chi Prob > c | av ma 2(3) hi2 [95% Co077550002480000450 -9.23482 | g = x = = = = = = = = = = = = = = = = = | 22.0 22 2039.92 0.0000 Interval] 1.87734 0020581 .0000363 -7.877756 |
| crimes crimes sob dist interact cons area /lnalpha | Coef. .977445500226910002073 -8.556291 (exposure)2174515 | Std. Err. | 2.13 -21.07 -1.67 -24.72 | Wald chi Prob > c | av ma 2(3) 2(3) 2(3) 2(3) 2(3) 2(3) 2(3) 2(3) | g = x = = = = = = = = = = = = = = = = = | 22.0 22 2039.92 0.0000 Interval] 1.87734 0020581 .0000363 -7.877756 .4181158 |
| Log likelihood crimes sob dist interact _cons area /lnalpha | Coef977445500226910002073 -8.556291 (exposure)2174515 | Std. Err. | 2.13 -21.07 -1.67 -24.72 | Wald chi Prob > c | av ma 2(3) hi2 | g = x = = = = = = = = = = = = = = = = = | 22.0 22 2039.92 0.0000 Interval] 1.87734 0020581 .0000363 -7.877756 |
| crimes crimes dist interact cons area linalpha | Coef977445500226910002073 -8.556291 (exposure)2174515 | Std. Err. | 2.13 -21.07 -1.67 -24.72 | Wald chi Prob > c | av ma 2(3) hi2 | g = x = = = = = = = = = = = = = = = = = | 22.0 22 2039.92 0.0000 Interval] |
| crimes crimes dist interact cons area linalpha | Coef977445500226910002073 -8.556291 (exposure)21745158045666 | Std. Err. | 2.13 -21.07 -1.67 -24.72 | Wald chi Prob > c | av ma 2(3) hi2 | g = x = = = = = = = = = = = = = = = = = | 22.0 22 2039.92 0.0000 Interval] |
| crimes sob dist interact _cons area | Coef977445500226910002073 -8.556291 (exposure)2174515 .8045666 io test of al | Std. Err. | 2.13 -21.07 -1.67 -24.72 | Wald chi Prob > c P> z 0.033 0.000 0.095 0.000 | av ma 2(3) hi2 | g = x = = = = = = = = = = = = = = = = = | 22.0 22 2039.92 0.0000 Interval] 1.877340020581 .0000363 -7.8777564181158 1.519097 r2 = 0.000 |

CRIME-RELATED SECONDARY EFFECTS - PAGE 61

| | | | | | max = | = 22 |
|--|---|--|----------------------------------|----------------------------------|---|---|
| Log likelihood | d = -2807. | 62 | | | ni2(3) = chi2 = | |
| crimes | Coef. | Std. Err. | z | P> z | [95% Conf | . Interval] |
| sob dist interact _cons area | 1 601177 | .5195708 .0001594 .0001881 .3941313 | 3 25 | 0 001 | | 2 700517 |
| /lnalpha | .0017326 | .3459128 | | | 676244 | .6797092 |
| | 1.001734 | | | | .5085234 | 1.973304 |
| Likelihood-rat . Residual Crime | | lpha=0: chi | oar2(01) = | 845. | 76 Prob>=chiba | ar2 = 0.000 |
| Random-effects Group variable | | ression | | | of obs = of groups = | |
| Random effects | s u_i ~ Gamma | | | Obs per | r group: min = avg = max = | = 21 = 21.8 = 22 |
| Log likelihood | d = -1904.9 | 25 | | Wald ch | ni2(3) = chi2 = | = 1276.79 = 0.0000 |
| crimes | Coef. | Std. Err. | z | P> z | [95% Conf | . Interval] |
| sob dist interact _cons | 2.598566 0014519 0017578 -10.52217 (exposure) | .404376 .0002259 .000244 .318686 | 6.43 -6.43 -7.20 -33.02 | 0.000 0.000 0.000 0.000 | 1.806004 0018947 0022361 -11.14678 | 3.391129 0010091 0012796 -9.897552 |
| /lnalpha | 631959 | .3385212 | | | -1.295448 | .0315305 |
| alpha | .5315495 | 1799408 | | | 2737751 | 1.032033 |
| Likelihood-rat | | | | | | ar2 = 0.000 |

.

2. Crime Category Definitions

Property Crimes Personal Crimes Other Crimes 2ND HND DLR REC ABUSE AGD ADULT 20GM CNBS WO RX ALT LICNSE PLAT ABUSE ELDERLY AID EXCAPE INMA ALT VEH NUMBRS ABUSE/CAGE CHIL ANIMAL CRUELTY ARSON ABUSE/CHILD ATEND FGHT ANIM **B&E TO CONVEYAN** AFFRAY/RIOT **BIGAMY** BREAK INJ FENCE AGG ASSAULT BVRAGE LAW MINR BURGLARY STRUCT AGG BATT CHILD CC PRELIM HEARI BURGLARY/ARMD AGG BATT PREGNA **CNSRVATION REGS** BURGLARY/BATTRY AGG BATTERY CNTPT CHLD SUPT CNTRACTR CERTFI BURGLARY/CONVEY AGG STALKING BURGLARY/UNARMD ARMED CARJACKIN COMMUNITY VOP CNTRFEIT PRESCP ARMED TRESPASS CONTEMPT COURT ASLT/BAT > 64YRCONTRABAND JAIL CRIMINAL MISCHI CRIMNL MISCHEF **ASSAULT** CONTROLLED SUB CRM MISCH >\$1K ASSAULT OFFICER DL REVK/HABITUA DAMAGE VEND MAC ASSLT MED PROVI DLVR CTRL SUBST DEFRAUD INNKEPR ASSMNT INVO TRE DRAG RACING EXPIRED CR/CD ATTP FELONY MUR DRIV UNDER SUSP FAL RETRN AUTO **BATTERY** DRIVING W/O LIG FALSE NAME D/L CAR JACKING DRUG ACQ FRAUD CHILD ABUSE DRUG EQUIP POSS FALSE STMT CRDT DRUG POSS/SELL FLSEINFO2NDHAND CHLD UND16 SEX FLSEVER PAWNBRO **CNCEALED WEAPON** DRUG PRESCRPTIO FORGE PRESCRPTI DRUG TRAFFIC CONCLD FIREARM FORGED DISCH FIREARM DUI **FORGERY** DISCHG DEST DEV DWI ALCH/DRGS FRAUD CR CARD DISORDERLY COND DWI BODILY INJR FRAUD CR/CARD DISORDRLY INTOX DWI DMG PRS/PRP FRD PERS. PROP DOM VIOL INVEST **ESCAPE** FRGD INST WRITG EXTORTN/THREATS EXP DL > 4 MO. FRGD NOTE POSSE FALSE IMPRISONM EXP TAG/<4 MTHS G THEFT FIREARM FELONY BATTERY EXPIRED TAG G THFT > 300FLEE POLCE OFIC FAIL ANS SUMMON G THFT 300-5000 HARASNG PHONE FAIL RETURN PRO G THFT/CONSTRUC HIT/RUN W/INJUR FAIURE TO REGIS G/T/10000-20000 HOME INV ROBRY FALSE 911 CALLS G/T/5000-10000 HOMICIDE VEHICL FALSE AFF DR/LI GAS DRIVE OFF HOMICIDE/MURDER FALSE BOMB RPT GRAND THEFT IMPRSNTE LAWOFF FLASE VERIFICAT **GRAND THFT AUTO** INDECNT EXPSR FLS ACADEMIC DG GRND THEFT AUTO LASCIVIOUS ACT FLSE RPT BMB/EX LEWD CHILD PRES FTA CNTMPT CRT GRNDTHFT>100000 GRNDTHFT>20000 LEWD PRSC CHILD FTA ON BAIL HIT/RUN PROP LEWD/LASC ELDER FTR AS SEX PRED PETTY THEFT **OBSCENE PHONE** HAB.TRAF.OFFEND PETTY/GRND THFT OTHR/LIQUR/WEPN ILL LICENSE PLA POSS ALT PROPTY POS DESTRUC DEV IMPROPER EQUIPM

CRIME-RELATED SECONDARY EFFECTS - PAGE 63

POSS CNTF INSTR POSS STLN PROP POSSESS CONTRAB RECOVERED PROPE SCHEME/DEFRAUD SEL FRUDLNT DRG SHOPLIFT/FARM SHOPLIFTING STOLEN PROP THEFT CR/CD THEFT CREDUT CD **TRESPASS** UNAUTH CABLE TV UNAUTH USE D/L UNDRG UTIL DAMG USE OF ID W/O A UTER FRGD BILL UTR FRGD INSTRU VEND W/CNTRFT VIOLATE PAWNBRO WORTHLES CHECK WRTHLS CK PROP

POS FIREARM FEL
RESIST OFFICER
RESIST W/VIOLEN
ROB W/O FIREARM
ROBBERY ARMED
ROBBERY BY SNAT
ROBBERY UNARMED
SEXUAL BATTERY
STALKING
THRET DESTR DEV
THRW MISSLE BLD
VEH HOMICIDE
VIOLATE CONWEPN
WRTN THRTS KILL

LITTERING LOITERING/PROWL MISSING-PERSON MOLEST VEND MAC NEGCHILD W/OHAR NEGLECT CHILD NO CURRENT INS NO MC ENDORSEME NO MTR VEH RGST NO REGISTRATION NO/VALID DL OBS RDWS W/O PT **OBST DISG PERSN OBST FLOW TRAFF** OBT PROP/IMPRSO OFFER PROSTITUT PAROLE VIOLATIO PIMPING POS DRUG W/O RX PRJY OFFC PROCE PRMT UNAUTH DRV PROB.CAUS/CHILD PROHIB/PUR/MINO **PROSTITUTION** RECKLKES DRVING REF SIGN CITATI REVOKE LICENSE ROAD RIGHT/WAY **RVK LICENSE** SELL/TOB UND 18 SOLICIT PROSTIT SPEED ON CTY RD TMPER WITNS W/H TR/OFF SUSP LIC VEH W/NON R/LIC VIO ESTAB EMERG VIO GIVI FAL ID VIO INJ DOMESTC VIO PROB. YOUTH VIO RESTRNG ORD VIOL INJUNCTION WARRANT ARREST

3. "Matching" errors always favor the plaintiff

The SOB-Control Model. Suppose that ambient crime risk is determined by only two factors: (1) the presence (or absence) of an SOB and (2) the effect of a crime risk variable, Z. To estimate the crime-related secondary effect of SOBs, we draw a random sample of N areas centered on an SOB. For each SOB area, we find a Control area that has an identical (or "matching") value of the crime risk variable, Z. For any "matched" SOB-Control pair,

The salient difference between (1) and (2) is the unknown – and indeed, unknowable – secondary effect, α . Following the psychometric convention, we call α the true secondary effect. The value of α is obscured by two small random disturbance terms, or following the psychometric convention again, errors, represented by ξ_{SOB} and $\xi_{Control}$. These errors are drawn independently from the same Normal distribution. Formally,

$$\xi_{SOB}$$
, $\xi_{Control} \sim Normal(0, \sigma^2)$; $COV(\xi_{SOB}, \xi_{Control}) = 0$ (3)

These errors are generated, presumably, by the many forces that do not *per se* "cause" ambient crime risk but that, nevertheless, interfere with our attempt to measure the value of α . ¹⁰⁶

Although we cannot observe α directly, we can observe an *estimate* of α . One popular estimate is derived by subtracting (2) from (1).

$$\nabla_{\text{Crime}} = \text{Crime}_{\text{SOB}} - \text{Crime}_{\text{Control}}$$

$$= \alpha + (Z_{\text{SOB}} - Z_{\text{Control}}) + (\xi_{\text{SOB}} - \xi_{\text{Control}})$$
(4)

To simplify this expression for $\nabla_{\!\scriptscriptstyle \text{Crime}},$ we define

$$abla_{Z} = Z_{SOB} - Z_{Control}$$
 $\zeta = \xi_{SOB} - \xi_{Control}$

Then by substitution,

 $^{^{106}}$ In the psychometric tradition, ξ $_{SOB}$ and ξ $_{Control}$ are called "measurement errors." In the econometric tradition, they are called "errors in variables."

$$\nabla_{\text{Crime}} = \alpha + \nabla_{Z} + \zeta \tag{4'}$$

But of course, at this point, we assume that the SOB and Control are *perfectly* "matched" on Z. As a consequence, $\nabla_Z = 0$, and

$$\nabla_{\text{Crime}} = \alpha + \zeta \tag{4"}$$

We are now ready to draw inferences about α from the value of ∇_{Crime} .

The null hypothesis, H_0 . In most instances, we want to know whether α is zero – or in other words, whether the SOB has a crime-related secondary effect. The conventional null hypothesis for this inference holds that the *true* value of α is zero.

$$H_0$$
: $\alpha = 0$

If we infer that H₀ is true, we may want to entertain the alternative hypothesis, H_A.

$$H_{\Delta}$$
: $\alpha \neq 0$

But the alternative inference must wait until we decide that H₀ is true.

To test whether H_0 is true, we return to the sample of N *perfectly* matched SOB-Control pairs. Under assumption (3), ζ is a Normal random error.

$$\zeta \sim \text{Normal}(0, 2\sigma^2)$$
 (3')

By the Central Limit Theorem, the mean secondary effect estimate from N *perfectly* "matched" SOB-control pairs is distributed as

Mean
$$(\nabla_{Crime}) \sim Normal [0, (2\sigma/N)^{1/2}]$$
 (3")

With 95 percent confidence then, we can reject H₀ – conclude that H₀ is false – whenever

Mean
$$(\nabla_{Crime})/(2\sigma/N)^{\frac{1}{2}} > 1.96$$
 (3"")

This test works because the ratio of Mean (∇_{Crime}) to its standard error of the mean is distributed as Student's t with one degree of freedom.

When the "match" is less than perfect. The Student's t-test assumes that the SOB

and Control areas are perfectly "matched" on Z. When the "match" is *less than perfect*, $\nabla_Z \neq 0$ and (3") is invalid. If we can assume that "matching" errors are random, the precision of the "match" is proportional to the variance of ∇_Z . Squaring both sides of (4') and taking expected values,

$$Var(\nabla_{Crime}) = Var(\nabla_{Z}) + Var(\zeta)$$

= $Var(\nabla_{Z}) + 2\sigma^{2}$ (5)

The expectation algebra in (5) decomposes the variance in ∇_{Crime} into two components. The first component, $\text{Var}(\nabla_z)$, arises from "matching" errors. The second arises from errors in sampling and/or measurement. This second error component is the stochastic benchmark for the null hypothesis test. It is obvious that

$$Var(\nabla_z) + 2\sigma^2 > 2\sigma^2$$

 $Var(\nabla_z) > 0$ (6)

whenever the SOB and Control areas are not perfectly "matched" on Z. In that event, of course, the Student's t-test will be biased toward zero. That is, random mismatch errors will invariably obscure a secondary effect, making it look smaller that it truly is.

SURVEY OF FLORIDA APPRAISERS

REPORT AND ANALYSIS

EFFECTS OF LAND USES ON SURROUNDING PROPERTY VALUES

PREPARED FOR

PALM BEACH COUNTY, FLORIDA

SUBMITTED BY

duncan associates

13276 Research Boulevard, Suite 208

Austin, Texas 78750

Telephone: 765/289-5380

Contact Persons: Eric Damian Kelly, FAICP

Connie B. Cooper, FAICP

December 2007 (Report May 2008)

TABLE OF CONTENTS

| Introduction | 1 |
|---|----|
| Overview | 1 |
| Consultant Team | 1 |
| Regulating Sexually Oriented Businesses | 1 |
| Scope and Design of Study | 2 |
| Results | 6 |
| Effects on Market Value of Single-Family Residence | 6 |
| Effects on Market Value of Community Shopping Center | 8 |
| Concentration of Uses | 10 |
| Other Questions | 12 |
| Who Responded | 13 |
| Response Rate and Margin of Error | 14 |
| Findings and Conclusions. | 15 |
| Findings Related to Sexually Oriented Businesses | 15 |
| The Findings and Other High Impact Uses | 17 |
| Appendix – Additional Comments Received | a |
| Comments from Appraisers Practicing outside Palm Beach County | a |
| Comments from Appraisers Practicing in Palm Beach County | g |

INTRODUCTION

OVERVIEW

Palm Beach County, Florida, hired the consultant team described below to conduct a survey of real estate appraisers to determine their opinions of the effects of sexually oriented businesses on the market value of residential and other commercial properties. The survey included all MAI and SRA full members of the Appraisal Institute in the state of Florida.

CONSULTANT TEAM

Palm Beach County retained Duncan Associates, in association with Cooper Consulting Company, Inc., and to undertake a study of certain secondary effects of sexually oriented businesses. Project manager for the study is Eric Damian Kelly, Ph.D., FAICP, vice president with Duncan Associates. Working with Duncan Associates on this project are Shawn Wilson, MAI, of Compass Real Estate Consulting, Inc., Lakeland, Florida, and Connie B. Cooper, FAICP, of Cooper Consulting, Inc., in Dallas, Texas. Assisting the team in survey design and data analysis was David C. Keuhl, Ph.D., now a faculty member at the University of Wisconsin, River Falls.

Cooper and Kelly are co-authors of the American Planning Association's Planning Advisory Service Report *Everything You Always Wanted to Know About Regulating Sex Businesses*. They are frequent collaborators in working with communities on the regulation of the of sexually oriented businesses to minimize their secondary effects. The work was performed under the supervision of the Office of the County Attorney.

REGULATING SEXUALLY ORIENTED BUSINESSES

Regulation of sexually oriented businesses has become one of the more challenging tasks facing communities today. Regulations must balance legitimate community concerns about the businesses with the First Amendment rights of the business owners and customers.

Courts increasingly demand that local governments base their zoning regulations of sexually oriented businesses on documented land-use effects of those businesses. Recent court decisions indicate that a local government representing a jurisdiction of significant size is in a better position legally if it conducts its own study of those impacts, rather than relying on published studies or studies conducted in other communities.

Most regulations of sexually oriented businesses are directed at nude or topless bars, XXX video stores and other establishments devoted almost entirely to sexually oriented activities. However, many well-regarded merchants include in their stock a measurable proportion of arguably sexually oriented material; such businesses include the video rental stores with "adults only" backrooms, news dealers with isolated racks of adult magazines and a variety of specialty stores that may include certain sexually oriented items.



Although those who take the most negative view of sexually oriented activities and materials would lump all such businesses together, this creates an impossible situation, legally and politically. First, any broad limitation on any business with any

"sexually oriented" materials or activities would ultimately apply to every bookstore, every movie rental store, every news dealer and, arguably, a variety of other merchants, such as Victoria's Secret, which trades on the fringes of this market in some of the nation's most upscale malls. Although those who would like to see such materials and activities eliminated completely from a community, the fact remains that there are technically x-rated scenes in major works of literature, brief nudity and sexual activity in Academy award-winning motion pictures.

Regulation of sex businesses is one of the most litigated areas of land-use law today. Communities that have tried to bar most or all sex businesses have generally lost court challenges to their regulatory schemes. In that context, a community must make reasonable provision for the existence of some sexually oriented businesses; on the other hand, it is also clear that a community need not necessarily allow every such establishment to offer the full range of sexually oriented products or activities that its proprietors might like to offer. Courts have also recognized that a sexually oriented business (such as a book store) is different from other businesses offering similar products that are not sexually oriented. Detroit can adopt and implement different zoning regulations for such businesses, provided that the effect is not a complete ban on all such businesses.

Regulations that attempt to censor specific messages or that otherwise target the message itself are subject to "strict scrutiny" in the courts, a standard which places a heavy burden on a government to show a "compelling state interest" that justifies the regulations. See, for example, *Boos v. Barry*, 85 U.S. 312, 108 S. Ct. 1157, 99 L. Ed. 2d 333 (1988). But where the regulations are aimed at the secondary effects of sexually oriented businesses, they will be treated as "content neutral" and subject only to "intermediate scrutiny," a far less burdensome standard for local governments to meet. See *City of Los Angeles v. Alameda Books, Inc.*, 152 L. Ed. 2d 670, 122 S. Ct. 1728 (U.S. 2002).

Palm Beach County has long been the home to a number of sexually oriented businesses, both in its municipalities and in the unincorporated areas of the County. Duncan Associates has assisted the County in assessing the adequacy of available sites in the County to meet Constitutional requirements for "alternative avenues." This study was originally requested in the context of litigation, in which a particular sexually oriented business challenged the County's regulations, challenging in part the County's finding that there are secondary effects of such businesses. That litigation was settled, but the County requested that the consultants complete the study to supplement the County's record and to provide part of a legislative predicate for future updates to the regulations.

SCOPE AND DESIGN OF STUDY

This study consisted of a survey of MAI and SRA real estate appraisers in Florida. Other researchers have conducted of real estate appraisers and professionals regarding this subject, including those incorporated in studies for Indianapolis, Indiana, Austin, Texas, Garden Grove, California, and Rochester, New York. Experts for the industry have challenged the

¹ Austin, Texas: "Report on Adult Oriented Businesses in Austin," prepared by Office of Land Development Services, May 19, 1986.

methodology used in those surveys on two primary grounds – first, that the form of the surveys and the cover letters suggested to respondents what result the researchers wanted; and second, that the questions on the surveys did not distinguish among types of sexually oriented businesses. Kelly and Cooper, the lead consultants on this project, carefully considered those criticisms in conducting a survey of appraisers in the Fort Worth-Dallas Metroplex in 2004.² In that survey, we included three different types of sexually oriented business: adult arcade/peep booths; adult novelty/media store (retail only); and gentleman's club/cabaret. Those uses were included in an alphabetical list that included both such neutral land uses as bookstores and religious institutions but also included other uses that are often considered LULUs ("Locally Unwanted Land Uses"); other potential LULUs on the list included homeless shelter, bar/lounge, pawn shop, and convenience store with beer and wine. More than 95 percent of appraisers responding to that survey said that all three types of sexually oriented business would have a negative effect on the value of a single-family residence; only homeless shelters were viewed as negatively by the appraisers as sex businesses, although 87.5 percent believed said that a bar/lounge and pawn shop would also have a negative effect and some 80 percent said that a convenience store with beer and wine would have a negative effect. Asked about the effect of the same land uses on the value of a community shopping center, 92.5 percent said that an adult store with peep show would have a negative effect and 89.2 percent (not a statistically significant difference) said a gentleman's club or cabaret would have such an effect; here, the retail-only sex businesses were identified as a negative influence by 82.1 percent, ranking them with homeless shelters. The next closest use on the list of negative effects on the value of a community shopping center was a pawn shop, identified by 53.8 percent as having a negative effect.

The Fort Worth survey provided the model on which this survey was based. It was further refined in consultation with a Florida appraiser, Shawn Wilson of Lakeland, with additional assistance from David Keuhl, Ph.D., who has served as the survey consultant on this project. In the Fort Worth survey, Cooper and Kelly included as comparators uses that planners typically find to be of concern to neighbors and that thus may have a negative effect on market values. For this survey, Wilson suggested the addition of some uses that appraisers often find to be of concern in determining market values – most notably high tension power lines and landfills. In this survey, we also added one additional sexually oriented business – a lingerie and adult novelties store. We also split the bar/lounge category into two parts, asking separately about the effects of a lounge with live entertainment and of a bar without live entertainment.

Garden Grove, California: "Final Report to the City of Garden Grove: the Relationship between Crime and Adult Business Operations on Garden Grove Boulevard," Richard W. McCleary, Ph.D., James W. Meeker, J.D., Ph.D., October 23, 1991.

Indianapolis: "Adult Entertainment Businesses in Indianapolis, An Analysis," 1984.

Rochester, New York: "Survey of Appraisers in Monroe County, New York," Summer 2000, results published in Kelly and Cooper, *Everything You Always Wanted to Know about Regulating Sex Businesses*, Planning Advisory Service Report No. 495-96. Chicago: American Planning Association, 2000; pages 51-57.

² The formal report is "Survey of Appraisers, Fort Worth and Dallas: Effects of Land Uses on Surrounding Property Values," prepared for the City of Fort Worth; Duncan Associates, September 2004.

The most commonly cited secondary effects of sexually oriented businesses on communities relate to incidence of crime and effects on surrounding property values. The incidence of crime was well documented in the Garden Grove study,³ a study that would be difficult and expensive to replicate. Efforts to model the effects of particular uses on property values have proven to be very difficult to carry out effectively. The typical method, followed in sections of both the Indianapolis and Austin reports, is to compare trends in property values in an area with a sexually oriented business to trends in property values over the same period of time in a similar area without a sexually oriented business. There are multiple levels of comparison in such a study. One major challenge is trying to find "similar" areas. There will always be differences between the paired areas other than the sexually oriented business, and, without a large enough sample size to allow testing for other variables, it is difficult to determine how those other variables may be increasing or offsetting the apparent secondary effects of sexually oriented businesses. One area may have a park, while the other does not. One may have three small religious institutions while another has only two such institutions, but one of them turns out to be very large, with activities seven days a week. The area with the sexually oriented business may also have a pawn shop or a salvage yard or another use that may also have a negative effect on property values.

Even if researchers are able to identify truly comparable areas for the study, there is a further problem in tracking trends in property values. A study may use values assessed for tax purposes, a methodology that is itself fraught with problems and that often includes a number of factors other than market value. Tracking the values of properties that actually sell may make sense, but there is no guarantee that similar properties will sell in the two similar areas over any reasonable study period. The sale of one deteriorated home in one area or of a couple of upscale homes in another can distort the results of studies based on the values of properties that are actually sold. Understanding those problems is not particularly difficult. Solving them in the context of a specific study in a specific community is very difficult indeed.

In contrast to the complexities of paired area studies, we believe that the opinions of appraisers provide an excellent and reliable measure of the effects of any kind of use or activity on property values. First, certified appraisers are experts in their fields, people who follow professional standards in making judgments about property values. Second, appraisers familiar with a local market look at the values of many properties every year and thus have a substantial data set not only in their files but also in their heads. Third, and perhaps most important, the opinions of appraisers are essentially self-fulfilling prophecies. Most real estate transactions that take place in this country involve mortgage loans. The amount available for a mortgage loan on a particular property depends on the market value of the property, as determined by an appraiser. Thus, to take an overly simple example, if most appraisers in a community believe that pink and green houses are worth, in general, 10 percent less than similar houses painted beige, the practical effect of that opinion will be to reduce the market value of pink and green houses.

³ McCleary and Meeker, op. cit.

As we did in the Fort Worth/Dallas Metroplex, we elected to survey only appraisers who have met the professional standards of the Appraisal Institute⁴ as Members (holding the MAI designation) or as Senior Residential Appraisers (SRA designation). The Institute is considered by many to be the leading organization setting the standards for appraisers in the United States.

E-mail addresses for appraisers are available on the MAI website. Using that information, we sent links to an electronic survey form to all Florida appraisers who are full members of the Institute; we then sent follow-up e-mails as reminders. The results were compiled electronically and then provided to us for analysis. A discussion of the response rates follows at the end of this report.

In our report below, we include summaries of responses to the questions in which we were most interested. The survey instrument and responses to all questions are included at the end of the report. Although we have grouped sexually oriented businesses together in reporting the responses, the survey instrument mixed various land uses in the questions.

_

⁴ http://www.appraisalinstitute.org

RESULTS

EFFECTS ON MARKET VALUE OF SINGLE-FAMILY RESIDENCE

Effects of Various Land Uses

Question: If located <u>within 500 feet</u>, how would the listed land use <u>potentially</u> affect the market value of a Single-Family Home?

All responses should be based on your best professional opinion as an appraiser working in normalized or balanced market atmosphere

| | Negative | Positive | No Impact |
|---|----------|----------|-----------|
| Homeless Shelter | 94.3 | 0 | 0.9 |
| Gentleman's Club/Strip Club | 93.0 | 0 | 2.3 |
| Landfill | 92.9 | 0 | 2.8 |
| Video Peep Booth Business | 92.5 | 0.9 | 1.9 |
| Adult Media & Video Store (retail sales only) | 90.1 | .05 | 5.2 |
| Lounge (with live entertainment) | 90.1 | 0.9 | 4.7 |
| Lingerie & Adult Novelties Store | 87.7 | 0 | 6.6 |
| Bar (no live entertainment) | 79.7 | 0.5 | 15.1 |
| Pawn Shop | 77.4 | 0.9 | 16 |
| Package Liquor Store | 74.2 | 1.4 | 19.1 |
| High Voltage Power Lines | 73.7 | 0 | 22.5 |
| Convenience Store (beer/wine) | 43.9 | 10.8 | 41 |
| Grocery Store | 25.8 | 40.4 | 30.5 |
| Elementary School | 18.0 | 52.6 | 24.6 |
| Coffee Shop | 12.2 | 25.8 | 56.3 |
| Religious Institution | 11.4 | 25.1 | 56.9 |
| Neighborhood Playground | 5.7 | 68.9 | 21.7 |

Notes: Responses here are reported based on the percentage of respondents giving each response.

Uses here are ranked by the percentage of respondents indicating that a particular use would have a negative effect on property values; in the original survey, the uses were alphabetized.

The survey had a response rate of 26.4 percent, giving the responses a margin of error of 5.78 percent. Using round numbers and applying the worst-case margin of error, 87 percent of appraisers in Florida believe that a gentleman's club or strip club has a negative effect on the market value of a single-family home; 86 percent believe that a video or peep business has a similar effect; 84 percent believe that an adult media store with retail sales only has a negative effect; and 82 percent believe that a lingerie and adult novelties store also has negative effects on property value.

Considering the margin of error, it is possible to group uses in categories, based on their potential negative effects on market values:

Most likely to have a negative impact (90 percent or more of responses; applying margin of error, responses range from 84 to 100 percent):

- Homeless Shelter
- Gentleman's Club/Strip Club

- Landfill
- Video Peep Booth Business
- Adult Media & Video Store (retail sales only)
- Lounge (with live entertainment)

Very likely to have a negative impact (80 percent or more of responses; applying margin of error, responses range from 81 to 93 percent):

• Lingerie & Adult Novelties Store

Also likely to have a negative impact (70 percent or more of responses; applying margin of error, responses range from 66 to 85 percent)

- Bar (no live entertainment)
- Pawn Shop
- Package Liquor Store
- High Voltage Power Lines

These responses are entirely consistent with the responses of appraisers in the Fort Worth study, with the addition of landfills and lingerie and adult novelty stores to the categories of uses that 80 percent or more of appraisers believe will have a negative effect on the market value of a single-family home.

Distances at Which Effects on Market Value are Not Measurable Question: At what distance would there be <u>No Measurable Impact</u> on the Single-Family Home's market value?

| | 500 ft to ¼ mile | 1/4 mile to 1/2 mile | More than ½ mile | No Opinion |
|---|---------------------|-------------------------|---------------------|------------|
| Adult Media & Video Store (retail sales only) | 5.8 | 23.1 | 60.1 | 11.1 |
| Bar (no live entertainment) | 7.9 | 35.6 | 44.6 | 11.9 |
| Coffee Shop | 32.6 | 23.0 | 15.5 | 28.9 |
| Convenience Store (beer/wine) | 20.9 | 39.8 | 25.5 | 13.8 |
| Elementary School | 22.4 | 25.0 | 27.6 | 25.0 |
| Gentleman's Club/Strip Club | 2.4 | 19.9 | 67.0 | 10.7 |
| Grocery Store | 15.5 | 36.8 | 27.5 | 20.2 |
| High Voltage Power Lines | 27 | 23.0 | 35.0 | 15.0 |
| Homeless Shelter | 2.4 | 22.7 | 62.8 | 12.1 |
| Landfill | 2.0 | 8.9 | 77.3 | 11.8 |
| Lingerie & Adult Novelties Store | 3.5 | 20.3 | 66.3 | 9.9 |
| Lounge (with live entertainment) | 3.0 | 30.5 | 55.7 | 10.8 |
| Neighborhood Playground | 32.1 | 27.7 | 16.8 | 23.4 |
| Pawn Shop | 5.5 | 31.5 | 49.5 | 13.5 |
| Package Liquor Store | 7.5 | 35.0 | 42.0 | 15.5 |
| Religious Institution | 26.5 | 23.2 | 20.5 | 29.7 |
| Video Peep Booth Business | 2.5 | 17.7 | 69.0 | 10.8 |

Notes: Responses here are reported based on the percentage of respondents giving each response.

The most significant finding from the responses to this question is that some 80 to 85 percent of appraisers believe that the negative effect of sexually oriented businesses on the market values of single-family homes disappears only after a quarter-mile or more, and more than 60 percent believe that it disappears only after a half-mile or more. At 1,320 and 2,640 feet, respectively, these are significantly greater distances than the separation requirements of 500 or 750 feet often required under local ordinances.

The responses for the distance effects of homeless shelters on market values are essentially similar to those for sexually oriented businesses, as they were on the previous question. Not surprisingly, an even larger number of appraisers believe that the negative effects of landfills on market value diminish only after a half mile or more. Although a larger percentage of appraisers believe that the market effects of the sexually oriented businesses extends a half-mile or more than the percentage who believe that the secondary effects of a bar, a lounge with live entertainment, a pawn shop, or a liquor store, extends that far, when the number who believe that the negative effects extend a quarter mile are added to those who believe that it extends a half mile, the totals for those uses are of the same order of magnitude as the totals for sexually oriented businesses.

EFFECTS ON MARKET VALUE OF COMMUNITY SHOPPING CENTER

Effects of Various Land Uses

If located <u>within 500 feet</u>, how would the listed land use <u>potentially</u> affect the market value of a Community Shopping Center?

All responses should be based on your best professional opinion as an appraiser working in normalized or balanced market atmosphere

| | Negative | Positive | No Impact |
|---|----------|----------|-----------|
| Homeless Shelter | 76.2 | 0 | 18.8 |
| Landfill | 75.1 | 1 | 17.98 |
| Video Peep Booth Business | 67.8 | 0 | 28.2 |
| Gentleman's Club/Strip Club | 61.2 | 0 | 34.3 |
| Adult Media & Video Store (retail sales only) | 58.4 | 0 | 38.1 |
| Lingerie & Adult Novelties Store | 50.7 | 0.5 | 44.3 |
| Package Liquor Store | 26.5 | 2.5 | 66 |
| High Voltage Power Lines | 25.9 | 0.5 | 68.2 |
| Lounge (with live entertainment) | 23.9 | 4.0 | 66.2 |
| Bar (no live entertainment) | 15.5 | 3.0 | 78 |
| Pawn Shop | 11.5 | 7.5 | 77 |
| Elementary School | 8.0 | 12.9 | 74.6 |
| Neighborhood Playground | 3.0 | 10.9 | 81.1 |
| Religious Institution | 5.2 | 7.8 | 87 |

Results reported here in percentage of respondents giving each answer.

Uses here are ranked by the percentage of respondents indicating that a particular use would have a negative effect on property values; in the original survey, the uses were alphabetized.

Clearly some appraisers who believe that a variety of adult-oriented and other high-impact retail uses have a negative effect on the value of a single-family home do not believe that such

uses have a negative impact on the market value of a community shopping center. It is important to note, however, that, even after allowing for the margin of error, a significant majority of appraisers believe that all types of sexually oriented businesses identified in the survey have a negative effect on the market value of a community shopping center.

Distances at Which Effects on Market Value are Not Measurable At what distance would there be <u>No Measurable Impact</u> on the Community Shopping Center's market value?

| | 500 ft to ¼ mile | 1/4 mile to 1/2 mile | More than ½ mile | No Opinion |
|---|---------------------|-------------------------|---------------------|------------|
| Adult Media & Video Store (retail sales only) | 18.4 | 25.1 | 35.8 | 20.7 |
| Bar (no live entertainment) | 30.4 | 14.9 | 18.6 | 36.0 |
| Elementary School | 32.1 | 12.7 | 17.6 | 37.6 |
| Gentleman's Club/Strip Club | 17.1 | 24 | 40.6 | 18.3 |
| High Voltage Power Lines | 28.3 | 18.7 | 21.1 | 31.9 |
| Homeless Shelter | 11 | 24.7 | 49.5 | 14.8 |
| Landfill | 7.1 | 17.4 | 59.8 | 15.8 |
| Lingerie & Adult Novelties Store | 18.4 | 23 | 36.8 | 21.8 |
| Lounge (with live entertainment) | 23.5 | 19.9 | 25.9 | 30.7 |
| Neighborhood Playground | 32.9 | 13 | 13 | 41.0 |
| Package Liquor Store | 25.2 | 23.9 | 19.6 | 31.3 |
| Pawn Shop | 31.9 | 15 | 17.5 | 35.6 |
| Religious Institution | 34.8 | 14.9 | 10.6 | 39.8 |
| Video Peep Booth Business | 11.2 | 25.7 | 44.1 | 19.0 |

Results reported here in percentage of respondents giving each answer.

Response rates to this question were lower than to others, and the significant number of respondents who expressed "no opinion" indicates that clear findings are more difficult to make on this issue. The percentages of respondents who believe that the negative effects extend a half mile or more are far lower than the comparable percentages when questions were posed about the distance at which the negative effects on market values of single family homes.

CONCENTRATION OF USES

Effects on a Market Value of a Single-Family Home

Would a <u>concentration</u> (2 or more uses within a couple of blocks) have additional impact on the Single-Family Home's market value?

| | | Yes Added Impact | No, Added Impact | No Opinion |
|---|-----|---------------------|---------------------|------------|
| | | | | |
| Gentleman's Club/Strip Club | 203 | 83.7 | 8.9 | 7.4 |
| Adult Media & Video Store (retail sales only) | 203 | 82.8 | 8.4 | 8.9 |
| Video Peep Booth Business | 201 | 81.1 | 10 | 9 |
| Landfill | 203 | 80.3 | 12.8 | 6.9 |
| Homeless Shelter | 205 | 79.0 | 11.2 | 9.8 |
| Lingerie & Adult Novelties Store | 198 | 76.8 | 14.1 | 9.1 |
| Lounge (with live entertainment) | 200 | 75.5 | 17.5 | 7 |
| Bar (no live entertainment) | 203 | 72.8 | 19.3 | 7.9 |
| Pawn Shop | 197 | 66.5 | 24.9 | 8.6 |
| High Voltage Power Lines | 199 | 65.8 | 21.1 | 13.1 |
| Package Liquor Store | 195 | 62.1 | 28.2 | 9.7 |
| Convenience Store (beer/wine) | 195 | 44.1 | 45.6 | 10.3 |
| Grocery Store | 194 | 35.1 | 53.1 | 11.9 |
| Neighborhood Playground | 194 | 28.4 | 58.2 | 13.4 |
| Elementary School | 192 | 28.1 | 56.8 | 15.1 |
| Religious Institution | 191 | 24.1 | 59.7 | 16.2 |
| Coffee Shop | 195 | 17.9 | 69.2 | 12.8 |

Results reported here in percentage of respondents giving each answer.

Uses here are ranked by the percentage of respondents indicating that a concentration of a particular use would have a increase the effects on market values; in the original survey, the uses were alphabetized.

Discussion of these responses follows the next question and set of responses.

Effects on Market Value of a Community Shopping Center Would a <u>concentration (2 or more uses within a couple of blocks)</u> have additional impact on the Community Shopping Center's market value?

| | N | Yes Added Impact | No, Added Impact | No Opinion |
|---|-----|---------------------|---------------------|------------|
| Homeless Shelter | 186 | 69.9 | 21.5 | 8.6 |
| Gentleman's Club/Strip Club | 186 | 69.4 | 23.7 | 7 |
| Landfill | 186 | 67.7 | 22.6 | 9.7 |
| Adult Media & Video Store (retail sales only) | 191 | 64.4 | 27.7 | 7.9 |
| Video Peep Booth Business | 187 | 63.6 | 28.9 | 7.5 |
| Lingerie & Adult Novelties Store | 184 | 60.3 | 31.5 | 8.2 |
| High Voltage Power Lines | 178 | 36.5 | 48.9 | 14.6 |
| Package Liquor Store | 179 | 35.8 | 53.1 | 11.2 |
| Lounge (with live entertainment) | 179 | 33.5 | 55.3 | 11.2 |
| Bar (no live entertainment) | 178 | 27.5 | 62.4 | 10.1 |
| Pawn Shop | 176 | 23.9 | 64.8 | 11.4 |
| Elementary School | 172 | 18.6 | 69.8 | 11.6 |
| Neighborhood Playground | 177 | 14.7 | 71.8 | 13.6 |
| Religious Institution | 175 | 12.6 | 72.6 | 14.9 |

Results reported here in percentage of respondents giving each answer.

Uses here are ranked by the percentage of respondents indicating that a concentration of a particular use would have a increase the effects on market values; in the original survey, the uses were alphabetized.

This was an imperfect question. It is highly unlikely that there would be a concentration of landfills or elementary schools. We know that and knew it when we posed the question. To maintain the integrity of the study, however, we did not want to appear to focus on particular uses out of our alphabetized use by dropping some of them out for purposes of some questions. Other studies suggest that the concentration of adult uses increases disproportionately the effects on crime rates in the surrounding area.

Few studies have attempted to analyze the extent to which a concentration increases the negative effects on property values. In the opinions of Florida appraisers, a concentration of sexually oriented businesses and similar adult-oriented uses (bars and lounges) clearly increases the negative effects on the market values of single-family homes. A concentration of sexually oriented businesses (and/or of homeless shelters) stands out as having the most potential negative effect on the market value of a community shopping center; a concentration of bars or lounges is considered by significantly less than a majority of appraisers to have a potentially negative effect on the market value of such a center.

OTHER QUESTIONS

Effect of Operating Hours

Would a retail business open AFTER 11 PM have a negative impact on the market value of Single-Family Homes located within a 5-minute walk (1500 feet)?

| Α | lways | Sometimes | Never | No Opinion |
|---|-------|-----------|-------|------------|
| | 21 | 165 | 17 | 8 |
| | 10 | 78.2 | 8.1 | 3.8 |

Results reported here in percentage of respondents giving each answer.

We asked this question because a number of communities have included limitations on the operating hours of sexually oriented businesses as part of their local regulatory schemes. These responses clearly support limitations of operating hours of businesses within 1500 feet of single-family homes. The difficulty in using this information is that convenience stores are often located within 1500 feet of single-family homes, and most convenience stores operate 24 hours per day. Note that a smaller number of appraisers believe that convenience stores have a negative effect on property values than the number who believe that sexually oriented businesses have such an effect. There is nothing in the response to this particular question, however, that makes any differentiation. Thus, these responses should not be interpreted as supporting a limitation on operating hours of all businesses located within 1500 feet of residential neighborhoods, but not on **only** sexually oriented businesses that fall within such a distance. A local government may, of course, have other data that suggests that sexually oriented businesses might legitimately be limited in ways that other businesses are not.

Effect of Garish Lighting or Signs

If you indicated certain land uses had negative impacts on the market value of a Single-Family Home, would increase the negative impact? 207 responses

| Alway | s Sometimes | Never | No Opinion |
|-------|-------------|-------|------------|
| 7 | 9 119 | 1 | 8 |
| 38. | 2 57.5 | 0.5 | 3.9 |

Results reported here in percentage of respondents giving each answer.

These findings are also statistically significant and also hard to use. Although we had great confidence in using the adjective "garish" and believing that appraisers would know what we mean, attempting to limit "garish" lighting and graphics is far more difficult. "Garish" is simply not a regulatory term. Any attempt to regulate specific content of signs or graphics – beyond prohibiting obscene messages and nude images on signs – raises significant First Amendment issues. We have studied sex businesses in many communities, and we have never seen a sign on such a business that came close to our definition of "obscene," and we have rarely seen one that would violate a ban on public displays of nudity. Some communities have tried to limit lighting and signage at sexually oriented businesses, and the responses to this question would support such limitations at sex businesses and other high-impact uses (including pawn shops, which often have signs that we would consider garish). Specifying what is and is not allowed remains a challenge that so far has been beyond our abilities to address.

WHO RESPONDED

What are your general areas of practice? (you may choose up to two)

| | Count | % |
|---|-------|-------|
| Broward County | 32 | 9.3% |
| Miami-Dade County | 26 | 7.5% |
| Palm Beach County | 27 | 7.8% |
| Treasure Coast (Indian River, Martin & St. Lucie Counties) | 19 | 5.5% |
| NE Florida (Duval, Nassau, St. Johns, Baker & Clay Counties) | 23 | 6.7% |
| Central Florida (Seminole, Osceola, Lake & Orange Counties) | 42 | 12.2% |
| Sarasota-Bradenton – Manatee & Sarasota Counties | 24 | 7.0% |
| Other Location | 9 | 2.6% |
| NW Florida (Escambia, Santa Rosa, Okaloosa, Walton, Bay, Leon & Gadsden Counties) | 24 | 7.0% |
| Lakeland-Winter Haven (Polk County) | 15 | 4.3% |
| SW Florida (Charlotte, Lee & Collier Counties) | 24 | 7.0% |
| N. Central Florida (Alachua, Marion & Gilchrist Counties) | 12 | 3.5% |
| E. Central Florida (Volusia & Brevard Counties) | 20 | 5.8% |
| Tampa-St. Petersburg – Hillsborough, Pasco, Hernando & Pinellas Counties | 48 | 13.9% |

Do you believe that your personal, moral or ethical beliefs have affected your responses to any of the questions in this survey? 213 responses

| Yes | No |
|------|------|
| 60 | 153 |
| 28.2 | 71.8 |

Results reported here in percentage of respondents giving each answer.

How many years of real estate appraisal experience do you have? 214 responses

| 1 – 9 years | 10 – 19 years | 20 – 29 years | 30+ years |
|-------------|---------------|---------------|-----------|
| 3 | 22 | 103 | 86 |
| 1.4 | 10.3 | 48.1 | 40.2 |

Results reported here in percentage of respondents giving each answer.

RESPONSE RATE AND MARGIN OF ERROR

We sent links to the electronic survey to 842 to appraisers holding the SRA or MAI designation in Florida. Thirty-seven of the addresses that we had bounced, and those persons were eliminated from the base calculations. Of those whom we contacted, 213 completed the survey. That gave us a response rate of 26.46 percent which yields a margin of error of 5.78 percent. In some surveys – such as those of voters for President of the United States, where margins are typically narrow – that margin of error would substantially impair if not eliminate any validity of the survey.

In this case, however, the major findings regarding the effects of sex businesses on the market value of single-family homes were supported by 79 to 95 percent of the respondents. Even if the entire margin of error were applied negatively and the resulting responses were thus directly reduced (which is a worst-case example of possible error, not a statistically valid technique), the results would drop to a range of 73 to 89 percent of the respective respondents, still a very strong and firm finding on all of the major issues regarding single-family homes. The percentage of appraisers reporting that they believed that there would be a negative effect on the market value of a community shopping center was somewhat smaller, but, here, also, even applying the margin of error as an entirely negative factor would leave well over half the respondents reporting that sex businesses will have a negative effect on the market value of a community shopping center.

It is also useful to compare the response rate in this study to response rates in other surveys of appraisers. A search of the literature on appraiser's response rates to surveys revealed a range as follows:

| Author | Year | Response Rate |
|------------------------------------|------|----------------------|
| Chan ⁵ | 2000 | 21.0% |
| Clauretie, Bible, et al.6 | 1989 | 23.9% |
| Diskin, Lahev, et al.7 | 1988 | 30.0% |
| Dotterweich and Myers ⁸ | 1995 | 41.5% |
| Fisher, Lentz, et al.9 | 1993 | 33.0% |

⁵ Chan, N. (2000). "How Australian appraisers assess contaminated land." The Appraisal Journal 687(4): 432-439.

⁶ Clauretie, T. M., D. S. Bible, et al. (1989). "Appraisal Regulation And Certification: Appraisers' Views." The Appraisal Journal 57(3): 317-326.

⁷ Diskin, B. A., V. M. Lahey, et al. (1988). "Appraisers' Utilization Of Computer Technology." The Appraisal Journal 56(2): 179-189.

⁸ Dotterweich, D. and G. Myers (1995). "Appraiser Attitudes toward Industry Changes." The Appraisal Journal 63(3): 291-297.

⁹ Fisher, J. D., G. H. Lentz, et al. (1993). "Effects of Asbestos on Commercial Real Estate: A Survey of MAI Appraisers." The Appraisal Journal 61(4): 587-599.

| Kinnard and Worzala ¹⁰ | 1999 | 43.0% |
|---------------------------------------|-------|-------|
| Lahey, Ott, et al.11 | 1993 | 40.4% |
| Smolen and Hambleton ¹² | 1997 | 36.5% |
| Waller ¹³ | 2000 | 50.0% |
| Wolverton and Epley ¹⁴ | 2000 | 25.7% |
| Wolverton and Gallimore ¹⁵ | 1999 | 31.7% |
| Wolverton and Gallimore ¹⁶ | 1999a | 31.8% |

Although at the low end of response rates among surveys of appraisers on a variety of subjects, the results in this survey were of the same order of magnitude. Further, most of the other surveys asked appraisers questions about their profession or practices, not hypothetical questions about property values. As experts and consultants, we certainly understand the reluctance of experts to respond to hypothetical questions in their area of expertise for a nonclient, without compensation and with no firm understanding of how the material will be used. When all of those factors are considered, we believe that the response rate is understandable. Further, as noted above, the findings are so clear that the relatively high margin of error resulting from the lower response rate has no effect on the substantive findings of the study.

FINDINGS AND CONCLUSIONS

FINDINGS RELATED TO SEXUALLY ORIENTED BUSINESSES

The following findings and conclusions can clearly be drawn from this survey:

• Between 80 and 95 percent of Florida appraisers believe that gentleman's clubs/strip clubs, adult video stores (retail only) and video peep both businesses have a negative

_

¹⁰ Kinnard, W. N. and E. M. Worzala (1999). "How North American Appraisers Value Contaminated Property and Associated Stigma." The Appraisal Journal 67(3): 269-279.

¹¹ Lahey, K. E., D. M. Ott, et al. (1993). "Survey of the effects of state certification on appraisers." The Appraisal Journal 61(3): 405-413.

¹² Smolen, G. E. and D. C. Hambleton (1997). "Is the Real Estate Appraiser's Role Too Much To Expect?" The Appraisal Journal 65(1): 9-17.

¹³ Waller, B. D. (2000). "A Survey of the Technology Astuteness of the Appraisal Industry." The Appraisal Journal 68(4): 469-473.

¹⁴ Wolverton, M. L. and D. Epley (2000). "National Survey of Residential Appraisers Shows SRAs Have More Earning Power." The Appraisal Journal 68(4): 395-405.

¹⁵ Wolverton, M. L. and P. Gallimore (1999). "Client feedback and the role of the appraiser." The Journal of Real Estate Research 18(3): 415-431.

¹⁶ Wolverton, M. L. and P. Gallimore (1999). "A cross-cultural comparison of the appraisal profession." The Appraisal Journal 67(1): 47-56.

- effect on the market value of single-family residences located within 500 feet of such a use;
- A slightly smaller percentage (between 81 and 93 percent) believe that a lingerie and adult novelty store has a negative effect on the market value of a single-family residence located within 500 feet of such a use [with a margin of error of about 6 percent, the difference is probably not statistically significant, although it is identifiably so];
- More than 80 percent believe that the negative effect on market value extends at least a quarter of a mile (1,320 feet) and more than 60 percent believe that it extends more than half a mile (2,620 feet);
- More than 75 percent believe that the concentration of two or more such uses increases
 the negative effect on market values of a single-family home (adjusting for margin of
 error, range is 73 percent to 85 percent);
- Again, a slightly smaller percentage believe that the concentration of lingerie and adult novelty stores will have such an effect, but the difference in this case is clearly not significant;
- A majority of Florida appraisers believe that a video peep show business, a gentleman's club/strip club or adult media and video store (retail only) will have a negative effect on the market value of a community shopping center located within 500 feet (allowing for margin of error, range is from about 61 percent to 75 percent for the video peep business and from 52 percent to 67 percent for the other two;
- About half of Florida appraisers believe that a lingerie or adult novelty store will have a negative effect on the market value of a community shopping center located within 500 feet (allowing for the margin of error, range is 45 to 57 percent);
- About 80 percent believe that the negative effect on market value of a video peep show business extends at least a quarter of a mile (1,320 feet) and more than 40 percent believe that it extends a half mile or more (2,620 feet):
- About 60 percent believe that the negative effect on market value of a gentleman's club/strip club, adult media and video store (retail only) and a lingerie and adult novelty store extends at least a quarter of a mile, and about 25 percent believe that it extends a half mile or more;
- Nearly 70 percent believe that the concentration of two or more gentleman's club/strip clubs increases the negative effect on market values of a community shopping center (range is 63 to 75 percent);
- About 60 percent believe that the concentration of two or more video peep show business, adult media and video store (retail only), and/or lingerie and adult novelty store increases the negative effect on market value of a community shopping center;
- About 95 percent of Florida appraisers believe that "bright, animated, or garish lighting or graphics" may or will increase the negative impact of a business that has negative effects on the market value of a single-family home some 38 percent responded "always" and another 57 percent responded "sometimes";

- More than 80 percent of Florida appraisers believe that having a retail business that is open after 11 p.m. may have a negative effect on the market value of a single-family home located within 500 feet only 10 percent said "always" in response to this question; 78 percent said "sometimes";
- The findings related to lighting, signage and operating hours are not limited to sexually oriented businesses.

THE FINDINGS AND OTHER HIGH IMPACT USES

Overview

Several other high-impact uses – which might also be called "NIMBY"s (Not In My Back Yard) or "LULU"s (Locally Unwanted Land Uses) – were considered by respondents to have negative effects on property values of the same order of magnitude as the negative effects of sexually oriented businesses.

The underlying purpose of this study was to determine whether sexually oriented businesses have measurable negative secondary effects that justify increased regulation for such businesses. Clearly the results of this study show substantial, measurable secondary effects which, in our opinion, justify special zoning regulation of such uses, including but not limited to separation distances from single-family residences. These findings would appear similarly to support special regulation of the other high-impact uses, including homeless shelters, lounges with live entertainment, bars, high voltage power lines and pawn shops. Although somewhat beyond the scope of the report that we were retained to perform, we believe that it is both appropriate and necessary to offer some specific comments on that topic.

High Voltage Power Lines

Utilities in Florida are regulated by the Public Service Commission. The state exercises a comprehensive set of regulations that largely preempts local regulation of the design and location of utility facilities. To the extent that such power lines already exist, presumably those who purchase real estate factor the effect of the lines into determining what price they are willing to pay for property. The issue of mitigating the impact of high voltage power lines on the value of single-family homes, shopping center and other uses that pre-exist proposed power lines is largely beyond the control of Palm Beach County. There is thus no reason to give further consideration here to the issue of local land-use regulation and the effects of high voltage power lines on property values.

Landfills

The location and operation of landfills is subject to a complex federal-state regulatory scheme for which the basic policies are established in the federal Resource Conservation and Recovery Act. See Chapter 403 of the Florida Statutes. Local control of the location of landfills is limited. To the extent that a landfill already exists, presumably those who purchase nearby real estate factor the effect of the lines into determining what price they are willing to pay for property. The establishment of future waste disposal sites is controlled in part through Chapter

403 of the Florida Statutes and further limited under the Palm Beach County Solid Waste Act¹⁷, which includes this provision:

- (1) It is unlawful to violate this act [article] or the rules duly adopted pursuant to it. After the effective date of this act [article], no person shall:
 - (a) Place or deposit any solid waste in or on the lands or waters located within the county except in a manner consistent with the countywide solid waste program.
 - (b) Burn solid waste except in a manner consistent with the countywide solid waste program. 18

Through local and state permitting processes, officials of Palm Beach County have the opportunity to address the negative secondary effects of a proposed landfill on a case-by-case basis; such case-by-case review is Constitutionally proscribed for adult uses. Thus, the treatment of landfills is clearly distinguishable from that of sexually oriented businesses for land-use purposes.

Bars and Lounges

Palm Beach County has recognized the potential negative secondary impacts of bars and lounges, both of which fall under the definition of "Cocktail Lounge" in the Palm Beach County Unified Land Development Code, which imposes these restrictions:

a. Separation

A cocktail lounge shall not be located within 250 feet of a residential district and shall be separated a minimum of 750 feet from another cocktail lounge. The Zoning Director may ask for assigned/sealed survey certifying that another lounge does not exist within 750 feet off the subject lounge, a residential district is more than 250 feet from the subject lounge, or the subject lounge is more than 500 feet from a school as required by the State of Florida.

b. CN District

Shall not exceed 1,500 square feet of GFA.

c. CHO District

Shall be contained in an office, hotel or motel structure and shall be limited to a total floor area that does not exceed ten percent of the GFA of the entire structure, unless approved as a requested or Class A conditional use.

d. CG District and PDDs

Shall meet the separation criteria above, unless approved as a requested or Class A conditional use.

e. Outdoor Areas

¹⁷ Palm Beach County Code, Chapter 26, Article II.

¹⁸ Palm Beach County Code §26-42.

Outdoor seating and open lounge areas shall be setback a minimum of 100 feet from adjacent residential districts or uses. 19

Homeless Shelters

There appear to be no specific provisions allowing homeless shelters in Palm Beach County. Thus, any effort to establish a homeless shelter would require a public review process through which issues related to negative secondary effects could be addressed.

Pawn Shops

Palm Beach County has recognized the potential negative secondary impacts of pawnshops. The Palm Beach County Unified Land Development Code includes these specific restrictions on pawnshops:

a. Separation

Shall be located a minimum of 2,000 feet from another pawnshop.

b. Setbacks

Shall be setback a minimum of 150 feet from any property line abutting a residential use or an area designated as residential by a Local Plan.

c. Hours of Operation

Shall not be open to the public prior to 7:00 a.m. or later than 10:00 p.m. daily.²⁰

Discussion

The responses from appraisers show clearly that a significant majority of them believe that all types of sexually oriented business included in this survey have a negative impact on the values of nearby single-family homes and community shopping centers. The same group of appraisers also identified several other land uses that can have a significant negative effect on market values. This section of the report was included to answer this question – "Does Palm Beach County impose additional controls on all identified land uses that may have similar negative secondary effects, or has it singled out sexually oriented businesses?" The answer is clearly that it does, to the extent that it can do so under state law, impose additional regulations on all of the uses identified by a majority of appraisers as having a negative secondary effect on the market values of properties. It has no control over high voltage power lines; it has limited control over landfills but has clearly exercised what control it has. Bars, lounges, and pawn shops are subject to the same types of additional regulations as sexually oriented businesses. The only problematic use that is not subject to specific additional regulations in Palm Beach County is a homeless shelter. Because such a use is not listed as a permitted or accessory use under the Unified Land Development Code, such a use could be approved only through a rezoning, variance or other discretionary review process, through which the County could

-

¹⁹ Palm Beach County ULDC Article 4, Part B, Section 1, paragraph 67.

²⁰ Palm Beach County ULDC Article 4, Part B, Section 1, paragraph 97.

consider both the potential benefits and the potential negative secondary effects of such a shelter.

The controls imposed on pawn shops and bars and lounges are similar but not identical to those imposed on sexually oriented businesses. There is no Constitutional imperative that they be treated similarly – only that the County show that it is serious about addressing secondary effects and is not just using that as an excuse to discriminate against sexually oriented businesses. There are good reasons why the regulations imposed on other high-impact uses should be different and not identical to those imposed on sexually oriented businesses. Although the impacts of all of these uses on the market values of single-family residences and commercial properties appear to be similar, these uses differ in other characteristics and, undoubtedly, in other impacts on the community. There are well-documented negative effects of sexually oriented businesses on crime rates, in part because such businesses attract "soft targets" and criminals who prey on them. There is no reason to believe that pawn shops similarly attract soft targets. Although patrons of bars and lounges may also be soft targets, they differ in other ways from sexually oriented businesses. One of the types of crime associates with sexually oriented businesses is prostitution and other sex crimes. There is little reason to believe that a typical bar, or a lounge with a live country and western band, would similarly attract people who are interested in commercial sex transactions.

We do not have the research to identify all the potential similarities and differences between sexually oriented businesses as a group and these other categories of uses – homeless shelters, pawn shops, lounges with live entertainment and bars. We do, however, have enough experience in dealing with problematic land uses to know that there are differences and that it is entirely reasonable for elected officials to conclude that they thus should be treated differently. The plurality of the Supreme Court in a 2002 decision indicated that it is important to allow local governments a "reasonable opportunity to experiment with solutions' to address the secondary effects of protected speech." The courts are far more deferential to local governments on land-use controls that do not potentially affect First Amendment rights than they are on regulations of signs, religious uses, and sexually oriented businesses. It is thus entirely reasonable to extrapolate from its position regarding sex businesses that it would defer to the judgment of Palm Beach County elected officials that bars, lounges and pawn shops should be subject to a different type of additional regulation than are sex businesses.

²¹ City of Los Angeles v. Alameda Books, 535 U.S. 425, 122 S. Ct. 1728, 1736, 152 L. Ed. 2d 670, 683-84 (U.S. 2002), remanded for further proceedings at 295 F.3d 1024 (9th Cir. 2002).

APPENDIX – ADDITIONAL COMMENTS RECEIVED

COMMENTS FROM APPRAISERS PRACTICING OUTSIDE PALM BEACH COUNTY

There are other uses that could have potential negative impacts, including cellular towers, industrial/residential uses in close proximity, etc.

Obviously, many other conditions contribute to the positive or negative influences. Buffers, light shields, noise abatements, fencing, size of signs and lights, etc. In today's world with all of the predators, any sex related uses are negative for residential, and possibly commercial depending on its trade area demographics. Fundamentals of real estate, location is everything, and consistency, compatibility, and common sense create underlying value. Value is established by the market (people) in a very uncomplicated way.

I NOTE THAT THESE ISSUES REFLECT HUMAN NATURE AND CULTURE WHICH VARIES SOMEWHAT BY NEIGHBORHOOD. ALSO, SUCH INFLUENCES VARY WITH MARKET CONDITIONS, WITH THE DEGREE OF NEGATIVE IMPACT AFFECTED BY MARKET CONDITIONS. IN A HOT MARKET FOR INSTANCE NEGATIVELY IMPACTED PROPERTIES DURING MORE NORMAL MARKET CONDITIONS MAY REACH PARITY WITH NON AFFECTED PROPERTIES.

It's more important that commercial uses be out of sight", rather than the distance. You would think rational, informed purchasers would care about a landfill being located close. Lee County seems to show that common sense no longer exists. 3 successful developments within 1 mile of a landfill?? I answered based on what I would expect to occur. The facts don't always bear out what seems reasonable or rational."

Adverse influences = noise, privacy, security + ability to sell to all potential users including those who may have religious beliefs that would preclude a location adjacent to or near several of the businesses described. If segments of the population remove themselves from the potential marketplace, demand and then prices suffer. Moreover, among those who recognize the adverse influences but do not object on ethical or religious grounds, security and privacy concerns, will still be there and can only be overcome by price discounts.

Gas Stations probably due to environmental issues. As an appraiser doing an appraisal nearby or on a property affected by its near by location to some of these places as mentioned in this survey, my personal moral issues should not come into play. If you asked me if I felt the same way about my personal preference regarding my home being located near or closed to these places, my answers might be different. Different one day and different the other considering my relation with my mentor on that particular day.

Many of the negative impacts are more related to traffic and congestion than the type of use from a "moral" perspective. While some individual buyers may make choices along those lines, many others are simply looking at properties based on market comparison and alternative choices that may be available. I did a multi-year study based on sales and resales and

discovered no negative impact on residential properties that were adjacent to the rear of a strip club. No impact on adjacent commercial was found.

With my market area the cheaper homes tend to be located near the adverse external factors such as industrial areas or adult entertainment areas. Most often I adjust for external ob. when it's either visible or audible from the subject. In upscale areas, negative externals tend to be mitigated by buffer zones and are also mitigated by more appealing shops. The most common external factor for residential is a busy street.

Gated community compared to ungated community - studies we have found gated communities have a price advantage over ungated communities - although an offset is the cost incurred in ungated communities - this would be a good study to consider in the foregoing questionnaire.

Have conducted paired sales analysis for residential uses (impact analysis) by convenience stores with accessory fuel pumps open 24 hours a day.

Proximity Studies of Existing Landfills for proposed Class 1 Sanitary Landfills, and solid waste transfer stations.

Impact of lighted tennis courts in Country Club to abutting sf dwellings.

Office uses/parking lots abutting sf.

Strip commercial fronting major road with sf behind.

Have not found a measurable negative impact in any of the above situations.

The form does not allow to express the real damage of landfills. Type of landfill matters a great deal. Having owned a chain of convenience stores. Never try to go in good class neighborhoods or near churches. Use main streets with good traffic preferably on the going home side of the road. Hope this helps.

Depending on the neighborhood and type of improvements the external elements could have potential for positive AND/OR negative impact. Location of affecting element was not defined in survey, e.g. main street. Location of affected property was not defined, e.g. main or side street. Price levels of affecting and affected properties and other comparative statistics were not defined. Use and dissemination of survey could be misleading and construed as having valid scientific basis. Lawrence Jay, MAI, CCIM

Residential - mobile home parks

Sometimes the impact may not just be value related, but in the marketability of the property due to the surrounding land use's influences. In the current single family market, that can be even more magnified and important.

As the general area values go down, so does the affect on value. Since the tolerance level or expectation level declines with social-economic class. In other words, in high value areas the

affect would be higher."

I think distance is the key with single-family. This is why virtually all new projects are either gated, walled, or buffered with a formal entrance and the homes set back in.

Impact should remain consistent within residential market (positive, negative or none). However, extent of impact would vary depending on type of residential development, reputation of area, economic stage of life, price.

Personal beliefs could impact extent of impact, not presence."

500 to 1/4 Mile feet seemed not enough to remove some negative, maybe more or geographic (major road and that distance or waterway, etc).

Linkages (i.e., road patterns and buffers) will have a significant impact on the extent to which the external influences impact value. Linkages will be as important as simple distances.

Some of the questions were a little difficult to answer. For example, having a concentration of Elementary Schools near a Single Family home would have an additional impact (positive impacts). I was not sure if you were referring to positive and negative additional impacts.

Convenience to shopping is often a plus to single-family development locations, however, usually only retail trade that is non-offensive to family lifestyles would be acceptable in close proximity.

I believe that each case involving negative influences is very site and market specific.

In some of our markets, the historical acceptability of long term negative" factors reduces the degree of impact. Also, issues beyond just proximity might be considered, relative to geographical boundaries as well as topography, which might limit visibility more so to the negative impactors, might reduce degree of impact.

I a perfect world, there should be a buffer zone of multiple family dwellings (duplexes, condo's, etc.) between commercial businesses and single family homes. My personal philosophy is adult entertainment venues should be in specially zoned districts away from single family neighborhoods and preferably on the out skirts of town and subject to use changes. The local landfill area would be an appropriate location for adult entertainment establishments.

Generally neighborhoods are insular except residential homes on high traffic arteries. The impact of negative influences on home values cannot be measured if demand exceeds supply. My experience is that homes adjacent to commercial command similar prices as those in PUDs. There is an indistinguishable value difference when all factors are weighed. Demand fueled by low mortgage rates obliterated external negatives, and will do so until the market is in balance. Proximity or within 500' of negatives may impact value, but the impact to greater distances is impossible to measure without total subjectivity.

Location is important to all of the above questions. While some may negatively affect value in

some cases, in others it may not have any affect. Obviously, keeping uses homogeneous is best, however, as commercial uses creep closer to residential areas the more wholesome the uses the less negative effect there would be to the residential uses. This would also be true of commercial properties. Uses that are open after 11:00 PM could have a negative influence on retail uses that close before 11:00 PM.

Opinions vs. Reality based on market data - Interesting comparison. I have always been wary of opinion polls since they are not market supported with data. i.e., value contribution of remodeling which is done annually - based solely on opinions. Anyway, good luck.

Much depends on the character of many of the uses that could potentially have a negative impact. A nice restaurant/bar or Irish Pub in the right neighborhood and properly designed is a positive in some locations (young, affluent areas), while perhaps a detractant in others. No one size fits all for the items noted above. A landfill is never good!

In my past studies, the proximity only mattered on foot traffic (homeless shelter). Other neg. impact only showed up if you drove by the negative use coming and going to the home. (except lighting) Landfills will usually be lower priced homes

It would be my opinion that any over concentration of a non-conforming" use in a residential area would be a negative affect. It is also my opinion that such effect is less on homes below the medium price range for the area."

Answers would vary depending on the traffic flow, general outdoor exposure, etc. A homeless shelter that had loitering outside day and night would be more obtrusive than one where individuals were contained internally.

In general, I believe most commercial uses in proximity to single family will have a negative impact to single family value while I do not believe the inverse to be true. In my opinion any use with the potential to draw patrons of questionable moral character will have a negative impact on a community commercial use mainly due to the public's perception on compromised safety and security. Other commercial or institutional uses which may draw potential patrons would have a generally positive influence on a community commercial use.

The uses that appear negative are considered positive if they generate more traffic to the locale than they inhibit. I changed the answer to Q3, adult media store several times, finally deciding it would do a bit more harm than good.

I don't appraise single family homes or community shopping centers. However, I appraise multi-family rental properties located throughout the state. With this said, the impact on the various land uses will depend upon the individual neighborhood (inter city, downtown, upscale, lower-income, suburban, rural, etc.). A nearby grocery store and school may be a blessing in a lower income area, but a headache/negative for an upscale suburban area.

less reliance upon the auto; inclusionary housing/zoning; mixed use developments; smart growth and new urbanism" initiatives; compatible and homogeneous land uses in neighborhoods;

I look forward in receiving survey results, send results to mcannon@irr.com; best regards."

The degree of impact of adverse externalities will not be uniform across all types and stratas of single family dwellings. The impact will be greater (in absolute and relative terms) for higherend homes than in more basic housing. In other words, the adverse influence of an adjacent pawn shop may have neglible impact on a 1,000 SF, 1950's vintage SFR, but a significant adverse impact on a 5,000 SF, 2000 vintage SFR.

Less and less as time passes and government becomes more and more involved in what people can and cannot believe or do.

Answer to Q6 could be maybe."

Too broad to be effective. Neighborhoods are economically stratified and higher priced homes have owners not willing to accept most of the above external influences, while lower priced home owners offer less or no resistance.

I believe that a view of and direct access to the noxious use is equally as important as simple distance. I know of some high end residential neighborhoods within 500 feet of some of the listed uses which are effectively screened" by gated access, landscape or wall buffer, etc.

Good Luck!"

I have done a number of studies over the years regarding impacts of overhead power lines, gas pipelines, proximity to roadways, proximity to crematoriums, etc. The location of the particular encumbrance (property line versus going down the middle) has a significant impact on the percentage, if any, reduction in property value. In this particular line of questions, it is my opinion that the value of the single family residences could have an impact on the damages, if any. It has been my experience that more expensive or higher priced homes would be negatively affected by these types of influences versus more modest dwellings that may not be affected at all.

My answers are influenced by what type" of coffee shop(Starbucks franchise or neighborhood Mom & Pop) and what type of Grocery store (organic or big chain)

While one could conclude that an appraisers personal, moral and ethical beliefs affect appraisal reports, there is clearly a different maintenance level of housing close to adult video, pawn shops, etc. than housing close to a playground or elementary school."

Distance may not be as much of an issue as walking distance or direct access. If I have a house this is accessed thru a subdivision that is within 500' of an Adult club or other use I may feel has a negative impact but there is no direct access from this negative use to my house I would not see it as much as an issue as a use that I have to drive by" to get to my house."

In many instances the case it what attracts which use. The negative influences are generally in lower quality areas. Does the lower quality areas attract the negative influences or does the presence of negative influences create the lower quality areas?

Buffers are reasonably effective in separating single-family homes from negative commercial influences. Landscaping, walls, as long as they are maintained well. Noise, sex shops probably the worst if not buffered. Community shopping centers can buffer practically anything with enough landscaping (low so signage can be seen) lighting, and appearance of safety."

Above can't be answered as an appraiser - only from the view of a house or retail store buyer (which we have been). Appraiser requires market data to support conclusions, not just individual opinions. Conclusions re: homeless shelter assumes on-site feeding of the homeless that do not live on that site.

In my experience, it's not so much the type of business but how much commercial use is within too close proximity. A house near a large commercial corridor will be negative in most buyers' eyes especially with small children. A playground nearby might be good with a family with children, but also a constant noise and traffic issue if located too close. It's not so black & white. Good survey though!

The impact of the adult establishments/bars is much like that of the high voltage line in that the impact is likely to be based more in the perception of the market participant than in reality. People think there will be problems (noise, undesirable patrons, crime) - whether these businesses actually promote noise, crime, etc... is beside the point - people think they do.

While I do not believe that moral or ethical considerations impact the opinions above, the fact that my primary office is in one of the more rural locations of Florida (Bradford County) might impact my answers, particularly in relation to what our environment is here, regarding fewer diverse such impacts.

The negative impact only applies in a nice neighborhood. An already blighted neighborhood would not experience additional negative consequence from the introduction of additional influences as listed above (or at least not to the same degree)

Buffers could help mitigate the negative influence.

Impacts will vary based on the demographics of the neighborhood and price of housing. For example, a pawn shop may have a significant negative effect if it opened in a neighborhood of higher priced housing, but may be welcomed in a lower priced, near-poverty level neighborhood. An adult entertainment store may have a significant negative effect if opened in a neighborhood known for its many religious institutions and playgrounds, but less effect if it opened near an existing liquor store or pawn shop.

I once did an extensive search of diminution in value on home prices due to high voltage power lines, and to my surprise found no loss, and in fact homes sold faster along the easement because homeowners effectively had additional land.

The impact of a homeless shelter was shown in downtown Sarasota where homeless were found sleeping in restrooms, causing littering, etc. Landfills are rarely found in areas containing shopping centers today. This is due to problems with methane gas, venting requirements, sinking, etc.

Mixed uses are good for positive long term viability, however the past institutional preference has been against this mixed use village" concept. I have worked in 13-states including 4-non-disclosure states."

When I was doing the survey, I made a couple of selections, and then decided that I would rather not comment, or it did not appear to me that a comment was needed. I could NOT deselect. So I endeavored to select the most minimal response. I am not sure how much, if at all it will affect the survey (maybe 2, or 3 responses for me, so you can figure the stats on that).

Land uses that may have a potential impact on single family housing do not have to be those that reflect the "seedy" or unpopular aspects of life, but can be those that are well regarded, but draw a lot of traffic, or have affairs or activities that draw crowds, traffic or noise daily or several times a week. "

Many of these answers depend on the particular neighborhood.

Senior citizens in our county are trying to close all the doors and gates. They want NO growth and NO change. This is the biggest detriment we face.

Flagler County is not listed. I have no experience in commercial appraisals and therefore I am not qualified to answer that part of the survey. "

I think the influences of lounge, pawn shop, package store, and adult clubs would be given greater weight in starter subdivisions with young couples and kids, as well as upper end subdivisions.

sservic2@tampabay.rr.com

Carwashes that are bright and loud have also been a concern of residents. "

COMMENTS FROM APPRAISERS PRACTICING IN PALM BEACH COUNTY

The degree to which certain negative factors impact value depends in large part upon the area. For example, in certain areas with very strict zoning regulations a strip club, if it were allowed to exist, or even a Hustler" type store would be a huge problem. In these cases rather than making a shopping center 10% or 20% less it could just rule it out as a potential purchase by a REIT. In other areas all centers are affected by land uses such as liquor stores and pawn shops, so there is no discernable difference, as long as the comparables used are taken from that same area. "

Many times it is not reflected in sales price but rather in marketing time. We did a study years ago on the impact of cell towers on sfr. The results were surprising in that there was no discernable drop in value as you got closer to the tower; the marketing time was just much longer."

Without well thought out, uniform and consistently implemented master land use plan(s), prices/values will, in all likelihood, will 'mirror' non-compatible land uses.

They may impact value in the form of stigma due to contamination, noise, odor, high voltage lines or other obnoxious impacts to the property/environment.

This survey instrument was nicely put together but probably of no use in your practice and no value in a litigation matter. You should be using GIS and sales analysis for this.

Land use impacts can vary tremendously from neighborhood to neighborhood. Many influences might have a general impact either positive or negative on many if not all properties in a market. Example of variance: a bar with or without live entertainment or a store or cafe could command a premium in some markets to some buyers (i.e. second home) in others it may not have an impact or be negative. Walking distance to facilities may appeal to some and be distasteful to others.

The benefits of surveys like this are highly questionable, as each appraisal is unique. Also negatives can carry less impact in a dynamic (read sellers) market."

This area of South Florida is probably typical of the rest of the nation in that negative influences on single family homes within 500 feet would be felt in the case of adult oriented enterprises within 500 feet of single family homes with this effect somewhat diminished as regards to over 55 years of age restricted communities. Family oriented subdivisions would definitely be positively affected by nearby playgrounds, elementary schools, parks and shopping centers. Hospitals would more positively affect senior residents.

Many of the uses that are listed for affecting a community shopping center are contained within neighborhood centers.

If a community shopping center contains a potentially offensive use (bar, lounge, etc.), the location within the center is significant. An end unit facing the street will repel shoppers; a location in the elbow" will have a much less significant impact."

You left off major road ways, in Miami they have little effect on residential values, but add to shopping center values. In Broward they have a major negative effect on residential values while having positive effect on commercial values.

Much of the impact is commensurate with the price class of the surrounding residential home. The lower the price class less the impact, and vice versa.

I don't think community shopping centers are too sensitive to these different land uses unless they are so prevalent that they tend to stigmatize an area or location.

As for SFR values - If homes are located in relatively close proximity to retail uses, I wouldn't think that a different retailer would have any significant effect on value. After all, the proximity of the retail is already accounted for in the nearby subdivision values. However, when you start to concentrate potentially objectionable uses or highlight them with bright, animated, or garish lighting or graphics, there is naturally the possibility of some associated stigma. You want

your SFR to be sufficiently buffered from undesirable noise or traffic and this could be determined largely by the orientation juxtaposition of the entrance to the neighborhood as opposed to the distance.

Sounds like you're using the survey method to support your damages position and I hope this helps. I would very much appreciate a copy of the results if you don't mind. woolslair@aol.com"

Positive impact of underground utilities (powerlines) in residential neighborhoods is based on aesthetic considerations. However, effect on values in future, if any, may also be influenced by windstorm safety considerations if underground electrical proves to provide better protection from extended power outages.

I believe that my answers are objective. However, I also believe that my answers are affected by my personal beliefs. I can reconcile the two as I believe that my reactions to the topics above are most typical to buyers in the market and that my reactions personally, are representative. I would also add the caveat that my reactions to some of the influences would be different if I knew the specific age market" or "price range market" for the SFR neighborhood. Obviously walking distance to a supermarket is more advantageous to a 55+ community. Walking distance to an elementary school is more advantageous to a young couple startup home neighborhood. I did not respond to commercial properties as I do not appraise these properties."

The results of this survey are likely to be skewed. if a single family residence is located within 500 feet of an adult store, the nature of the neighborhood is also in decline to have this type of use; differentiation of the impacts, then is difficult. Also the types of uses (lounges, adult, etc) are on busy roads so the residence is likely also on a busy road and impacted by this, as well.