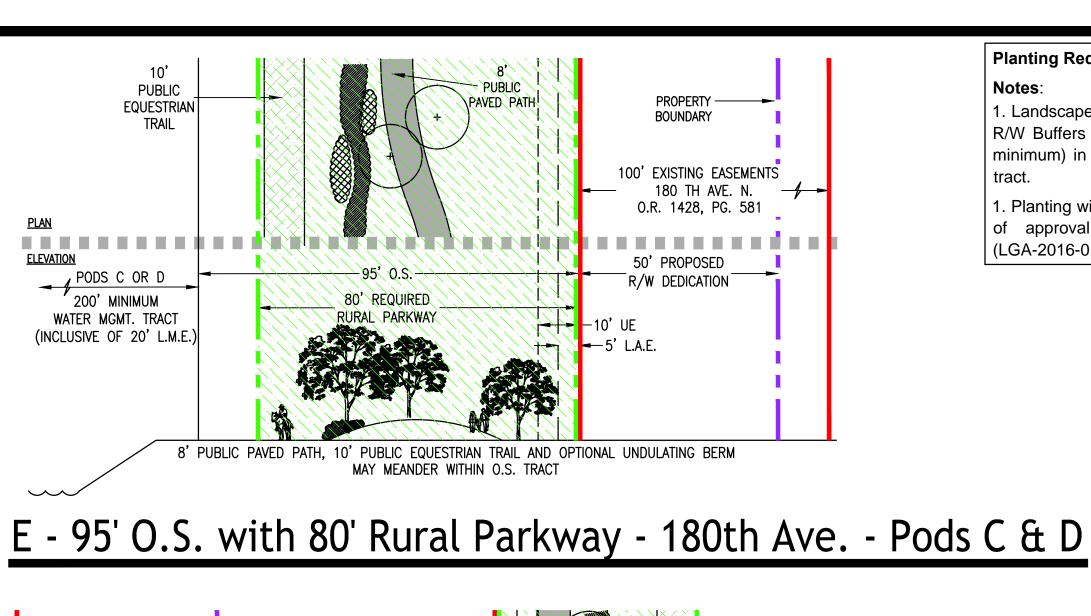
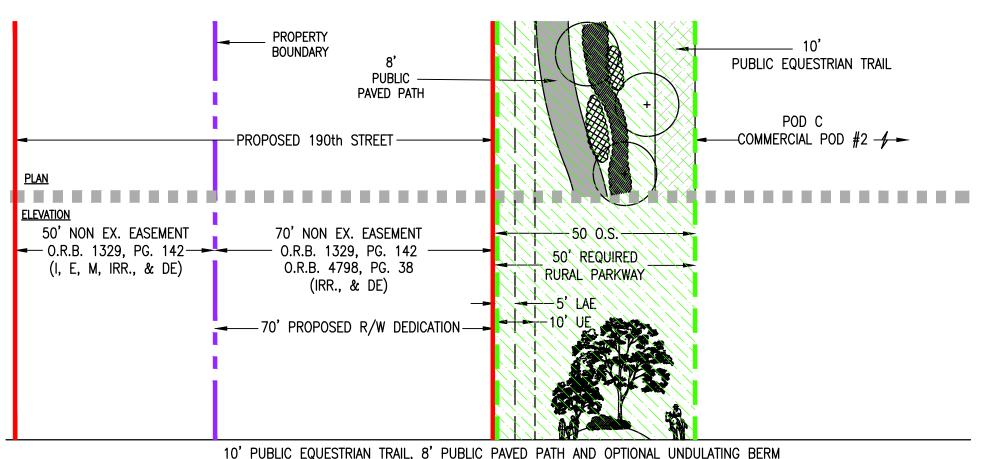
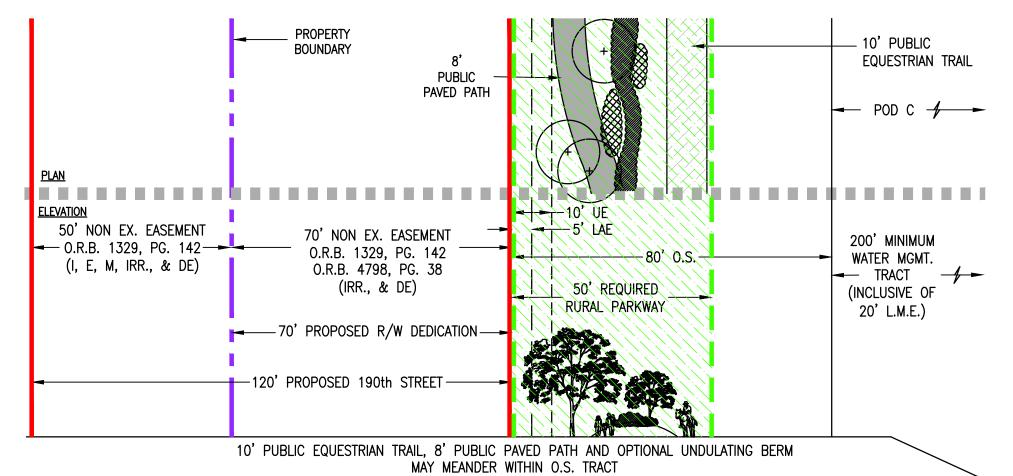
10' PUBLIC EQUESTRIAN TRAIL, 8' PUBLIC PAVED PATH AND OPTIONAL UNDULATING BERM MAY MEANDER WITHIN O.S. TRACT

D - 80' O.S. with 80' Rural Parkway - 180th Ave. Civic Pod #2

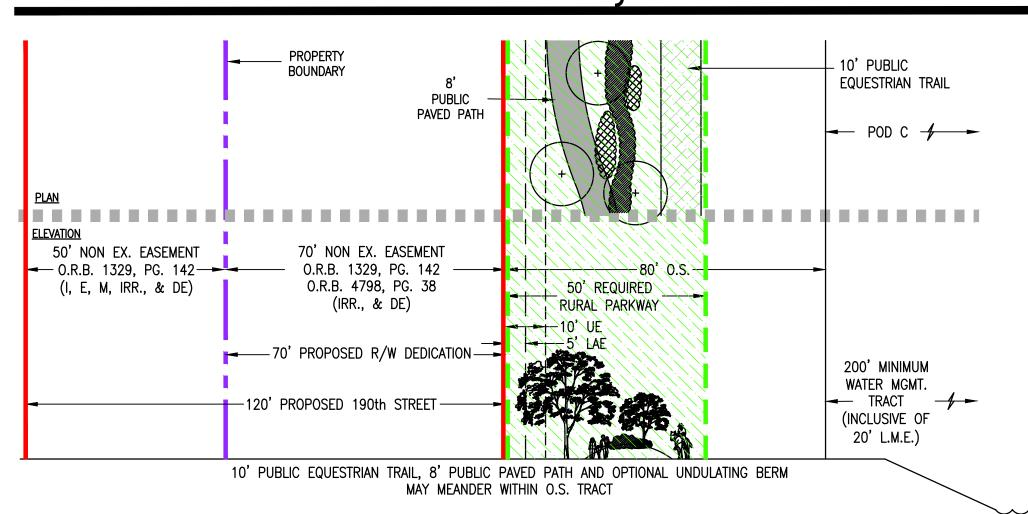




10' PUBLIC EQUESTRIAN TRAIL, 8' PUBLIC PAVED PATH AND OPTIONAL UNDULATING BERM MAY MEANDER WITHIN 0.S. TRACT F - 50' O.S. with 50' Rural Parkway - 190th St. - Pod C



G - 80' O.S. with 50' Rural Parkway - 190th St. - Pod C



H - 80' O.S. with 50' Rural Parkway - 190th St. - Pod C

Planting Requirements - Buffer Sections

1. Landscape material, pedestrian path & equestrian trail planting within R/W Buffers & Incompatibility and Compatibility Buffers shall be (at a minimum) in accordance with Article 7, and may meander within O.S.

1. Planting within Rural Parkways shall be consistent with the conditions of approval included in the comprehensive plan amendment (LGA-2016-017) approved by BCC on September 22, 2016.

BEACH PALM BEAC ASSOCIATES

Consultants:

CIVIL ENGINEER

GLH Engineering, LLC 1600 Sawgrass Corporate Pkwy Suite 400 Sunrise, FL 33323 954-753-1730

SURVEYOR

Sand and Hills Survey, Inc. 8461 Lake Worth Road, Suite 410 Lake Worth, FL 33467 (561) 209-6048

Simmons and White

TRAFFIC ENGINEER

2581 Metrocentre Blvd. Suite 3 West Palm Beach, FL 33407 (561) 478-7848

PLANNERS

Urban Design Kilday Studios 610 Clematis Street, Suite CU02 West Palm Beach, FL 33401 (561) 366-1100

Project:

INDIAN TRAILS **GROVE - PUD**

Palm Beach County, Florida

Sheet title:

PRELIMINARY Regulating Plan

2015-07-15

Revisions:

2015-09-28 Resubmittal 2016-01-25 Resubmitta 2016-05-23 Resubmitta 2016-08-29 Resubmitta 2016-10-24 Resubmitta 2016-11-28 Resubmitta

2016-12-15 Resubmittal

Zoning Stamps:

Amendments:

Sheet number:

PRP-2