

Palm Beach County The Best of Everything.

FIVE YEAR ROAD PROGRAM Annual Update and INFRASTRUCTURE UPDATE Engineering and Public Works

Presented By: David L. Ricks, P.E. County Engineer

Public Hearing December 20, 2022



FIVE YEAR ROAD PROGRAM

THE FIVE YEAR ROAD PROGRAM WAS ESTABLISHED BY ORDINANCE 85-40 TO SET FORTH THE ROAD PROJECTS TO BE FUNDED, DESIGNED AND CONSTRUCTED BY THE COUNTY WITHIN THE NEXT FIVE YEARS.

FUNDING SOURCES INCLUDE:

•IMPACT FEES •PROPORTIONATE SHARE •GAS TAXES •INFRASTRUCTURE SALES TAX •FDOT AGREEMENTS AND MISCELLANEOUS AGREEMENTS (SEE EXHIBIT A, PAGE 1 OF 5)

The Five Year Road Program <u>Annual Update</u> includes adjustments to projects funding for Fiscal Years 2023 through 2027.



ENGINEERING & PUBLIC WORKS INFRASTRUCTURE UPDATE

- 3,500 lane miles of paved roads
- 40 miles of shell rock roads
- 10 miles of asphalt milling roads
- 1,130 miles of concrete sidewalks
- 190 miles of asphalt pathways
- 2,500 acres of right of way to mow
- 8 bascule bridges, 1 swing bridge
- 291 fixed bridge structures
- Maintain about 10,000 beautification trees
- Maintain over 150 miles of beautified median landscaping on thoroughfare roadways.









- 1,307 traffic control signal devices with over
 70 coordinated signal systems
- 850 signals with real-time monitoring
- 180 CCTV installations
- 470 miles of fiber optic communications for Intelligent Transportation System (ITS) network



ENGINEERING & PUBLIC WORKS RECENT RECOGNITION



Of 96 Golden Palm winners in 2022, a total of 13 were from Team EPW:

- Daqaree Bartels-Gremling
- Stephen Bickhardt
- Kathleen Farrell
- Kristine Frazell-Smith
- Cody Hayes
- Charlesworth Jarvix
- Holly Knight
- Daniel McDiarmid
- Michael Popple
- Hui Shi
- Josue Lozada Sostre
- Michael Thomas
- Santiago (Jimmy) Valdez

VISION Engineering Infrastructure for the Future

<u>MISSION</u> Ensuring Palm Beach County Residents Enjoy Safe, Efficient, and Reliable Infrastructure





Team EPW just won 3 2022 NACo awards:

- ePermits
- ePlatting
- Stormwater Management

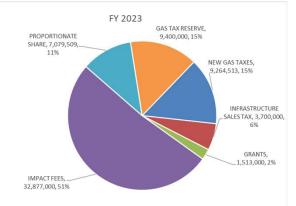


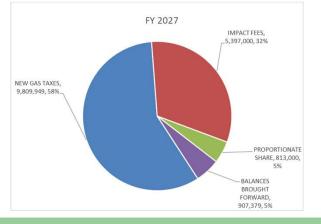
ANNUAL UPDATE (FY 2022 – FY 2026) MID-YEAR ADJUSTMENT (FY 2022 – FY 2026) ANNUAL UPDATE (FY 2023 – FY 2027)

Project Costs

| | Annual Update Adopted December 7, 2021 | Mid Year Adjustment BCC Resolution, July 12, 2022 | Annual Update, Public Hearing December 20, 2022 |
|----------|--|---|---|
| •FY 2022 | \$94,613,000 | \$68,565,000 | |
| •FY 2023 | \$63,190,000 | \$75,310,000 | \$63,990,000 |
| •FY 2024 | \$45,577,000 | \$41,570,000 | \$71,130,000 |
| •FY 2025 | \$29,850,000 | \$25,470,000 | \$86,680,000 |
| •FY 2026 | \$11,880,000 | \$9,520,000 | \$11,870,000 |
| •FY 2027 | | | \$15,080,000 |
| TOTAL | \$244,840,000 | \$220,435,000 | \$248,750,000 |

Revenues







2022 GRANT APPLICATIONS

US DOT BRIDGE INVESTMENT PROGRAM

- CR 880 OVER THE C-51 CANAL, REQUESTED \$5.1 MILLION
- PALM BEACH LAKES BLVD OVER THE FEC RAILROAD, REQUESTED \$12.5 MILLION
- PROSPERITY FARMS ROAD OVER THE C-17 CANAL, REQUESTED \$8.5 MILLION
- CR 880 AT SAM SENTER ROAD, REQUESTED \$8.1 MILLION

US DOT RAISE GRANT

- PALM BEACH LAKES BLVD OVER THE FEC RAILROAD, REQUESTED \$11.7 MILLION

US DOT MULTIMODAL PROJECT DISCRETIONARY GRANT (MPDG)

 "FARM TO MARKET ROAD": CR 880 FROM MARTIN LUTHER KING JR BLVD TO SOUTH OF CR880 AT 20-MILE BEND, REQUESTED > \$100 MILLION

FDOT CIGP GRANT

 FLAVOR PICT ROAD: LYONS RD TO HAGEN RANCH RD TO INCLUDE NEW BRIDGE OVER FLORIDA'S TURNPIKE, RECEIVED \$3.6 MILLION

COMMUNITY DEVELOPMENT BLOCK GRANT (CDBG) PROGRAM

- PENN PARK NEIGHBORHOOD RESURFACING, RECEIVED \$455K

Legend

- Awarded
- Under Review
- Not Received



Added

Revised

Delayed

Advanced

KEY FUNDING ADJUSTMENTS (Dist. 1)

5YR Road Program - FY 2023 District 1 Line Items (\$ in 1,000s)

| PROJECT | PROJECT | LIMITS | DESCRIPTION | FY 202 Cost | 23 Phase | | 2024 Phase | FY 2025 Cost Phas | | | | FY 2027 e Cost Phase | | IFA | Commissio District |
|---------|--|---|--|----------------|-------------|-------|---------------|----------------------|-----|---|--|-------------------------|--|-----|-----------------------|
| 2022503 | Center Street | Loxahatchee River Rd. to Alt. A-1-A | 1.7 mi., 3 L | 1,000 | | | | | | | | 2,500 | | 1 | 1 |
| N/A | Central Blvd. | | 0.5 mi., 3 L | 700 | D | | | 300 | R | | | | | 1 | 1 |
| 2014503 | Church St. | Limestone Creek Rd. to W. of Central Blvd. | 0.5 mi, 2 L | | | 2,000 | с | | | | | | | 1 | 1 |
| 2012517 | Congress Ave. | N. of Northlake Blvd. to Alt. A-1-A | 0.6 mi, 2 L & 3 L | 100 | R | | | | | | | | | 1 | 1 |
| 2019502 | Donald Ross Rd. | Ellison Wilson Rd. | Intersection Improvements (add 2nd NBL) | | | 700 | с | | | | | | | 1 | 1 |
| N/A | Donald Ross Rd. | U.S. 1 | Intersection Improvements (add 3rd EBL & Free Flow SBRTL) | 400 | D | | | 500 | R/M | | | | | 1 | 1 |
| 2018506 | Royal Palm Beach Blvd. / Orange Blvd. / Coconut Blvd. | S. of Orange Blvd. to S. of 78th Place North | 1.6 mi, 5 L | 60 | R | | | | | | | | | 3 | 1&6 |
| | | | TOTALS | 2,260 | 1 | 2,700 | | 800 | | 0 | | 2,500 | | | |



KEY FUNDING ADJUSTMENTS (Dist. 2)

| | | | Li | Program District 2 ne Items in 1,000s | | 23 | | | | | | | | | |
|-------------------|---|--|--|--|------------------|---------------|------------------|--------------|------------------|--------------|-------------------|--------------|-------------------|-----|-------------------------|
| | | | (V) | , | , | | | Add | led | Rev | ised | Dela | yed | A | dvanced |
| PROJECT NUMBER | PROJECT | LIMITS | DESCRIPTION | FY 2 Cost | 023 Phas e | FY 20 Cost |)24 Phas e | FY 2 Cost | 025 Phas e | FY 2 Cost | 2026 Phas e | FY 2 Cost | 2027 Phas e | IFA | Commissio n District |
| 2021827 | Australian Ave. Drainage Improvements | Banyan Blvd. to 45th St. | Drainage Improvements & Multipurpose Path | 950 | D/R | 7,000 | R/C | 22,000 | с | | | | | 2 | 2 & 7 |
| 2018501 | Gun Club Rd. | Forest Estates Drive to LWDD E-3 Canal | 0.5 mi., 3 L | | | 3,320 | с | | | | | | | 2 | 2 & 3 |
| 2021501 | Haverhill Rd. | Hypoluxo Rd. to Lantana Rd. | 1.0 mi., 4 L | | | 2,360 | С | | | | | | | 2 | 2&3 |
| 2020100 | Haverhill Rd. | S. of Ceceile Ave. to N. of Century Blvd. | Intersection Improvements, 0.2 mi., 4/6 L | 1,200 | С | | | | | | | | | 2 | 2 |
| 2019503 | Miner Rd. | Military Trail to Lawrence Rd. | 0.6 mi, 3 L | | | 3,800 | С | | | | | | | 4 | 2 |
| 2016509C | Okeechobee Blvd. | Jog Road | Intersection Improvements (Add 3rd NBL LT. Ext. SB L RL & RTL) | 1,370 | с | | | | | | | | | 3 | 2 & 7 |
| 2018104 | Okeechobee Blvd. | Haverhill Rd. | Intersection Improvements (Add NB RTL & Ext. NB LTLs) | 50 | с | | | | | | | | | 2 | 2 |
| 2005506 | Roebuck Rd. | S.R. 7 to Jog Rd. | 3.0 mi., 4 L | | | | | | | | | 100 | D/M | 3 | 2, 6 & 7 |
| 2021503 | Sherwood Forest Blvd. | Lake Worth Rd. to N. of 10th Ave. North | 1.0 mi., 3 L | | | 3,500 | с | | | | | | | 2 | 2 |
| | | | TOTALS | 3,570 | | 19,980 | | 22,000 | | 0 | | 100 | | | |



KEY FUNDING ADJUSTMENTS (Dist. 3)

5YR Road Program - FY 2023 District 3 Line Items (\$ in 1,000s)

Added

Revised


Delayed

Advanced

| PROJECT NUMBER | PROJECT | LIMITS | DESCRIPTION | FY 2 Cost | 023 Phase | FY 2 Cost | 2024 Phase | | 2025 Phase | | 2026 Phase | FY 2 Cost | 2027 Phase | IFA | Commission District |
|-------------------|-------------------|---|--|--------------|--------------|--------------|---------------|-------|---------------|---|---------------|--------------|---------------|-----|------------------------|
| 2012511 | 10th Ave. N. | Boutwell Rd. | Intersection Improvements | 2,000 | R/C | | | | | | | | | 2 | 3 |
| N/A | Cresthaven Blvd. | Jog Rd. to Military Tr. | Buffered Bike Lanes | 760 | D | | | 5,000 | с | | | | | т | 3 |
| 2016500 | Florida Mango Rd. | 10th Ave. North to Edgewater Drive | 0.9 mi, 3 L (L.W.D.D. L-9 & L-10 Canals Bridge Replacements) | 6,600 | с | | | | | | | | | 2 | 3 |
| 2017517 | Florida Mango Rd. | S. of Barbados Rd. to Myrica Rd. | 0.7 mi, 3 L (L.W.D.D. L-7 Canal Culvert Replacement) | 2,000 | с | | | | | | | | | 2 | 3 |
| 2014511 | Florida Mango Rd. | Myrica Rd. to Summit Blvd. | 0.5 mi, 3 L (L.W.D.D. L-6 Canal Bridge Replacement - Culvert) | 2,300 | R/C | | | | | | | | | 2 | 3 |
| 2018501 | Gun Club Rd. | Forest Estates Drive to LWDD E-3 Canal | 0.5 mi., 3 L | | | 3,320 | с | | | | | | | 2 | 2&3 |
| 2021501 | Haverhill Rd. | Hypoluxo Rd. to Lantana Rd. | 1.0 mi., 4 L | | | 2,360 | С | | | | | | | 4 | 2&3 |
| 2018505 | Kirk Rd. | LWDD L-7 Canal to Summit Blvd. | 0.5 mi., 3/5 L | | | 3,200 | С | | | | | | | 2 | 3 |
| 2018504 | Kirk Rd. | Summit Blvd. to Gun Club Rd. | 0.8 mi, 3/5 L | 3,950 | с | | | | | | | | | 2 | 3 |
| 2019501 | Melaleuca Lane | Jog Rd. | Intersection Improvements | 2,300 | с | | | | | | | | | 4 | 3 |
| 2019501 | Melaleuca Lane | Jog Kd. | Intersection Improvements TOTALS | 2,300 | | 8,880 |] | 5,000 |] | 0 |] | 0 |] | 4 | |



KEY FUNDING ADJUSTMENTS (Dist. 4)



Added Revised Delayed Advanced

| PROJECT | PROJECT | LIMITS | DESCRIPTION | FY 2 | 2023 | FY 2 | 2024 | FY 2025 | | FY 2026 | | | | IFA | Commission |
|---------|----------------------------|----------------------------------|---|-------|-------|-------|-------|---------|-------|---------|-------|------|-------|-----|------------|
| NUMBER | TROSECT | Limito | BECOMINICA | Cost | Phase | Cost | Phase | Cost | Phase | Cost | Phase | Cost | Phase | " ~ | District |
| 2018102 | Clint Moore Rd. | Military Tr. | Intersection Improvements | | | 2,500 | с | | | | | | | 5 | 4 |
| 2022506 | George Bush Bascule Bridge | over Intracoastal Waterway | Bridge Replacement Study & Design | 300 | S/D | | | | | | | | | т | 4 & 7 |
| 2021505 | Jog Rd. | Glades Rd. to Yamato Rd. | 1.8 mi., 6 L | | | | | 700 | D | | | 500 | R | 5 | 4 |
| 2013500 | Linton Blvd. | Military Tr. | Intersection Improvements (Add NBRTL & SBRTL) | 200 | с | | | | | | | | | 5 | 4 & 5 |
| 2014500 | Old Dixie Hwy. | Yamato Rd. to S. of Linton Blvd. | 3.0 mi, 3 L | 3,000 | R | | | 9,000 | R/C | | | | | 5 | 4 |
| | | | TOTALS | 3,500 |] | 2,500 | | 9,700 | | 0 | | 500 |] | | |



George Bush Blvd. Bascule Bridge

March 3, 2022 – Bascule bridge locked in the upward position due to failure of major shaft component on the western side

March 30, 2022 to April 25, 2022 – Bridge personnel, H&H, and Seacoast forces: Return and begin initial installation, inspection (tolerances), components reshipped, machined, and reinstalled - extensive testing began with multiple fine tuning and adjustments





March 5, 2022 to March 30, 2022 – Bridge personnel, H&H, and Seacoast forces: Began the components removal, inspection, and shipped to the machinist



April 29, 200 - Bridge reopened



May 12, 2022 – Notice to consultants issued for bridge replacement





KEY FUNDING ADJUSTMENTS (Dist. 5)

5 YR oad Program - FY 2023 District 5 Line Items (\$ in 1,000s)

| | | | | | | | | Ad | ded | Rev | ised | Dela | ayed | A | dvanced |
|-------------------|-------------------|---|---|-------|---------------|--------------|--------------|--------|---------------|-------|---------------|--------------|---------------|-----|------------------------|
| PROJECT NUMBER | PROJECT | LIMITS | DESCRIPTION | | 2024 Phase | FY 2 Cost | 025 Phase | | 2025 Phase | | 2026 Phase | FY 2 Cost | 2027 Phase | IFA | Commission District |
| 2021502 | Boca Rio Rd. | Palmetto Park Rd. to Glades Rd. | 1.3 mi., 4/5 L | | | | | 400 | R | | | | | 5 | 5 |
| 2023500 | Flavor Pict Rd. | Lyons Rd. to Hagen Ranch Rd. | 1.0 mi., 4 L | 10 | D | 4,780 | S/D/R | | | | | | | 5 | 5 |
| 2019106 | Half Mile Road | Brook Isles Ave. to Atlantic Ave. | Intersection Improvements (Realignment to Smith Sundy) | 3,500 | С | | | | | | | | | 5 | 5 |
| 2013500 | Linton Blvd. | Military Tr. | Intersection Improvements (Add NBRTL & SBRTL) | 200 | с | | | | | | | | | 5 | 4 & 5 |
| 2021500 | Lyons Rd. | Atlantic Ave. to S. of Flavor Pict Rd. | 2.4 mi, 4 L | 500 | R/M | | | 12,000 | с | | | | | 5 | 5 |
| 2018503 | Lyons Rd. | S. of Flavor Pict Rd. to Boynton Beach Blvd. | 3.0 mi, 4 L | | | 14,000 | с | | | | | | | 5 | 5 |
| 2018107 | Palmetto Park Rd. | Lyons Rd. | Intersection Improvements | 900 | С | | | | | | | | | 5 | 5 |
| 2021504 | Sims Rd. | Lakes of Delray Blvd. to Atlantic Ave. | 0.6 mi, 2 L | 50 | R/M | | | | | 2,500 | с | | | 5 | 5 |
| 2018105 | S.W.18th Street | Boca Rio Rd. | Intersection Improvements (Add 2nd SBL) | 150 | с | | | | | | | | | 5 | 5 |
| 2017518 | Yamato Rd. | Lakeridge Blvd. W. of Fl Turnpike | 1.4 mi, 6L | 1,000 | с | | | | | | | | | 5 | 5 |
| : Numbe | rs in \$1,000's | | TOTALS | 6,310 |] | 18,780 |] | 12,400 |] | 2,500 |] | 0 | | | |

12



KEY FUNDING ADJUSTMENTS (Dist. 6)

5YR Road Program - FY 2023 District 6 Line Items (\$ in 1,000s)

Added

Revised

Delayed

Advanced

| PROJECT NUMBER | PROJECT | LIMITS | DESCRIPTION | FY 2 | 2023 Phase | FY 2 Cost | 024 Phase | FY 2 | 025 Phase | | 2026 Phase | | 2027 Phase | IFA | Commissior District |
|-------------------|--|---|--|-------|---------------|--------------|--------------|-------|--------------|-------|---------------|-------|---------------|-----|------------------------|
| N/A | 60th St. N. | Seminole Pratt Whitney Rd. to 140th Ave. N. | 2.7 mi., 4 L | Cost | Phase | LOSI | Phase | COST | Phase | 500 | | LOSI | Phase | 3 | 6 |
| 2019500 | 60th St. N. | | 0.8 mi., 3 L | | | | | 500 | R | | | | | 3 | 6 |
| 2017515 | 60th St. N. | Avocado Blvd. to E. of 120th Ave. N. | 1.6 mi. 3 L | | | 7,000 | с | | | | | | | 3 | 6 |
| 2018507 | Coconut Blvd. | S. of 78th Place North to S. of Northlake Blvd. | 1.3 mi. 5 L | | | | | 3,300 | с | | | | | 3 | 6 |
| N/A | CR 880 | Belle Glade to Twenty Mile Bend | Rehabilitation/Heavy Maintenance | 1,000 | с | 1,000 | с | 100 | с | 1,000 | с | 1,000 | с | Т | 6 |
| 2020501 | CR 880 | Sam Senter Rd. over SFWMD Ocean Canal | Intersection Improvements & Bridge Replacement | | | | | 9,500 | с | | | | | Т | 6 |
| 2015500 | CR 880 | over C-51 Canal | Bridge Replacement | 4,500 | С | | | | | | | | | Т | 6 |
| N/A | Glades Area | R&R Throughout the Glades | Repair/Reconstruction | 700 | С | 700 | С | 700 | с | 700 | С | 700 | С | Т | 6 |
| 2007500B | Lyons Rd. | S. of L.W.D.D. L-11 Canal to N. of L.W.D.D. L-10 Canal | 0.6 mi, 2/3 L | | | | | | | | | 100 | Р | 3 | 6 |
| 2005506 | Roebuck Rd. | S.R. 7 to Jog Rd. | 3.0 mi., 4 L | | | | | | | | | 100 | D/M | 3 | 2, 6 & 7 |
| 2018502 | Royal Palm Beach Blvd. | N. of Persimmon Blvd. to N. of M Canal | 1.1 mi. 5 L | 80 | R | | | | | | | 3,000 | с | 3 | 6 |
| 2014501 | Royal Palm Beach Blvd. | M Canal to S. of Orange Blvd. | 1.0 mi, 5 L | 50 | R | | | 6,000 | С | | | | | 3 | 6 |
| 2018506 | Royal Palm Beach Blvd. / Orange Blvd. / Coconut Blvd. | S. of Orange Blvd. to S. of 78th Place North | 1.6 mi, 5 L | 60 | R | | | | | | | | | 3 | 1&6 |
| 2017106 | State Road 7 | Weisman Way | Intersection Improvements (Add WB RTL & 2nd WBL) | 450 | с | | | | | | | | | 3 | 6 |

NOTE: Numbers in \$1,000's

13



KEY FUNDING ADJUSTMENTS (Dist. 7)

5YR Road Program - FY 2023 District 7 Line Items (\$ in 1,000s)

Added Revised Delayed Advanced

| PROJECT NUMBER | PROJECT | LIMITS | DESCRIPTION | FY 2 Cost | 2024 Phas e | | 2025 Phas e | FY 2 Cost | 025 Phas e | FY 2 Cost | 2026 Phas e | FY 2 Cost | 027 Phas e | IFA | Commissio n District |
|-------------------|---|--|---|--------------|-------------------|-------|-------------------|--------------|------------------|--------------|-------------------|--------------|------------------|-----|-------------------------|
| 2016501 | 45th St. | E. of Haverhill Rd. to E. of Military Trail | 0.6 mi., 6 L | 50 | С | | | | | | | | | 2 | 7 |
| 2021827 | Australian Ave. Drainage Improvements | Banyan Blvd. to 45th St. | Drainage Improvements & Multipurpose Path | 950 | D/R | 7,000 | R/C | 22,000 | с | | | | | 2 | 2&7 |
| 2013520 | Congress Ave. | Palm Beach Lakes | Intersection Improvements | 50 | С | | | | | | | | | 2 | 7 |
| 2022506 | George Bush Bascule Bridge | over Intracoastal | Bridge Replacement Study & Design | 300 | S/D | | | | | | | | | т | 4 & 7 |
| 2016509C | Okeechobee Blvd. | Jog Road | Intersection Improvements (Add 3rd NBL TL. Ext. SB L RL & RTL) | 1,370 | с | | | | | | | | | 3 | 2&7 |
| N/A | Park Ave. | E. of Congress Ave. to Old Dixie Hwy. | 0.6 mi., 3 L | | | | | 700 | D/R | | | | | 1 | 7 |
| 2005506 | Roebuck Rd. | S.R. 7 to Jog Rd. | 3.0 mi., 4 L | | | | | | | | | 100 | D/M | 3 | 2, 6 & 7 |
| 2018106 | Woolbright Rd. | Seacrest Blvd. | Intersection Improvements (Add EBRTL) | | | 1,400 | с | | | | | | | 4 | 7 |
| | | | TOTALS | 2,720 | | 8,400 | | 22,700 |] | 0 | | 100 | | | |



PROJECTS SCHEDULED FOR CONSTRUCTION AWARD IN FY 2023

| Project Name and Limits | Description | Estimated Construction Cost | Commission District |
|---|--------------------------------|--------------------------------|------------------------|
| A1A: US1 to Donald Ross Rd | Drainage Improvements | \$1,200,000 | 1 |
| Beach Road - North of Old A1A | Parking Pavement Installations | \$1,000,000 | 1 |
| Benoist Farms Rd: SR 80 to Belvedere Rd | 0.9 mi, 3L | \$7,200,000 | 2 |
| Blue Heron Blvd and Congress Ave | Intersection Improvements | \$2,300,000 | 7 |
| Congress Ave and Palm Beach Lakes Blvd | Intersection Improvements | \$4,600,000 | 7 |
| Del Prado Circle N. and Palmetto Circle N. | Intersection Improvements | \$210,000 | 4 |
| Del Prado Circle S. and Palmetto Circle N. | Intersection Improvements | \$162,000 | 4 |
| Half Mile Rd: Brook Isles Ave. to Atlantic Ave. | Intersection Improvements | \$3,500,000 | 5 |
| Haverhill Rd: Ceceile Ave. to Century Blvd. | Intersection Improvements | \$750,000 | 2&7 |
| Highview Road | Drainage Improvements | \$375,000 | 7 |
| Lawrence Rd: S. of Ponza Place to Lantana Rd | 0.8 mi, 3L | \$7,800,000 | 3 |
| Linton Blvd and Old Dixie Hwy. | Intersection Improvements | \$400,000 | 5 |
| Northlake Blvd and Steeplechase Dr. | Intersection Improvements | \$150,000 | 1 |
| Northlake Blvd: E. of Hall Blvd. to west of Coconut Blvd. | 1.5 mi, 4/6L | \$15,500,000 | 1&6 |
| Northlake Blvd: E. of Seminole Pratt Whitney Rd. to E. of Hall Blvd | 1 mi, 4L | \$10,000,000 | 6 |
| Palmetto Circle N. and Del Prado Circle N. | Intersection Improvements | \$65,000 | 4 |
| Palmetto Park Rd and SR 7 | Intersection Improvements | \$250,000 | 5 |
| SR 7 and Weisman Way | Intersection Improvements | \$1,400,000 | 6 |
| SW 18th St and Boca Rio Rd | Intersection Improvements | \$2,000,000 | 5 |
| Yamato Rd: Lakeridge Blvd to W. of FL Turnpike | 1.4 mi, 6L | \$8,000,000 | 5 |
| | Tota | l: \$66,862,000.00 | |



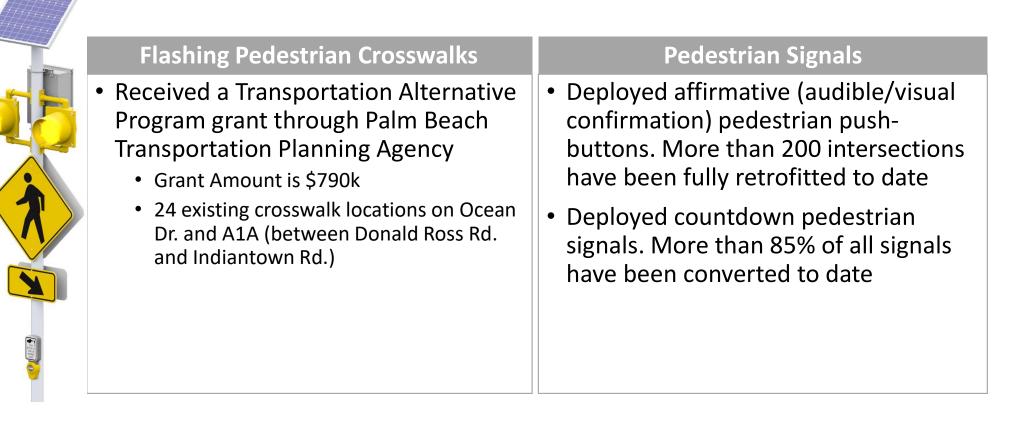
* Traffic Signal Infrastructure Improvements

Safety Initiatives

- Transit Signal Priority (TSP) system deployment on US Hwy 1 and Okeechobee Blvd Corridors in FY-23 and FY-24 in cooperation with Palm Tran through a grant from Palm Beach TPA
- Emergency Vehicle Preemption (EVP) system in cooperation with PBC Fire Rescue. Deployment on several major corridors following the TSP deployment
- Installing reflective back plates to improve signal display visibility on all new signals
- Upgrading 19 signals from span wire to mast arm through FDOT (funded for design only)



Pedestrian Safety Improvement Updates





2022 TRAFFIC SAFETY GRANT APPLICATIONS

STAGE 1 SMART GRANT

- CONCEPT DEVELOPMENT AND DESIGN OF PALM BEACH COUNTY TRAFFIC MANAGEMENT CENTER (TMC), REQUESTED \$850K
- (IF SUCCESSFUL, WE'LL APPLY FOR STAGE 2 SMART GRANT FOR TMC CONSTRUCTION)

SAFE STREETS AND ROADS FOR ALL (SS4A) GRANT

- DEVELOPMENT OF PALM BEACH COUNTY TRAFFIC SAFETY ACTION PLAN, REQUESTED \$800K

Legend
Under Review



Sidewalk Program

- \$1.5M in annual capital funding.
- Focuses on providing a system of safe pedestrian sidewalks within the County, especially safe access to Schools and other community resources.




Forest Hill Elementary School





Bike Lane Updates

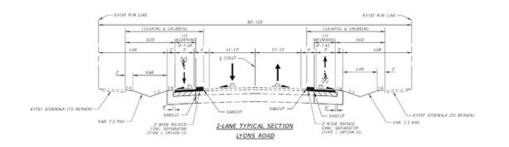
- Lyons Road / Sansbury's Way (Forest Hill Boulevard to Okeechobee Blvd.) – Separated Bike Lanes
 - First of its kind project for Palm Beach County
 - Project cost is approximately \$5.86 million with \$4.2 million of that from a Florida Department of Transportation / Palm Beach Transportation Planning Agency grant.
 - Approximately 2.8 miles
 - Groundbreaking Ceremony Held on October 28, 2022
 - Scheduled for construction in 2023 and work is expected to be complete in one year.





Bike Lane Updates

- Cresthaven Boulevard (Jog Road to Military Trail) – Buffered Bike Lanes
 - \$4.6M
 - Approximately 2.1 miles
 - Scheduled for construction FY 2024
- Prosperity Farms Road (Northlake Boulevard to Donald Ross Road) – Standard Bike Lanes
 - \$13M
 - Approximately 5 miles
 - Scheduled for construction FY 2026
- Camino Real (intracoastal waterway to Ocean Blvd)
 - Joint project with City of Boca Raton and TPA
 - PBC to apply to TPA Grant for construction and share design/CEI costs with Boca Raton
- PBC has added or refurbished 311,608 linear feet of bike lanes since 2017.







Railroad Safety

DYNAMIC ENVELOPE PAVEMENT MARKINGS

- We are in the process of applying for a permits to add the new "Dynamic Envelope Pavement Markings" at certain existing crossings with FEC, SCFE and USSC railroads. These are enhanced pavement markings to warn the public of the railroad crossing.
- SFRTA railroad have been adding these marking to their crossings.
- FEC is adding them to the crossings they are working on in north County.
- The FDOT has a federal grant (CRISI) that will add them to several crossings out in the Glades area and several along CSX. The FDOT project along the Beeline will be adding them to impacted railroad crossings as well.
- Striping and MOT plans were completed for 14 railroad crossings in February 2022.
- The County applied for a permit to install the Dynamic Envelope Striping. 10 locations at the FEC, 3 with the SCFE and 1 with USSC railroad
 - Feedback was received from FEC on the County's application in November 2022 and is currently being reviewed
 - Engineering staff is requesting an update on the permit application with SCFE and USSC to see when we can schedule the work



Linton Blvd and SFRTA Rail as installed by FDOT.





2022 ROAD & BRIDGE RESURFACING, PATHWAY, AND STORMWATER UPDATES

Resurface Projects:

- 14 Mill and Resurface
- **\$9,500,000**







Pathway Projects:

- 21 Pathway
- **\$775,000**









Road & Bridge: Stormwater Section

Section Goal

Operation and maintenance of County stormwater road conveyances, swales, ditches and supporting infrastructure.

Equipment & Staff

- CCTV Van: Operated by MEO IV Operator & MEO II Assistant
- > Pathway Sweepers: Operated by MEO II Operators
- Street Sweepers: Operated by MEO IV Operators
- Vactor Trucks: Operated by MEO III Operators & MEO II Assistants
- Menzi Muck: Operated by MEO IV Operators
- Storm-water Team leaders: PW Crew Chief and PW Supervisor
- There are currently (17) active storm-water positions and (27) pieces of equipment/vehicles.

Stormwater:

- 42,708 LF Culvert Cleaned
- 2,540 Stormdrain Structures Cleaned
- Removed 2,604 CYD's of Storm System Debris
- Equivalent to 1,302 Refrigerators





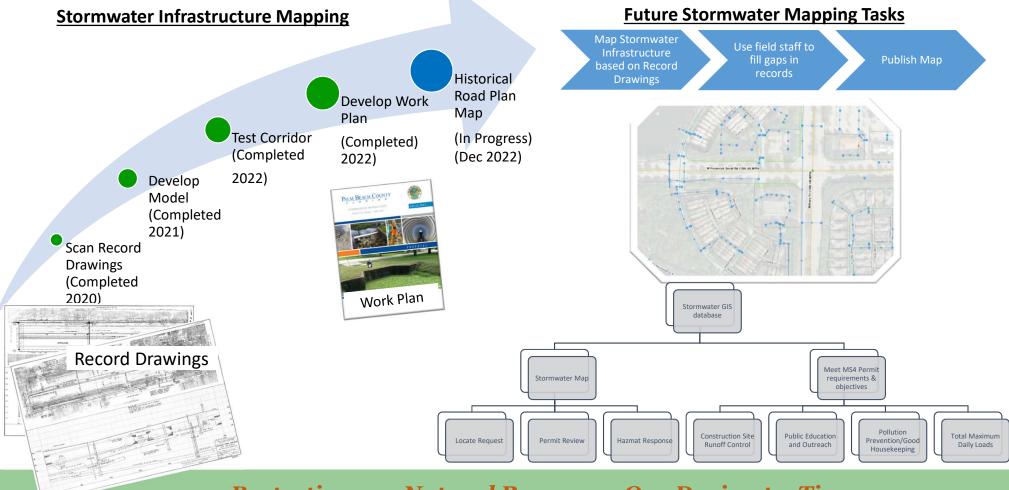
CCTV Van & Street Sweeper Vehicle Graphic Wraps: Designed through Champion 4 Group







2022 STORMWATER MAPPING UPDATE



Protecting our Natural Resources One Drain at a Time



FY 2023 Proposed Bridge Safety Projects

Woolbright Bascule Bridge:

• East abutment slope repair.

Linton Boulevard Bascule Bridge:

- Concrete median/deck repair (west side).
- Steel rehab/painting.
- Study/design for new northwest traffic gate.
- Replace machinery room doors (2 sets, double doors).

George Bush Boulevard Bascule Bridge:

- Continue equipment monitoring/ strain gauge testing (until replaced).
- Complete replacement of stand by generator annunciator panel.



Palmetto Park Boulevard Bascule Bridge:

- Rehab/replace surface in fenced parking area (crushed concrete).
- Steel, fender, lock rehab and control console replacement (design).
- Replace doors on generator room and FPL vault (2 sets of double doors).

Camino Real Bascule Bridge:

• Replace gearbox fluid.

Point Chosen Swing Bridge:

Steel rehab.

L-2 Pump Station:

- Rebuild pump #3 2nd time (damaged).
- Rebuild Pump #2
- Complete replacement and installation of new slide gate actuator (parts procured previously).
- Complete process of remote monitoring access for bridge personnel (ISS and CC Control Inc.).



George Bush Blvd. Bascule Bridge



Bascule Bridge CCTV

- Camera system will assist with the safe operation of these bascule bridges by providing an additional tool to monitor site conditions (i.e. pedestrians, roadway vehicles, marine vessels and people under the bridges in the waterway)



 L2MP / 30 (ps sensor for fine details with smooth motion
 Edge or client-side dewarping for easy integration
 Intelligent Video Analytics on full panoramic overview
 Discret and aesthetic, low-profile design

Easy twist-click installation

Camera Systems **\$2M Total** Installation to begin at CR707 AKA - Cato's Bridge Equipment Acquisition – In Progress Installation / Setup – To be Scheduled Director Reals Director Reals

Shaded areas depict video and analytic coverage above and below bridge (typical for all bridges)

- Identified areas will be monitored for the presence of anyone or anything - triggering an alert (audible / warning)
- Bridge Geometry
- Site conditions
- Trigger Alerts
- Intelligent Analytics programmable to learn and log objectives - such as vessel height





Palm Beach County The Best of Everything.

