

Region Master Glades Region Master Plan **Topics:**  Introduction Glades Region Master Plan Palm Beach County Existing conditions February 14, 2015 - FINAL Funded by: HUD Office of Economic Analysis / Recommendations Bridge to the Future

## What it is...

The first comprehensive analysis of Glades Region issues, conditions and recommended solutions.



## What it isn't

- \$ for physical improvements
- A mandate for the Glades Cities
- A plan to sit on the shelf





## Introduction

Incorporating...





\$1.98 M awarded to Palm Beach County to create...

**Community Challenge Planning Grant** 





through



### **Glades** Region Master Plan

Grant Applicants were required to focus on the following livability principles:



**Housing Choices** 



Transportation (roads, rail, transit)



Public Works (Water, Sewer, Drainage)



Community Amenities



Coordinated Public Policies



Economic Competitiveness

### **Glades Region Economic Vitality**

Increase Transportation
Choices & Services



Expand
Housing
Opportunities

Growing Jobs & Economy



Enhanced Infrastructure



Improved Quality of Life



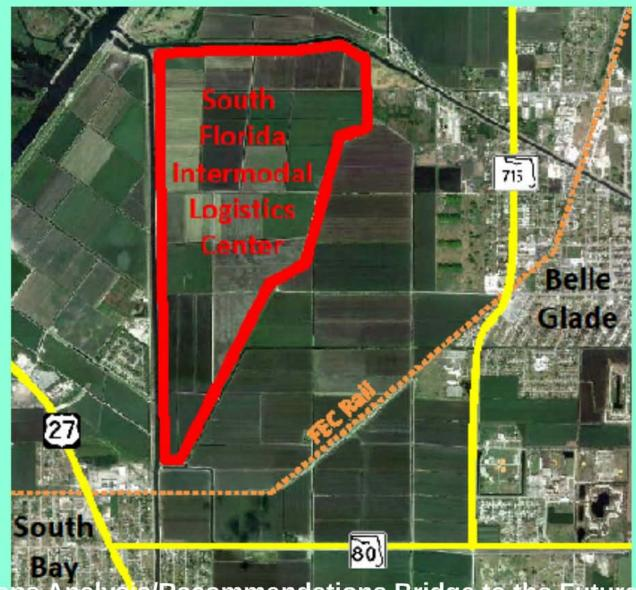
### Incorporating the

## **Intermodal Logistics Center**

#### into the Plan:

**Project Location:** 

- 850 Acres
- Up to 10 Million sq. ft. of Industrial Space and a 102 acre rail yard



## **Glades Region Master Plan**

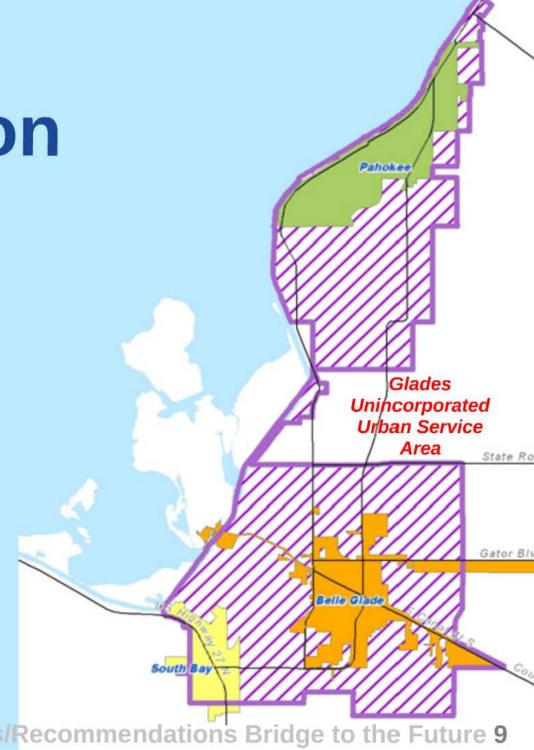
Study Area

**USA-Glades** 

Acres: **25,671** 

Unincorporated: 19,063

Incorporated: 6,608



## Community Partners that Offered Key Input on Elements of the Plan



























# Building the Glades Region Master Plan

Step 1

Examined current existing conditions & issues

Step 2



Step 3

Analyzed economy & infrastructure systems to address challenges

Prepared recommendations/ plans to enhance

- Infrastructure systems
- Economy
- Community Development

### Objective

Master Plan to serve as a guiding blueprint to enhance economic competitiveness



and address...

### **Economic Challenges**

Limited Private Sector Investment

High Unemployment / Lack of jobs

Low Tax Base






## Ramping up Economic Development Efforts



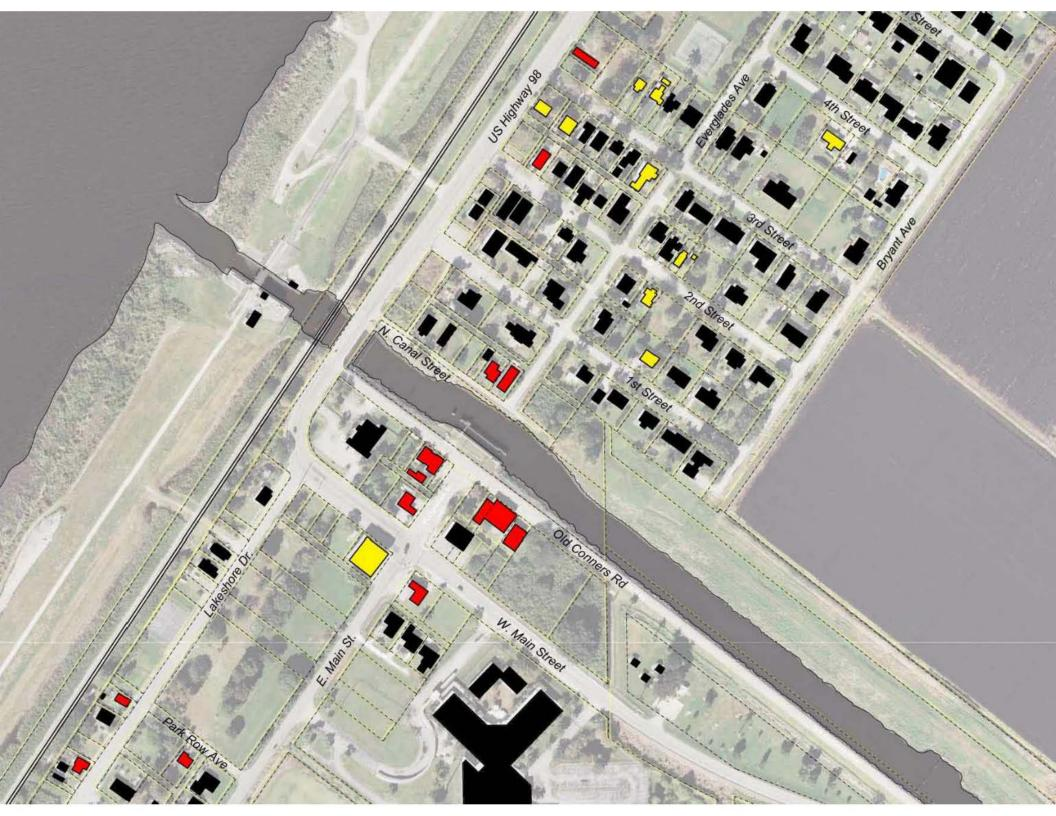
### Existing Conditions













## **Existing Conditions**

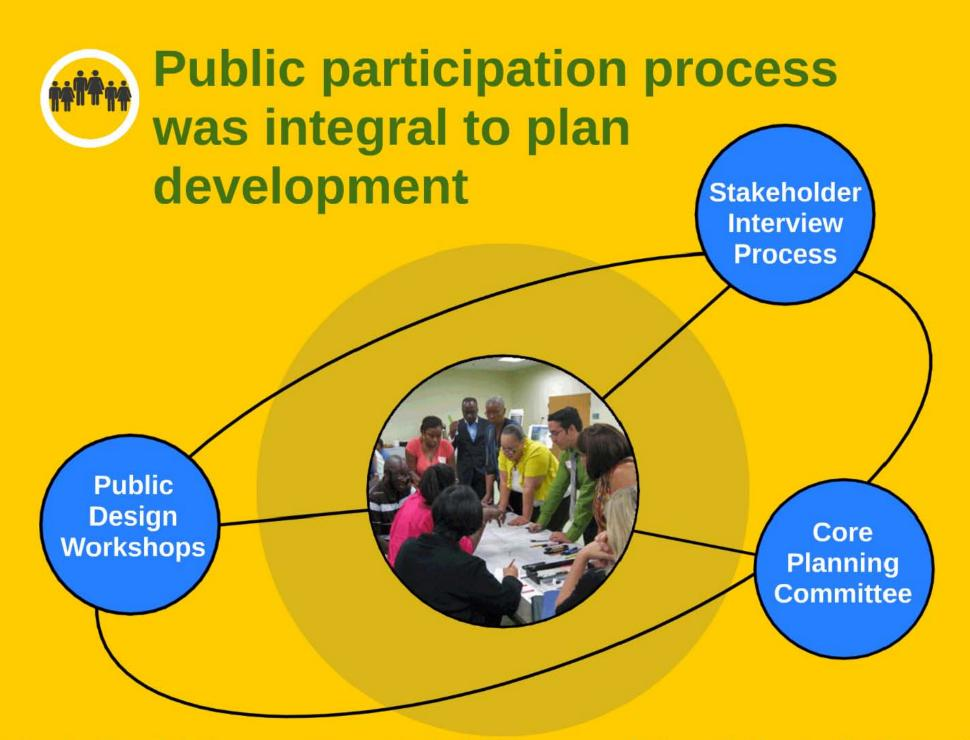
Summary Demographic, Housing and Economic Profile						
2013	Belle Glade	Pahokee	South Bay	Unincorporated Area	Palm Beach County	
Demographs						
Transfer .						
Name and Address of the Owner, where the Owner, which is					34.56	
Annual Translated					1.0	
Reading .						
Daniel Brogad N. d. Sept.					100	
Server Douglast N. of Seed.						
Seat Not York						
Economic	-				14.5	

Economic					
Average Household Income	\$37,961	\$38,799	\$36,110	\$36,326	\$72,905
Poverty (% of Total population)	35%	27%	42%	50%	14%
Unemployment Rate (%)	19%	27%	22%	21%	9%

### **Elements of the GRMP**

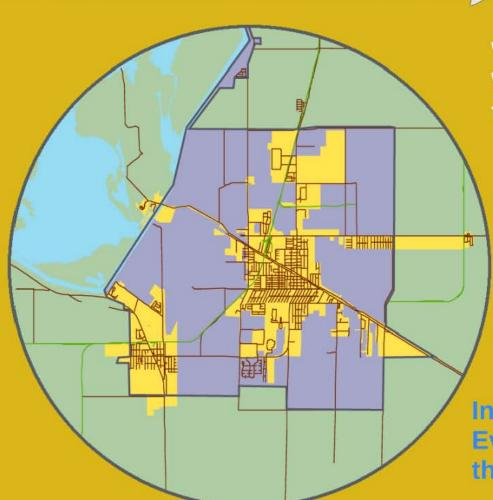
**Citizen Participation** 







## **Key Issues - Belle Glade / South Bay**



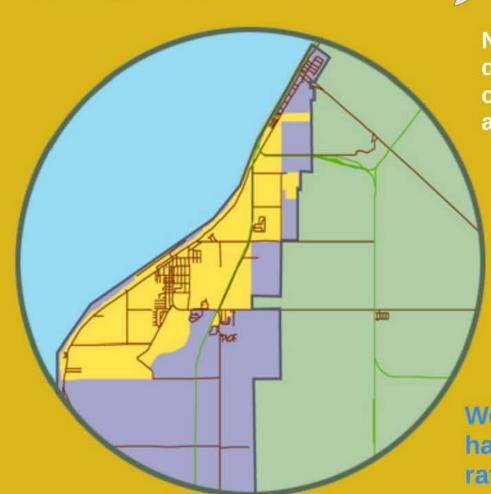
We Must Strengthen the Weakest Link which is the Inner City to Thrive

**Torry Island Tourism** 

Change Belle Glade – For the Betterment of the Community

Include the Community In Every Aspect of Improving the Glades Region





Need new restaurants and development – should really consider a hotel near the marina and downtown

The community needs an enhanced marketing campaign starting with the logo, "The County's Other Coast"

We must promote what we have – promote our strengths rather than focusing on our weaknesses.



## Market Overview & Economic Analysis

- Understand current economic conditions
- Address the region's economic challenges
- Guide preparation of a communitybased vision & comprehensive economic development strategy





**Develop Tourism Assets** 

## **\*\*** Key Target Industries



Agri-Business



Recreation / Tourism



Transportation / Logistics



**Infrastructure** 



Location Opportunities

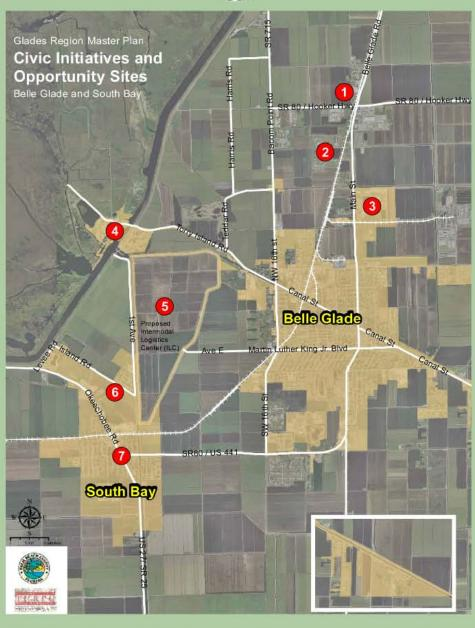


Education / Workforce



**Transit** 





### Belle Glade and South Bay

- Proposed Visitor Education Center
- 2. Vacant Glades Correctional Institute
- Belle Glade Business Park
- 4. Torry Island & Preserve
- 5. Proposed Intermodal Logistics Center
- 6. South Bay Park of Commerce
- 7. Prospective Town Center

## **Viable Locations**



#### Pahokee and **Canal Point**

- 1. (Old) Cypress Hammock School Site
- 2. Abandoned Water Treatment Plant
- 3. Former Pahokee City Hall Site
- Mixed-Use Site in Downtown Pahokee
- Former Everglades Memorial Hospital
- Pahokee Plaza Site



### **Torry Island**

- Expand eco-tourism opportunities
- Connectivity and image

### **Downtown Redevelopment**

- Support business improvement activities
- Encourage redevelopment efforts and initiatives

### **Hooker Highway**

 Seek funding to complete the roadway connection from Hooker Highway to the ILC.



### **South Bay Park of Commerce**

Seek funding for infrastructure improvements

### **U.S. Highway 27 Corridor**

- Locations for Truck Service Plazas
- Improve hotel and food service offerings

#### Connections to the ILC

Seek funding for Highway 27 and rail improvements



### **Tourism Development**

Seek funding for a tourism development marketing plan

#### **Pahokee Marina**

 Focus tourism development opportunities downtown and at the marina

### **Downtown Redevelopment**

- Concentrate a mixed-use village center concept
- Support infill redevelopment in downtown
- Encourage specialized lodging facility

# Infrastructure is critical to supporting the plan







Water Improvements	Capital Cost
Water Treatment Plant 11	\$12,801,000
Storage and Pumping	\$3,225,000
Distribution System	\$37,303,000
Total	\$53,329,000







## Total Wastewater System Improvements

\$63.65 M



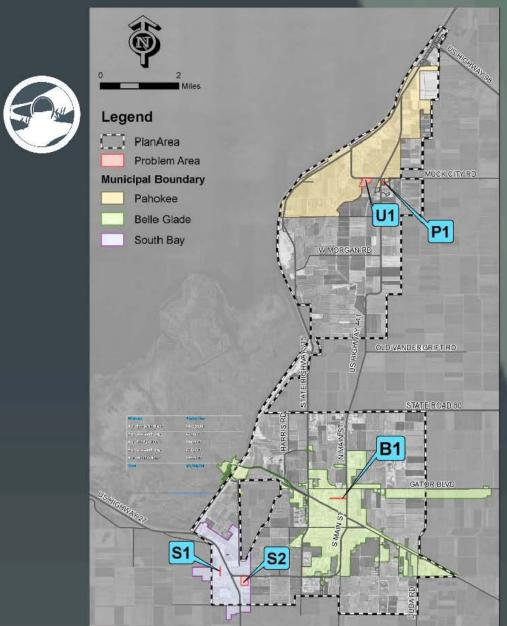


Introduction Existing conditions Analysis/Recommendations Bridge to the Future 37

Wastewater	Capital Cost
Collection System	\$26,254,500
Transmission System	\$2,770,000
Infiltration and Inflow	\$9,270,000
Treatment and Disposal	\$25,360,000
Total	\$63,645,500

### **Total Drainage System Improvements**



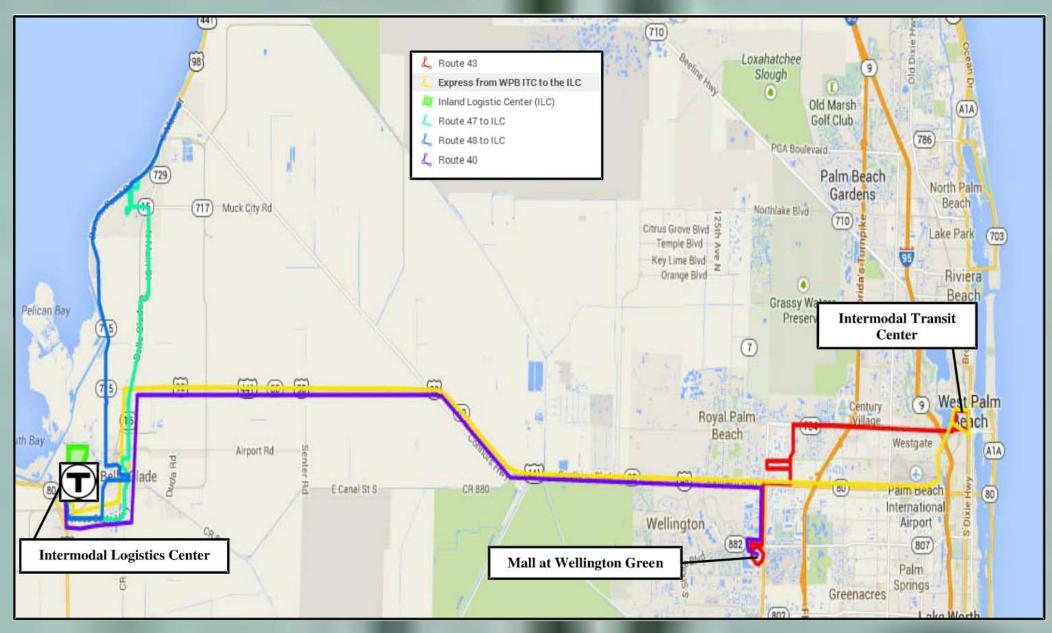


Introduction Existing conditions Analysis/Recommendations Bridge to the Future 39

Drainage	Capital Cost
Area B1 – Belle Glade	\$1,121,200
Area S1 – South Bay	\$37,800
Area P1 - Pahokee	\$146,000
Area S2 – South Bay	\$715,300
Area U1 - Pahokee	\$132,800
Total	\$2,153,100



#### **Glades Master Transit Plan**



## Roadway / Highway expansion to service ILC

Total Roadway Alignment \$45.08 M



Introduction Existing conditions Analysis/Recommendations Bridge to the Future 43




# Roadway and Rail Improvements

Road Name	Estimated	Estimated	Jurisdiction
	Repaving	Reconstruction	
	Costs	Costs	
CR-880	\$3,600,000	\$102,600,000	Belle Glade /
			County
Avenue E*	\$ 575,000	\$ 12,900,000	Belle Glade
<b>Canal Street</b>	\$ 305,000	\$ 9,200,000	Belle Glade
South			
Gator Blvd	\$ 1,275,000	\$ 37,800,000	Belle Glade / County
Hatton Hwy	\$ 375,000	\$ 43,200,000	County
Hooker Hwy	\$ 175,000	\$ 5,400,000	County
Total	\$ 6,305,000	\$211,100,000	

且



# Changing Perceptions







Introduction Existing conditions Analysis/Recommendations Bridge to the Future 48